District I
1625 N. French Dr., Hobbs, NM 88240
District II
811 S. First St., Artesia, NM 88210
District III
1000 Rio Brazos Road, Aztec, NM 87410
District IV
1220 S. St. Francis Dr., Santa Fe, NM 87505

32.0368

Latitude

State of New Mexico Energy Minerals and Natural Resources Department

Oil Conservation Division 1220 South St. Francis Dr. Santa Fe, NM 87505 Form C-141
Revised August 24, 2018
Submit to appropriate OCD District office

Incident ID	NAPP2314255077
District RP	
Facility ID	fAPP2203457133
Application ID	

Release Notification

Responsible Party

Responsible Party	COG Operating, LLC	OGRID	229137	
Contact Name	Jacob Laird	Contact Telephone	(575) 703-5482	
Contact email	Jacob.Laird@ConocoPhillips.com	Incident # (assigned by OCD)	NAPP2314255077	
Contact mailing address	600 West Illinois Avenue, Midland, Texas 79701			

Location of Release Source

Location of Release So	uicc
Longitude	-103.5863
(NAD 83 in decimal degrees to 5 decimal	al places)

Site Name Vast State 002H Site Type Tank Battery

Date Release Discovered May 15, 2023 API# (if applicable) 30-025-42942

Unit Letter	Section	Township	Range	County
Р	17	26S	33E	Lea

Surface Owner: State Federal Private (Name:

Nature and Volume of Release

Material Crude Oil	(s) Released (Select all that apply and attach calculations or specific Volume Released (bbls)	Volume Recovered (bbls)
Produced Water	Volume Released (bbls) 28.6954	Volume Recovered (bbls) 20
	Is the concentration of dissolved chloride in the produced water >10,000 mg/l?	■ Yes No
Condensate	Volume Released (bbls)	Volume Recovered (bbls)
☐ Natural Gas	Volume Released (Mcf)	Volume Recovered (Mcf)
Other (describe)	Volume/Weight Released (provide units)	Volume/Weight Recovered (provide units)

Cause of Release

The release was caused by a victaulic coupling failure on a water transfer pump.

The release occurred within a falcon lined facility. A vacuum truck was dispatched to remove all freestanding fluids. A 48-hour advanced liner inspection notification was sent to the NMOCD District 1 office via email on May 18, 2023. The liner was visually inspected by personnel with experience and training in pad operations and visual liner inspections on May 23, 2023. The liner was visually inspected and no rips, tears, holes, or damage was observed. The liner was determined to be in good condition (see attached photos).

Page 2 20f 24

Incident ID	NAPP2314255077
District RP	
Facility ID	fAPP2203457133
Application ID	

Was this a major	If YES, for what reason(s) does the respon	nsible party consider this a major release?
release as defined by 19.15.29.7(A) NMAC?	The volume released was greate	er than 25 barrels.
19.13.29.7(11) 141411.0.		
Yes No		
If YES, was immediate n	otice given to the OCD? By whom? To wl	nom? When and by what means (phone, email, etc)?
		I on May 16, 2023 at 12:37 PM to ocd.enviro@
emnrd.nm.gov and	spills@slo.state.nm.us.	
	Initial R	esponse
The responsible	party must undertake the following actions immediate	y unless they could create a safety hazard that would result in injury
■ The source of the rele	ease has been stopped.	
	as been secured to protect human health and	the environment.
	•	likes, absorbent pads, or other containment devices.
	ecoverable materials have been removed an	•
	d above have <u>not</u> been undertaken, explain	
		,
D 4045600D (0)3D		
		emediation immediately after discovery of a release. If remediation efforts have been successfully completed or if the release occurred
0 1		please attach all information needed for closure evaluation.
I hereby certify that the info	ormation given above is true and complete to the	best of my knowledge and understand that pursuant to OCD rules and
regulations all operators are	required to report and/or file certain release noti	fications and perform corrective actions for releases which may endanger
		OCD does not relieve the operator of liability should their operations have at to groundwater, surface water, human health or the environment. In
addition, OCD acceptance of		responsibility for compliance with any other federal, state, or local laws
and/or regulations.		
Printed Name. Brittar	ny N. Esparza	Title: Environmental Technician
Signature:	ny N. Esparza	Date: 5/22/2023 Telephone: (432) 221-0398
Brittany.Espar	za@ConocoPhillips.com	(432) 221-0398
email:	·	Telephone: (/
OCD Only		
loo	elyn Harimon	Date: 05/23/2023
Received by:		Date:

Facility Name & Well Number(s):	F Leak developed due to a faulty victaulic rubber ring.			Release Discovery Date & Time: 5/5/23 8:30 AM NAPP2314255077 of 4				
Received by OCD: \$/22/2023 3:22:16 PM Provide any known details about the event:				Primary Cause (dropdown):	Mechanical Damage/Failure	Secondary Cause (dropdown):	Mechanical Damage/Failure	
	average entrance of the	se to Soil / Caliche pdown):	Release On/Off Pad (dropdown):	available, n	olume (bbl.) (if not included in alculations)	Release Type (dro	ppdown):	Method of Determination (dropdown):
BU: Permian Asset Area: DBE - Asset Avg.		No ~	On-Pad ~	20	Obbl	Produced Wa	ater ~	Field Measurement ~
Known Volume (dropdown):	No ~							
Known Area (dropdown): Released to Imaging: 5/23/2023 1:01:40 PM	Yes	Mapped Area (sq. ft.)	Average Depth (in.)			Total Estimated Volume of Spill (bbl.)		
0 0	~	3861	0.5			28.6954		

District I
1625 N. French Dr., Hobbs, NM 88240
Phone: (575) 393-6161 Fax: (575) 393-0720

District II 811 S. First St., Artesia, NM 88210 Phone:(575) 748-1283 Fax:(575) 748-9720

District III 1000 Rio Brazos Rd., Aztec, NM 87410 Phone:(505) 334-6178 Fax:(505) 334-6170

1220 S. St Francis Dr., Santa Fe, NM 87505 Phone:(505) 476-3470 Fax:(505) 476-3462

State of New Mexico Energy, Minerals and Natural Resources Oil Conservation Division 1220 S. St Francis Dr. **Santa Fe, NM 87505**

CONDITIONS

Action 219473

CONDITIONS

Operator:	OGRID:
COG OPERATING LLC	229137
600 W Illinois Ave	Action Number:
Midland, TX 79701	219473
	Action Type:
	[C-141] Release Corrective Action (C-141)

CONDITIONS

Created By		Condition Date
jharimon	None	5/23/2023

	Page 5 of 2	1
Incident ID	NAPP2314255077	
District RP		
Facility ID		
Application ID		

Site Assessment/Characterization

This information must be provided to the appropriate district office no later than 90 days after the release discovery date.

What is the shallowest depth to groundwater beneath the area affected by the release?	<u>>100</u> (ft bgs)			
Did this release impact groundwater or surface water?	☐ Yes ⊠ No			
Are the lateral extents of the release within 300 feet of a continuously flowing watercourse or any other significant watercourse?	☐ Yes ⊠ No			
Are the lateral extents of the release within 200 feet of any lakebed, sinkhole, or playa lake (measured from the ordinary high-water mark)?	☐ Yes ⊠ No			
Are the lateral extents of the release within 300 feet of an occupied permanent residence, school, hospital, institution, or church?	☐ Yes ⊠ No			
Are the lateral extents of the release within 500 horizontal feet of a spring or a private domestic fresh water well used by less than five households for domestic or stock watering purposes?	☐ Yes ⊠ No			
Are the lateral extents of the release within 1000 feet of any other fresh water well or spring?	☐ Yes ⊠ No			
Are the lateral extents of the release within incorporated municipal boundaries or within a defined municipal fresh water well field?	☐ Yes ⊠ No			
Are the lateral extents of the release within 300 feet of a wetland?	☐ Yes ⊠ No			
Are the lateral extents of the release overlying a subsurface mine?	☐ Yes ⊠ No			
Are the lateral extents of the release overlying an unstable area such as karst geology?	☐ Yes ⊠ No			
Are the lateral extents of the release within a 100-year floodplain?	☐ Yes ⊠ No			
Did the release impact areas not on an exploration, development, production, or storage site?	☐ Yes ⊠ No			
Attach a comprehensive report (electronic submittals in .pdf format are preferred) demonstrating the lateral and vertical extents of soil contamination associated with the release have been determined. Refer to 19.15.29.11 NMAC for specifics.				
Characterization Report Checklist: Each of the following items must be included in the report.				
 Scaled site map showing impacted area, surface features, subsurface features, delineation points, and monitoring wells. Field data Data table of soil contaminant concentration data Depth to water determination Determination of water sources and significant watercourses within ½-mile of the lateral extents of the release Boring or excavation logs Photographs including date and GIS information Topographic/Aerial maps Laboratory data including chain of custody 				

If the site characterization report does not include completed efforts at remediation of the release, the report must include a proposed remediation plan. That plan must include the estimated volume of material to be remediated, the proposed remediation technique, proposed sampling plan and methods, anticipated timelines for beginning and completing the remediation. The closure criteria for a release are contained in Table 1 of 19.15.29.12 NMAC, however, use of the table is modified by site- and release-specific parameters.

Received by OCD: 8/8/2023 9:25:43 AM State of New Mexico
Page 4 Oil Conservation Division

Page 6 of 21

Incident ID	NAPP2314255077
District RP	
Facility ID	
Application ID	

I hereby certify that the information given above is true and complete to the best of my knowledge and understand that pursuant to OCD rules and regulations all operators are required to report and/or file certain release notifications and perform corrective actions for releases which may endanger public health or the environment. The acceptance of a C-141 report by the OCD does not relieve the operator of liability should their operations have failed to adequately investigate and remediate contamination that pose a threat to groundwater, surface water, human health or the environment. In addition, OCD acceptance of a C-141 report does not relieve the operator of responsibility for compliance with any other federal, state, or local laws and/or regulations.					
Printed Name:Jacob Laird	Title: Environmental Engineer				
Signature: <u>Jacob Laird</u>	Date:9/19/2023				
email:Jacob.Laird@conocophillips.com	Telephone:575-703-5482				
OCD Only					
Received by:	Date:				

New Mexico

Incident ID	NAPP2314255077
District RP	
Facility ID	
Application ID	

Closure

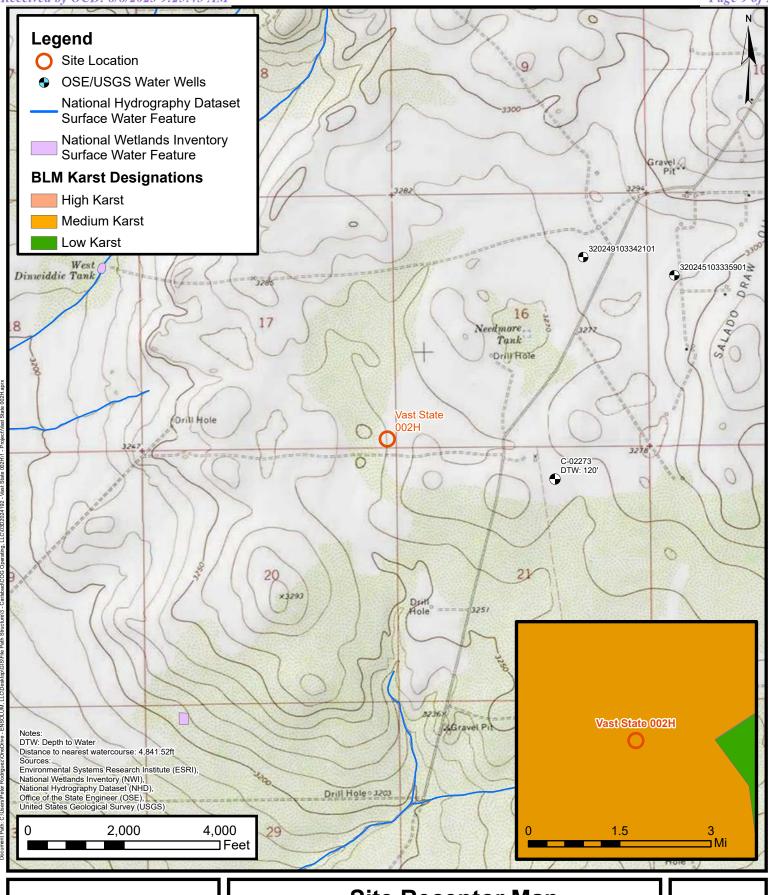
The responsible party must attach information demonstrating they have complied with all applicable closure requirements and any conditions or directives of the OCD. This demonstration should be in the form of a comprehensive report (electronic submittals in .pdf format are preferred) including a scaled site map, sampling diagrams, relevant field notes, photographs of any excavation prior to backfilling, laboratory data including chain of custody documents of final sampling, and a narrative of the remedial activities. Refer to 19.15.29.12 NMAC.

Closure Report Attachment Checklist: Each of the following items must be included in the closure report.

☐ A scaled site and sampling diagram as described in 19.15.29.11 NMAC	
Photographs of the remediated site prior to backfill or photos of the liner integrity if applicable (Note: appropriate OCD District office must be notified 2 days prior to liner inspection)	:
☐ Laboratory analyses of final sampling (Note: appropriate ODC District office must be notified 2 days prior to final sampling)	
☐ Description of remediation activities	
	_
I hereby certify that the information given above is true and complete to the best of my knowledge and understand that pursuant to OCD rule and regulations all operators are required to report and/or file certain release notifications and perform corrective actions for releases which may endanger public health or the environment. The acceptance of a C-141 report by the OCD does not relieve the operator of liability should their operations have failed to adequately investigate and remediate contamination that pose a threat to groundwater, surface water, human health or the environment. In addition, OCD acceptance of a C-141 report does not relieve the operator of responsibility for compliance with any other federal, state, or local laws and/or regulations. The responsible party acknowledges they must substantially restore, reclaim, and re-vegetate the impacted surface area to the conditions that existed prior to the release or their final land use in accordance with 19.15.29.13 NMAC including notification to the OCD when reclamation and re-vegetation are complete. Printed Name: Jacob Laird Title: Environmental Engineer Signature: Date:	S
email: <u>Jacob.Laird@conocophillips.com</u> Telephone: <u>575-703-5482</u>	
OCD Only	
Received by: _Shelly Wells Date: _8/8/2023	
Closure approval by the OCD does not relieve the responsible party of liability should their operations have failed to adequately investigate ar remediate contamination that poses a threat to groundwater, surface water, human health, or the environment nor does not relieve the responsib party of compliance with any other federal, state, or local laws and/or regulations.	
party of comphance with any other rederal, state, of local laws and/of regulations.	
Closure Approved by: Shelly Wells Date: 10/4/2023	



FIGURES






Site Receptor Map

COG Operating, LLC Vast State 002H

Incident Number: NAPP2314255077

Unit P, Sec 17, T26S, R33E Lea County, New Mexico FIGURE

1





Site Location Map

COG Operating, LLC Vast State 002H

Incident Number: NAPP2314255077

Unit P, Sec 17, T26S, R33E Lea County, New Mexico FIGURE 2



APPENDIX A

Referenced Well Records



New Mexico Office of the State Engineer

Point of Diversion Summary

(quarters are 1=NW 2=NE 3=SW 4=SE)

(quarters are smallest to largest)

(NAD83 UTM in meters)

POD Number Well Tag

Q64 Q16 Q4 Sec Tws Rng

X

C 02273

26S 33E 21

634549 3545134*

Driller License:

Driller Company:

UNKNOWN

Driller Name:

UNKNOWN

Drill Start Date:

Drill Finish Date:

12/31/1930

Plug Date:

Log File Date:

PCW Rcv Date:

Source:

Pump Type:

Pipe Discharge Size:

Estimated Yield: 5 GPM

Casing Size:

6.00

Depth Well: 160 feet **Depth Water:**

120 feet

The data is furnished by the NMOSE/ISC and is accepted by the recipient with the expressed understanding that the OSE/ISC make no warranties, expressed or implied, concerning the accuracy, completeness, reliability, usability, or suitability for any particular purpose of the data.

1/19/23 12:38 PM

POINT OF DIVERSION SUMMARY

^{*}UTM location was derived from PLSS - see Help

USGS Home Contact USGS Search USGS

Received by OCD: 8/8/2023 9:25:43 AM

National Water Information System: Web Interface

	Geographic Area:		
~	United States	~	GO
	~		

Click to hideNews Bulletins

- Effective October 24, 2022 hyperlinks to legacy Current Condition pages will automatically redirect users to the corresponding Monitoring Location page. Please see the Water Data For The Nation Blog for full details, including how to navigate back to the legacy Current Condition page, if desired.
- Explore the NEW USGS National Water Dashboard interactive map to access real-time water data from over 13,500 stations nationwide.
- Full News

Groundwater levels for the Nation

Important: Next Generation Monitoring Location Page

Search Results -- 1 sites found

Agency code = usgs site_no list =

• 320134103384101

Minimum number of levels = 1

Save file of selected sites to local disk for future upload

USGS 320134103384101 26S.32E.21.32311

Lea County, New Mexico Latitude 32°01'35.2", Longitude 103°41'01.8" NAD83 Land-surface elevation 3,130 feet above NAVD88 The depth of the well is 405 feet below land surface. The depth of the hole is 405 feet below land surface.

This well is completed in the Pecos River Basin alluvial aquifer (N100PCSRVR) national aquifer.

This well is completed in the Dockum Group (231DCKM) local aguifer.

Output formats

<u>Table of data</u>	
<u>Fab-separated data</u>	
Graph of data	
Reselect period	

Date	Time	? Water- level date- time accuracy	? Parameter code	Water level, feet below land surface	Water level, feet above specific vertical datum	Referenced vertical datum	? Status	? Method of measurement	? Measuring agency	? Source of measurement	? Water- level approval status	
1993-06-16			62610		2723.41	NGVD29	1	L				Α
1993-06-16			62611		2725.00	NAVD88	1	L				Α
1993-06-16		C	72019	405.00			1	L				Α
2013-01-16	19:10 UTC	m	62610		2906.47	NGVD29	Р	S	USGS	S		Α
2013-01-16	19:10 UTC	m	62611		2908.06	NAVD88	Р	S	USGS	S		Α
2013-01-16	19:10 UTC	m	72019	221.94			Р	S	USGS	S		Α

Explanation

Section	Code	Description
Water-level date-time accuracy	D	Date is accurate to the Day
Water-level date-time accuracy	m	Date is accurate to the Minute
Parameter code	62610	Groundwater level above NGVD 1929, feet
Parameter code	62611	Groundwater level above NAVD 1988, feet
Parameter code	72019	Depth to water level, feet below land surface
Referenced vertical datum	NAVD88	North American Vertical Datum of 1988
Referenced vertical datum	NGVD29	National Geodetic Vertical Datum of 1929
Status	1	Static
Status	Р	Pumping
Method of measurement	L	Interpreted from geophysical logs.
Method of measurement	S	Steel-tape measurement.
Measuring agency		Not determined
Measuring agency	USGS	U.S. Geological Survey
Source of measurement		Not determined
Source of measurement	S	Measured by personnel of reporting agency.
Water-level approval status	А	Approved for publication Processing and review completed.

Questions about sites/data? Feedback on this web site Automated retrievals Help

Received by OCD: 8/8/2023 9:25:43 AM

Data Tips Explanation of terms Subscribe for system changes <u>News</u>

Accessibility

FOIA

Privacy

Policies and Notices

<u>U.S. Department of the Interior</u> | <u>U.S. Geological Survey</u> **Title: Groundwater for USA: Water Levels**

URL: https://nwis.waterdata.usgs.gov/nwis/gwlevels?

Page Contact Information: <u>USGS Water Data Support Team</u>

Page Last Modified: 2022-11-07 16:26:21 EST

0.28 0.24 nadww01





APPENDIX B

Photographic Log



Photographic Log

COG Operating LLC

Vast State 002H

Incident Number NAPP2314255077





Photograph: 1 Date: 5/23/2023


Description: Well location sign

View: East

Photograph: 2 Date: 5/15/2023

Description: Initial release footprint

View: North





Photograph: 3 Date: 5/23/2023

Description: View of lined containment deemed to be in

good condition.

Photograph: 4 Date: 5/23/2023 Description: View of lined containment deemed to be

in good condition.



APPENDIX C

NMOCD Notifications

Attachments:

From: Enviro, OCD, EMNRD

To: Hadlie Green

Cc: Bratcher, Michael, EMNRD

Subject: RE: [EXTERNAL] COG - Containment Inspection - Vast 2H / Spill Date 5/15/2023

Date: Friday, May 19, 2023 2:26:45 PM

image005.jpg image006.png image007.png image008.png image009.png

[**EXTERNAL EMAIL**]

Hadlie,

Thank you for the notification. Please include a copy of this and all notifications in the remedial and/or closure reports to ensure the notifications are documented in the project file.

JH

Jocelyn Harimon • Environmental Specialist

Environmental Bureau
EMNRD - Oil Conservation Division
1220 South St. Francis Drive | Santa Fe, NM 87505
(505)469-2821 | Jocelyn.Harimon@emnrd.nm.gov

http://www.emnrd.nm.gov



From: Hadlie Green <hgreen@ensolum.com>

Sent: Thursday, May 18, 2023 11:46 AM

To: Enviro, OCD, EMNRD < OCD. Enviro@emnrd.nm.gov>

Cc: Kalei Jennings <kjennings@ensolum.com>

Subject: [EXTERNAL] COG - Containment Inspection - Vast 2H / Spill Date 5/15/2023

CAUTION: This email originated outside of our organization. Exercise caution prior to clicking on links or opening attachments.

To Whom It May Concern,

Below is an email notification for liner inspection at COG Operating, LLC (COG) Vast 2H (Spill Date 5-15-2023). This is a notification that Ensolum is scheduled to inspect this lined containment on behalf of COG on Tuesday, May 23, 2023. Please call with any questions or concerns.

GPS: 32.0425, -103.5771

Thank you,



Hadlie Green

Project Geologist 432-557-8895 hgreen@ensolum.com Ensolum, LLC

District I
1625 N. French Dr., Hobbs, NM 88240
Phone: (575) 393-6161 Fax: (575) 393-0720

District II 811 S. First St., Artesia, NM 88210 Phone:(575) 748-1283 Fax:(575) 748-9720

District III 1000 Rio Brazos Rd., Aztec, NM 87410 Phone:(505) 334-6178 Fax:(505) 334-6170

1220 S. St Francis Dr., Santa Fe, NM 87505 Phone:(505) 476-3470 Fax:(505) 476-3462

State of New Mexico Energy, Minerals and Natural Resources Oil Conservation Division 1220 S. St Francis Dr. **Santa Fe, NM 87505**

CONDITIONS

Action 249474

CONDITIONS

Operator:	OGRID:
COG OPERATING LLC	229137
600 W Illinois Ave Midland, TX 79701	Action Number: 249474
	Action Type: [C-141] Release Corrective Action (C-141)

CONDITIONS

Created By		Condition Date
scwells	None	10/4/2023