Form 3160-5 (June 2019)

UNITED STATES DEPARTMENT OF THE INTERIOR

FURM APPROVED
OMB No. 1004-0137
Expires: October 31, 202

BUREA	AU OF LAND MANAGEMENT	•	5	. Lease Serial No.	
SUNDRY NO Do not use this for abandoned well. Us	6. If Indian, Allottee or Tribe Name				
SUBMIT IN TR	IPLICATE - Other instructions on pag	ge 2	7	'. If Unit of CA/Agree	ement, Name and/or No.
1. Type of Well			-) W-11 N 1 N -	
Oil Well Gas Well	l Other			8. Well Name and No.	
2. Name of Operator			Ş	. API Well No.	
3a. Address	3b. Phone No.	. (include area codo	e) 1	0. Field and Pool or E	Exploratory Area
4. Location of Well (Footage, Sec., T.,R.,M	1., or Survey Description)		1	1. Country or Parish,	State
12. CHECK	THE APPROPRIATE BOX(ES) TO IN	DICATE NATURE	E OF NOTIC	E, REPORT OR OTH	HER DATA
TYPE OF SUBMISSION		TY	PE OF ACTI	ON	
Notice of Intent	Acidize Deep	pen raulic Fracturing	Produc Reclar	etion (Start/Resume)	Water Shut-Off
		Construction	Recon		Well Integrity Other
Subsequent Report		g and Abandon		orarily Abandon	
Final Abandonment Notice	Convert to Injection Plug	g Back	Water	Disposal	
is ready for final inspection.)					
14. I hereby certify that the foregoing is tru	e and correct. Name (Printed/Typed)				
		Title			
Signature		Date			
	THE SPACE FOR FED	ERAL OR ST	ATE OF	CE USE	
Approved by					
		Title		Г	Date
Conditions of approval, if any, are attached certify that the applicant holds legal or equ which would entitle the applicant to condu	itable title to those rights in the subject le			1	
Title 18 U.S.C Section 1001 and Title 43 U	S.C Section 1212, make it a crime for a	my person knowing	gly and willfu	ılly to make to any de	partment or agency of the United States

any false, fictitious or fraudulent statements or representations as to any matter within its jurisdiction.

(Instructions on page 2)

GENERAL INSTRUCTIONS

This form is designed for submitting proposals to perform certain well operations and reports of such operations when completed as indicated on Federal and Indian lands pursuant to applicable Federal law and regulations. Any necessary special instructions concerning the use of this form and the number of copies to be submitted, particularly with regard to local area or regional procedures and practices, are either shown below, will be issued by or may be obtained from the local Federal office.

SPECIFIC INSTRUCTIONS

Item 4 - Locations on Federal or Indian land should be described in accordance with Federal requirements. Consult the local Federal office for specific instructions.

Item 13: Proposals to abandon a well and subsequent reports of abandonment should include such special information as is required by the local Federal office. In addition, such proposals and reports should include reasons for the abandonment; data on any former or present productive zones or other zones with present significant fluid contents not sealed off by cement or otherwise; depths (top and bottom) and method of placement of cement plugs; mud or other material placed below, between and above plugs; amount, size, method of parting of any casing, liner or tubing pulled and the depth to the top of any tubing left in the hole; method of closing top of well and date well site conditioned for final inspection looking for approval of the abandonment. If the proposal will involve **hydraulic fracturing operations**, you must comply with 43 CFR 3162.3-3, including providing information about the protection of usable water. Operators should provide the best available information about all formations containing water and their depths. This information could include data and interpretation of resistivity logs run on nearby wells. Information may also be obtained from state or tribal regulatory agencies and from local BLM offices.

NOTICES

The privacy Act of 1974 and the regulation in 43 CFR 2.48(d) provide that you be furnished the following information in connection with information required by this application.

AUTHORITY: 30 U.S.C. 181 et seq., 351 et seq., 25 U.S.C. 396; 43 CFR 3160.

PRINCIPAL PURPOSE: The information is used to: (1) Evaluate, when appropriate, approve applications, and report completion of subsequent well operations, on a Federal or Indian lease; and (2) document for administrative use, information for the management, disposal and use of National Resource lands and resources, such as: (a) evaluating the equipment and procedures to be used during a proposed subsequent well operation and reviewing the completed well operations for compliance with the approved plan; (b) requesting and granting approval to perform those actions covered by 43 CFR 3162.3-2, 3162.3-3, and 3162.3-4; (c) reporting the beginning or resumption of production, as required by 43 CFR 3162.4-1(c)and (d) analyzing future applications to drill or modify operations in light of data obtained and methods used.

ROUTINE USES: Information from the record and/or the record will be transferred to appropriate Federal, State, local or foreign agencies, when relevant to civil, criminal or regulatory investigations or prosecutions in connection with congressional inquiries or to consumer reporting agencies to facilitate collection of debts owed the Government.

EFFECT OF NOT PROVIDING THE INFORMATION: Filing of this notice and report and disclosure of the information is mandatory for those subsequent well operations specified in 43 CFR 3162.3-2, 3162.3-3, 3162.3-4.

The Paperwork Reduction Act of 1995 requires us to inform you that:

The BLM collects this information to evaluate proposed and/or completed subsequent well operations on Federal or Indian oil and gas leases.

Response to this request is mandatory.

The BLM would like you to know that you do not have to respond to this or any other Federal agency-sponsored information collection unless it displays a currently valid OMB control number.

BURDEN HOURS STATEMENT: Public reporting burden for this form is estimated to average 8 hours per response, including the time for reviewing instructions, gathering and maintaining data, and completing and reviewing the form. Direct comments regarding the burden estimate or any other aspect of this form to U.S. Department of the Interior, Bureau of Land Management (1004-0137), Bureau Information Collection Clearance Officer (WO-630), 1849 C St., N.W., Mail Stop 401 LS, Washington, D.C. 20240

(Form 3160-5, page 2)

Additional Information

Location of Well

0. SHL: SWSW / 230 FSL / 425 FWL / TWSP: 23S / RANGE: 28E / SECTION: 13 / LAT: 32.2988983 / LONG: -104.0482839 (TVD: 0 feet, MD: 0 feet) PPP: SWSE / 330 FSL / 2640 FEL / TWSP: 23S / RANGE: 29E / SECTION: 18 / LAT: 32.299077 / LONG: -104.040694 (TVD: 8361 feet, MD: 11389 feet) PPP: SESW / 330 FSL / 1320 FWL / TWSP: 23S / RANGE: 28E / SECTION: 13 / LAT: 32.299134 / LONG: -104.040992 (TVD: 8336 feet, MD: 10069 feet) PPP: SESE / 417 FSL / 308 FEL / TWSP: 23S / RANGE: 28E / SECTION: 14 / LAT: 32.2994103 / LONG: -104.0506562 (TVD: 8120 feet, MD: 8220 feet) BHL: SESE / 330 FSL / 10 FEL / TWSP: 23S / RANGE: 29E / SECTION: 18 / LAT: 32.2987506 / LONG: -104.0155448 (TVD: 8511 feet, MD: 19159 feet)

District I 1625 N. French Dr., Hobbs, NM 88240 Phone: (575) 393-6161 Fax: (575) 393-0720 District II 811 S. First St., Artesia, NM 88210 Phone: (575) 748-1283 Fax: (575) 748-9720

<u>District III</u> 1000 Rio Brazos Road, Aztec, NM 87410 Phone: (505) 334-6178 Fax: (505) 334-6170 District IV

1220 S. St. Francis Dr., Santa Fe, NM 87505 Phone: (505) 476-3460 Fax: (505) 476-3462

State of New Mexico

Energy, Minerals & Natural Resources Department OIL CONSERVATION DIVISION 1220 South St. Francis Dr. Santa Fe, NM 87505

Form C-102
Revised August 1, 2011
Submit one copy to appropriate
District Office

☐ AMENDED REPORT

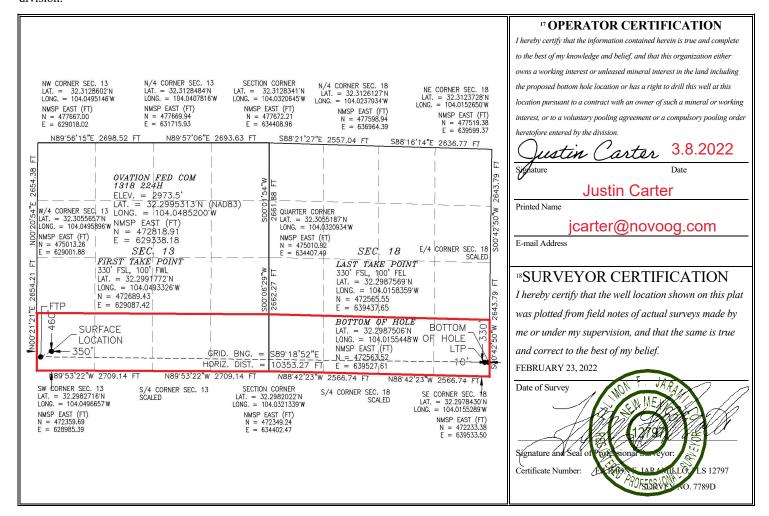
WELL LOCATION AND ACREAGE DEDICATION PLAT

¹ API Number ² Pool Code ³ Pool Name 30-015-49416 15011 Culebra Bluff; Bone Spi				g, South
⁴ Property Code		⁶ Well Number		
		224Н		
⁷ OGRID No.		⁹ Elevation		
372920		2973.5		

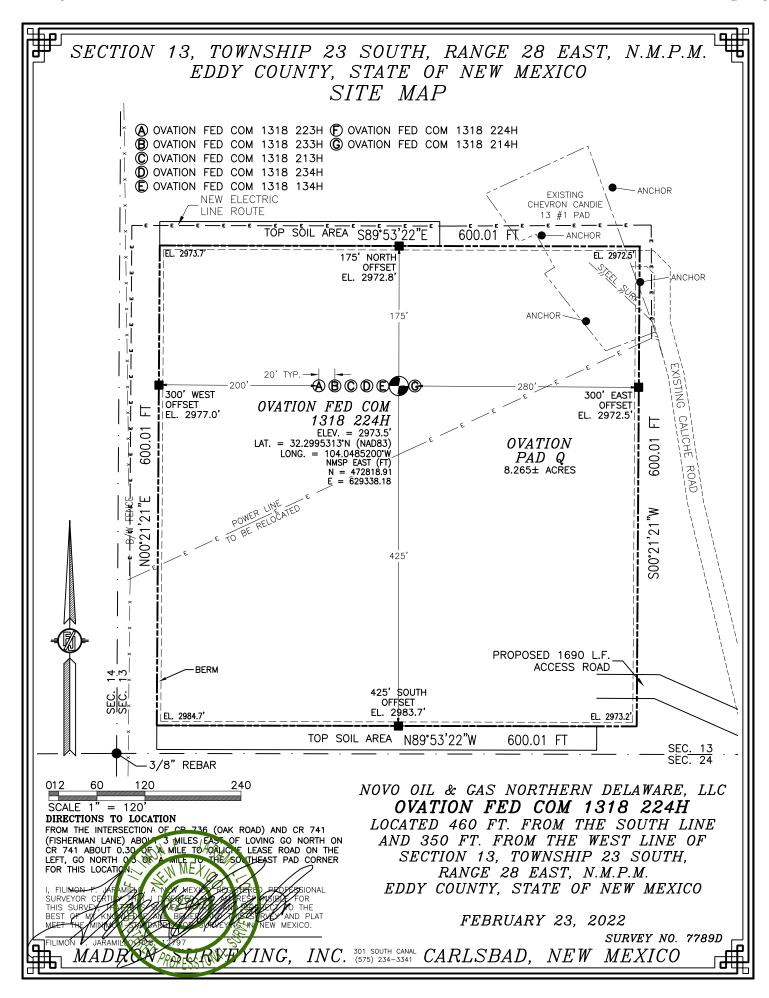
¹⁰ Surface Location

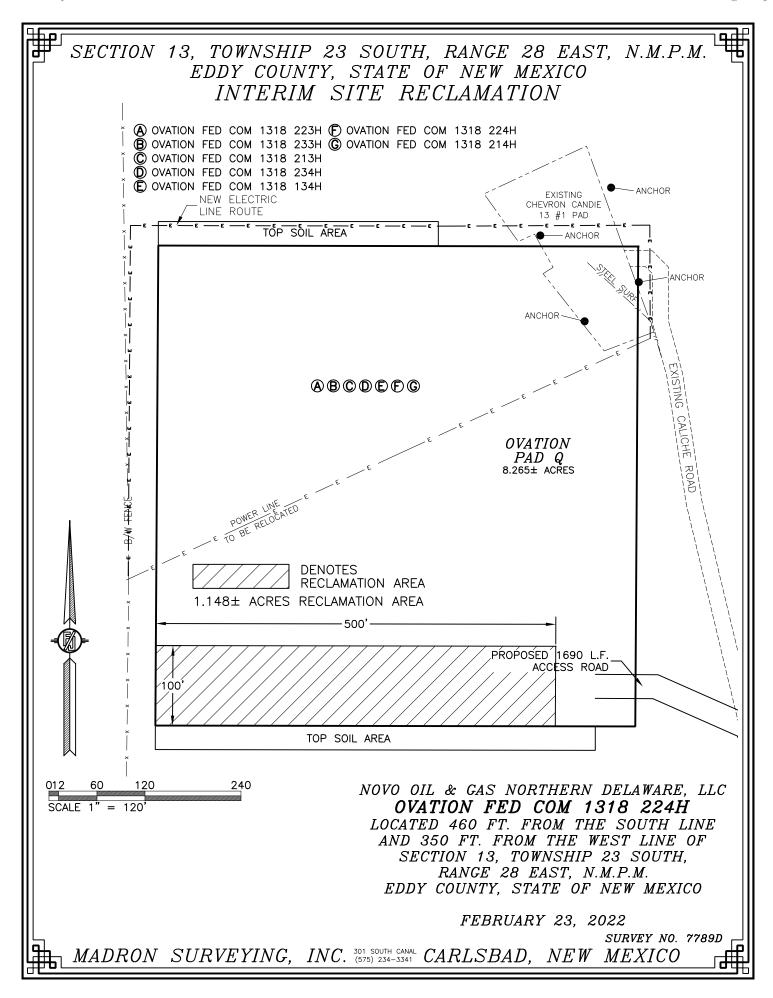
UL or lot no.	Section	Township	Range	Lot Idn	Feet from the	North/South line	Feet from the	East/West line	County	
M	13	23 S	28 E	460		SOUTH	350	WEST	EDDY	
			11 I	Bottom H	lole Location	If Different Fr	om Surface			
UL or lot no.	Section	Township	Range	Lot Idn	Feet from the	North/South line	Feet from the	East/West line	County	
P	18	23 S	29 E		330	SOUTH	10	EAST	EDDY	
12 Dedicated Acre	s ¹³ Joint	or Infill 14	Consolidation	n Code	¹⁵ Order No.					
318 15										

No allowable will be assigned to this completion until all interests have been consolidated or a non-standard unit has been approved by the division.



Inten	nt	As Dril	led											
API #	‡													
Operator Name: NOVO OIL & GAS NORTHERN DELAWARE, LLC						Property Name: OVATION FED COM 1318								Well Number 224H
Kick (Off Point	(KOP)												
UL	Section	Township	Range	Lot	Feet	Fr	rom N	I/S	Feet		From	n E/W	County	
Latit	ude				Longitu	ude							NAD	
First UL M	Take Poir Section 13	Township 23S	Range 28E	Lot	Feet 330		rom N	-	Feet 100		From WES	n E/W ST	County EDDY	
Latit			202		Longitu				100				NAD 83	
Last ⁻ UL P	Take Poin Section 18	t (LTP) Township 23S	Range 29E	Lot	Feet 330	From N		Feet		From E EAST		Count		
Latit			296		Longitu			100		EAST		NAD 83	1	
		defining v	vell for th	ne Hori	zontal S _l	pacing U	Jnit?]				
	ing Unit.	lease prov	ide API if	availal	ole, Ope	rator Na	ame a	and v	vell n	umber	for [Definir	ng well fo	r Horizontal
	erator Na	me:				Proper	rty N	ame	:					Well Number
						1								KZ 06/29/201





District I
1625 N. French Dr., Hobbs, NM 88240
Phone: (575) 393-6161 Fax: (575) 393-0720 District II

811 S. First St., Artesia, NM 88210 Phone:(575) 748-1283 Fax:(575) 748-9720 District III

1000 Rio Brazos Rd., Aztec, NM 87410 Phone:(505) 334-6178 Fax:(505) 334-6170

1220 S. St Francis Dr., Santa Fe, NM 87505 Phone:(505) 476-3470 Fax:(505) 476-3462

State of New Mexico Energy, Minerals and Natural Resources Oil Conservation Division 1220 S. St Francis Dr. **Santa Fe, NM 87505**

CONDITIONS

Action 100262

CONDITIONS

Operator:	OGRID:
NOVO OIL & GAS NORTHERN DELAWARE, LLC	372920
1001 West Wilshire Blvd	Action Number:
Oklahoma City, OK 73116	100262
	Action Type:
	[C-103] NOI Change of Plans (C-103A)

CONDITIONS

Created B	Condition	Condition Date
kpickfor	Adhere to previous NMOCD Conditions of Approval	4/25/2022