

Sundry Print Report
08/07/2024

County or Parish/State: LEA /

U.S. Department of the Interior BUREAU OF LAND MANAGEMENT

Well Name: SD EA 29 FED COM P8 Well Location: T26S / R33E / SEC 29 /

NWNE / 32.0213832 / -103.5911641

NM

Well Number: 9H Type of Well: OIL WELL Allottee or Tribe Name:

STATE COM AREA

**Unit or CA Number:** 

NMNM139733

US Well Number: 3002543268 Operator: CHEVRON USA

INCORPORATED

#### **Notice of Intent**

**Sundry ID: 2804720** 

Type of Submission: Notice of Intent

Type of Action: APD Change

Date Sundry Submitted: 08/05/2024 Time Sundry Submitted: 11:17

Date proposed operation will begin: 08/05/2024

**Procedure Description:** CHEVRON USA INC REQUESTS FOR A POOL CHANGE AS FOLLOWS: OLD POOL SANDERS TANK; UPPER WOLFCAMP NEW POOL: NEEDMORE TANK; UPPER WOLFCAMP PLEASE SEE ATTACHED NEW C102

#### **NOI Attachments**

#### **Procedure Description**

SD\_29\_32\_Fed\_Com\_P8\_9H\_C\_102\_AD\_072924Cert\_20240805111655.pdf

Page 1 of 2

eceived by OCD: 11/6/2024 2:20:29 PM Well Name: SD EA 29 FED COM P8

Well Location: T26S / R33E / SEC 29 /

NWNE / 32.0213832 / -103.5911641

County or Parish/State: LEA/

NM

Well Number: 9H

Type of Well: OIL WELL

**Allottee or Tribe Name:** 

Lease Number: NMNM27506

Unit or CA Name: SD EA 29 32 FED

STATE COM AREA

**Unit or CA Number:** NMNM139733

Zip:

**US Well Number: 3002543268** 

Operator: CHEVRON USA

**INCORPORATED** 

#### **Operator**

I certify that the foregoing is true and correct. Title 18 U.S.C. Section 1001 and Title 43 U.S.C. Section 1212, make it a crime for any person knowingly and willfully to make to any department or agency of the United States any false, fictitious or fraudulent statements or representations as to any matter within its jurisdiction. Electronic submission of Sundry Notices through this system satisfies regulations requiring a

Signed on: AUG 05, 2024 11:17 AM Operator Electronic Signature: CINDY HERRERA-MURILLO

Name: CHEVRON USA INCORPORATED

Title: Permitting Specialist

Street Address: 1616 W. Bender Blvd

State: NM City: Hobbs

Phone: (575) 263-0431

Email address: EEOF@CHEVRON.COM

#### **Field**

**Representative Name:** 

**Street Address:** 

City: State:

Phone:

**Email address:** 

#### **BLM Point of Contact**

**BLM POC Name:** Candy Vigil **BLM POC Title: LIE** 

**BLM POC Phone:** 5752345982 BLM POC Email Address: cvigil@blm.gov

**Disposition:** Approved Disposition Date: 08/07/2024

Signature: Cody Layton Assistant Field Manager

Page 2 of 2

Form 3160-5 (June 2019)

# UNITED STATES DEPARTMENT OF THE INTERIOR

FORM APPROVED
OMB No. 1004-0137
Expires: October 31, 202

. Lease Serial No.	NIMNIMO

BURI	EAU OF LAND MANA	AGEMENT			N. Lease Serial No.	IMNM2	7506
	IOTICES AND REPO	6	6. If Indian, Allottee or Tribe Name				
	form for proposals to Use Form 3160-3 (Al			,			
SUBMIT IN 1	TRIPLICATE - Other instru	ctions on page 2			7. If Unit of CA/Agre		
1. Type of Well							COM AREA/NMNM139733
Oil Well Gas W	_			8	B. Well Name and No	SD EA	29 FED COM P8/9H
2. Name of Operator CHEVRON USA	NCORPORATED			ç	O. API Well No. 3002	543268	
3a. Address PO BOX 1392, BAKER:	SFIELD, CA 93302	3b. Phone No. (incl (661) 633-4000	ude area code)		0. Field and Pool or	Explorat	
4. Location of Well (Footage, Sec., T.,R SEC 29/T26S/R33E/NMP	R.,M., or Survey Description)			1	1. Country or Parish	, State	
12. CHE	CK THE APPROPRIATE BO	OX(ES) TO INDICA	TE NATURE	OF NOTIC	E, REPORT OR OTI	HER DA	TA
TYPE OF SUBMISSION			TYP	E OF ACT	ION		
Notice of Intent	Acidize Alter Casing Casing Repair	Deepen Hydraulic New Cons	Fracturing	Production Reclaring Recon			Water Shut-Off Well Integrity Other
Subsequent Report	Change Plans	Plug and		=	orarily Abandon		
Final Abandonment Notice	Convert to Injection	Plug Back		Water	Disposal		
the Bond under which the work will completion of the involved operation completed. Final Abandonment Notice is ready for final inspection.)  CHEVRON USA INC REQUEST OLD POOL SANDERS TANK; NEW POOL: NEEDMORE TAIL PLEASE SEE ATTACHED NE	ons. If the operation results in tices must be filed only after a STS FOR A POOL CHANG UPPER WOLFCAMP NK; UPPER WOLFCAMP SW C102	a multiple completi all requirements, inc	ion or recomple cluding reclama	etion in a n	ew interval, a Form 3	160-4 m	ust be filed once testing has been
14. I hereby certify that the foregoing is CINDY HERRERA-MURILLO / Ph:	nted/Typed) Titl	Permitting e	Specialist				
Signature (Electronic Submission	Dat	e		08/05/2	024		
	THE SPACE	FOR FEDERA	AL OR STA	ATE OF	CE USE		
Approved by							
Candy Vigil / Ph: (575) 234-5982 /	Approved		Title LIE			Date	08/07/2024
Conditions of approval, if any, are attact certify that the applicant holds legal or ewhich would entitle the applicant to con	equitable title to those rights i		Office CAF	RLSBAD			
Title 18 U.S.C Section 1001 and Title 43				y and willfu	ally to make to any de	epartmer	at or agency of the United States

(Instructions on page 2)

#### **GENERAL INSTRUCTIONS**

This form is designed for submitting proposals to perform certain well operations and reports of such operations when completed as indicated on Federal and Indian lands pursuant to applicable Federal law and regulations. Any necessary special instructions concerning the use of this form and the number of copies to be submitted, particularly with regard to local area or regional procedures and practices, are either shown below, will be issued by or may be obtained from the local Federal office.

#### SPECIFIC INSTRUCTIONS

*Item 4* - Locations on Federal or Indian land should be described in accordance with Federal requirements. Consult the local Federal office for specific instructions.

Item 13: Proposals to abandon a well and subsequent reports of abandonment should include such special information as is required by the local Federal office. In addition, such proposals and reports should include reasons for the abandonment; data on any former or present productive zones or other zones with present significant fluid contents not sealed off by cement or otherwise; depths (top and bottom) and method of placement of cement plugs; mud or other material placed below, between and above plugs; amount, size, method of parting of any casing, liner or tubing pulled and the depth to the top of any tubing left in the hole; method of closing top of well and date well site conditioned for final inspection looking for approval of the abandonment. If the proposal will involve **hydraulic fracturing operations**, you must comply with 43 CFR 3162.3-3, including providing information about the protection of usable water. Operators should provide the best available information about all formations containing water and their depths. This information could include data and interpretation of resistivity logs run on nearby wells. Information may also be obtained from state or tribal regulatory agencies and from local BLM offices.

#### **NOTICES**

The privacy Act of 1974 and the regulation in 43 CFR 2.48(d) provide that you be furnished the following information in connection with information required by this application.

AUTHORITY: 30 U.S.C. 181 et seq., 351 et seq., 25 U.S.C. 396; 43 CFR 3160.

PRINCIPAL PURPOSE: The information is used to: (1) Evaluate, when appropriate, approve applications, and report completion of subsequent well operations, on a Federal or Indian lease; and (2) document for administrative use, information for the management, disposal and use of National Resource lands and resources, such as: (a) evaluating the equipment and procedures to be used during a proposed subsequent well operation and reviewing the completed well operations for compliance with the approved plan; (b) requesting and granting approval to perform those actions covered by 43 CFR 3162.3-2, 3162.3-3, and 3162.3-4; (c) reporting the beginning or resumption of production, as required by 43 CFR 3162.4-1(c)and (d) analyzing future applications to drill or modify operations in light of data obtained and methods used.

ROUTINE USES: Information from the record and/or the record will be transferred to appropriate Federal, State, local or foreign agencies, when relevant to civil, criminal or regulatory investigations or prosecutions in connection with congressional inquiries or to consumer reporting agencies to facilitate collection of debts owed the Government.

EFFECT OF NOT PROVIDING THE INFORMATION: Filing of this notice and report and disclosure of the information is mandatory for those subsequent well operations specified in 43 CFR 3162.3-2, 3162.3-3, 3162.3-4.

The Paperwork Reduction Act of 1995 requires us to inform you that:

The BLM collects this information to evaluate proposed and/or completed subsequent well operations on Federal or Indian oil and gas leases.

Response to this request is mandatory.

The BLM would like you to know that you do not have to respond to this or any other Federal agency-sponsored information collection unless it displays a currently valid OMB control number.

**BURDEN HOURS STATEMENT:** Public reporting burden for this form is estimated to average 8 hours per response, including the time for reviewing instructions, gathering and maintaining data, and completing and reviewing the form. Direct comments regarding the burden estimate or any other aspect of this form to U.S. Department of the Interior, Bureau of Land Management (1004-0137), Bureau Information Collection Clearance Officer (WO-630), 1849 C St., N.W., Mail Stop 401 LS, Washington, D.C. 20240

(Form 3160-5, page 2)

#### **Additional Information**

#### **Location of Well**

 $0. \ SHL: \ NWNE \ / \ 136 \ FNL \ / \ 1682 \ FEL \ / \ TWSP: \ 26S \ / \ RANGE: \ 33E \ / \ SECTION: \ 29 \ / \ LAT: \ 32.0213832 \ / \ LONG: \ -103.5911641 \ (\ TVD: \ 0 \ feet, \ MD: \ 0 \ feet \ )$ 

 $BHL: SWSE \ / \ 174 \ FSL \ / \ 1626 \ FEL \ / \ TWSP: 26S \ / \ RANGE: 33E \ / \ SECTION: 32 \ / \ LAT: 0.0 \ / \ LONG: 0.0 \ ( \ TVD: 0 \ feet, \ MD: 0 \ feet )$ 

1682'

**EAST** 

1625 N. French Dr., Hobbs, NM 88240

Phone: (575) 393-6161 Fax: (575) 393-0720 District II

811 S. First St., Artesia, NM 88210 Phone: (575) 748-1283 Fax: (575) 748-9720

District IV

District III 1000 Rio Brazos Road, Aztec, NM 87410 Phone: (505) 334-6178 Fax: (505) 334-6170

1220 S. St. Francis Dr., Santa Fe, NM 87505 Phone: (505) 476-3460 Fax: (505) 476-3462

State of New Mexico

Energy, Minerals & Natural Resources Department OIL CONSERVATION DIVISION

> 1220 South St. Francis Dr. Santa Fe, NM 87505

Revised August 1, 2011 Submit one copy to appropriate District Office

☐ AMENDED REPORT

LEA

Page 6 of 14

#### WELL LOCATION AND ACREAGE DEDICATION PLAT

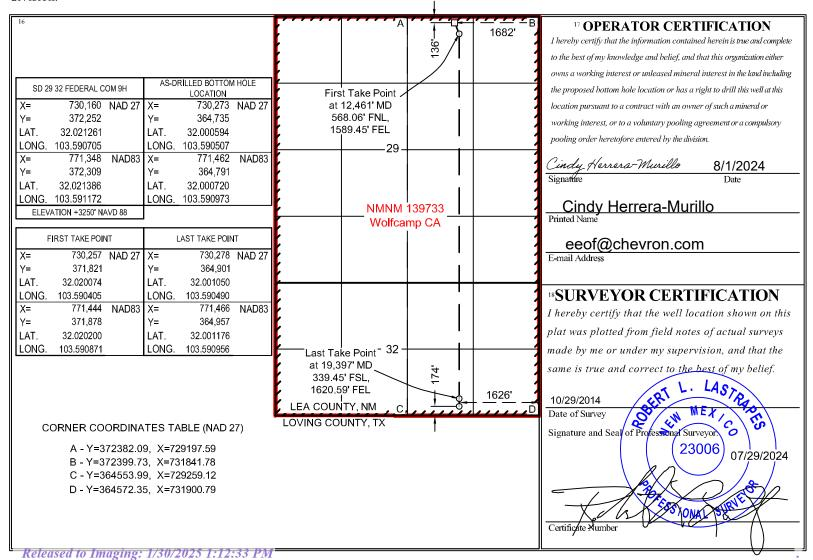
	<sup>1</sup> API Number <sup>2</sup> Pool Code			<sup>3</sup> Pool Name							
	30-025-43268 98308 NEEDMORE TANK;UPPER WC				PER WOLF	FCAMP					
<sup>4</sup> Proper	ty Code			<sup>5</sup> P	roperty Name				6 7	Well Numbe	er
			SD 29 32 FEDERAL COM							9H	
<sup>7</sup> OGR	ID No.			8 O	perator Name					<sup>9</sup> Elevation	
43	23			CHEVE	RON U.S.A. IN	C.				3250'	
	<sup>10</sup> Surface Location										
UL or lot no.	Section	Township	Range	Range Lot Idn Feet from the North/South line Feet from the East/				East/W	est line		County

#### 26 SOUTH 33 EAST, N.M.P.M. 136'

**NORTH** 

	<sup>11</sup> Bottom Hole Location It Different From Surface								
UL or lot no.	Section	Township	Range	Lot Idn	Feet from the	North/South line	Feet from the	East/West line	County
2	32	26 SOUTH	33 EAST, N.M.P.M		174'	SOUTH	1626'	EAST	LEA
12 Dedicated A	cres 13 Join	nt or Infill	<sup>14</sup> Consolidation Code	<sup>15</sup> Order No.					
949.56						I	R-20300		

No allowable will be assigned to this completion until all interests have been consolidated or a non-standard unit has been approved by the division.



#### DisRequived by OCD: 11/6/2024 2:20:29 PM

<sup>13</sup> Joint or Infill

<sup>14</sup> Consolidation Code

1625 N. French Dr., Hobbs, NM 88240 Phone: (575) 393-6161 Fax: (575) 393-0720 District II

811 S. First St., Artesia, NM 88210

12 Dedicated Acres

949.56

Phone: (575) 748-1283 Fax: (575) 748-9720 <u>District III</u>

 $\frac{1000\ Rio\ Brazos\ Road,\ Aztec,\ NM\ 87410}{Phone:\ (505)\ 334\text{-}6178\ Fax:\ (505)\ 334\text{-}6170} \\ \frac{District\ IV}{}$ 

1220 S. St. Francis Dr., Santa Fe, NM 87505 Phone: (505) 476-3460 Fax: (505) 476-3462

#### State of New Mexico

# Energy, Minerals & Natural Resources Department OIL CONSERVATION DIVISION 1220 South St. Francis Dr.

Revised August 1, 2011
Submit one copy to appropriate
District Office

☐ AMENDED REPORT

Page Zofold

#### WELL LOCATION AND ACREAGE DEDICATION PLAT

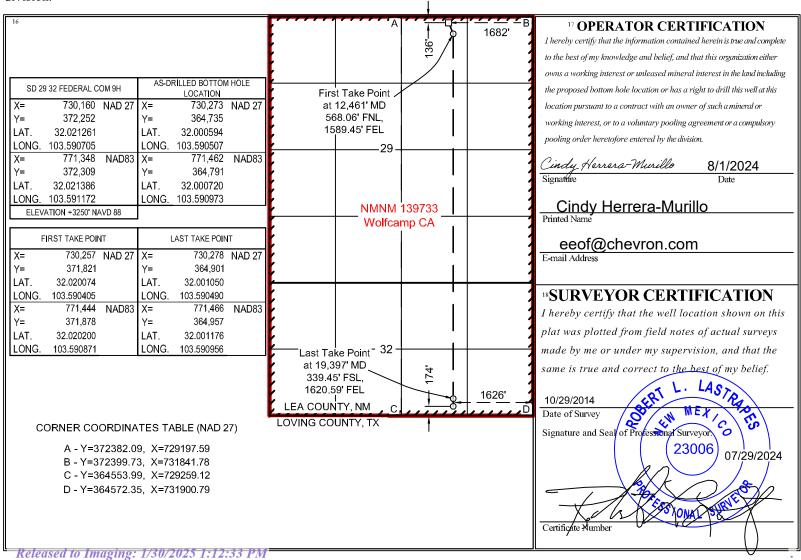
Santa Fe, NM 87505

	<sup>1</sup> API Nun	<sup>1</sup> API Number <sup>2</sup> Pool Cod			<sup>3</sup> Pool Name						
	30-025-43268 98308 NEEDMORE TANK;UPPER WOLFCAMP										
<sup>4</sup> Proper	ty Code		<u>.</u>	<sup>5</sup> P	roperty Name				<sup>6</sup> Well Number		
				SD 29 32	FEDERAL C	OM			9Н		
<sup>7</sup> OGR	ID No.			8 O	perator Name					<sup>9</sup> Elevation	
43	23			CHEVE	CHEVRON U.S.A. INC.					3250'	
				10 Sur	face Locat	ion				_	
UL or lot no.	Section	Township	Range	Lot Idn	Feet from the	North/South line	Feet from the	East/	West line	County	
В	29	26 SOUTH	33 EAST, N.M.P.M.		136'	NORTH	1682'	EA	ST	LEA	
			11 Bottom H	ole Locat	tion If Diff	erent From S	Surface				
UL or lot no.	Section	Township	Range	Lot Idn	Feet from the	North/South line	Feet from the	East/V	West line	County	
2	32	26 SOUTH	33 EAST NMPM		174'	SOUTH	1626'	EA	ST	LEA	

No allowable will be assigned to this completion until all interests have been consolidated or a non-standard unit has been approved by the division.

R-20300

<sup>15</sup> Order No.





U.S. Department of the Interior BUREAU OF LAND MANAGEMENT

Sundry Print Report 14 08/07/2024

Well Name: SD EA 29 FED COM P8 Well Location: T26S / R33E / SEC 29 /

NWNE / 32.0213832 / -103.5911641

County or Parish/State: LEA /

NM

Well Number: 9H Type of Well: OIL WELL Allottee or Tribe Name:

Lease Number: NMNM27506 Unit or CA Name: SD EA 29 32 FED

STATE COM AREA

Unit or CA Number:

NMNM139733

US Well Number: 3002543268 Operator: CHEVRON USA

INCORPORATED

#### **Notice of Intent**

**Sundry ID: 2804720** 

Type of Submission: Notice of Intent

Type of Action: APD Change

Date Sundry Submitted: 08/05/2024 Time Sundry Submitted: 11:17

Date proposed operation will begin: 08/05/2024

**Procedure Description:** CHEVRON USA INC REQUESTS FOR A POOL CHANGE AS FOLLOWS: OLD POOL SANDERS TANK; UPPER WOLFCAMP NEW POOL: NEEDMORE TANK; UPPER WOLFCAMP PLEASE SEE ATTACHED NEW C102

#### **NOI Attachments**

#### **Procedure Description**

SD\_29\_32\_Fed\_Com\_P8\_9H\_C\_102\_AD\_072924Cert\_20240805111655.pdf

Page 1 of 2

eceived by OCD: 11/6/2024 2:20:29 PM Well Name: SD EA 29 FED COM P8

Well Location: T26S / R33E / SEC 29 /

NWNE / 32.0213832 / -103.5911641

County or Parish/State: LEA/

NM

Well Number: 9H

Type of Well: OIL WELL

**Allottee or Tribe Name:** 

Lease Number: NMNM27506

Unit or CA Name: SD EA 29 32 FED

STATE COM AREA

**Unit or CA Number:** NMNM139733

**US Well Number: 3002543268** 

Operator: CHEVRON USA

**INCORPORATED** 

### **Operator**

I certify that the foregoing is true and correct. Title 18 U.S.C. Section 1001 and Title 43 U.S.C. Section 1212, make it a crime for any person knowingly and willfully to make to any department or agency of the United States any false, fictitious or fraudulent statements or representations as to any matter within its jurisdiction. Electronic submission of Sundry Notices through this system satisfies regulations requiring a

Signed on: AUG 05, 2024 11:17 AM Operator Electronic Signature: CINDY HERRERA-MURILLO

Name: CHEVRON USA INCORPORATED

Title: Permitting Specialist

Street Address: 1616 W. Bender Blvd

State: NM City: Hobbs

Phone: (575) 263-0431

Email address: EEOF@CHEVRON.COM

#### **Field**

**Representative Name:** 

**Street Address:** 

City:

State:

Zip:

Phone:

**Email address:** 

#### **BLM Point of Contact**

**BLM POC Name:** Candy Vigil **BLM POC Title: LIE** 

**BLM POC Phone:** 5752345982 BLM POC Email Address: cvigil@blm.gov

**Disposition:** Approved Disposition Date: 08/07/2024

Signature: Cody Layton Assistant Field Manager

Page 2 of 2

Form 3160-5 (June 2019)

# UNITED STATES DEPARTMENT OF THE INTERIOR BUREAU OF LAND MANAGEMENT

FORM APPROVED
OMB No. 1004-0137
Expires: October 31, 202

	Expires.	Octobe
Lease Serial No	)	

					ı,	MINII MINIZ	27300	
Do not use this t	IOTICES AND REPO form for proposals t Use Form 3160-3 (A	,	6. If Indian, Allottee or Tribe Name					
SUBMIT IN	TRIPLICATE - Other instru	uctions on page	e 2		7. If Unit of CA/Agreement, Name and/or No.			
1. Type of Well							COM AREA/NMNM139733	
Oil Well Gas W	Vell Other				8. Well Name and No	SD E	A 29 FED COM P8/9H	
2. Name of Operator CHEVRON USA	\ INCORPORATED				9. API Well No. 3002	254326	8	
3a. Address PO BOX 1392, BAKER	SFIELD, CA 93302		(include area cod	e)	10. Field and Pool or	-	•	
		(661) 633-400	00				VOLFCAMP/SANDERS TANK-	
4. Location of Well (Footage, Sec., T., K SEC 29/T26S/R33E/NMP	?.,M., or Survey Description)	)			<ol> <li>Country or Parish</li> <li>LEA/NM</li> </ol>	, State		
12. CHE	CK THE APPROPRIATE B	OX(ES) TO INI	DICATE NATUR	E OF NOTI	CE, REPORT OR OT	HER D	ATA	
TYPE OF SUBMISSION			TY	PE OF ACT	TION			
Notice of Intent	Acidize	Deep			action (Start/Resume)		Water Shut-Off	
<u> </u>	Alter Casing	= 1	aulic Fracturing	Recla	mation	L	Well Integrity	
Subsequent Report	Casing Repair	=	Construction		mplete		Other	
Final Abandonment Notice	Change Plans Convert to Injection	= ~	and Abandon		orarily Abandon r Disposal			
13. Describe Proposed or Completed O						1 1	1	
is ready for final inspection.)  CHEVRON USA INC REQUES OLD POOL SANDERS TANK; NEW POOL: NEEDMORE TA PLEASE SEE ATTACHED NE	; UPPER WOLFCAMP NK; UPPER WOLFCAMP		ows:					
14. I hereby certify that the foregoing is CINDY HERRERA-MURILLO / Ph:	,	inted/Typed)	Permitting Title	g Specialis	t			
Signature (Electronic Submission	Date		08/05/2	024				
	THE SPACE	FOR FEDI	ERAL OR ST	TATE OF	ICE USE			
Approved by								
Candy Vigil / Ph: (575) 234-5982 /	Approved		Title LIE			Date	08/07/2024	
Conditions of approval, if any, are attack certify that the applicant holds legal or ewhich would entitle the applicant to con	equitable title to those rights			ARLSBAD				
Title 18 U.S.C Section 1001 and Title 4.	3 U.S.C Section 1212, make	it a crime for an	y person knowing	gly and will	fully to make to any d	epartme	ent or agency of the United States	

Title 18 U.S.C Section 1001 and Title 43 U.S.C Section 1212, make it a crime for any person knowingly and willfully to make to any department or agency of the United State any false, fictitious or fraudulent statements or representations as to any matter within its jurisdiction.

(Instructions on page 2)

#### **GENERAL INSTRUCTIONS**

This form is designed for submitting proposals to perform certain well operations and reports of such operations when completed as indicated on Federal and Indian lands pursuant to applicable Federal law and regulations. Any necessary special instructions concerning the use of this form and the number of copies to be submitted, particularly with regard to local area or regional procedures and practices, are either shown below, will be issued by or may be obtained from the local Federal office.

#### SPECIFIC INSTRUCTIONS

*Item 4* - Locations on Federal or Indian land should be described in accordance with Federal requirements. Consult the local Federal office for specific instructions.

Item 13: Proposals to abandon a well and subsequent reports of abandonment should include such special information as is required by the local Federal office. In addition, such proposals and reports should include reasons for the abandonment; data on any former or present productive zones or other zones with present significant fluid contents not sealed off by cement or otherwise; depths (top and bottom) and method of placement of cement plugs; mud or other material placed below, between and above plugs; amount, size, method of parting of any casing, liner or tubing pulled and the depth to the top of any tubing left in the hole; method of closing top of well and date well site conditioned for final inspection looking for approval of the abandonment. If the proposal will involve **hydraulic fracturing operations**, you must comply with 43 CFR 3162.3-3, including providing information about the protection of usable water. Operators should provide the best available information about all formations containing water and their depths. This information could include data and interpretation of resistivity logs run on nearby wells. Information may also be obtained from state or tribal regulatory agencies and from local BLM offices.

#### **NOTICES**

The privacy Act of 1974 and the regulation in 43 CFR 2.48(d) provide that you be furnished the following information in connection with information required by this application.

AUTHORITY: 30 U.S.C. 181 et seq., 351 et seq., 25 U.S.C. 396; 43 CFR 3160.

PRINCIPAL PURPOSE: The information is used to: (1) Evaluate, when appropriate, approve applications, and report completion of subsequent well operations, on a Federal or Indian lease; and (2) document for administrative use, information for the management, disposal and use of National Resource lands and resources, such as: (a) evaluating the equipment and procedures to be used during a proposed subsequent well operation and reviewing the completed well operations for compliance with the approved plan; (b) requesting and granting approval to perform those actions covered by 43 CFR 3162.3-2, 3162.3-3, and 3162.3-4; (c) reporting the beginning or resumption of production, as required by 43 CFR 3162.4-1(c)and (d) analyzing future applications to drill or modify operations in light of data obtained and methods used.

ROUTINE USES: Information from the record and/or the record will be transferred to appropriate Federal, State, local or foreign agencies, when relevant to civil, criminal or regulatory investigations or prosecutions in connection with congressional inquiries or to consumer reporting agencies to facilitate collection of debts owed the Government.

EFFECT OF NOT PROVIDING THE INFORMATION: Filing of this notice and report and disclosure of the information is mandatory for those subsequent well operations specified in 43 CFR 3162.3-2, 3162.3-3, 3162.3-4.

The Paperwork Reduction Act of 1995 requires us to inform you that:

The BLM collects this information to evaluate proposed and/or completed subsequent well operations on Federal or Indian oil and gas leases.

Response to this request is mandatory.

The BLM would like you to know that you do not have to respond to this or any other Federal agency-sponsored information collection unless it displays a currently valid OMB control number.

**BURDEN HOURS STATEMENT:** Public reporting burden for this form is estimated to average 8 hours per response, including the time for reviewing instructions, gathering and maintaining data, and completing and reviewing the form. Direct comments regarding the burden estimate or any other aspect of this form to U.S. Department of the Interior, Bureau of Land Management (1004-0137), Bureau Information Collection Clearance Officer (WO-630), 1849 C St., N.W., Mail Stop 401 LS, Washington, D.C. 20240

#### **Additional Information**

#### **Location of Well**

 $0. \ SHL: \ NWNE \ / \ 136 \ FNL \ / \ 1682 \ FEL \ / \ TWSP: \ 26S \ / \ RANGE: \ 33E \ / \ SECTION: \ 29 \ / \ LAT: \ 32.0213832 \ / \ LONG: \ -103.5911641 \ (\ TVD: \ 0 \ feet, \ MD: \ 0 \ feet \ )$ 

 $BHL: SWSE \ / \ 174 \ FSL \ / \ 1626 \ FEL \ / \ TWSP: 26S \ / \ RANGE: 33E \ / \ SECTION: 32 \ / \ LAT: 0.0 \ / \ LONG: 0.0 \ ( \ TVD: 0 \ feet, \ MD: 0 \ feet )$ 

DisRequived by OCD: 11/6/2024 2:20:29 PM

Section Township

Range

1625 N. French Dr., Hobbs, NM 88240 Phone: (575) 393-6161 Fax: (575) 393-0720 District II

811 S. First St., Artesia, NM 88210 Phone: (575) 748-1283 Fax: (575) 748-9720

District IV

UL or lot no.

District III 1000 Rio Brazos Road, Aztec, NM 87410 Phone: (505) 334-6178 Fax: (505) 334-6170

1220 S. St. Francis Dr., Santa Fe, NM 87505 Phone: (505) 476-3460 Fax: (505) 476-3462 State of New Mexico

Energy, Minerals & Natural Resources Department OIL CONSERVATION DIVISION

> 1220 South St. Francis Dr. Santa Fe, NM 87505

Page 13 of 14 Revised August 1, 2011

Submit one copy to appropriate District Office

East/West line

☐ AMENDED REPORT

County

#### WELL LOCATION AND ACREAGE DEDICATION PLAT

<sup>1</sup> API Number		<sup>2</sup> Pool Code <sup>3</sup> Pool Name				
30-025-43268		98308	98308 NEEDMORE TANK;UPPER WOL			
<sup>4</sup> Property Code		<sup>5</sup> Pr	6 Well Number			
		SD 29 32 FEDERAL COM				
<sup>7</sup> OGRID No.	<sup>8</sup> Operator Name <sup>9</sup> Elevation					
4323		CHEVRON U.S.A. INC. 3250'				
<sup>10</sup> Surface Location						

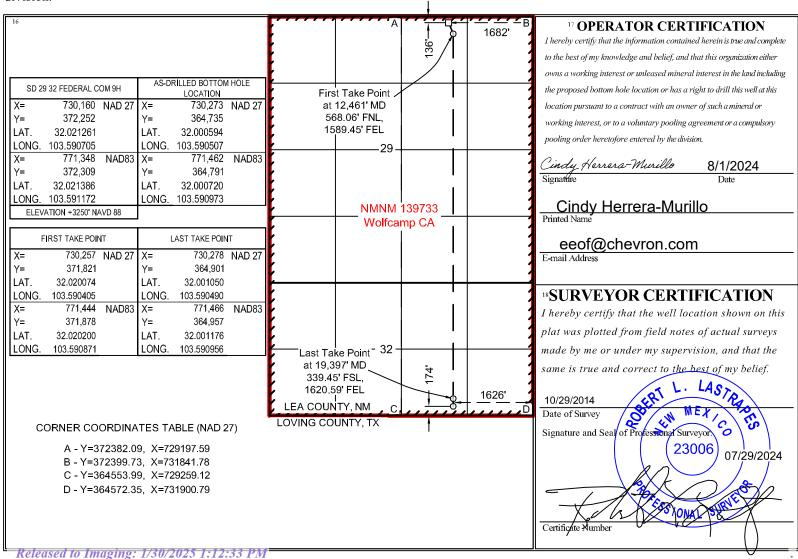
В	29	26 SOUTH	33 EAST, N.M.P.M.		136'	NORTH	1682'	EAST	LEA
	<sup>11</sup> Bottom Hole Location If Different From Surface								
UL or lot no.	Section	Township	Range	Lot Idn	Feet from the	North/South line	Feet from the	East/West line	County
2	32	26 SOUTH	33 EAST, N.M.P.M.		174'	SOUTH	1626'	EAST	LEA
12 Dedicated A	d Acres 13 Joint or Infill 14 Consolidation Code		<sup>14</sup> Consolidation Code	<sup>15</sup> Order No.					
949.56						I	R-20300		

Feet from the

North/South line | Feet from the

Lot Idn

No allowable will be assigned to this completion until all interests have been consolidated or a non-standard unit has been approved by the division.



Sante Fe Main Office Phone: (505) 476-3441

General Information Phone: (505) 629-6116

Online Phone Directory https://www.emnrd.nm.gov/ocd/contact-us

# **State of New Mexico Energy, Minerals and Natural Resources Oil Conservation Division** 1220 S. St Francis Dr. **Santa Fe, NM 87505**

CONDITIONS

Action 400102

#### **CONDITIONS**

Operator:	OGRID:
CHEVRON U S A INC	4323
6301 Deauville Blvd	Action Number:
Midland, TX 79706	400102
	Action Type:
	[C-103] NOI Change of Plans (C-103A)
CONDITIONS	
CONDITIONS	

Created By	1 Condition	Condition Date
pkaut	z None	1/30/2025