District I

1625 N. French Drive, Hobbs, NM 88240

District II

District III

District IV

2040 South Pacheco, Santa Fe, NM 87505

State of New Mexico Energy, Minerals and Natural Resources Department

OIL CONSERVATION DIVISION 2040 South Pacheco Santa Fe, New Mexico 87505

APPLICATION FOR DOWNHOLE COMMINGLING

Revised May 15, 2000 APPLICATION TYPE

Form C-107A

X Single Well Establish Pre-Approved Pools EXISTING WELLBORE

X_Yes ___No

Yates Petroleum Corporation 105 South Fourth Street Operator Address Wager AWG State D 34 9S 26E Chaves Well No. Unit Letter-Section-Township-Range County Lease OGRID No. <u>025575</u> Property Code _____ API No. <u>30-005-63306</u> Lease Type: ___ Federal _X_State

DATA ELEMENT	UPPER ZONE	INTERMEDIATE ZONE	LOWER ZONE
Pool Name	Pecos Slope Abo	Foor Ranch Wolfcamp Gas	Foor Ranch Pre-Permian (Cisco)
Pool Code	82730	76750	76730
Top and Bottom of Pay Section (Perforated or Open-Hole Interval)	4412-4760'	5398-5474	5682-5704'
Method of Production (Flowing or Artificial Lift)	Flowing	Flowing	Flowing
Bottomhole Pressure (Note: Pressure data will not be required if the bottom perforation in the lower zone is within 150% of the depth of the top perforation in the upper zone)	N/A	N/A	N/A
Oil Gravity or Gas BTU (Degree API or Gas BTU)			
Producing, Shut-In or New Zone	Producing	New Zone	Producing
Date and Oil/Gas/Water Rates of Last Production. (Note: For new zones with no production history, applicant shall be required to attach production estimates and supporting data.)	Rates: 88 mcf 0 bo 0 bw	Rates: 50 mcfd 0 bo 0 bw	Rates 71 mcf 0 bo 0 bw
Fixed Allocation Percentage (Note: If allocation is based upon something other than current or past production, supporting data or explanation will be required.)	Oil Gas	Oil Gas 24%	Oil Gas

ADDITIONAL DATA

Are all working, royalty and overriding royalty interests identical in all commingled zones? If not, have all working, royalty and overriding royalty interest owners been notified by certified mail?	Yes_ Yes_	<u>X</u>	No
Are all produced fluids from all commingled zones compatible with each other?	Yes _	<u>X</u>	No
Will commingling decrease the value of production?	Yes		No <u>X</u>
If this well is on, or communitized with, state or federal lands, has either the Commissioner of Public Lands or the United States Bureau of Land Management been notified in writing of this application?	Yes		No
NMOCD Reference Case No. applicable to this well:			
Attachments: C-102 for each zone to be commingled showing its spacing unit and acreage dedication. Production curve for each zone for at least one year. (If not available, attach explanation.) For zones with no production history, estimated production rates and supporting data. Data to support allocation method or formula. Notification list of working, royalty and overriding royalty interests for uncommon interest cases. Any additional statements, data or documents required to support commingling.			

PRE-APPROVED POOLS

If application is to establish Pre-Approved Pools, the following additional information will be required:

List of other orders approving downhole commingling within the proposed Pre-Approved Pools List of all operators within the proposed Pre-Approved Pools Proof that all operators within the proposed Pre-Approved Pools were provided notice of this application. Bottomhole pressure data.

I hereby certify that the	information A	bove is true and	complete to the	best of my know	wledge and belief.
I hereby certify that the	1 1//	1	1	,	J

SIGNATURE WMSW	runge	TITLE	Operations Engineer	DATE	June 25, 2004
TYPE OR PRINT NAME	James W. Pringle			TELEPHONE NO.	(505)-748-4182

ABOVE THIS LINE FOR DIVISION USE ONLY

NEW MEXICO OIL CONSERVATION DIVISION

- Engineering Bureau -






30-005-63306

Wager AWG State #4

THI	·		ICATION CHECKLIS	<u> </u>
	ation Acronym	WHICH REQUIRE PROCESSING	AT THE DIVISION LEVEL IN SANTA FE	is the tree of the tree
Applic	[NSL-Non-Stan [DHC-Down [PC-Poo	idard Location] [NSP-Non-Standa hole Commingling] [CTB-Lease ol Commingling] [OLS - Off-Leas [WFX-Waterflood Expansion] [P	MX-Pressure Maintenance Expansion] [IPI-Injection Pressure Increase]	mmingling] ement]
[1]	TYPE OF API	PLICATION - Check Those Which Location - Spacing Unit - Simultar NSL NSP SD		2004
	Check [B]	One Only for [B] or [C] Commingling - Storage - Measure DHC CTB PLC		ו שור 30
	[C]	Injection - Disposal - Pressure Inco	·	PM
	[D]	Other: Specify		1 24
[2]	NOTIFICATI [A]	ON REQUIRED TO: - Check Tho Working, Royalty or Overridi	se Which Apply, or Does Not Apply ng Royalty Interest Owners	-E
	[B]	Offset Operators, Leaseholde	rs or Surface Owner	
	[C]	Application is One Which Re	quires Published Legal Notice	•
	[D]	Notification and/or Concurrer U.S. Bureau of Land Management - Com	nt Approval by BLM or SLO missioner of Public Lands, State Land Office	
	[E]	For all of the above, Proof of	Notification or Publication is Attached, a	and/or,
	[F]	☐ Waivers are Attached		
[3]		CURATE AND COMPLETE INFO ON INDICATED ABOVE.	ORMATION REQUIRED TO PROC	ESS THE TYPE OF
	al is accurate an		mation submitted with this application for edge. I also understand that no action were submitted to the Division.	
	Note:		vidual with managerial and/or supervisory cap	acity.
James	W. Pringle	James W. Pris	Operations Engineer	6/23/04
Print or	Type Name	Signature	Title	Date

e-mail Address



R-26-E

MARTIN YATES, III 1912 - 1985 FRANK W. YATES 1936 - 1986



105 SOUTH FOURTH STREET ARTESIA, NEW MEXICO 88210-2118

TELEPHONE (505) 748-1471

CHAIRMAN OF THE BOARD
JOHN A. YATES
PRESIDENT
PEYTON YATES
EXECUTIVE VICE PRESIDENT
RANDY G. PATTERSON
SECRETARY
DENNIS G. KINSEY

TREASURER

S. P. YATES

June 25, 2004

David Catanach State of New Mexico OIL CONSERVATION DIVISION 1220 South Saint Francis Drive Santa Fe, NM 87505

Dear Mr. Catanach,

Yates Petroleum Corporation hereby seeks administrative approval to downhole commingle the production from Pecos Slope Abo, Foor Ranch Wolfcamp Gas and the Foor Ranch Pre-Permian (Cisco) pools in our Wager AWG State #4 located in Unit D of Section 34, Township 9 South, Range 26 East, Chaves County.

If you have any questions or need additional information, please call me at (505) 748-4182.

Sincerely,

James W. Pringle Operations Engineer

ames W. Pringle

JWP/cm

Enclosures

MARTIN YATES, III 1912 - 1985 FRANK W. YATES 1936 - 1986



105 SOUTH FOURTH STREET ARTESIA, NEW MEXICO 88210-2118 TELEPHONE (505) 748-1471

S. P. YATES
CHAIRMAN OF THE BOARD
JOHN A. YATES
PRESIDENT
PEYTON YATES
EXECUTIVE VICE PRESIDENT
RANDY G. PATTERSON
SECRETARY
DENNIS G. KINSEY
TREASURER

June 25, 2004

Tim Gum State of New Mexico OIL CONSERVATION DIVISION 811 S. First Street Artesia, NM 88210

Dear Mr. Gum,

Yates Petroleum Corporation hereby seeks administrative approval to downhole commingle the production from Pecos Slope Abo, Foor Ranch Wolfcamp Gas and the Foor Ranch Pre-Permian (Cisco) pools in our Wager AWG State #4 located in Unit D of Section 34, Township 9 South, Range 26 East, Chaves County.

If you have any questions or need additional information, please call me at (505) 748-4182.

Thank you.

Sincerely,

James W. Pringle Operations Engineer

mes W. Pringle

JWP/cm

Enclosures

MARTIN YATES, III 1912 - 1985 FRANK W. YATES 1936 - 1986



105 SOUTH FOURTH STREET ARTESIA, NEW MEXICO 88210-2118 TELEPHONE (505) 748-1471

S. P. YATES
CHAIRMAN OF THE BOARD
JOHN A. YATES
PRESIDENT
PEYTON YATES
EXECUTIVE VICE PRESIDENT
RANDY G. PATTERSON
SECRETARY
DENNIS G. KINSEY
TREASURER

June 25, 2004

Pete Martinez
State of New Mexico
Commissioner of Public Lands
P. O. Box 1148
Santa Fe, NM 87504-1148

Dear Mr. Martinez,

Pursuant to the State Land Office Rule Nos. 1.053, 1.054 and 1.055, you will find enclosed the \$30.00 filing fee and a copy of the commingling application for the Wager AWG State #4...

Should you have any questions, feel free to contact me at (505) 748-4182. Thank you.

Sincerely,

James W. Pringle Operations Engineer

ames W. Pringle

JWP/cm

District I

1625 N. French Dr., Hobbs, NM 88240

State of New Mexico Energy, Minerals & Natural Resources Department

Form C-102 Revised August 15, 2000

District II

District III

811 South First, Artesia, NM 88210

511 South First, Artesia, NM 55210

1000 Rio Brazos Rd., Aztec, NM 87410

<u>District IV</u> 1220 S. St. Francis Dr., Santa Fe, NM 87505

OIL CONSERVATION DIVISION

1220 South St. Francis Dr. Santa Fe, NM 87505

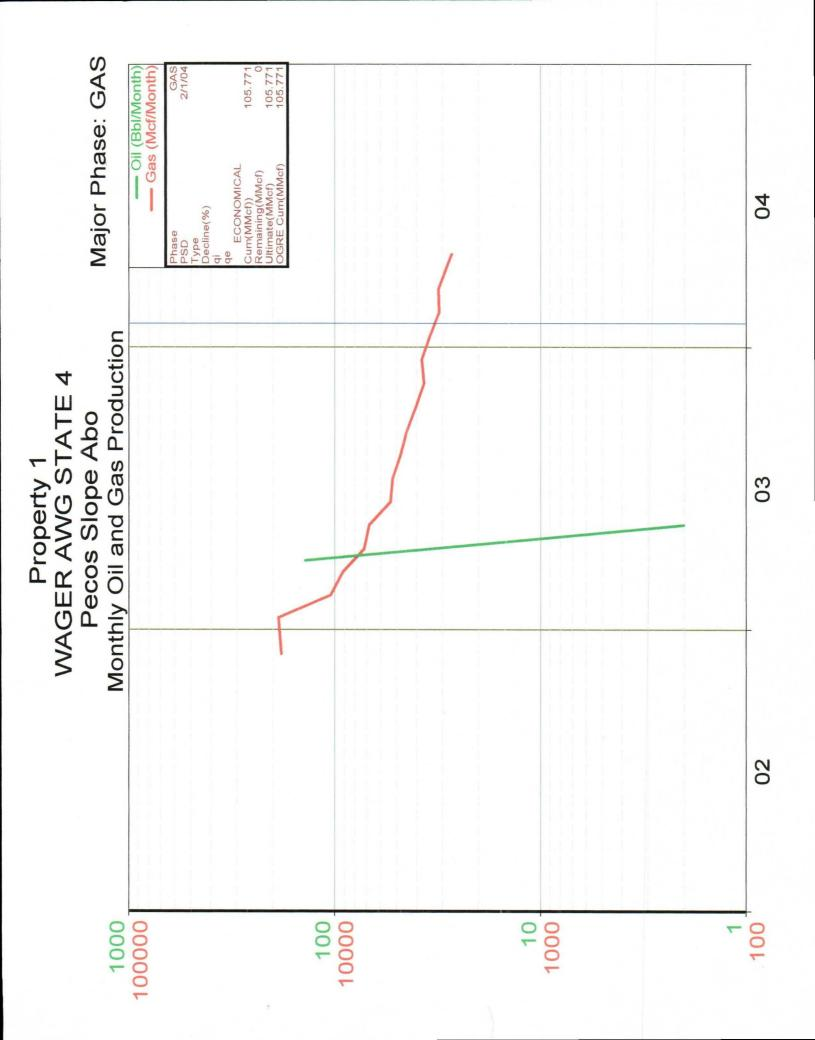
Submit to Appropriate District Office

State Lease - 4 Copies

Fee Lease - 3 Copies

AMENDED REPORT

			WELL LO	OCAT	IOI	N AND ACR	EAGE DEDICA					
Į.	API Numbe							Pool Nat				
	005-633	06						Pecos Slope	Abo			
* Property C	Code			S Property Name Well No								
, , , , , , , , , , , , , , , , , , ,						Wager AW						
OGRID				•		Operator 1				,	Elevation 3786'	
025575	,			-								
r						Surface						
UL or lot no.		Township	• •	Lo	t Idn	Feet from the	North/South line	Feet from the		/West line	County	
D	34	98	26E			660	North	660	West		Chaves	
			¹¹ Be	ottom	Ho	le Location I	f Different From	Surface				
UL or lot no.	Section	Townshi	p Range	Lo	t Idn	Feet from the	North/South line	Feet from the	East/We	st line	County	
12 Dedicated Acres	Joint	or Infill	14 Consolidation	Code	15 Or	rder No.				1		
160												
NO ALLOWA	BLE WILI	BE ASS	IGNED TO THI	S COM	PLET	ION UNTIL ALL	INTERESTS HAVE B	EEN CONSOLIDA	ATED OR A	A NON-ST	ANDARD UNIT	
							BY THE DIVISION					
Î				7		1		¹⁷ OPE	RATOR	CERT	IFICATION	
ò								I hereby certi	fy that the in	nformation	contained herein is	
99 V				ł				true and com	plete to the l	best of my l	mowledge and belief	
– 660 [,] ≯Ċ	1					}		Signature /	7	h.	1.	
000 > -						İ			ur	411	pteus	
								Cherry N	natchus			
								Printed Name				
				1				Engine	ering Te	chniciar	1	
	ļ							Title				
				ŀ						_		
	ŀ			,				Date:	_6/25/04	<u>4</u>		
	ļ											
V	*		and the second second	1				18SURV	EYOR (CERTI	FICATION	
											hown on this plat was	
	l							plotted from f	ield notes of	actual surve	ys made by me or	
	ĺ							1 ' '			ne is true and correct	
	l							to the best of i				
		•		ļ				10 1110 0001 07	, cong.			
	į			1				Date of Survey				
	1			1				Signature and S	eal of Profession	onal Surveyo		
								~~ Grande and D	OI I 101000P			
	į			1								
	į											
	ļ			1		İ		Carifornia N.	nor.			
						1		Certificate Num	XI.			



District I

1625 N. French Dr., Hobbs, NM 88240

State of New Mexico Energy, Minerals & Natural Resources Department

the settlement of the

Form C-102 Revised August 15, 2000

<u>District II</u>

811 South First, Artesia, NM 88210

1000 Rio Brazos Rd., Aztec, NM 87410

OIL CONSERVATION DIVISION 1220 South St. Francis Dr. Santa Fe, NM 87505

Submit to Appropriate District Office

State Lease - 4 Copies

Fee Lease - 3 Copies

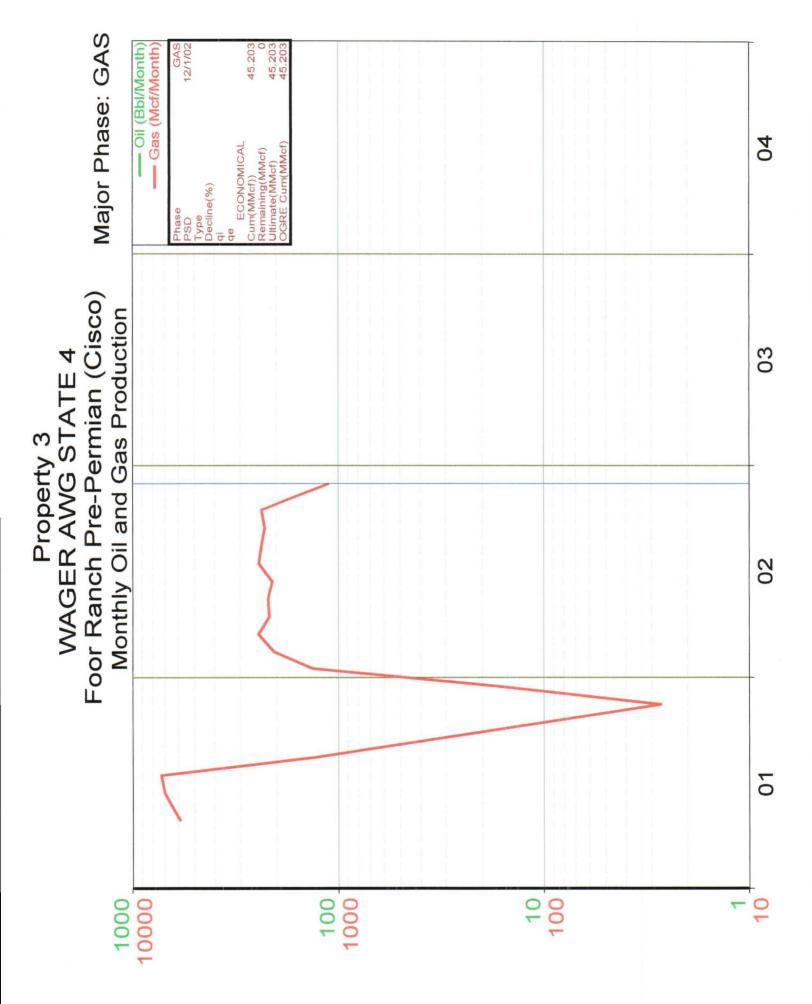
District IV

District III

1220 S. St. Francis Dr., Santa Fe, NM 87505

	AMENDED REPORT

			WELL LO	CATIO	N AND ACE	REAGE DEDICA			
1	API Numbe -005-633					Foor	Pool Nar Ranch Pre-Pe		
4 Property					5 Property		Ranch 1 10-1 C		Well Number
					Wager AW				4
OGRID					8 Operator				Elevation
02557	5		· <u>* </u>			m Corporation			3786'
UL or lot no.	I a	I	T post	7 473	¹⁰ Surface				
D D	34	Township 9S	Range 26E	Lot Idn	Feet from the	North/South line North	Feet from the	East/West line West	County Chaves
		1 /		ttom Ho		If Different From			Chaves
UL or lot no.	Section	Township	Range	Lot Idn	Feet from the	North/South line	Feet from the	East/West line	County
	1	-							
12 Dedicated Acre	s 13 Joint	or Infili	Consolidation C	ode 15 O	der No.				<u> </u>
320									
NO ALLOWA	BLE WILI	L BE ASSIG	NED TO THIS			INTERESTS HAVE B	EEN CONSOLIDA	ATED OR A NON-S	TANDARD UNIT
				HASI	BEEN APPROVE	D BY THE DIVISION	17 OPE	RATOR CERT	PIEICATION
l ~					İ			NATON CEN. fy that the information	
.099	- 1						T	•	knowledge and belief.
– 660, ≯⊜								·	_
000 70							Cherry M	Mersey M. Matchus	atchus)
							Printed Name		
· · · · · · · · · · · · · · · · · · ·	+	<u> </u>					Engine	ering Technicia	n
]						1		
	į						Title	0.105.104	
							Date:	6/25/04	
	:			:			E .		
						TO THE RESIDENCE OF THE PERSON	18SURV	EYOR CERT	FICATION
								y that the well location	
	Į						plotted from fi	ield notes of actual surv	eys made by me or
					,		under my supe	ervision, and that the sa	me is true and correct
							to the best of r	ny belief.	
				 			Date of Survey	od structure 10	
							Signature and S	eal of Professional Surveyo	Jr .
	1								
	-								
	}						Certificate Numb	per	
					l				



<u>District I</u>

1625 N. French Dr., Hobbs, NM 88240

State of New Mexico Energy, Minerals & Natural Resources Department

remark you have the second

Form C-102 Revised August 15, 2000

District II

811 South First, Artesia, NM 88210

District III

OIL CONSERVATION DIVISION 1220 South St. Francis Dr.

Submit to Appropriate District Office

State Lease - 4 Copies

	AMENDED REPORT

1000 Rio Brazos R	kd., Aztec, N	M 87410					Santa l	Fe, N	M 87505			Fee	Lease - 3 Copies
District IV												1	
1220 S. St. Francis	Dr., Santa	Fe, NM 87	505									AME	NDED REPORT
			WE	LL LO	OCA'	TIO	N AND	ACR	REAGE DEDICA	TION PLAT	Γ	!	
1	API Numb	er							- 24.	³ Pool Nan			
30-	-005-633	06							Fo	or Ranch Wol	fcamp Ga	S	
4 Property	Code						5 P:	roperty	Name			6 V	Vell Number
							Wage	r AW	G State				4
OGRID	No.		· · · · · · · · · · · · · · · · · · ·				80	perator	Name			,	Elevation
02557	5						Yates Pe	troleu	m Corporation				3786'
							¹⁰ Su	ırface	Location				
UL or lot no.	Section	Townshi	р	Range	L	ot Idn	Feet f	rom the	North/South line	Feet from the	East/	West line	County
D	34	98		26E		1	660)	North	660	West		Chaves
			<u> </u>	11 B	ottor	n Ho	le Loca	tion l	f Different From	Surface		-	
UL or lot no.	Section	Townshi	p F	Range		ot Idn	Feet from		North/South line	Feet from the	East/Wes	t line	County
		1	`	Ů									
1Z Dedicated Acre	es 13 Joint	or Infill	14 Cons	olidation	Code	115 Or	der No.		<u> </u>				
320													
	DI E WILL	DE 400	I COVERN	TO TIV	0.001	(DI ET	TON I DITT		Difference HALF DE	PN GONGOV ID	mun on A	MONGO	
NO ALLOWA	BLE MILI	BE ASS	IGNED	10 1HI					INTERESTS HAVE BE DBY THE DIVISION	EN CONSOLIDA	TED OR A	NON-S1	ANDARD UNIT
i i	T			1	_			1		17 OPEI	RATOR	CFRT	TFICATION
· ·										5 i	-	-	contained herein is
099	1										•		cnowledge and belief.
¥	ļ									_	A	•	-
— eeo, ≯O	1									Signature	Lohh	M	atchus)
	1									Cherry M	latchus	The same	mun
										Printed Name	_	-	
,					$oldsymbol{ol}}}}}}}}}}}}}}}}}}$							و ما داد ما	_
	ŀ									Engine	ering Tec	nniciar	1
										Title			
											0/05/04		
										Date:	<u>6/25/04</u>		
	1												
	l									1			
		• • • •			Î				, t	18SURVI	EYOR (ERTI	FICATION
													hown on this plat was
										' "			eys made by me or
										' ' '	·		ne is true and correct
												nai ine sun	IL IS II IE WIN COITECT
	ļ									to the best of n	чу ренеј.		
	1												
					+					Date of Survey			
										Signature and Se	al of Profession	nal Surveyor	•
										- [
								ļ					
										1			
	İ							- 1					
	ĺ									Certificate Numb	er		

The Foor Ranch Wolfcamp Gas is a new zone and production curves are not available.

YATES PETROLEUM CORPORATION (505) 748-1471 105 SO. 4TH - ARTESIA, NEW MEXICO - 88210

95692

30.00 **NET AMOUNT PAYABLE** THE ATTACHED CHECK IS IN FULL SETTLEMENT OF INVOICES LISTED ABOVE. PLEASE DETACH THIS VOUCHER BEFORE DEPOSITING CHECK. NO RECEIPT NECESSARY. FOR CHECK ಂ DISCOUNT TOTAL 30.08 INVOICE AMOUNT 06/04 COMMINGLE WAGER #4 INVOICE NUMBER 1 - YOUR INVOICE 2 - YOUR CREDIT MEMO cope

95692



Bank of America

32-2

ARTESIA. NEW MEXICO - 88210

DATE 6/22/2004VENDOR NO. 570495

PAY TO THE ORDER OF:

MARTINEZ, PETE STATE OF NH COMMISSIONER OF

PC BOX 1148 SANTA TE

STECA 1148

AMOUNT

#0995692# #111000025# 0047907510