ABOVE THIS LINE FOR DIVISION USE ONLY

NEW MEXICO OIL CONSERVATION DIVISION

- Engineering Bureau -

1220 South St. Francis Drive, Santa Fe, NM 87505





ADMINISTRATIVE APPLICATION CHECKLIST

THIS CHECKLIST IS MANDATORY FOR ALL ADMINISTRATIVE APPLICATIONS FOR EXCEPTIONS TO DIVISION RULES AND REGULATIONS WHICH REQUIRE PROCESSING AT THE DIVISION LEVEL IN SANTA FE Application Acronyms: INSL-Non-Standard Location] [NSP-Non-Standard Proration Unit] [SD-Simultaneous Dedication] [DHC-Downhole Commingling] [CTB-Lease Commingling] [PLC-Pool/Lease Commingling] [PC-Pool Commingling] [OLS - Off-Lease Storage] [OLM-Off-Lease Measurement] [WFX-Waterflood Expansion] [PMX-Pressure Maintenance Expansion] [SWD-Salt Water Disposal] [IPI-Injection Pressure Increase] [EOR-Qualified Enhanced Oil Recovery Certification] **[PPR-Positive Production Response]** [1] **TYPE OF APPLICATION** - Check Those Which Apply for [A] Location - Spacing Unit - Simultaneous Dedication \neg NSL \neg NSP \neg SD Check One Only for [B] or [C] Commingling - Storage - Measurement [B] \square CTB \square PLC \square PC DHC [C] Injection - Disposal - Pressure Increase - Enhanced Oil Recovery ☐ WFX ☐ PMX ☐ SWD ☐ IPI ☐ EOR ☐ PPR [D]Other: Specify [2] **NOTIFICATION REQUIRED TO:** - Check Those Which Apply, or \square Does Not Apply Working, Royalty or Overriding Royalty Interest Owners [A][B] Offset Operators, Leaseholders or Surface Owner [C] Application is One Which Requires Published Legal Notice [D]Notification and/or Concurrent Approval by BLM or SLO U.S. Bureau of Land Management - Commissioner of Public Lands, State Land Office E For all of the above, Proof of Notification or Publication is Attached, and/or, [F] Waivers are Attached [3] SUBMIT ACCURATE AND COMPLETE INFORMATION REQUIRED TO PROCESS THE TYPE OF APPLICATION INDICATED ABOVE. [4] CERTIFICATION: I hereby certify that the information submitted with this application for administrative approval is accurate and complete to the best of my knowledge. I also understand that no action will be taken on this application until the required information and notifications are submitted to the Division. Note: Statement must be completed by an individual with managerial and/or supervisory capacity. Malley . Print or Type Name Signature Title Date

e-mail Address

RB OPERATING COMPANY

777 MAIN STREET, SUITE 800 FORT WORTH, TEXAS 76102 817.870.2601 817.870.2316 (FAX)

January 21, 2005

State of New Mexico Energy, Minerals and Natural Resources Department Oil Conservation Division 1220 South St. Francis Dr. Santa Fe, NM 87505

Re: South Culebra Bluff 3-B Tank Battery Eddy County, NM

Gentlemen:

RB Operating Company requests administrative approval for commingling of production of the following wells located in Section 23, T23S, R28E, Eddy County, NM:

| WELL | API Number |
|---------------------------|--------------|
| Donaldson Community 'A' 1 | 30-015-22404 |
| SCB 23-15 | 30-015-33783 |
| SCB 23-5 | 30-015-26294 |
| SCB 23-4 | 30-015-26285 |
| SCB 23-13 | 30-015-30164 |
| SCB 3-B | 30-015-22700 |

The current SCB 3-B Tank Battery services the production from the Donaldson Community 'A' 1 well and the SCB 3-B well. RB Operating is requesting the consolidation of the Tank Batteries for the wells listed above into the SCB 3-B Tank Battery. The new proposed SCB 3-B Tank Battery will have separate oil, water, and gas metering of the Donaldson Community 'A' 1 and the SCB 23-15 wells, which have diversity of ownership from the other wells producing into the Tank Battery. The SCB 23-5, SCB 23-4, SCB 23-13, and the SCB 3-B wells (which have identical ownership) will be metered through common oil, water, and gas meters, but these wells will also be tested through a test separator with separate oil, water, and gas meters to obtain accurate well tests. Thus, all wells in the proposed SCB 3-B Tank Battery will be metered for oil, gas, and water prior to commingling production in the oil and water tanks. All meters in the SCB 3-B Tank Battery will be calibrated on a regular basis per API and NMOCD specifications. A schematic of the proposed SCB 3-B Tank Battery is also attached.

The royalty owners, overriding royalty owners, working interest owners, and the NMOCD have been notified of this proposal by certified mail (please see attached receipt list).

The commingling of production into the SCB 3-B Tank Battery is proposed to reduce operating expenses for the above referenced wells, resulting in an increase in the economic life of the wells. We understand that the requested approval will not constitute the granting of any right-of-way or construction rights not granted by the lease instrument.

Should you have any questions, please do not hesitate to contact me at 817.870.2601.

Very truly yours,

Bill Frey

Engineering Consultant

Enclosures

XC: Royalty Owners

Overriding Royalty Interest Owners

Working Interest Owners

District I 1625 N. French Drive, Hobbs, NM 88240 District II

1301 W. Grand Ave, Artesia, NM 88210 District III

1000 Rio Brazos Road, Aztec, NM 87410 **District IV** 1220 S. St Francis Dr, Santa Fe, NM

State of New Mexico Energy, Minerals and Natural Resources Department

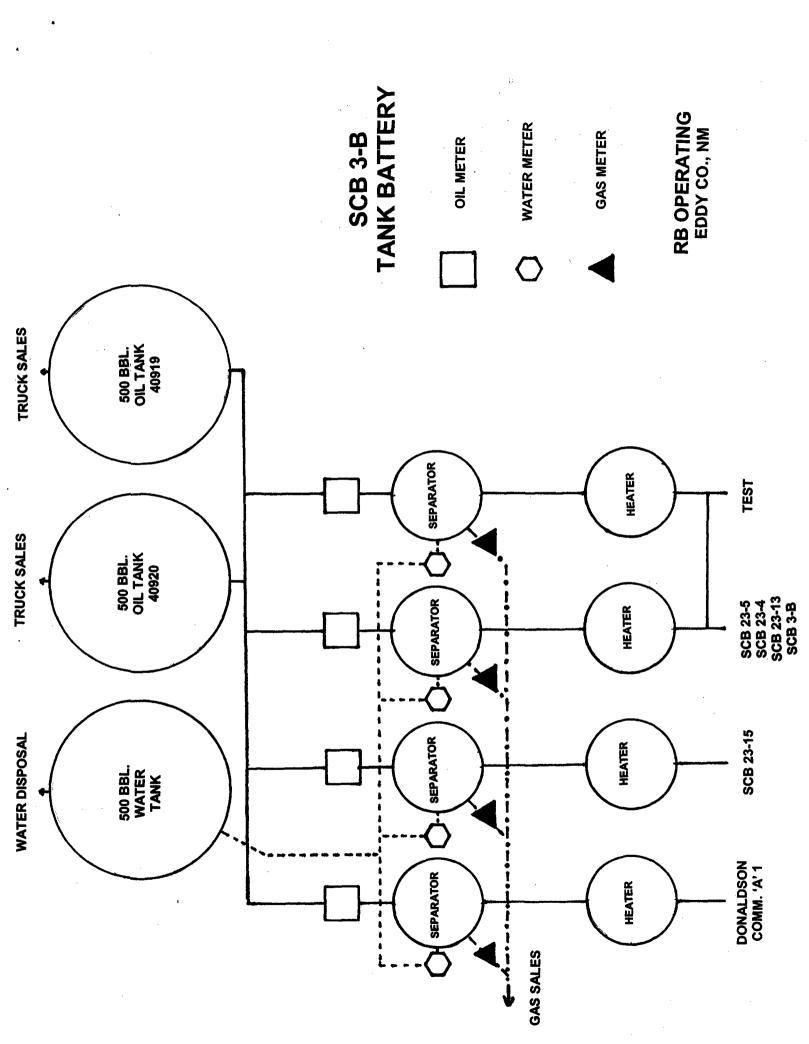
Form C-107-B Revised June 10, 2003

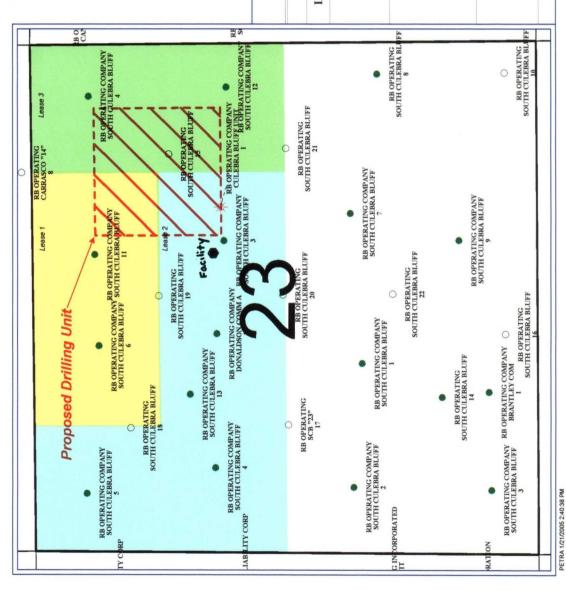
OIL CONSERVATION DIVISION

1220 S. St Francis Drive Santa Fe, New Mexico 87505

Submit the original application to the Santa Fe office with one copy to the appropriate District Office.

| APPLICATION | <u>ON FOR SURFACE (</u> | COMMINGLING | (DIVERSE | <u>OWNERSHIP)</u> | |
|--|--|---|----------------------|---|----------------|
| | Operating Company | | | | |
| | Main Street Suite 800 | Fort Worth TX 7 | 5102 | | |
| APPLICATION TYPE: | | | | | |
| ☑ Pool Commingling ☐ Lease Comm | ningling Pool and Lease Cor | mmingling Off-Lease | Storage and Measur | ement (Only if not Surfa | ce Commingled) |
| LEASE TYPE: | State Fede | | | | |
| Is this an Amendment to existing the Have the Bureau of Land Manager ☐ Yes ☒ No | | | | | ningling |
| | ` ' | L COMMINGLIN s with the following in | | | |
| (1) Pool Names and Codes | Gravities / BTU of Non-Commingled Production | Calculated Gravities / BTU of Commingled Production | | Calculated Value of Commingled Production | Volumes |
| Loving; Brushy Canyon, East 40350 | 40.9/1316 | 40.9/1316 | | | |
| | |] | | | |
| _ | |] | | | |
| | |] | | | |
| (2) Are any wells producing at top a | | | | | |
| (3) Has all interest owners been noti (4) Measurement type: ☑Meterin (5) Will commingling decrease the v | ng Other (Specify) | _ | | ng should be approved | |
| | • • | SE COMMINGLIN s with the following in | | | |
| Pool Name and Code. Is all production from same sour Has all interest owners been notified Measurement type: \square \squ | | | ⊠Yes □No |) | |
| | ` , | LEASE COMMIN | | | |
| (1) Complete Sections A and E. | Please attach sneet | s with the following in | itormation | | |
| | | | 220 | | |
| | (D) OFF-LEASE ST | | | | |
| (1) Is all production from same sour | | ets with the following | information | | |
| (2) Include proof of notice to all inte | — | · · · · · · · · · · · · · · · · · · · | | | |
| (E |) ADDITIONAL INFO | RMATION (for all | application ty | nes) | |
| (1) | | s with the following in | | —————————————————————————————————————— | |
| (1) A schematic diagram of facility, | | | | | |
| (2) A plat with lease boundaries sho (3) Lease Names, Lease and Well N | | ons. Include lease numbe | rs if Federal or Sta | e lands are involved. | |
| I hereby certify that the information ab | ove is true and complete to the | best of my knowledge an | d belief. | | |
| SIGNATURE: Lengli (. | \mathcal{A}_{τ} . | TLE: <u>Sr. Engineering T</u> | | DATE: | 01/14/2005 |
| TYPE OR PRINT NAME Linda C S | tiles | | TEL | EPHONE NO.: <u>817/8</u> | 10-1908 |
| E-MAIL ADDRESS: <u>lstiles@range</u> | resources.com | | | | |

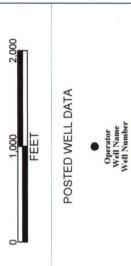




RB OPERATING

EDDY COUNTY, NEW MEXICO

LEASE OWNERSHIP SURFACE CO-MINGLED



WELL SYMBOLS
Location Only

Location OnlyOil WellGas Well

January 21, 2005

ML 02.04

7-238- R 28E

RB OPERATING EDDY COUNTY, NEW MEXICO LEASE OWNERSHIP SURFACE COMINGLING

| INTEREST OWNER | ATTENTION LINE | STREET ADDRESS | STATE ADDRESS | STATE ZIP CODE | STATE ZIP CODE CERTIFIED MAIL RECEIPT |
|---|----------------|------------------------|------------------|----------------|---|
| CHESAPEAKE PERMIAN LP | | P O BOX 960161 | OKLAHOMA CITY OK | 73196-0161 | 7001 1940 0004 6561 2262 |
| DONALD PAAPE | | P O BOX 3 | FORT DAVIS TX | 79734 | 7001 1940 0004 6561 2279 |
| STENNIS FAMILY TRUST, MARIA STENNIS TRUSTEE | | 200 MICHELLE DRIVE | SANTA FE NM | 87501 | 7001 1940 0004 6561 2286 |
| JOHNNY L REID & JACKIE L REID | | 245 E LONDON RD | LOVING NM | 88256 | 7001 1940 0004 6561 2293 |
| LUCILLE PAAPE | | 14911 WUNDERLICH #1807 | HOUSTON TX | 77069 | 7001 1940 0004 6561 2309 |