PELEITS0030707	RECEIVED: 10/25/17	REVIEWER: LRL	TYPE: NSL	APP NO: pLEL1730036787
----------------	--------------------	---------------	-----------	------------------------

ABOVE THIS TABLE FOR OCD DIVISION USE ONLY

NEW MEXICO OIL CONSERVATION DIVISION

- Geological & Engineering Bureau -



1220 South St. Francis Drive, Sar	
ADMINISTRATIVE APPLICATION ADMINISTRATIVE ADMINISTRATI	TION CHECKLIST
THIS CHECKLIST IS MANDATORY FOR ALL ADMINISTRATIVE APPLI REGULATIONS WHICH REQUIRE PROCESSING AT TI	CATIONS FOR EXCEPTIONS TO DIVISION RULES AND
Applicant: Cimarex Energy Co	OGRID Number: 215099
Well Name: Triste Draw 25 Federal Com 2 3#13H	API: 30-025-44001
Pool: Triste Draw Bone Spring	Pool Code: 96603
SUBMIT ACCURATE AND COMPLETE INFORMATION REQUINDICATED BEI	
1) TYPE OF APPLICATION: Check those which apply for [A. Location – Spacing Unit – Simultaneous Dedication NSL NSP (PROJECT AREA)	
B. Check one only for [1] or [1] [1] Commingling – Storage – Measurement DHC DTB PLC PC [11] Injection – Disposal – Pressure Increase – Enl WFX PMX SWD	OLS OLM nanced Oil Recovery OR PPR FOR OCD ONLY
 2) NOTIFICATION REQUIRED TO: Check those which approximate the control of the control o	Notice Complete Application Content Complete
3) CERTIFICATION: I hereby certify that the information sadministrative approval is accurate and complete to understand that no action will be taken on this applications are submitted to the Division.	the best of my knowledge. I also
Note: Statement must be completed by an individual w	ith managerial and/or supervisory capacity.
	October 25, 2017
Zoe E. Lees	Date
Print or Type Name	505 040 1000
1.5.2	S05-848-1800 Phone Number
Signature	zel@modrall.com e-mail Address
3.3.3.3	a



LAWYERS

October 25, 2017

Jennifer L. Bradfute 505.848.1845 Fax: 505.848.1882 jlb@modrall.com

David Catanach
Oil Conservation Division
New Mexico Department of Energy,
Minerals and Natural Resources
1220 South Saint Francis Drive
Santa Fe, New Mexico 87505

Re: Application of Cimarex Energy Co. for administrative approval of unorthodox well location for its Triste Draw 25 Federal Com 25-23S-32E #13H well located in the E/2 of the W/2 of Section 25, Township 23 South, Range 32 East, N.M.P.M., Lea County, New Mexico (the "Well").

Dear Mr. Catanach:

Cimarex Energy Co. ("Cimarex") (OGRID No. 215099) administrative approval of an unorthodox well location ("NSL") for Triste Draw 25 Federal Com 25-23S-32E #13H well (API No. 30-025-44001) to be completed within the Triste Draw Bone Spring pool (Pool Code 96603) underlying the E/2 of the W/2 of Section 25, Township 23S, Range 32E, N.M.P.M., Lea County, New Mexico. A C-102 for the Well is attached as Exhibit A. This is a horizontal Well that will be drilled as follows:

Triste Draw 25 Federal Com 25-23S-32E #13H

- <u>Surface Hole Location</u>: 560 feet from the South line and 2370 feet from the West line of Section 25, Township 23 South, Range 32 East;
- <u>First Perforation Point</u>: 960 feet from the South line and 1610 feet from the West line of Section 25, Township 23 South, Range 32 East;
- <u>Last Perforation Point and Bottom Hole Location</u>: 330 feet from the North line and 1610 feet from West line of Section 25, Township 23 South, Range 32 East.

Cimarex is requesting this NSL in order to efficiently produce its interests in Section 25, and has included as Exhibit B a letter from an engineer explaining why this application is needed. This Well will produce from the Triste Draw Bone Spring pool (Pool Code 96603). There are no special pool rules for this pool, and thus the setback requirements under Rule 19.15.15.9 of 330' apply.

Modrall Sperling Roehl Harris & Sisk P.A.

Bank of America Centre 500 Fourth Street NW Suite 1000 Albuquerque, New Mexico 87102

PO Box 2168 Albuquerque, New Mexico 87103-2168 The completed interval for the proposed Well is closer than 330' from the boundary of the project area. The unorthodox location will encroach towards the W/2 of the W/2 of Section 25, Township 23 South, Range 32 East, and the SW/4 of the SW/4 Section 24, Township 23 South, Range 32 East. A map showing the surrounding ownership and the project area for the proposed well in relation to adjoining spacing units is attached as Exhibit C.

A list of the parties affected by the encroachment is attached as Exhibit D. Each of these parties has been provided notice of this application by certified mail, return receipt requested, advising them that if they have an objection to the location of this Well, it must be filed with the New Mexico Oil Conservation Division within 20 days of the mailing of this notice. In addition, a copy of this application has also been provided to the New Mexico State Land Office.

Your attention to this matter is appreciated.

Sincerely.

Zoë E. Lees

Attorney for Cimarex Energy Co.

W3066745.DOC

<u>District 1</u>
1625 N. French Dr., Hobbs, NM 88240
Phone: (575) 393-6161 Fax: (575) 393-0720
<u>District 11</u>
811 S. First St., Artesia, NM 88210
Phone: (575) 748-1283 Fax: (575) 748-9720
District III

1000 Rio Brazos Road, Aztec, NM 87410 Phone: (505) 334-6178 Fax: (505) 334-6170 District IV

1220 S. St. Francis Dr., Santa Fe, NM 87505 Phone: (505) 476-3460 Fax: (505) 476-3462

Township

Range

Lot Idn

UL or lot no.

State of New Mexico Energy, Minerals & Natural Resources Department OIL CONSERVATION DIVISION 1220 South St. Francis Dr. Santa Fe, NM 87505

Form C-102 Revised August 1, 2011 Submit one copy to appropriate District Office

☐ AMENDED REPORT

County

WELL LOCATION AND ACREAGE DEDICATION PLAT

30-025-4400	2 Pool Code 96603				
⁴ Property Code 39851	TRIST	6 Well Number 13H			
⁷ ogrid n₀. 215099	CIN	Operator Name CIMAREX ENERGY CO.			
		"Conferent and a			

Surface Location

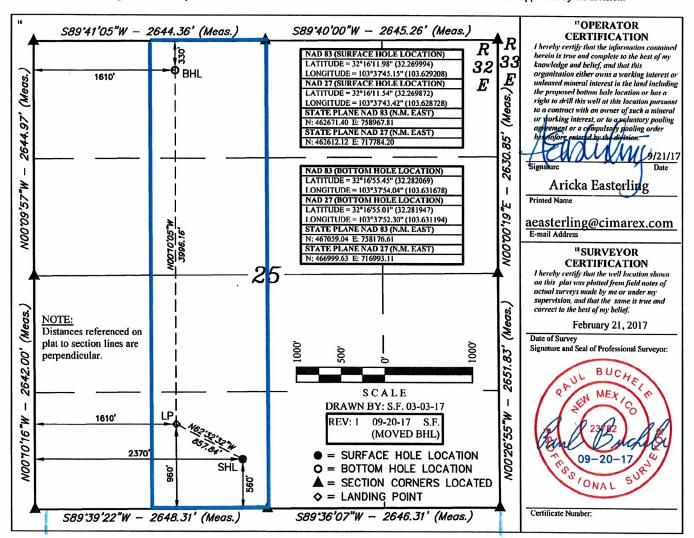
Feet from the North/South line

Feet from the

	N	25	238	32E		560	SOUTH	2370	WEST	LEA
	The state of the s									
Bottom Hole Location If Different From Surface										
	UI. or lot no.	Section	Township	Range	Lot Idn	Feet from the	North/South line	Foot from the	Fact/West line	Country

UI. or lot no. C 25 23S 32E Lot Idn Feet from the North/South line Feet from the North/South line North/South line Feet from the North/South line North/South l

No allowable will be assigned to this completion until all interests have been consolidated or a non-standard unit has been approved by the division.





October 25, 2017

VIA CERTIFIED MAIL

RETURN RECEIPT REQUESTED

TO AFFECTED PARTIES

Re: Application of Cimarex Energy Co. for administrative approval of unorthodox well location for its Triste Draw 25 Federal Com 25-23S-32E #13H well located in the E/2 of the W/2 of Section 25, Township 23 South, Range 32 East, N.M.P.M., Lea County, New Mexico (the "Well").

Ladies and Gentlemen:

Enclosed in the notice is a copy of the above referenced application filed with the New Mexico Conservation Division on this date. Any objections that you have to this application must be filed in writing with the New Mexico Oil Conservation Division, 1220 South St. Francis Drive, Santa Fe, New Mexico 87505, within twenty (20) days from the date the Division receives the above referenced application may be administratively approved by the Division.

If you have any questions concerning this application, please contact:

Aricka Easterling Cimarex Energy Co. 600 N. Marienfeld Street, Suite 600 Midland, TX 79701

Phone No.: (918) 560-7060

If you have no objection to this application, please sign the waiver as indicated below and return the original. Your assistance and cooperation in this matter are appreciated.

Attorney for Cimarex Energy Co.

Modrall Sperling Roehl Harris & Sisk P.A.

Zoë F. Lees

505.848.1859 Fax: 505.848.9710 zel@modrall.com

500 Fourth Street NW Suite 1000 Albuquerque, New Mexico 87102

PO Box 2168 Albuquerque, New Mexico 87103-2168

Tel: 505.848.1800 www.modrall.com

WAIVER

hereby waives objection to the above
referenced Application for an Unorthodox Location for Triste Draw 25 Federal
Com 25-23S-32E #13H well located in the E/2 of the W/2 of Section 25,
Township 23 South, Range 32 East, N.M.P.M., Lea County, New Mexico.
Dated:
Signature
Signature



Cimarex Energy Co.
202 S. Cheyenne Ave, Ste 1000; Tulsa, OK 74103 ♦ (432) 620-1936
• A NYSE Listed Company • "XEC"

October 20, 2017

Mr. Michael McMillian New Mexico Oil Conservation Division 1220 South Francis Drive Santa Fe, NM 87505

Re:

Non-Standard Location Application

Triste Draw 25 Federal 11H – 30-025-43997 Triste Draw 25 Federal 12H – 30-025-43998 Triste Draw 25 Federal 13H – 30-025-44001

Lea County, NM

Dear Mr. McMillian:

Cimarex Energy Co. respectfully requests administrative approval of the non-standard location application for the Triste Draw 25 Federal 11H, 12H & 13H wells.

Cimarex proposes to drill the Triste Draw 25 Federal 11H, 12H, & 13H wells as part of a six well development in the Avalon formation. Cimarex will drill these six wells from two drilling pads and have one central tank battery in order to prevent surface disturbance. The proposed wells will be testing 10 wells per section in the Upper Avalon and 10 wells per section in the Lower Avalon formation which is the tightest spacing tested to date, please see attached Exhibit A for additional information.

Cimarex expects to maximize the recoverable reserves by developing the West half of section 25 in the Upper & Lower Avalon at one time. The Triste Draw 25 Federal 13H is 290', the 12H is 40', and the 11H is 210' away from the West half West half quarter quarter line which allows Cimarex to properly space our Upper and Lower Avalon wells in order to maximize our recoverable reserves. Please see attached C102 for location and horizontal path of the referenced well.

The beneficial knowledge gained from the successful development of our Triste Draw Section 25 spacing pilot will help to determine maximum reserve recovery and possible drilling locations for additional Avalon development in this and other sections of our lease hold.

Thank you for your consideration. Should you have any questions please contact me at 432-620-7800.

Sincerely,

all by Tynag

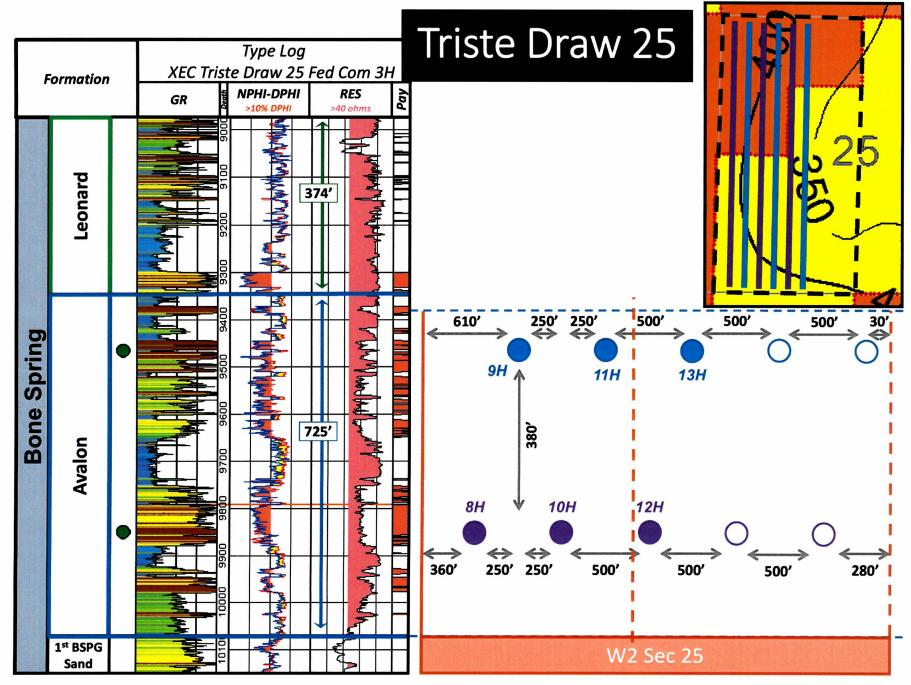
Adam Meeks

Reservoir Engineer - Permian Exploration

Exhibit B

Triste Draw Sec 25 Exhibit A – Wine Rack

Section 25-23S-32E



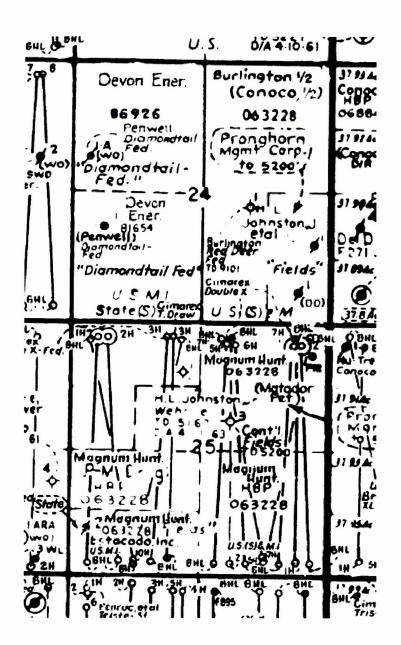


EXHIBIT D

W/2 of the W/2 of Section 25, Township 23 South, Range 32 East:

Conoco Phillips Company – Conoco Phillips Company owns 31.25% of the working interests in this section 3401 E. 30th Street Farmington, NM 87402

Devon Energy Production, Inc. – Devon Energy Production, Inc. owns 37.5% of the working interests in this section 333 W. Sheridan Avenue Oklahoma City, OK 73102

Cimarex owns 31.25% of the working interests in this section.

SE/4 of the SW/4 of Section 24, Township 23 South, Range 32 East:

Devon Energy Production, Inc. 333 W. Sheridan Avenue Oklahoma City, OK 73102

Cimarex Application Notice

Triste Draw 25 Federal Com 25-23S-32E #13H

Mailed October 25, 2017

Parties	Certified Nos.							
W/2 of the W/2 of Section 25, Township 23 South, Range 32 East								
Conoco Phillips Company 3401 E. 30 th Street Farmington, NM 87402	7016 0910 0002 1798 9462							
Devon Energy Production, Inc. 333 W. Sheridan Avenue Oklahoma City, OK 73102	7016 0910 0002 1798 9479							
SE/4 of the SW/4 of Section 24, T	ownship 23 South, Range 32 East							
Devon Energy Production, Inc. 333 W. Sheridan Avenue Oklahoma City, OK 73102	7016 0910 0002 1798 9479							

From: Zoe Lees

To: Lowe, Leonard, EMNRD
Cc: Jennifer L. Bradfute

Subject: 2nd NSL Application for Cimarex

Date: Wednesday, October 25, 2017 3:58:10 PM

Attachments: NSL Application - Triste Draw 25 Fed Com 25-23S-32E #13H (W3075394x7A92D).PDF

Good Afternoon Leonard,

Attached please find the NSL application for Cimarex Energy Co's Triste Draw 25 Federal Com 25-23S-32E **#13H** well. Please let me or Jennifer Bradfute know if you have any questions.

Thank you, Zoe



Zoë E. Lees

Attorney at Law

Modrall Sperling | www.modrall.com

P.O. Box 2168 | Albuquerque, NM 87103-2168

500 4th St. NW, Ste. 1000 | Albuquerque, NM 87102 D: 505.848.1859 | O: 505.848.1800 | F: 505.848.9710

This e-mail may be a confidential attorney-client communication. If you received it in error, please delete it without forwarding it to others and notify the sender of the error.

From: Lowe, Leonard, EMNRD

To: "Zoe Lees"; "Jennifer L. Bradfute"

Cc: Brown, Maxey G, EMNRD; Kautz, Paul, EMNRD; Sharp, Karen, EMNRD; Jones, William V, EMNRD; Goetze, Phillip,

EMNRD; McMillan, Michael, EMNRD; "lisa@rwbyram.com"; "jglover@blm.gov"; "scaffey@blm.gov";

"jstovall@blm.gov"

Subject: APPROVED NSL-7619, NSL-7620, NSL-7621_Cimarex Energy Co._Triste Draw Federal Com Well No. 11H, 12H,

13H_SEC 25 23S 32E

Date: Thursday, December 14, 2017 9:09:00 AM

Importance: High

Ms. Zoe E. Lees

The following administrative orders have been issued and will soon be available on the Division's web site:

http://ocdimage.emnrd.state.nm.us/Imaging/Default.aspx

NSL-7619

Cimarex Energy Co.

WELL: Triste Draw Federal Com Well No. 11H, [API #: 30-025-43997]

NSL-7620

Cimarex Energy Co.

WELL: Triste Draw Federal Com Well No. 12H, [API #: 30-025-43998]

NSL-7621

Cimarex Energy Co.

WELL: Triste Draw Federal Com Well No. 13H, [API #: 30-025-44001]

Enjoy.

Leonard Lowe

Engineering Bureau

Oil Conservation Division

Energy Minerals and Natural Resources Department

1220 South St. Frances

Santa Fe, New Mexico 87004

Office: 505-476-3492 Cell: 505-930-6717 Fax: 505-476-3462

E-mail: <u>leonard.lowe@state.nm.us</u>