RECEIVED: REVIEWER: APP NO: TYPE: 02/28/18 pLEL1806039663 LRL **NSL**

ABOVE THIS TABLE FOR OCD DIVISION USE ONLY



NEW MEXICO OIL CO	ONSERVATION DIVISION	
- Geological & Eng 1220 South St. Francis Driv		
ADMINISTRATIVE AP	PPLICATION CHECKLIST	
THIS CHECKLIST IS MANDATORY FOR ALL ADMINISTRA	ATIVE APPLICATIONS FOR EXCEPTIONS TO DIVISION RULES AND ESSING AT THE DIVISION LEVEL IN SANTA FE	
Applicant: COG Operating LLC	OGRID Number: 229137	
Well Name: Fascinator Federal Com #704H	API:	
Pool: WC-025 G-09 S243532N; Wolfbone	Pool Code: 98098	
SUBMIT ACCURATE AND COMPLETE INFORMATIO	ATED BELOW	CATION
TYPE OF APPLICATION: Check those which apply A. Location – Spacing Unit – Simultaneous D.		
■NSL NSP (PROJECT AREA)	□ NSP(PRORATION UNIT) □ SD	
B. Check one only for [1] or [1] [1] Commingling – Storage – Measureme DHC CTB PLC Pe [11] Injection – Disposal – Pressure Increase WFX PMX SWD IP	PC OLS OLM use – Enhanced Oil Recovery	
2) NOTIFICATION REQUIRED TO: Check those which A. Offset operators or lease holders B. Royalty, overriding royalty owners, rev C. Application requires published notice D. Notification and/or concurrent appro E. Notification and/or concurrent appro F. Surface owner G. For all of the above, proof of notification	venue owners oval by SLO Notice Col Application Content Complete	mplete n
H. No notice required 3) CERTIFICATION: I hereby certify that the inform administrative approval is accurate and compunderstand that no action will be taken on this notifications are submitted to the Division.	nation submitted with this application for plete to the best of my knowledge. I also	and
Note: Statement must be completed by an inc	dividual with managerial and/or supervisory capacity.	
Debora L. Wilbourn	Date -	
Print or Type Name		
	575-748-6958	
	Phone Number	
	_ dwilboum@concho.com	

e-mail Address

Signature



January 27, 2018

Oil Conservation Division Attention: Mr. Leonard Lowe 1220 South Saint Francis Drive Santa Fe, New Mexico 87505

Re:

Application for Unorthodox Well Locations

Fascinator Federal Com #602H

SHL: 210' FNL 1480' FWL (Unit C), Sec. 30-T24S-R35E

Proposed FTP: 330' FNL 1450' FWL, Sec. 30-T24S-R35E

BHL: 200' FSL 1450' FWL (Unit N), Sec. 31-T24S-R35E

Proposed LTP: 330' FSL 1450' FWL, Sec. 31-T24S-R35E

Fascinator Federal Com #703H

SHL: 210' FNL 1510' FWL (Unit C), Sec. 30-T24S-R35E

Proposed FTP: 330' FNL 1510' FWL, Sec. 30-T24S-R35E

BHL: 200' FSL 1510' FWL (Unit N), Sec. 31-T24S-R35E

Proposed LTP: 330' FSL 1510' FWL, Sec. 31-T24S-R35E

Fascinator Federal Com #704H

SHL: 210' FNL 980' FWL (Unit D), Sec. 30-T24S-R35E

Proposed FTP: 330' FNL 1130' FWL, Sec. 30-T24S-R35E

BHL: 200' FSL 1130' FWL (Unit M), Sec. 31-T24S-R35E

Proposed LTP: 330' FSL 1130' FWL, Sec. 31-T24S-R35E

Lea County, NM

Dear Mr. Lowe:

Pursuant to Division Rule 19.15.15.13, COG Operating LLC (COG) respectfully requests administrative approval of non-standard wellbore locations for its Fascinator Federal Com #602H, 703H and 704H wells. The producing interval of these wells does not meet the requirement of the producing area being 330' from the outer boundary. Attached are three Form C-102s showing the project/producing area of these wells.

COG is seeking approval of the unorthodox location in order to maximize recovery of reserves. The New Mexico Oil Conservation Division's approval of the unorthodox completed interval for the Fascinator Federal Com #602H, 703H and 704H wells will allow for efficient recovery of reserves, thereby preventing waste and improving well performance. (Please see attached Engineering Statement for more detailed information.)

The affected offset tracts are as follows:

Tract 1 (SE/4SW/4 of Sec. 19): Oxy USA, Inc. & Advance Energy Partners, LLC are operators — undivided interest in Federal lease

Tract 2 (SW/4SW/4 of Sec. 19): Oxy USA, Inc. & Advance Energy Partners, LLC, are operators – undivided interest in Federal lease

Tract 3 (W/2 of Sec. 30 & 31): COG Operating LLC is operator

Tract 4 (NW/4NW/4 of Sec. 6-T25S-R35E): COG Operating LLC is operator

Tract 5 (NE/4NW/4 of Sec. 6-T25S-R35E); COG Operating LLC is operator

Oil Conservation Division January 26, 2018

Page 2

The operators of the offsetting acreage and the working interest owners under COG's acreage have been notified by Certified Mail of the proposed non-standard locations.

The notice letter advises said operators and working interest owners that in the event they have an objection to COG's application, they must file a written letter with the Division within twenty (20) days from the date the Division receives this application. In addition to the notification letters, a Public Notice has been published in the Hobbs News-Sun newspaper.

Thank you for your consideration of this application. Should you have questions or require further information, please contact me at 575-748-6958 or by email at dwilbourn@concho.com.

Sincerely,

Debora L. Wilbourn Regulatory Analyst

Debara L. Elelbourn

Enclosure

cc: OCD Hobbs

DISTRICT I
1025 N. French Dr., Robbs, NM 88240
Fhese (878) 383-6181 Fam: (878) 393-6720
DISTRICT II
811 S. First St., Artesia, NM 88210
Fhese (878) 748-1223 Fam: (878) 748-8780
DISTRICT II
1000 Rio Brazos Rd., Astec, NM 87410
Phone (608) 334-6176 Fam: (606) 334-6170
DISTRICT IV
1226 S. St. Francis Dr., Santa Fe, NM 67605
Fhome (606) 476-2460 Fam: (606) 478-2462

State of New Mexico Energy, Minerals and Natural Resources Department

Form C-102 Revised August 1, 2011

Submit one copy to appropriate District Office

OIL CONSERVATION DIVISION

1226 South St. Francis Dr. Santa Fe, New Mexico 87505

WELL LOCATION AND ACREAGE DEDICATION PLAT

☐ AMENDED REPORT

API Number	Pool Code	Pool Name		
	98098	WC-025 G-09 S243532N; W	/olfbone	
Property Code	Proj	perty Name	Well Number	
	FASCINAT	OR FED COM	704H	
OGRID No.	Ope:	Elevation		
229137	COG OPE	ERATING, LLC	3370'	


Surface Location

UL or lot No.	Section	Township	Range	Lot Idn	Feet from the	North/South line	Feet from the	East/West line	County
D	30	24 S	35 E		210	NORTH	980	WEST	LEA

Bottom Hole Location If Different From Surface

UL or lot No.	Section	Township	Range	Lot Idn	Feet from the	North/South line	Feet from the	East/West line	County
М	31	24 S	35 E		200	SOUTH	1130	WEST	LEA
Dedicated Acre	s Joint o	r Infill C	Consolidation (Code Or	der No.		·		
240					141				

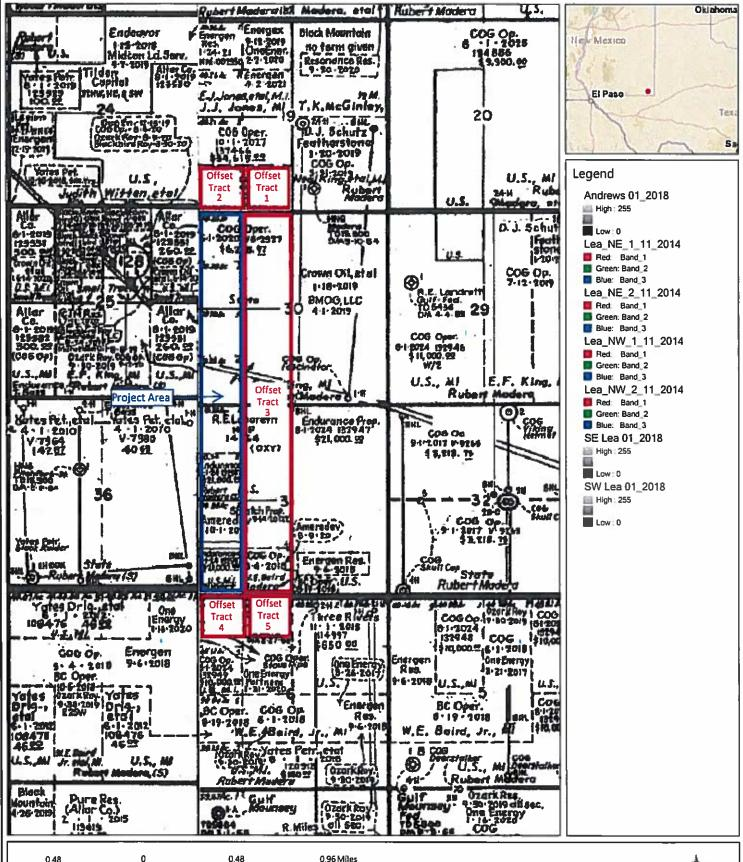
NO ALLOWABLE WILL BE ASSIGNED TO THIS COMPLETION UNTIL ALL INTERESTS HAVE BEEN CONSOLIDATED OR A NON-STANDARD UNIT HAS BEEN APPROVED BY THE DIVISION



0.48

WG5_1984_Web_Mercator_Auxiliary_Sphere

0.48



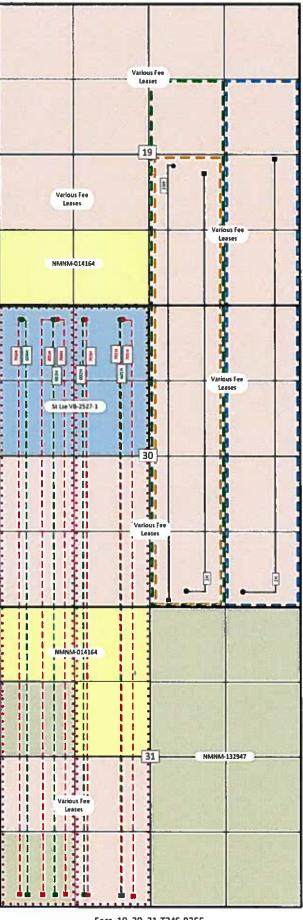
Map Scale 1: 36,111

Fascinator Wells

Existing SHL
 Existing BHL
 Proposed WC SHL
 Proposed WC BHL
 Proposed TBSG SHL
 Proposed TBSG BHL

Wolfbone Pooling = 2H
Wolfbone Pooling = 2H
Wolfbone Pooling / CA = 24H

Proposed Wolfbone Pooling/CAs



Secs. 19, 30, 31-T24S-R35E Lea County, NM

Fascinator Federal Com #602H, 703H & 704H - NSL Application Engineering Statement

The Fascinator Federal Com #602H, 703H and 704H wells are part of a development project in which COG Operating LLC (COG) will test reduced spacing in the Wolfbone interval. There are a total of 10 wells in the W/2 of Sec. 30 and W/2 of Sec. 31 that will be testing this reduced spacing.

Approval of NSLs for the Fascinator Federal Com wells will provide adequate spacing for the planned spacing test and will allow economic recovery along with the co-development of the other wells in the section. By testing the viability of simultaneous development on reduced spacing within a single interval, COG is attempting to maximize recoverable resources from the interval and minimize waste created should we not simultaneously develop these targets.

Legal Notice

Please publish this notice. Bill to Accounts Payable, Concho Resources LLC, 2208 W. Main St., Artesia, NM 88210.

COG Operating LLC (COG), 2208 West Main, Artesia, New Mexico, 88210, has filed an application seeking administrative approval for Non-standard Locations with the New Mexico Oil Conservation Division for the lateral portion of the wellbore of the Fascinator Federal Com #602H, Fascinator Federal Com #703H and Fascinator Federal Com #704H wells. The surface hole locations of the proposed wells are located in Units C and D of Section 30, Township 24 South, Range 35 East, and the proposed bottom hole locations are located in Units O and P of Section 31, Township 24 South, Range 35 East, Lea County, New Mexico. COG is seeking approval of the non-standard locations in order to maximize recovery of reserves, thereby preventing waste and improving well performance. Any interested party who has an objection to this must give notice in writing to the Oil Conservation Division, 1220 South Saint Francis Street, Santa Fe, New Mexico, 87505, within ten (10) days of this notice. Any interested party with questions or comments may contact Matt Solomon, Staff Landman, at (432) 685-4685 msolomon@concho.com or Sean Johnson at (432) 818-2230 sjohnson@concho.com at COG Operating LLC, 600 West Illinois, Midland, Texas 79701.

Published in the Hobbs News-Sun, Hobbs, New Mexico	, 2018
--	--------

Tracts	Operators/Mineral Owners	Certified Receipt No.	Received
1, 2,	Advance Energy Partners, LLC		
3-WI	11490 Westheimer Road, Suite 950	7017 3040 0000 2540 3105	
	Houston, TX 77077		
3-WI, 5	Burlington Resources Oil & Gas Company LP	7047 0040 0000 0040	
	600 N. Dairy Ashford Rd.	7017 3040 0000 2540 3112	
	Houston, TX 77079		
3 MA	Chevron U.S.A., Inc.	7047 7040 0000 2540 2420	
3 - WI	P. O. Box 730436	7017 3040 0000 2540 3129	
	Dallas, TX 75373-0436		
2.144 5	Chisos Minerals, LLC		
3-WI, 5	1111 Bagby St., Suite 2150	7017 3040 0000 2540 3136	
	Houston, TX 77002		
	COG Operating LLC		
3, 4	1 Concho Center	no notifications required	
	600 W. Illinois		
	Midland, TX 79701		
	Crown Oil Partners V, LP		
3 - WI	P.O. Box 50820	7017 3040 0000 2540 3143	
	Midland, TX 79710		
	Crump Energy Partners II, LLC	7047 5040 5040 5040	
3 - WI	P.O. Box 50820	7017 3040 0000 2540 3150	
	Midland, TX 79710		
2 110 5	Energen Resources Corporation		
3-WI, 5	3300 N "A" Street Building 4, Suite 100	7017 3040 0000 2540 3167	
	Midland, TX 79705		
2 14/1	Energex, LLC		
3-WI	P. O. Box 1973	7017 3040 0000 2540 3174	
	Las Cruces, NM 88011		
2110 5	Flatland Mineral Fund, LP		
3-WI, 5	4925 Greenville Ave, Suite 1100	7017 3040 0000 2540 3181	
	Dallas, TX 75200		
	Flatland Sidecar, LLC		
3-WI, 5	8235 Douglas Avenue, Suite 815	7017 3040 0000 2540 3198	
	Dallas, Texas 75225		
	GMM Exploration, Inc.		
3-WI, 5	Attn: Will Rogers	7017 3040 0000 2540 3204	
200-21-0.1	PO Box 123610		
	Ft. Worth, TX 76121		
3-WI	Jetstream Oil and Gas Partners, LP P.O. Box 471396	7017 2040 0000 7540 7244	
2-VVI	Ft. Worth, TX 76147	7017 3040 0000 2540 3211	
	Marathon Oil Permian, LLC		
3-WI	5555 San Felipe Street	7017 2040 0000 7540 7720	
2-441	· ·	7017 3040 0000 2540 3228	
	Houston, TX 77056 One Energy Partners Operating, LLC		
3-WI, 5	2929 Allen Parkway, Suite 200	7017 2040 0000 2540 2225	
3-991, 3	Houston, TX 77019	7017 3040 0000 2540 3235	
	Oxy USA Inc.		
1, 2,	5 Greenway Plaza, Suite 110	7017 2040 0000 3540 3343	
3-WI	Houston, TX 77046	7017 3040 0000 2540 3242	
	Scratch Properties LLC		
3-WI	P.O. Box 1287	7017 2040 0000 7540 7750	
2-441	1 1 2 2 2 2 2 2 2 2 2 2 2 2 2 2 2 2 2 2	7017 3040 0000 2540 3259	
	Artesia, NM 88211 TD Minerals LLC		
	Attn: Walt Nixon		
3-W1, 5		7017 3040 0000 2540 3266	
and the second Con-	8111 Westchester, Suite 900 Dallas, TX 75225		
***************************************	Tilden Canital II C		
**************************************	Tilden Capital, LLC		
3-WI, 5	Tilden Capital, LLC Attn: William Malloy PO Box 470857	7017 3040 0000 2540 3273	

Tracts	Operators/Mineral Owners	Certified Receipt No.	Received
	Barney L. Alsobrook		
3-WI, 5	1405 E. 17th	7017 3040 0000 2540 3280	
	Odessa, Texas 79761		***************************************
3-WI	Richard Neal Archie		
	3913 Westcliff Rd. South	7017 3040 0000 2540 3297	
	Ft. Worth, TX 76109		
	Estate of Margaret Lain Baird		
3-WI	305 E 18th Street	7017 3040 0000 2540 3303	
	Littlefield, TX 79339		
	Stephanie Page Baird		
3-WI	736 Mulberry Lane	7017 3040 0000 2540 3310	
	DeSoto, TX 75115		
	Jerry Billington		
3-WI	P.O. Box 1994	7017 3040 0000 2540 3327	
	Amarillo, TX 79105		
	Allen Clay Davis		
3-WI	P.O. Box 962	7017 3040 0000 2540 3334	
	Ardmore, OK 73402		
	James M. Davis		
3-WI	P.O. Box 4251	7017 3040 0000 2540 3341	
	Midland, TX 79704		······································
	Michael Freck		
3-WI	P.O. Box 5121	7017 3040 0000 2540 3358	
	Sam Rayburn, TX 75951		
	Robert L. Freck		
3-WI	8213 Antero Place	7017 3040 0000 2540 3365	
	El Paso, TX 79904		
	Shawn J. Freck	ı	
3-WI	40578 N. High Meadows Dr.	7017 3040 0000 2540 3372	
i	San Tan Valley, AZ 85140		
	Charlotte Suzanne E. Garza		
3-WI	657 Heneretta Drive	7017 3040 0000 2540 3389	
	Hurst, TX 76054		
	Georgia Davis Griffin		
3-WI	3302 Trailing Heart Road	7017 3040 0000 2540 3396	
	Roswell, NM 88201		
	Donna Davis Hammack		
3-WI	2911 Sable Crossing	7017 3040 0000 2540 3402	
	San Antonio, TX 78232		
	William K. Hollis		
3-WI	1610 Heritage Lane	7017 3040 0000 2540 3419	
	Mission, TX 78572		
	Terry Davis Holt		
3-WI	122 Vintage Drive	7017 3040 0000 2540 3426	
	Corinth, TX 76210		
	Charlie Hosford		*
3-WI	P.O. Box 624	7017 3040 0000 2540 3433	
	Ganado, TX 77962		
	L.W. Kirby		
3-WI, 5	4928 Winthrop West	7017 3040 0000 2540 3440	
	Fort Worth, Texas 76106		
	Michael Hall Medlin		
3-WI	P.O. Box 506	7017 3040 0000 2540 3457	
	Boerne, TX 78006		
	Karen Freck Rognerud		
3-WI	30104 Cibolo Oaks	7017 3040 0000 2540 3464	
	Fair Oaks Ranch, TX 78015		
	Vickie Gail Archie Taylor		
3-WI	4400 Ridgehaven Ct.	7017 3040 0000 2540 3471	
3-1/1/	Ft. Worth, TX 76116-7302		

Tracts	Operators/Mineral Owners	Certified Receipt No.	Received
3-WI	G. Dan Thompson 12107 Lueders Lane Dallas, TX 75230	7017 3040 0000 2540 3488	
3-WI	Lisa Loving Thompson 1659 Creekside Drive Southlake, TX 76092	7017 3040 0000 2540 3495	
3-WI	Paula Katheryn Warren 3447 E. Harvard Ave. Gilbert, AZ 85234	7017 3040 0000 2540 3501	

 From:
 Debora Wilbourn

 To:
 Lowe, Leonard, EMNRD

 Cc:
 Jones, William V, EMNRD

Subject:Fascinator Federal Com NSL ApplicationsDate:Wednesday, February 28, 2018 7:52:45 AMAttachments:Fascinator Fed Com 602H NSL application.pdf

Fascinator Federal Com 703H NSL Application.pdf Fascinator Federal Com 704H NSL Application.pdf

Importance: High

Mr. Lowe,

I have rescanned these with the signed documents. Please discard the ones I sent you yesterday.

I do have one question. Is it permissible to do a combined cover letter like I did here and then scan it with the individual well's Admin Checklist, Plat & offset map? The reason I am asking is that we have some huge projects coming up that I am going to have to apply for a number of NSLs within the project. Only having to do one cover letter that would apply to all of them will be a huge time saver for me.

Debora Wilbourn

Regulatory Analyst II North Delaware Basin Asset Team dwilbourn@concho.com 575.748.6958

Concho West I 2208 W Main St I Artesia, NM I 88210-3720 I 575.748.6940



NOTICE: The information in this email may be confidential and/or privileged. If you are not the intended recipient or an authorized representative of the intended recipient, you are hereby notified that any review, dissemination or copying of this email and its attachments, if any, or the information contained herein, is prohibited. If you have received this email in error, please immediately notify the sender by return email and delete this email from your system. Further, any contract terms proposed or purportedly accepted in this email are not binding and are subject to management's final approval as memorialized in a separate written instrument, excluding electronic correspondence, executed by an authorized representative of COG Operating LLC or its affiliates.

From: Lowe, Leonard, EMNRD

To: "Debora Wilbourn"

Cc: "Lisa Lemon "; Martin, Ed; Holm, Anchor E.; "jglover@blm.gov"; "scaffey@blm.gov"; "jstovall@blm.gov"; Brown.

Maxey G, EMNRD; Kautz, Paul, EMNRD; McMillan, Michael, EMNRD; Goetze, Phillip, EMNRD; Dawson, Scott,

EMNRD; Jones, William V, EMNRD

Subject: APPROVED NSL-7676, -7677_Fascinator Federal Com Well No. (703H & 704H)_SEC 30 T24S R35E

Date: Friday, April 20, 2018 3:16:00 PM

Importance: High

Ms. Debora L. Wilbourn,

The following administrative orders have been issued and will soon be available on the Division's web site.

http://ocdimage.emnrd.state.nm.us/Imaging/Default.aspx

Applicant: COG Operating, LLC [229137]

NSL-7676

WELL: Fascinator Federal Com Well No. 703H [API #: 30-025-PENDING]

NSL-7677

WELL: Fascinator Federal Com Well No. 704H [API #: 30-025-PENDING]

Leonard Lowe

Engineering Bureau

Oil Conservation Division

Energy Minerals and Natural Resources Department

1220 South St. Frances

Santa Fe, New Mexico 87004

Office: 505-476-3492 Cell: 505-930-6717 Fax: 505-476-3462

E-mail: leonard.lowe@state.nm.us

Website: http://www.emnrd.state.nm.us/ocd/