Exhibit A

Received: 09/16/2019

This application is placed in file for record. It MAY or MAY NOT have been reviewed to be determined Administratively Complete

DLQQC-190916-C-107B 913

Revised March 23, 2017

RECEIVED:		TYPE: CTB	APP NO: pJ EI 1027735772
9/16/19		ABOVE THIS TABLE FOR OCD DIVISION US	pLEL1927735772
		OIL CONSERVATIO & Engineering Bur	reau –
	ADMINISTRAT	IVE APPLICATION	CHECKLIST
THIS CHECKI		DMINISTRATIVE APPLICATIONS REPROCESSING AT THE DIVISIO	FOR EXCEPTIONS TO DIVISION RULES AND ON LEVEL IN SANTA FE
oplicant: COG Operating,	LLC		OGRID Number: 229137
ell Name: Myox 6 State	2H & Myox 6 State Com 3H		API: 30-015-41919/30-015-41919
O: Hay Hollow; Bone Spring	3S		Pool Code: <u>30215</u>
	ON: Check those wh acing Unit – Simultan	eous Dedication	
DHC [II] Injection WF NOTIFICATION REG A. Offset ope B. Royalty, ov C. Applicatio D. Notificatio E. Notificatio F. Surface ov	Ing - Storage - Meas C CTB PLC - Disposal - Pressure C PMX SWD NURED TO: Check that rators or lease holder verriding royalty owne n requires published in n and/or concurrent n and/or concurrent wher he above, proof of no	PC OLS Increase – Enhance IPI EOR se which apply. rs ers, revenue owners notice approval by SLO approval by BLM	PPR FOR OCD ONLY Notice Complete
administrative app understand that n a	roval is accurate and	d complete to the be on this application	ed with this application for est of my knowledge. I also until the required information and

Note: Statement must be completed by an individual with managerial and/or supervisory capacity.

Jeanette Barron

Print or Type Name

Signature

9/16/19 Date

575-746-6974 Phone Number

jbarron@concho.com
e-mail Address



September 16, 2019

Attn: Michael McMillan NM Oil Conservation Division 1220 South Saint Francis Drive Santa Fe, New Mexico 87505

Re: Application for Administrative Approval of Lease Commingle and CTB

Dear Mr. McMillan,

COG Operating LLC respectfully requests approval for off-lease measurement and lease commingling for the following wells:

Myox 6 State 2H API #30-015-41919 Hay Hollow; Bone Springs Ut. B, Sec 6-T26S-R28E Eddy County, NM Myox 6 State Com 3H API #30-015-41788 Hay Hollow; Bone Springs Ut. B, Sec 6-T26S-R28E Eddy County, NM

Oil Production:

The oil production from all wells will be measured separately on-lease by allocation meter prior to being commingled at the Myox 6 State Com 3H CTB located off-lease in Ut. C, Sec. 6-T26S-R28E. In addition the oil production from these wells may also be transported by truck to either the Red Hills Offload Station, located in Unit O, Section 4-T26S-R32E, or the Jal Offload Station, located in Unit D, Section 4-T26S-R32E, Lea County in the event the CTB on lease is over capacity or in the case of battery or pipeline repairs. In this case the oil will remain segregated and will be measured by lact meter when offloading at said stations.

Gas Production:

The gas production from all wells will be measured separately on-lease by allocation meter prior to being commingled at the Myox 6 State Com 3H CTB located off-lease in Ut. C, Sec. 6-T26S-R28E.

All owners of interest have been notified by certified mail that should they have an objection to this off-lease measurement and surface commingling, they must file a formal protest with the NMOCD within 20 days of the date of this application. Proof of owner notification is enclosed.

CORPORATE ADDRESS ONE CONCHO CENTER | 600 WEST ILLINOIS AVENUE | MIDLAND, TEXAS 79701 P432.683.7443 | F432.683.7441

ARTESIA WEST OFFICE



Please see the enclosed Administrative Application Checklist, C-107B Application for Surface Commingling, plats for referenced wells, site facility diagram, maps with lease boundaries showing wells and facility locations and prior six month's production.

Thank you for your attention to this matter.

Sincerely,

Jeanthe Barron

Jeanette Barron Regulatory Analyst

Enclosures xc: Artesia OCD

ARTESIA WEST OFFICE

2208 MAIN STREET | ARTESIA, NEW MEXICO 88210 **P**575.748.6940 | **F**575.746.2096 District I 1625 N. French Drive, Hobbs, NM 88240 District II 811 S. First St., Artesia, NM 88210 District III 1000 Rio Brazos Road, Aztec, NM 87410 District IV 1220 S. St Francis Dr, Santa Fe, NM 87505 State of New Mexico Energy, Minerals and Natural Resources Department

OIL CONSERVATION DIVISION 1220 S. St Francis Drive Santa Fe, New Mexico 87505 Submit the original application to the Santa Fe office with one copy to the appropriate District Office.

APPLICATION FOR SURFACE COMMINGLING (DIVERSE OWNERSHIP)

OPERATOR NAME: CC	OG Operating LLC				
OPERATOR ADDRESS: 220	08 W Main Street, Artesia, N	ew Mexico 88210			
APPLICATION TYPE:					
Pool Commingling Lease Com	imingling Pool and Lease Cor	mmingling Off-Lease	Storage and Measur	ement (Only if not Surface	Commingled)
LEASE TYPE: 🔲 Fee	🛛 State 🔲 Feder	ral			
Is this an Amendment to existing					
Have the Bureau of Land Manage	ement (BLM) and State Land	l office (SLO) been no	tified in writing o	of the proposed comm	ingling
Yes No					
		L COMMINGLIN s with the following in			
	Gravities / BTU of	Calculated Gravities7		Calculated Value of	
(1) Pool Names and Codes	Non-Commingled Production	BTU of Commingled Production		Commingled Production	Volumes
		Tioduction		Troduction	
		-			
		-			
		-			<u> </u>
		-			
(2) Are any wells producing at top	allowables? Yes No	ļ			
	tified by certified mail of the pro	posed commingling?	□Yes □No.		
(4) Measurement type: Meter	ing Other (Specify)				
(5) Will commingling decrease the	value of production? Yes	□No If "yes", descri	be why commingli	ng should be approved	
	(B) LEAS	SE COMMINGLIN	G		
		s with the following in			
(1) Pool Name and Code. Hay Hol	· · ·				
(2) Is all production from same sou					
 (3) Has all interest owners been noti (4) Measurement type; Meterir 	nea by certified mail of the prop ng Other (Specify)	osed commingling?	⊠Yes □N	D	
		LEASE COMMIN			
	Please attach sheets	s with the following in	Iformation		
(1) Complete Sections A and E.				<u> </u>	
	(D) OFF-LEASE ST	ORACE and MEA	SUREMENT		
		ts with the following			
(1) Is all production from same sou	arce of supply? Yes No	0			
(2) Include proof of notice to all in	terest owners.			_	
				-	
(1	E) ADDITIONAL INFO Please attach sheets	RMATION (for all s with the following in		pes)	
(1) A schematic diagram of facility					
	owing all well and facility location	ons. Include lease numbe	rs if Federal or Sta	te lands are involved.	
(3) Lease Names, Lease and Well N	Numbers, and API Numbers.				
I hereby certify that the information a	bove is true and complete to the	best of my knowledge an	d belief.		
SIGNATURE: Je Gasette Bo	TITLE: Regu			ATE: 9/14/19	
TYPE OR PRINT NAME Jeanette Ba	ATTON TELEPHONE NO .:	575.748.6974			

E-MAIL ADDRESS: jbarron@concho.com

District 1 1625 N. French Dr., Hobbs, NM 88240 Phone: (575) 393-6161 Fax: (575) 393-0720 District 11 811 S. First St., Artesia, NM 88210 Phone: (575) 748-1283 Fax: (575) 748-9720 District 111 1000 Rio Brazos Road, Aztec, NM 87410 Phone: (505) 334-6178 Fax: (505) 334-6170 District IV 1220 S. St. Francis Dr., Santa Fe, NM 87505 Phone: (505) 476-3460 Fax: (505) 476-3462

State of New Mexico Energy, Minerals & Natural Resources Department OIL CONSERVATION DIVISION 1220 South St. Francis Dr. Santa Fe, NM 87505

Form C-102 Revised August 1, 2011 Submit one copy to appropriate District Office

AMENDED REPORT

WELL LOCATION AND ACREAGE DEDICATION PLAT

۱ ۱	API Numbe	r -		² Pool Cod	e		³ Pool	Name	
30-0	015-41919	9	30	215		н	lay Hallow; Bon	e Springs	
⁴ Property	Code				* Pro	perty Name			" Well Number
40220					MYO	X 6 State			2H
⁷ OGRID	No.				* Ope	rator Name			⁹ Elevation
229137					COG Opera	ating, LLC			3046'
					 Surfa 	ace Location		k	
UL or lot no.	Section	Township	Range	Lot Idn	Feet from the	North/South line	Feet from the	East/West li	ne County
в	6	26S	28E		190	North	1980	East	Eddy
			Bo	ttom Hol	eLocatio	n If Different Fr	om Surface		· · · · · · · · · · · · · · · · · · ·
UL or lot no.	Section	Township	Range	Lotidn	Feet from the	North/South line	Feet from the	East/West li	ne County
0	6	26S	28E		201	South	1991	East	Eddy
¹² Dedicated Acre	s ¹¹ Joint o	r Infill 14 C	Consolidation	Code "O	rder No.				I
160									

No allowable will be assigned to this completion until all interests have been consolidated or a non-standard unit has been approved by the division.

	190'		1980'	" OPERATOR CERTIFICATION
		¢		I hereby certify that the information contained herein is true and complete to the
		SHL		best of my knowledge and belief, and that this organization either owns a
				working interest or unleased mineral interest in the land including the proposed
		-		bottom hole location or has a right to drill this well at this location pursuant to
				a contract with an owner of such a mineral or working interest, or to a
		3 9		voluntary pooling agreement or a compulsory pooling order heretofore entered
				by the bivision
				by the forwison Hi Barran 9/16/19 Service Date
				Schutze Date
				Jeanette Barron
				Printed Name
				jbarron@concho.com
				E-mail Address
	;			
				SURVEYOR CERTIFICATION
				I hereby certify that the well location shown on this plat was
				plotted from field notes of actual surveys made by me or under
				my supervision, and that the same is true and correct to the
				best of my belief.
	;			REFER TO ORIGINAL PLAT
 				Date of Survey
				Signature and Seal of Professional Surveyor:
	BHL			
			1991'	
	201'			Certificate Number

District I 1625 N. French Dr., Hobbs, NM 88240 Phone: (575) 393-6161 Fax: (575) 393-0720 District II 811 S. First St., Artesia, NM 88210 Phone: (575) 748-1283 Fax: (575) 748-9720 District III 1000 Rio Brazos Road, Aztec, NM 87410 Phone: (505) 334-6178 Fax: (505) 334-6170 District IV 1220 S. St. Francis Dr., Santa Fe, NM 87505 Phone: (505) 476-3460 Fax: (505) 476-3462

State of New Mexico Energy, Minerals & Natural Resources Department OIL CONSERVATION DIVISION 1220 South St. Francis Dr. Santa Fe, NM 87505

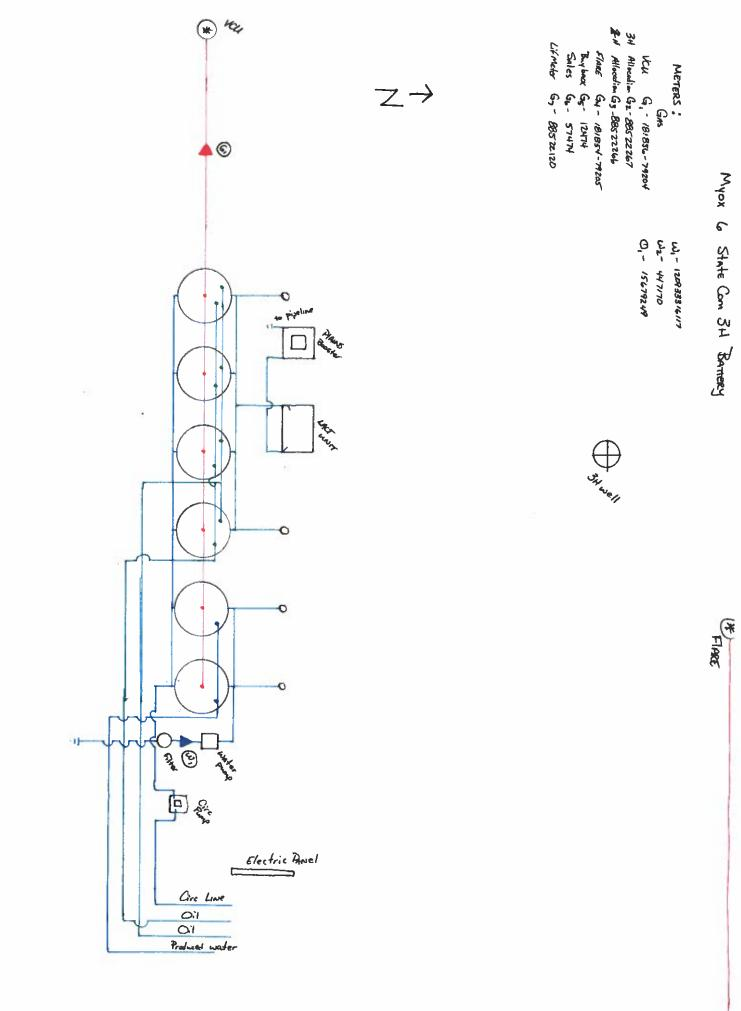
Form C-102 Revised August 1, 2011 Submit one copy to appropriate District Office

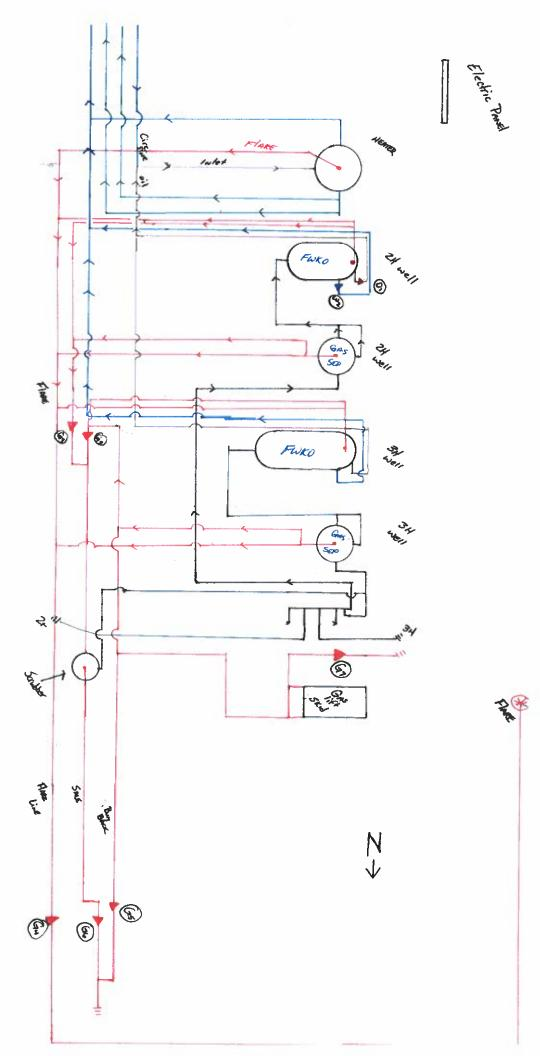
AMENDED REPORT

		,	WEL	L LC	CAT	ION AND	ACREAGE	DEDICAT	TION PL	AT			
, ,	API Numb	er			² Pool	Code			²³ Pool N	lame			
30-0	15-41788	3		30	215		I	Hay Hallow;	Bone Spr	rings			
⁴ Property	Code	[⁵ Pro	operty Name					Well Number	
308074						MYOX 6 S	State Com				ЗH		
⁷ OGRID	No.					• Op	erator Name	. —			000	Elevation	
229137						COG Ope	erating, LLC				306	8.	
						» Surf	ace Location	1					
UL or lot no.	Section	Township	o Ra	inge	Lot Idn	Feet from th	e North/South	line Feet f	from the	East/West li	ine	County	
с	6	26S	28	8E		190	North	19	980	West		Eddy	
	.			" Bo	tom I	Hole Locatio	on If Differe	nt From S	urface			1	
UL or lot no. N	Section 7	Township 26S		inge 28E	Lotidn	Feet from th 341	e North/South South	line Feet 1 203	from the 32	East/West II West	ine	County Eddy	
¹² Dedicated Acr	es ¹⁹ Joint (or Infill	¹⁴ Const	olidation	Code	¹⁵ Order No.		I					
320													

No allowable will be assigned to this completion until all interests have been consolidated or a non-standard unit has been approved by the division.

		190'		" OPERATOR CERTIFICATION
1980'				I hereby certify that the information contained herein is true and complete to the
	SHL			best of my knowledge and belief, and that this organization either owns a
				working interest or unleased mineral interest in the land including the proposed
				bottom hole location or has a right to drill this well at this location pursuant to
				a contract with an owner of such a mineral or working interest, or to a
				voluntary pooling agreement or a compulsory pooling order heretofore entered
			 	by the Avison 4 Para 9/11/10
				sugges of the Barson 9/14/19
				Jametie Barron
		1 6 1		Printed Name
				jbarron@concho.com
				E-mail Address
		-		"SURVEYOR CERTIFICATION
		1		I hereby certify that the well location shown on this plat was
				plotted from field notes of actual surveys made by me or under
				my supervision, and that the same is true and correct to the
				best of my belief.
				REFER TO ORIGINAL PLAT
			 	Date of Survey
				Signature and Seal of Professional Surveyor:
	BHL			
	2032'	-		
		J ^{341′}		Certificate Number

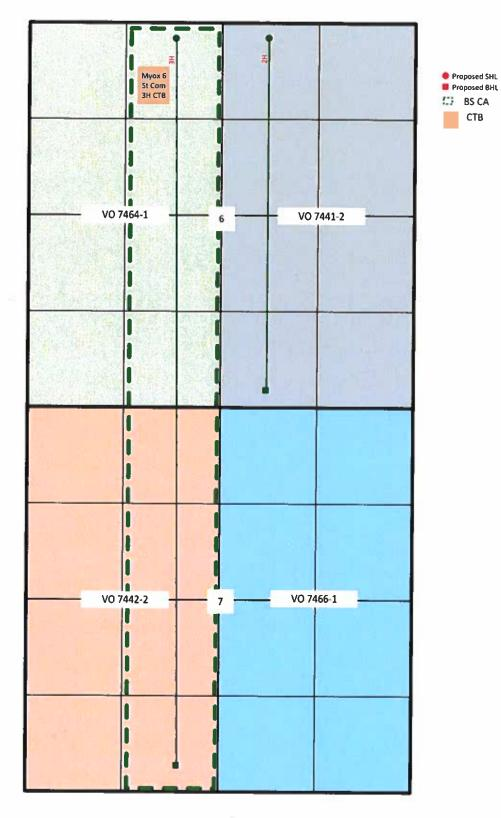




J8 07.31.19

8

Myox 6 State 2H & 3H

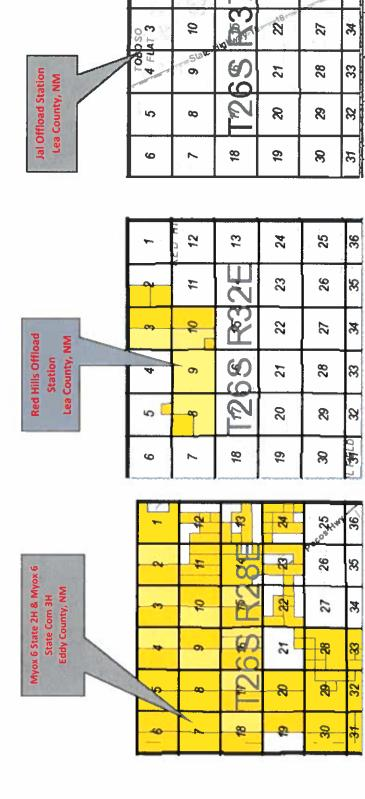


Sec 6,7 T26S-R28E



Myox 6 State 2H & Myox 6 State Com 3H

Red Hills and Jal Offload Station Map



Ţ

ଥ

R

-

EDI API Well Prod Number Prod 3001541919 01// 3001541919 02// 3001541919 02//			-								
Prod 01/2 03/2									Water		
	Prod Date	Field #	Field Name	Lease #	Lease Name	Well #	Property	Oil Sold	Prod	Gas Prod	Days Up
\vdash	01/2019 3	30215	Hay Hollow;Bone Spring	040220	MYOX 6 STATE COM	002H	13484593	1680	3324	21503	31
┝	02/2019 30215		Hay Hollow;Bone Spring	040220	MYOX 6 STATE COM	002H	13484593	1439	3358	17394	28
	03/2019 3	30215	Hay Hollow;Bone Spring	040220	MYOX 6 STATE COM	002H	13484593	1771	4927	21349	31
3001541919 04/	04/2019 3	30215	Hay Hollow;Bone Spring	040220	MYOX 6 STATE COM	002H	13484593	1630	5336	21329	30
3001541919 05/2	05/2019 3	30215	Hay Hollow;Bone Spring	040220	MYOX 6 STATE COM	002H	13484593	2107	5484	22567	31
3001541919 06/2	06/2019 3	30215	Hay Hollow;Bone Spring	040220	MYOX 6 STATE COM	002H	13484593	1,626	5,133	21,330	30
3001541788 01/	01/2019 3	30215	Hay Hollow;Bone Spring	308074	MYOX 6 STATE	003H	13462554	2263	8851	13020	31
3001541788 02/	02/2019 30215		Hay Hollow;Bone Spring	308074	MYOX 6 STATE	003H	13462554	1805	6527	12011	28
3001541788 03/	03/2019 3	30215	Hay Hollow;Bone Spring	308074	MYOX 6 STATE	003H	13462554	1733	6795	12622	31
3001541788 04/	04/2019 30215		Hay Hollow;Bone Spring	308074	MYOX 6 STATE	003H	13462554	1626	5927	11644	30
3001541788 05/2	05/2019 34	30215	Hay Hollow;Bone Spring	308074	MYOX 6 STATE	003H	13462554	1194	5830	11273	31
3001541788 06/	06/2019 30215		Hay Hollow;Bone Spring	308074	MYOX 6 STATE	003H	13462554	1,416	5,247	10,586	90

			MYOX 6 STATE 2H					
			MYOX 6 STATE 3H					
					State			
Date Sent	Initials Name	Name	Address	City		ZipCode	Certified Return Receipt No.	Delivered
	8	NESTEGG ENERGY CORP	2308 SIERRA VISTA RD	ARTESIA	MN	88210-9409	88210-9409 9414 8149 0246 9822 0334 76	
	BL	EOG RESOURCES INC	P O BOX 840321	DALLAS	ž	75284-0321	75284-0321 9414 8149 0246 9822 0334 83	
	ß	OXY Y-1 COMPANY	P O BOX 841803	DALLAS	Υ	75284	9414 8149 0246 9822 0334 90	
	ß	DEVON ENERGY PRODUCTION CO LP	P O BOX 843559	DALLAS	х	75284-3559	75284-3559 9414 8149 0246 9822 0335 13	
	8ť	COMMISSIONER OF PUBLIC LANDS	PO BOX 2308	SANTA FE NM 87501	MN		9414 8149 0246 9822 0335 20	