## Application

Received: <u>09/17/2019</u>

RECEIVED: 9/17/19 REVIEWER: DM OLM TYPE: APP NO: pDM1929456071

ABOVE THIS TABLE	LE FOR OCD DIVISION USE ONLY
NEW MEXICO OIL CON - Geological & Engin 1220 South St. Francis Drive	eering Bureau –
ADMINISTRATIVE APPL	ICATION CHECKLIST
THIS CHECKLIST IS MANDATORY FOR ALL ADMINISTRATIVE REGULATIONS WHICH REQUIRE PROCESSIN	E APPLICATIONS FOR EXCEPTIONS TO DIVISION RULES AND IG AT THE DIVISION LEVEL IN SANTA FE
Applicant: COG Operating, LLC	OGRID Number: 229137
Well Name: Big Papi Federal Com 12H	<b>API:</b> 30-015-43779
Pool: Corral Canyon; Bone Springs, South	Pool Code: 13354
SUBMIT ACCURATE AND COMPLETE INFORMATION INDICATES	
1) TYPE OF APPLICATION: Check those which apply A. Location – Spacing Unit – Simultaneous Ded  INSL  NSP (PROJECT AREA)	
B. Check one only for [1] or [1]  [1] Commingling – Storage – Measurement  DHC   CTB   PLC   PC  [11] Injection – Disposal – Pressure Increase –  WFX   PMX   SWD   IPI  2) NOTIFICATION REQUIRED TO: Check those which  A. Offset operators or lease holders  B. Royalty, overriding royalty owners, revened.  Application requires published notice  D. Notification and/or concurrent approval  E. Notification and/or concurrent approval  F. Surface owner  G. For all of the above, proof of notification  H. No notice required  3) CERTIFICATION: I hereby certify that the informatical administrative approval is accurate and complete understand that no action will be taken on this approval.	DLS JOLM  Enhanced Oil Recovery  EOR PPR  apply.  White Complete  Application Content Complete  Or publication is attached, and/or,  on submitted with this application for the to the best of my knowledge. I also
notifications are submitted to the Division.	
Note: Statement must be completed by an individe	ual with managerial and/or supervisory capacity.
	9/17/19
Jeanette Barron	Date
Print or Type Name	575 744 4074
$\Lambda$	Phone Number
Man H. Rayla	
Jeanette Barran	jbarron@concho.com
signa <b>y</b> re	e-mail Address



September 17, 2019

Attn: Michael McMillan NM Oil Conservation Division 1220 South Saint Francis Drive Santa Fe, New Mexico 87505

Re:

Application for Administrative Approval Off-lease Measurement – Oil Only

Dear Mr. McMillan,

COG Operating LLC, respectfully requests approval for off-lease measurement for the following wells:

Big Papi Federal Com 12H API# 30-015-43779 Corral Canyon; Bone Springs, South Ut. B, Sec. 4-T26S-R29E Eddy County, NM

The oil production from these wells may be transported by truck to either the Red Hills Offload Station, located in Unit O, Section 4-T26S-R32E, or the Jal Offload Station, located in Unit D, Section 4-T26S-R37E, Lea County in the event the CTB on lease is over capacity or in the case of battery or pipeline repairs. Oil will remain segregated and will be measured by lact meter when offloading at the Offload Stations.

All owners of interest have been notified by certified mail that should they have an objection to this off-lease measurement, they must file a formal protest with the NMOCD within 20 days of the date of this application.

Please see the enclosed Administrative Application Checklist, C-103 Application for Off Lease Measurement, plats for referenced wells, site facility diagram, maps with lease boundaries showing wells and facility locations and prior 6 month's production, along with copies of the submitted FMP sundries.

Thank you for your attention to this matter. If you have questions or need further information, please email me at <a href="mailto:ibarron@concho.com">ibarron@concho.com</a> or call 575.748.6974.

Sincerely,

Jeanette Barron

Regulatory Technician II

earute Barron

Enclosures

xc: Artesia OCD

Submit 1 Copy To Appropriate District	State of New Mexico	Form C-103
Office <u>District I</u> = (575) 393-6161	Energy, Minerals and Natural Resources	Revised July 18, 2013
1625 N. French Dr., Hobbs, NM 88240 District II = (575) 748-1283	AN CONSTRUCTION DURING	WELL API NO. 30-015-43779
811 S. First St., Artesia, NM 88210 District III – (505) 334-6178	OIL CONSERVATION DIVISION	5. Indicate Type of Lease
1000 Rio Brazos Rd., Aztec, NM 87410	1220 South St. Francis Dr. Santa Fe, NM 87505	STATE STATE FEE
<u>District IV</u> - (505) 476-3460 1220 S. St. Francis Dr., Santa Fe, NM	Salita I.e, INIVI 67303	6. State Oil & Gas Lease No. NMNM115417
87505 SUNDRY NOT	ICES AND REPORTS ON WELLS	7. Lease Name or Unit Agreement Name
(DO NOT USE THIS FORM FOR PROPO	SALS TO DRILL OR TO DEEPEN OR PLUG BACK TO A	BIG PAPI FEDERAL COM
PROPOSALS.)	CATION FOR PERMIT" (FORM C-101) FOR SUCH	8. Well Number
1. Type of Well: Oil Well	Gas Well Other SWD	12H
2. Name of Operator COG OPERATING, LLC		9. OGRID Number 229137
3. Address of Operator		10. Pool name or
2208 W Main St. Artesia, NM 882	10	CORRAL CANYON; BONE SPRINGS
4. Well Location	****	
Unit Letter _B :200		feet from the EAST_line
Section 4	Township 26S Range 29E  11. Elevation (Show whether DR, RKB, RT, GR, etc.	NMPM County EDDY, NM
<b>南部伊州岛 [18] 西部北京</b>	11. Elevation (Snow whether DR, RRD, R1, GR, etc.	
12. Check A	Appropriate Box to Indicate Nature of Notice,	Report or Other Data
NOTICE OF IN	TENTION TO: SUB	SEQUENT REPORT OF:
PERFORM REMEDIAL WORK	PLUG AND ABANDON  REMEDIAL WOR	
TEMPORARILY ABANDON	CHANGE PLANS COMMENCE DR	_
PULL OR ALTER CASING DOWNHOLE COMMINGLE	MULTIPLE COMPL CASING/CEMEN	T JOB L
CLOSED-LOOP SYSTEM		
OTHER:	Off Lease Measurement 🗵 OTHER: 🗌	
	leted operations. (Clearly state all pertinent details, an ork). SEE RULE 19.15.7.14 NMAC. For Multiple Co.	
proposed completion or rec		implemons. Attach wendore diagram of
I hereby certify that the information	above is true and complete to the best of my knowledg	e and belief.
COG Production, LLC would like to	respectfully request approval to Off Lease Measurement	ent – Oil Only.
BIG PAPI FEDERAL COM 12H SE	EC. 4,T26S-R29E 30-015-43779	
Planca see attrohed detailed Off Leav	se Measurement information, diagram and maps.	
r lease see attached detailed Off Leas	se measurement information, diagram and maps.	
^ _		
SIGNATURE PARTY BOA	TITLE Regulatory Technician II	DATE: 09.17.19
SIGNATURE: Jeanette Ban	TITLE Regulatory reclinician in	DATE
Type or print name		
Jeanette Barron E-mail ac	ddress: <u>jbarron@concho.com</u> PHONE: 575-748	-6974
For State Use Only		_
APPROVED BY:	TITLE	DATE
Conditions of Approval (if any):		= 111 -

State of New Mexico DISTRICT I 1625 N. FRENCH DR., HOBBS, NM 88240 Phone: (575) 393-6161 Fax: (575) 393-9720 Energy, Minerals & Natural Resources Department DISTRICT II 811 S. FIRST ST., ARTESIA, NM 88210 Phone: (575) 748-1283 Fax: (575) 748-9720 OIL CONSERVATION DIVISION Revised August 1, 2011 Submit one copy to appropriate 1220 SOUTH ST. FRANCIS DR. District Office DISTRICT III 1000 RIO BRAZOS RD., AZTEC, NM 87410 Phone: (505) 334-6178 Fax: (505) 334-6170 Santa Fe, New Mexico 87505 DISTRICT IV 1220 S. ST. FRANCIS DR., SANTA FE, NM 87505 Phone: (505) 476-3460 Fax: (506) 476-3462 ☐ AMENDED REPORT WELL LOCATION AND ACREAGE DEDICATION PLAT API Number Pool Code Pool Name 30-015-43779 13354 Corral Canyon; Bone Spring, South Property Code Property Name Well Number 308596 BIG PAPI FEDERAL COM 12H OGRID No. Operator Name Elevation 229137 COG OPERATING, LLC 2976.5' Surface Location UL or lot No. Section Lot idn Feet from the Township Range North/South line Feet from the East/West line В 4 29-E 26-S 200 NORTH 2060 **EAST** Bottom Hole Location If Different From Surface UL or lot No. Section Lot Idn Feet from the Township Range North/South line Feet from the East/West line 0 9 26-S 29-E 330 SOUTH 1975 EAST Dedicated Acres Joint or Infill Consolidation Code Order No. NO ALLOWABLE WILL BE ASSIGNED TO THIS COMPLETION UNTIL ALL INTERESTS HAVE BEEN CONSOLIDATED OR A NON-STANDARD UNIT HAS BEEN APPROVED BY THE DIVISION SEE PAGE 2

> PAGE 1 OF 2 W.O. # 18-1761 DRAWN BY: JH

Form C-102

County

**EDDY** 

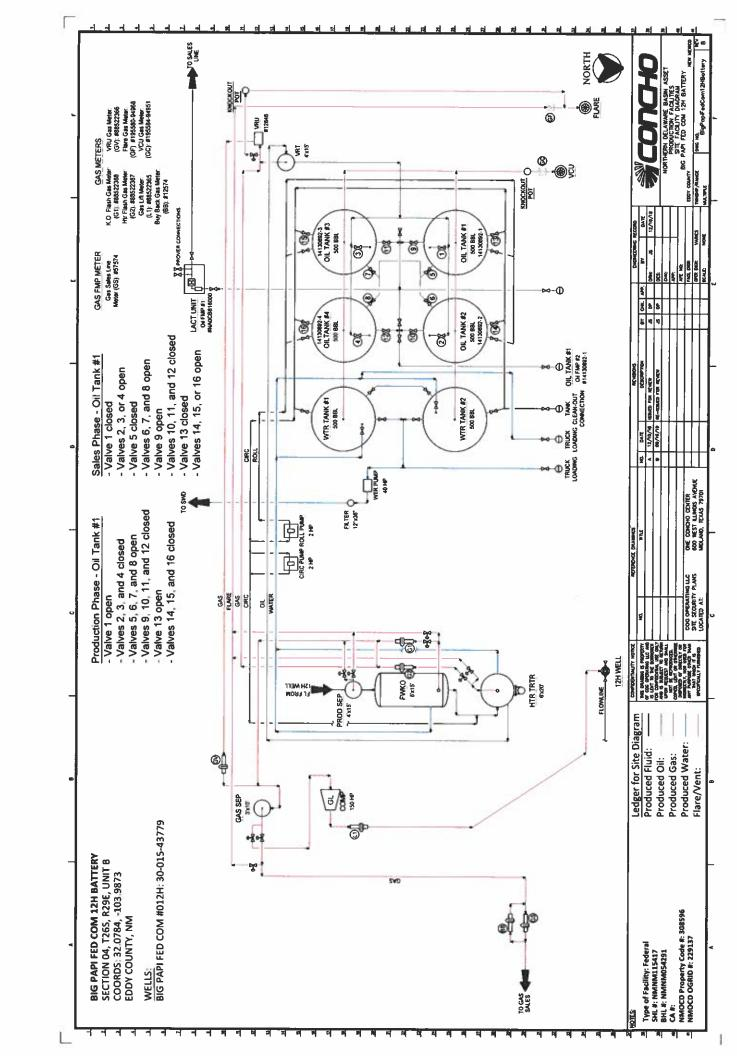
County

**EDDY** 

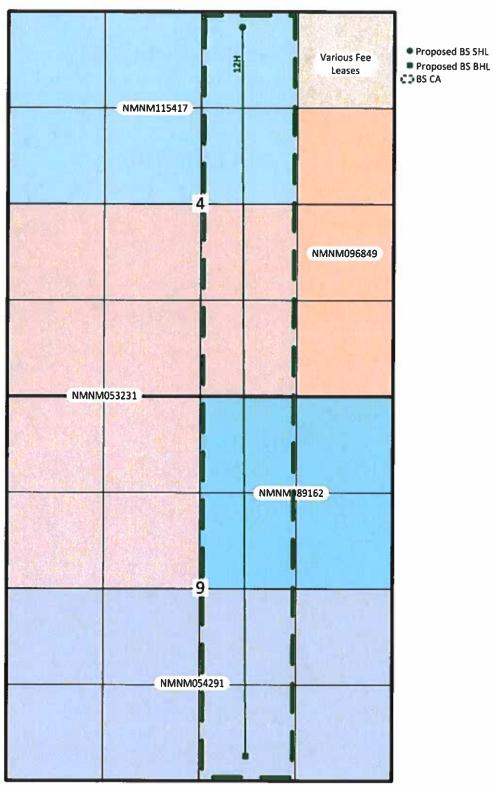
Property Code 308596	Property Name BIG PAPI FEDERAL COM	Well Number 12H
ogrid No. 229137	Operator Name COG OPERATING, LLC	Elevation 2976.5'
	LOT 3  Y=392631.8 N  X=647882.2 E  KICK OFF POINT - 8,029'  212' FNL & 2079' FEL  UPPER PERF - 8,845' 637' FNL & 2079' FEL  40.15 Ac  NAD 83 NME SURFACE LOCATION Y=392434.3 N X=648488.6 E LAT.=32.078409' N LONG=103.987378' W	
	BOREF DIRECT COG OF FEDER SURVE	PATH SHOWN HEREON IS BASED ON TIONAL SURVEY REPORT PROVIDED BY PERATING, LLC. FOR THE BIG PARCEON TYING, LLC ON OCTOBER 3, 2018
SECTION 4 SECTION 9	herei my is or su inclu or tu inclu or tu inclu or tu come or to come by is	SCALE: 1"=1200'  DPERATOR CERTIFICATION  I hereby certify that the information in is true and complete to the best of the information in its true and complete to the best of the information in the information of the information of the information of the proposed bottom hole locations a right to drill this well at this ion pursuant to a contract with an or of such mineral or working interest in a voluntary pooling agreement or a nulsory pooling order heretofore enterned division.  Bayon Date  anette Barron
	Prin  jba E-m  SI  shown notes under true  PROPOSED BOTTOM HOLE LOCATION Y=382323.8 N Y=5482323.8 N Date	rron@concho.com  ail Address  URVEYOR CERTIFICATION  I hereby certify that the well location on this plat was plotted from field of actual surveys made by me or my supervision, and that the same and correct to the best of my belief.  1. 19, 2015/OCT. 3, 2018  of Survey/Date of Geographic Survey.  The L. HARCRON  WEARCRON  WE
	LOWER PERF — 18,435' 424' FSL & 1980' FEL  Y=381991.4 N X=648004.1 E  B.H. 5 1975' X=649337.6 E	17777 80 ESSION 1/17/

Inten	t	As Dri	lled	x										
API#	ł													
	rator Na G OPEI	me: RATING,	LLC.			1	perty N			RAL C	ОМ			Well Number 12H
Kick C	Off Point	(КОР)											-	
UL B	Section 4	Township 26-S	Range 29-E	Lot	Feet 212		From f		Feet		From	n E/W	County	
Latitu	<u> </u>	1		<u> </u>	Longitu		1						NAD 83	
First 1	Γake Poir	nt (FTP)			<u> </u>		:							
UL B	Section 4	Township 26-S	Range 29-E	Lot	Feet 637		From NOR		Feet 207		Fron	n E/W	County EDDY	
Latitu 32.0	ode 077208	3			Longitu -103.		7396				<u> </u>		NAD 83	
Last T	ake Poin	t (LTP)												
O O	Section 9	Township 26-S	Range 29-E	Lot	Feet 424		m N/S UTH	Feet 198		From EAS		Count EDD		
Latitu 32.0	ode 050872	2			Longitu -103.		818					NAD 83		
		defining v	vell for th	e Horiz	contal Sp	pacinį	g Unit?							
s this	well an i	infill well?			]									
	l is yes pl ng Unit.	ease provi	de API if a	availab	le, Oper	ator	Name :	and v	vell n	umber	for [	Definir	g well fo	r Horizontal
API#														
Oper	ator Nar	ne:	l			Prop	perty N	ame:						Well Number

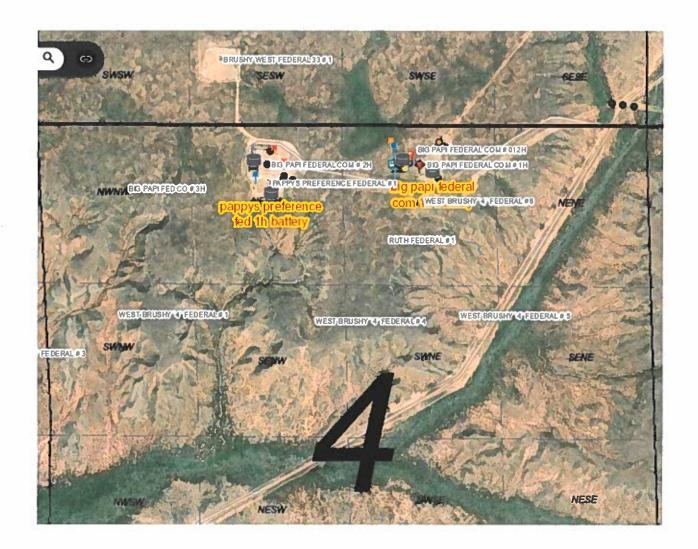
KZ 06/29/2018



## Big Papi Federal Wells



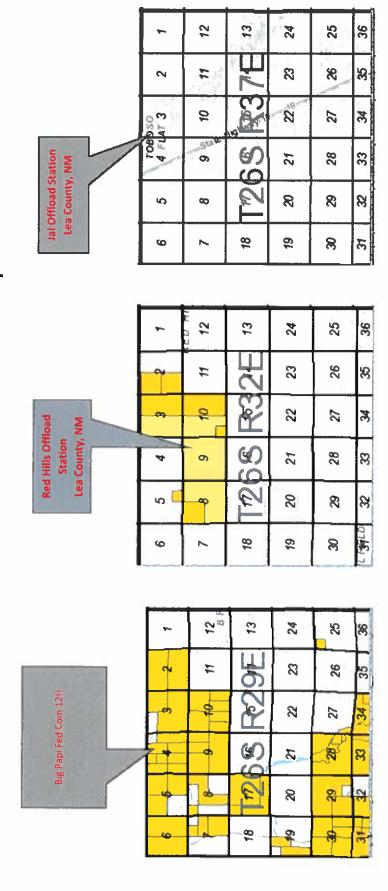
Sec. 4, 9-T26S-R29E Eddy County, NM



Big Papi Fed Com 12H

જ

Red Hills and Jal Offload Station Map



Production	Production Summary Report										
API: 30-015-43779	5-43779										
<b>BIG PAPI F</b>	BIG PAPI FEDERAL COM #012H										
Printed Or	Printed On: Wednesday, September 04 2019										
		Production	_				Injection			:	
Year	Pool	Month	Oil(BBLS)	Gas(MCF)	Water(BBL Days P/I	Days P/I	Water(BBL	Co2(MCF)	Water(BBL Co2(MCF) Gas(MCF) Other	Other	Pressure
2019	[13354] CORRAL CANYON; BONE SPRING, SOUTH	Jan	32015	78155	69109	31	0	0	0	0	0
2019	[13354] CORRAL CANYON, BONE SPRING, SOUTH	Feb	23980	61889	52490	27	0	0	0	0	
2019	[13354] CORRAL CANYON; BONE SPRING, SOUTH	Mar	23194	64204	54946	31	0	0	0	0	0
2019	[13354] CORRAL CANYON; BONE SPRING, SOUTH	Apr	19602	60409	52649	30	0	0	0	0	0
2019	[13354] CORRAL CANYON; BONE SPRING, SOUTH	May	17708	58836	52495	31	0	0	0	0	0
2019	[13354] CORRAL CANYON, BONE SPRING, SOUTH	սոլ	14905	51600	44175	30		0	0	٥	c

			RIC DADI CENEDAL COM 12H					
			DIO PAPI PEDENAL COM 12H					
Date Sent	Initials	Name	Address	City	State	State ZipCode	Certified Return Receipt No.	Delivered
	99	CANAAN RESOURCES DRILLING COMPANY LLC	1101 N BROADWAY AVE SUITE 300	OKLAHOMA CITY	š	73103		
	J.B	CRP XII HOLDINGS LLC DBA CRP XII LLC	1101 N BROADWAY STE 300	OKLAHOMA CITY	š	73103	9414 8149 0246 9822 0297 45	
	98	BLM CARLSBAD	620 E. GREENE ST	CARLSBAD	ΣN	88220-6292	88220-6292 9414 8149 0246 9822 0333 84	
	89	MITCHEL E CHENEY	7670 WOODWAY, SUITE 175	HOUSTON	¥	77063	9414 8149 0246 9822 0333 15	
	18	EILEEN M GROOMS REVOCABLE TRUST	1000 W FOURTH ST	ROSWELL	ΣZ	88201-0000	88201-0000 9414 8149 0246 9822 0333 22	
	18	NESTEGG ENERGY CORP	2308 SIERRA VISTA RD	ARTESIA	ΣŽ	88210-9409	88210-9409 9414 8149 0246 9822 0333 39	
	J.B	MORRIS E SCHERTZ	P O BOX 2588	ROSWELL	ΣZ	88202-2588	88202-2588 9414 8149 0246 9822 0333 46	
	<b>6</b> 4	NUEVO SEIS LTD PARTNERSHIP	PO BOX 2588	ROSWELL	ΣN	88202	9414 8149 0246 9822 0333 53	
	18	RR HINKLE COMPANY INC	PO 80X 2292	ROSWELL	MΝ	88202-2292	88202-2292 9414 8149 0246 9822 0333 60	
	99	NEWMAN PARTNERSHIP	615 EUZABETH ST	KEY WEST	F.	33040	9414 8149 0246 9822 0333 77	
	18	DANIELLE HANNIFIN LAMBERTZ	P O BOX 182	ROSWELL	ΣN	88202-0182	88202-0182 9414 8149 0246 9822 0333 91	
	18	LYNN S. & GRACE CHARUK	3921 TANFORAN AVENUE	MIDLAND	×	79707-1427	79707-1427 9414 8149 0246 9822 0334 07	
	æ	TD MINERALS LLC	8111 WESTCHESTER DRIVE STE 900	DALLAS,	×	75225	9414 8149 0246 9822 0334 14	
	98	WING RESOURCES III LLC	2100 MCKINNEY AVE STE 1540	DALLAS,	¥	75201	9414 8149 0246 9822 0334 21	
	æ	PONY OIL OPERATING LLC	4245 N CENTRAL EXPY. STE 320 BOX 109	DALLAS,	¥	75205	9414 8149 0246 9822 0334 38	
	<u>8</u>	MERPEL LLC	4245 N CENTRAL EXPY. STE 320 BOX 109	DALLAS,	×	75205	9414 8149 0246 9822 0334 45	

Form 3160-5 (June 2015)

## UNITED STATES DEPARTMENT OF THE INTERIOR BUREAU OF LAND MANAGEMENT

SUNDRY NOTICES AND REPORTS ON WELLS

Do not use this form for proposals to drill or to re-enter an abandoned well. Use form 3160-3 (APD) for such proposals.

FORM APPROVED OMB NO. 1004-0137 Expires: January 31, 2018

- 1	
ı	5. Lease Serial No.
ı	NMNM115417
ı	
1	6. If Indian, Allottee or Tribe Name

		· · · · · · · · · · · · · · · · · · ·						
SUBMIT IN	TRIPLICATE - Other instruct	ions on page 2		7. If Unit or CA/Agreement, Name and/or No.				
1. Type of Well  ☑ Oil Well ☐ Gas Well ☐ Oth	er			8. Well Name and No. BIG PAPI FEDERAL COM 12H				
Name of Operator     COG OPERATING LLC	Contact: JEAI E-Mail: JBARRON@CC	NETTE BARRON INCHO.COM		9. API Well No. 30-015-43779				
3a. Address 2208 W MAIN STREET ARTESIA, NM 88210		Phone No. (include area cod : 575-748-6974	le)	10. Field and Pool or E. CORRAL CANYO	xploratory Area ON;BONE SPRING			
4. Location of Well (Footage, Sec., T.	, R., M., or Survey Description)	`		11. County or Parish, S EDDY COUNTY,				
12. CHECK THE AF	PROPRIATE BOX(ES) TO I	INDICATE NATURE	OF NOTICE,	REPORT, OR OTH	ER DATA			
TYPE OF SUBMISSION		ТҮРЕ (	OF ACTION					
Notice of Intent		ion (Start/Resume)	☐ Water Shut-Off					
	ation	■ Well Integrity						
☐ Subsequent Report ☐ Casing Repair ☐ New Construction ☐ Reco				lete	Other     ■			
☐ Final Abandonment Notice ☐ Change Plans ☐ Plug and Abandon ☐ Ten				arily Abandon	Production Facility Changes			
				Disposal				
If the proposal is to deepen directionally or recomplete horizontally, give subsurface locations and measured and true vertical depths of all pertinent markers and zones. Attach the Bond under which the work will be performed or provide the Bond No. on file with BLA/BIA. Required subsequent reports must be filed within 30 days following completion of the involved operations. If the operation results in a multiple completion in a new interval, a Form 3160-4 must be filed once testing has been completed. Final Abandonment Notices must be filed only after all requirements, including reclamation, have been completed and the operator has determined that the site is ready for final inspection.  COG OPERATING LLC RESPECTFULLY REQUESTS DESIGNATION OF GAS FACILITY MEASUREMENT POINTS FOR BIG PAPI FEDERAL COM 12H BATTERY  GAS FACILITY MEASUREMENT POINT SALES METER # 57574 MEETS API AND AGA STANDARDS AND WILL MEASURE AND BE CALIBRATED ACCORDING TO ALL FEDERAL REQUIREMENTS AND REGULATIONS.  PLEASE SEE ATTACHED SITE FACILITY DIAGRAM								
		ATING LLC, sent to the (	Carlsbad					
Name (Printed/Typed) JEANETTI	E BARRON	Title REGU	LATORY ANA	ALYST				
Signature (Electronic S	ubmission)	Date 09/17/	2019					
	THIS SPACE FOR F	EDERAL OR STATE	OFFICE US	BE				
Approved By		Title		· ·	Date			
Conditions of approval, if any, are attached certify that the applicant holds legal or equivalent would entitle the applicant to conduction	itable title to those rights in the subje							
Fitle 18 U.S.C. Section 1001 and Title 43 1	J.S.C. Section 1212, make it a crime	for any person knowingly an	d willfully to ma	ke to any department or a	gency of the United			

Form 3160-5 (June 2015)

## **UNITED STATES**

FORM APPROVED

DE BUNDRY SUNDRY Do not use thi abandoned wei		O. 1004-0137 anuary 31, 2018 or Tribe Name							
	TRIPLICATE - Other inst			7. If Unit or CA/Agree	rement, Name and/or No.				
1. Type of Well  ☑ Oil Well ☐ Gas Well ☐ Oth	ner			8. Well Name and No BIG PAPI FEDER					
Name of Operator     COG OPERATING LLC	9. API Well No. 30-015-43779	· 							
3a. Address 2208 W MAIN STREET ARTESIA, NM 88210		10. Field and Pool or Exploratory Area CORRAL CANYON;BONE SPRING							
4. Location of Well (Footage, Sec., T., R., M., or Survey Description)  11. County or Parish, State  EDDY COUNTY, NM									
12. CHECK THE APPROPRIATE BOX(ES) TO INDICATE NATURE OF NOTICE, REPORT, OR OTHER DATA									
12. CHECK THE AP	PROPRIATE BOX(ES)	TO INDICATE NATURE O	F NOTICE,	REPORT, OR OTI	HER DATA				
12. CHECK THE AF	PPROPRIATE BOX(ES)		F ACTION	REPORT, OR OTI	HER DATA				
	☐ Acidize	TYPE OF	ACTION Producti	on (Start/Resume)	☐ Water Shut-Off				
TYPE OF SUBMISSION  Notice of Intent	☐ Acidize ☐ Alter Casing	TYPE OF  Deepen Hydraulic Fracturing	□ Producti □ Reclama	on (Start/Resume)	☐ Water Shut-Off				
TYPE OF SUBMISSION  ☑ Notice of Intent ☐ Subsequent Report	☐ Acidize ☐ Alter Casing ☐ Casing Repair	TYPE OF  Deepen Hydraulic Fracturing New Construction	☐ Producti ☐ Reclama	on (Start/Resume) ition	□ Water Shut-Off □ Well Integrity ☑ Other				
TYPE OF SUBMISSION  Notice of Intent	☐ Acidize ☐ Alter Casing ☐ Casing Repair ☐ Change Plans	TYPE OF  Deepen Hydraulic Fracturing New Construction Plug and Abandon	ACTION    Producti   Reclama   Recomp	on (Start/Resume) tion lete trily Abandon	☐ Water Shut-Off				
TYPE OF SUBMISSION  ☑ Notice of Intent ☐ Subsequent Report ☐ Final Abandonment Notice	☐ Acidize ☐ Alter Casing ☐ Casing Repair ☐ Change Plans ☐ Convert to Injection	TYPE OF  Deepen Hydraulic Fracturing New Construction Plug and Abandon Plug Back	ACTION  Producti Reclama Recomp Tempora Water D	on (Start/Resume) tion lete srily Abandon	☐ Water Shut-Off ☐ Well Integrity ☑ Other Production Facility Changes				
TYPE OF SUBMISSION  ☑ Notice of Intent ☐ Subsequent Report	Acidize Alter Casing Casing Repair Change Plans Convert to Injection Cration: Clearly state all pertiner	TYPE OF  Deepen Hydraulic Fracturing New Construction Plug and Abandon Plug Back It details, including estimated starting give subsurface locations and measus the Bond No. on file with BLM/BIA	ACTION  Producti Reclama Recomp Tempora Water D g date of any pr red and true ver Required sub	on (Start/Resume)  tion  lete  trily Abandon  isposal  oposed work and appro tical depths of all pertir sequent reports must be ew interval, a Form 316	■ Water Shut-Off ■ Well Integrity ■ Other Production Facility Changes  ximate duration thereof. ent markers and zones. filed within 30 days 10-4 must be filed once				
TYPE OF SUBMISSION  Notice of Intent Subsequent Report Final Abandonment Notice  13. Describe Proposed or Completed Ope If the proposal is to deepen directiona Attach the Bond under which the wor following completion of the involved testing has been completed. Final Ab	Acidize Alter Casing Casing Repair Change Plans Convert to Injection Clearly state all pertinerally or recomplete horizontally, k will be performed or provide operations. If the operation resonandonment Notices must be file nal inspection.  PECTFULLY REQUESTS	TYPE OF  Deepen  Hydraulic Fracturing  New Construction  Plug and Abandon  Plug Back  It details, including estimated starting give subsurface locations and measure the Bond No. on file with BLM/BIA aults in a multiple completion or record only after all requirements, including	Producti Reclama Recomp Tempora Water D g date of any pr red and true ver Required sub mpletion in a n- ing reclamation	on (Start/Resume)  tion  lete  trily Abandon  isposal  oposed work and appro- tical depths of all pertin- sequent reports must be ew interval, a Form 316 , have been completed a	■ Water Shut-Off ■ Well Integrity ■ Other Production Facility Changes  Eximate duration thereof. Hent markers and zones. Filed within 30 days 10-4 must be filed once and the operator has				
TYPE OF SUBMISSION  Notice of Intent Subsequent Report Final Abandonment Notice  13. Describe Proposed or Completed Ope If the proposal is to deepen directiona Attach the Bond under which the wor following completion of the involved testing has been completed. Final Ab determined that the site is ready for fit COG OPERATING LLC RESE	Acidize Acidize Alter Casing Casing Repair Change Plans Convert to Injection Convert to Injec	TYPE OF  Deepen Hydraulic Fracturing New Construction Plug and Abandon Plug Back It details, including estimated starting give subsurface locations and measure the Bond No. on file with BLM/BIA ults in a multiple completion or record only after all requirements, including	ACTION  Producti Reclama Recompi Tempora Water D g date of any pr red and true ver Required sub mpletion in a n ing reclamation	on (Start/Resume)  tion  lete  trily Abandon  isposal  oposed work and appro- tical depths of all pertir sequent reports must be ew interval, a Form 316, have been completed a	■ Water Shut-Off ■ Well Integrity ■ Other Production Facility Changes  ximate duration thereof. tent markers and zones. If filed within 30 days 0-4 must be filed once and the operator has  S FOR BIG PAPI				

14. I hereby certify tha	t the foregoing is true and correct.  Electronic Submission #483686 verifie  For COG OPERATING L(	d by the .C, sen	e BLM Well Information System nt to the Carlsbad							
Name (Printed/Type	d) JEANETTE BARRON	Title	REGULATORY TECHNICIAN							
Signature	(Electronic Submission)	Date	09/17/2019							
	THIS SPACE FOR FEDERAL OR STATE OFFICE USE									
Approved By		Title	D	ate						
Conditions of approval, if any, are attached. Approval of this notice does not warrant or certify that the applicant holds legal or equitable title to those rights in the subject lease which would entitle the applicant to conduct operations thereon.			ce							

Title 18 U.S.C. Section 1001 and Title 43 U.S.C. Section 1212, make it a crime for any person knowingly and willfully to make to any department or agency of the United States any false, fictitious or fraudulent statements or representations as to any matter within its jurisdiction.