Application

Received: <u>09/17/2019</u>

9/17/19	reviewer: DM	TYPE: CTB	APP NO:	pDM1929461543

ABOVE THIS TABLE FOR OCD DIVISION USE ONLY

NEW MEXICO OIL CONSEI - Geological & Engineer 1220 South St. Francis Drive, Sa	ring Bureau – (()
ADMINISTRATIVE APPLICA	
THIS CHECKLIST IS MANDATORY FOR ALL ADMINISTRATIVE APP REGULATIONS WHICH REQUIRE PROCESSING AT	
Applicant: RIDGEWAY ARIZONA OIL CORPORATION	OGRID Number: 164557
Well Name: MULTIPLE, SEE ATTACHED	API: SEE ATTACHED
Pool: SAN ANDRES	Pool Code: 12049
SUBMIT ACCURATE AND COMPLETE INFORMATION REC	
1) TYPE OF APPLICATION: Check those which apply for A. Location – Spacing Unit – Simultaneous Dedica	
[II] Injection – Disposal – Pressure Increase – Er	FOR OCD ONLY Poply. Notice Complete Application Content Complete Publication is attached, and/or, submitted with this application for to the best of my knowledge. I also lication until the required information and
	014.714.0
WILLIAM BOYD	9/17/19 Date
Print or Type Name	
rilit of Type Name	(713) 574-7912
With Mars	Phone Number
	wboyd pedevco.com
Signature	e-mail address

<u>District I</u> 1625 N. French Drive, Hobbs, NM 88240 District II

811 S. First St., Artesia, NM 88210

District III 1000 Río Brazos Road, Aztec, NM 87410

District IV 1220 S. St Francis Dr, Santa Fe, NM 87505

State of New Mexico Energy, Minerals and Natural Resources Department

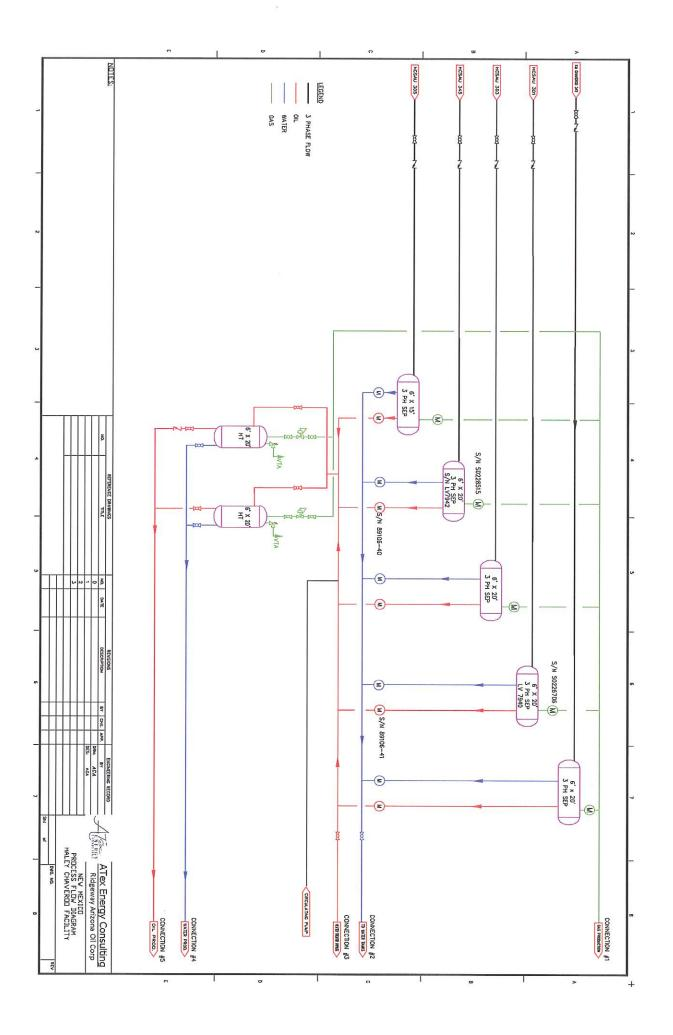
OIL CONSERVATION DIVISION

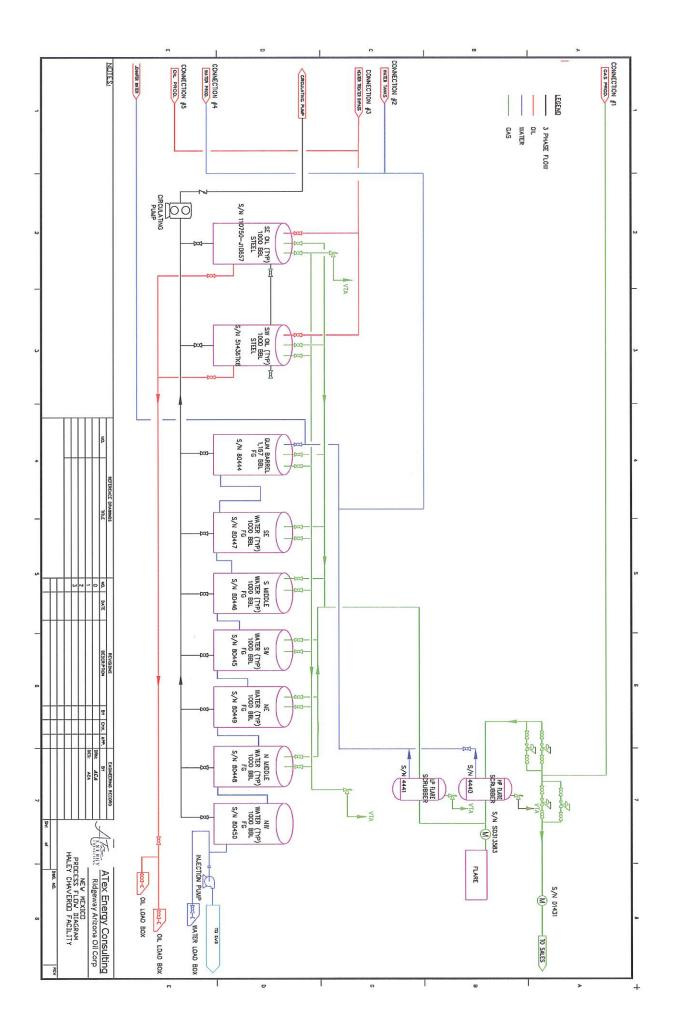
1220 S. St Francis Drive Santa Fe, New Mexico 87505


Form C-107-B Revised August 1, 2011

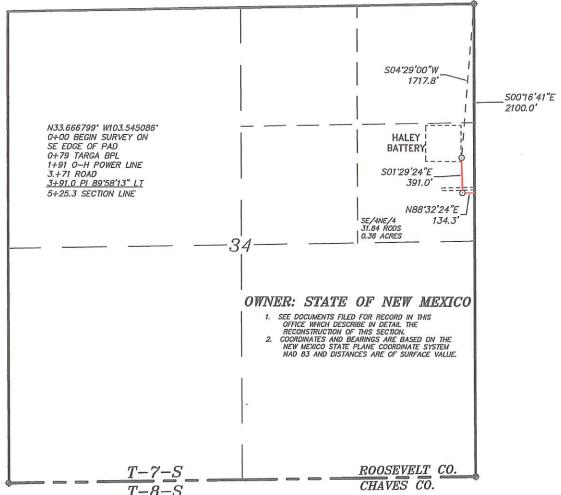
Submit the original application to the Santa Fe office with one copy to the appropriate District Office.

OPERATOR NAME:	ATION FOR SURFACE (Ridgeway Arizona Oil Corpora		_ `	OWNERSHIP)	
OPERATOR NAME: OPERATOR ADDRESS:	575 N Dairy Ashford Rd, Suite	· · · · · · · · · · · · · · · · · · ·	-	<i>'</i> 079	
APPLICATION TYPE:	575 IV Daily Ashrold Rd, Stille	210, Energy Center II,	i i i i i i i i i i i i i i i i i i i	V17	
	Commingling Pool and Lease Co	mmingling	Storage and Measure	ement (Only if not Surface	e Commingled)
LEASE TYPE:	<u> </u>		J	, -	,
Is this an Amendment to exist	sting Order? Yes Mo If anagement (BLM) and State Land	"Yes", please include			ingling
		OL COMMINGLIN ts with the following in			
(1) Pool Names and Codes	Gravities / BTU of Non-Commingled Production	Calculated Gravities / BTU of Commingled Production		Calculated Value of Commingled Production	Volumes
(3) Has all interest owners been	Please attach sheet				
		LEASE COMMIN			
(1) Complete Sections A and					
	(D) OFF-LEASE ST				
(1) Is all production from san		ets with the following	iniormation		
(2) Include proof of notice to					
111111111111111111111111111111111111111	(E) ADDITIONAL INFO	DRMATION (for all ts with the following in		pes)	
· ·	cility, including legal location. es showing all well and facility locat			te lande are involved	
	Vell Numbers, and API Numbers.	ions, menice tease manis	cis is rederat of Sta	ic failes are involved.	
I hereby certify that the informa	tion above is true and complete to the	e best of my knowledge ar	ıd belief,		
signature:///WB@	У	TLE: LAND & REGULA	ATOYR MGR. D	ATE:9/17/2019	
TYPE OR PRINT NAME	_WILLIAM BOYD	THE TANK OF THE PARTY OF THE PA	TELEPHON	IE NO.:_(713) 496-0986	5
E-MAIL ADDRESS: W	BOYD@PEDEVCO.COM				










LEGAL DESCRIPTION

A STRIP OF LAND 30.0 FEET WIDE, LOCATED IN SECTION 34, TOWNSHIP 7 SOUTH, RANGE 33 EAST, N.M.P.M., ROOSEVELT COUNTY, NEW MEXICO AND BEING 15.0 FEET LEFT AND 15.0 FEET RIGHT OF THE FOLLOWING DESCRIBED CENTERLINE SURVEY.

BEGINNING AT A POINT WHICH LIES S.04°29'00"W., 1717.8 FEET FROM THE NORTHEAST CORNER OF SAID SECTION 34; THENCE S.01"29'24"E., 391.0 FEET; THENCE N.88'32'24"E., 134.3 FEET TO A POINT ON THE EAST SECTION LINE WHICH LIES S.00"16'41"E., 2100.0 FEET FROM THE NORTHEAST CORNER OF SAID SECTION 34. SAID STRIP OF LAND BEING 525.3 FEET OR 31.84 RODS IN LENGTH AND CONTAINING 0.36 ACRES, MORE OR LESS, AND BEING ALLOCATED BY FORTIES AS FOLLOWS.

SE/4NE/4 31.84 RODS OR 0.36 ACRES



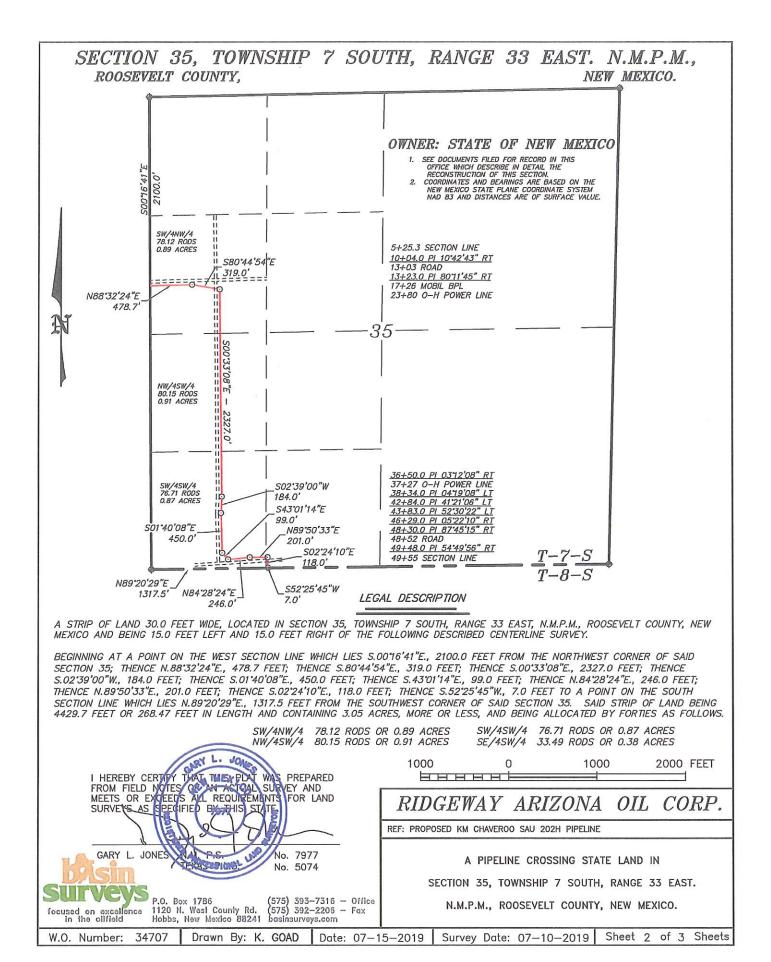


RIDGEWAY ARIZONA OIL CORP.

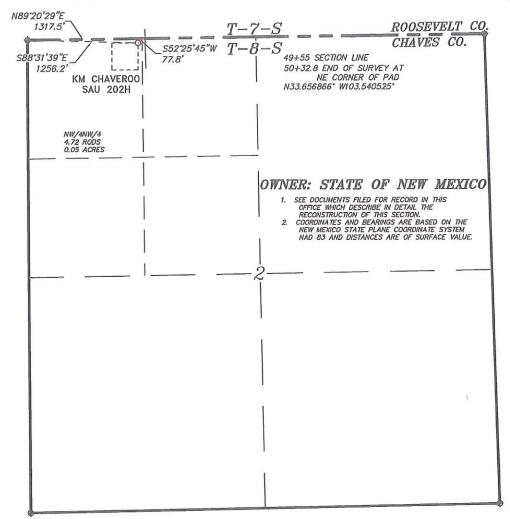
REF: PROPOSED KM CHAVEROO SAU 202H PIPELINE

A PIPELINE CROSSING STATE LAND IN SECTION 34, TOWNSHIP 7 SOUTH, RANGE 33 EAST. N.M.P.M., ROOSEVELT COUNTY, NEW MEXICO.

34707 Drawn By: K. GOAD Date: 07-15-2019 | Survey Date: 07-10-2019 Sheet 1 of 3 Sheets



SECTION 2, TOWNSHIP 8 SOUTH, RANGE 33 EAST. N.M.P.M., CHAVES COUNTY, NEW MEXICO.



LEGAL DESCRIPTION

A STRIP OF LAND 30.0 FEET WIDE, LOCATED IN SECTION 2, TOWNSHIP 8 SOUTH, RANGE 33 EAST, N.M.P.M., CHAVES COUNTY, NEW MEXICO AND BEING 15.0 FEET LEFT AND 15.0 FEET RIGHT OF THE FOLLOWING DESCRIBED CENTERLINE SURVEY.

BEGINNING AT A POINT ONT HE NORTH SECTION LINE WHICH LIES N.89°20'29"E., 1317.5 FEET FROM THE NORTHWEST CORNER OF SAID SECTION 2; THENCE S.52°25'45"W., 77.8 FEET TO THE END OF THIS LINE WHICH LIES S.88°31'39"E., 1256.2 FEET FROMT HE NORTHWEST CORNER OF SAID SECTION 2. SAID STRIP OF LAND BEING 77.8 FEET OR 4.72 RODS IN LENGTH AND CONTAINING 0.05 ACRES, MORE OR LESS AND BEING ALLOCATED BY FORTIES AS FOLLOWS.

NW/4NW/4 4.72 RODS OR 0.05 ACRES

1000



REF: PROPOSED KM CHAVEROO SAU 202H PIPELINE

A PIPELINE CROSSING STATE LAND IN SECTION 2, TOWNSHIP 8 SOUTH, RANGE 33 EAST.

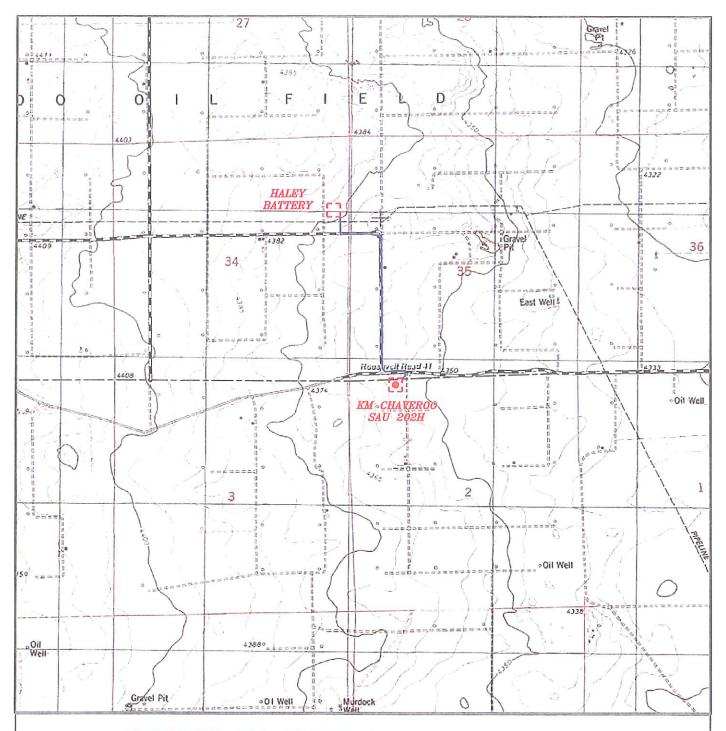
N.M.P.M., CHAVES COUNTY, NEW MEXICO.

RIDGEWAY ARIZONA OIL CORP.

1000

2000 FEET

W.O. Number: 34707 | Drawn By: K. GOAD | Date: 07-15-2019 | Survey Date: 07-10-2019 | Sheet 3 of 3 Sheets



PROPOSED KM CHAVEROO SAU 202H PIPELINE

Section 2, Township 8 South, Range 33 East, N.M.P.M., Chaves County, New Mexico.



P.O. Box 1786 1120 N. West County Rd. Hobbs, New Mexico 8824 (575) 393-7316 - Office (575) 392-2206 - Fax basinsurveys.com

0,	1000'	2000'	3000	4000'
	SCA	LE: 1" =	2000'	
W.O.	Number:	KJG 3	4707	
Surv	ey Date:	07-10	0-2019	
BLUE	OW TINT - TINT — . IRAL COLO	STATE L	AND	

RIDGEWAY ARIZONA OIL CORP



PROPOSED KM CHAVEROO SAU 202H PIPELINE

Section 2, Township 8 South, Range 33 East, N.M.P.M., Chaves County, New Mexico.



P.O. Box 1786 1120 N. West County Rd. Hobbs, New Mexico 88241 (575) 393-7316 — Office (575) 392-2206 — Fax basinsurveys.com

0'	1000'	2000'	3000'	4000'	
	SCA	LE: 1" =	2000'		1
W.O.	Number:	KJG 34	1707		1
Surv	ey Date:	07-10	-2019		q.
BLUE	OW TINT TINT — JRAL COLO	STATE LA	ND		

RIDGEWAY ARIZONA OIL CORP

8/2/2019, 2:16:58 PM

Bureau of Land Management, Texas Parks & Wildlife, Esri, HERE, Garmin, INCREMENT P, USGS, METINASA, EPA, USDA, OCD. BLM

1.5 m

1:36,112 0.75

0.38

0

2 km

Lease Schedule for C-107-B Surface Commingling

	1920	TOTAL					
100	80	I, M	33E	88	3	Chaves	K0-2019-0014
100	560	1, 2, 3, 4, E, F, G, H, J, K, L, N, O, P	33E	88	3	Chaves	OG-1195-0006
100	280	D, G, I, J, L, N, O	33E	75	34	Roosevelt	K0-1369-0007
100	360	A, B, C, E, F, H, K, M, P	33E	7 S	34	Roosevelt	K0-3935-0001
100	280	C, D, E, I, K, M, N	33E	75	33	Roosevelt	K0-3935-0001
100	80	B, G	33E	75	33	Roosevelt	E0-9235-0010
100	280	A, F, H, J, L, O, P	33E	75	33	Roosevelt	K0-1369-0007
Ridgeway WI%	Acres in Unit	Unit Letter	Rng	Twp	Sec	County	Lease Number
		Comprising 1,920 AC being all of 533-75-33E, 5-34-75-33E and 53-85-33E	1533-/5-	ingallo	70 AC bei	omprising 1,92	
		Haley Chaveroo San Andres Unit, Roosevelt County	indres U	ງo San A	Chavero	Haley	

	B0-8638-0033	OG-1062-0001	OG-1062-0001	K0-0527-0002	K0-0527-0002	Lease Number	
	Chaves	Chaves	Chaves	Chaves	Chaves	County	KM Comprisi
	2	1	1	1	2	Sec	Chaver
	85	88	85	88	85	Twp	oo San <i>f</i>) AC beii
	33E	33E	33E	33E	33E	Rng	Indres Ung all of
TOTAL	G	3, 4, E, F, I, J, K, L, M, N, O, P	E, F, G, H, I, J, K, L, M, N, O, P	1, 2, 3, 4	1, 2, H	Unit Letter	KM Chaveroo San Andres Unit, Chaves County Comprising 1,280 AC being all of S1-8S-33E and S2-8S-33E
1280	40	480	480	160	120	Acres in Unit	
2	100	100	100	100	100	Ridgeway WI %	

SCHEDULE OF AFFECTED WELLS

Status	Producing	Producing	Drilled not completed	Drilled not completed	Drilled not completed
County	Roosevelt	Roosevelt	Roosevelt	Roosevelt	Chaves
nmingling Rng	33E	38E	33E	33E	33E
Surface Cor Twp	7.5	7.8	7.8	75	88
ffected by 5 Sec	34	34	34	34	2
Wells to be Affected by Surface Commingling Unit Letter Sec Twp Rng	Ь	Ь	2	N	D
API#	30-041-20976	30-041-20984	30-041-20986	30-041-20987	30-005-29220
Well Name	HCSAU #305H	HCSAU #345H	HCSAU #301H	HCSAU #303H	KMC SAU #202H

6 months of production data is attached for producing wells.

API	Well Site	Date	Oil	Gas	Water
041-20984	HALEY CSAU #345H	3/19/2019	0	45	1499.98
041-20984	HALEY CSAU #345H	3/20/2019	6.51	0	2677.98
041-20984	HALEY CSAU #345H	3/21/2019	71.25	0	3610.79
041-20984	HALEY CSAU #345H	3/22/2019	99.13	0	3639.34
041-20984	HALEY CSAU #345H	3/23/2019	101.16	0	3936
041-20984	HALEY CSAU #345H	3/24/2019	97.17	0	3962.98
041-20984	HALEY CSAU #345H	3/25/2019	96.18	0	2797.34
041-20984	HALEY CSAU #345H	3/26/2019	0	0	0
041-20984	HALEY CSAU #345H	3/27/2019	38.16	0	2633.58
041-20984	HALEY CSAU #345H	3/28/2019	42.95	0	2319
041-20984	HALEY CSAU #345H	3/29/2019	0	0	0
041-20984	HALEY CSAU #345H	3/30/2019	51.28	0	2902.12
041-20984	HALEY CSAU #345H	3/31/2019	51.97	0	2887.92
041-20984	HALEY CSAU #345H	4/1/2019	62.03	0	4091
041-20984	HALEY CSAU #345H	4/2/2019	99.42	0	3735
041-20984	HALEY CSAU #345H	4/3/2019	46.55	0	2853.09
041-20984	HALEY CSAU #345H	4/4/2019	64.04	0	3523
041-20984	HALEY CSAU #345H	4/5/2019	112.11	0	3054
041-20984	HALEY CSAU #345H	4/6/2019	100.12	0	3274
041-20984	HALEY CSAU #345H	4/7/2019	13.01	0	627
041-20984	HALEY CSAU #345H	4/8/2019	0	0	0
041-20984	HALEY CSAU #345H	4/9/2019	0	0	0
041-20984	HALEY CSAU #345H	4/10/2019	0	0	0
041-20984	HALEY CSAU #345H	4/11/2019	0	0	0
041-20984	HALEY CSAU #345H	4/12/2019	0	0	0
041-20984	HALEY CSAU #345H	4/13/2019	0	0	0
041-20984	HALEY CSAU #345H	4/14/2019	0	0	0
041-20984	HALEY CSAU #345H	4/15/2019	0	0	0
041-20984	HALEY CSAU #345H	4/16/2019	27.15	0	2240.13
041-20984	HALEY CSAU #345H	4/17/2019	28.71	0	3949.21
041-20984	HALEY CSAU #345H	4/18/2019	63.41	0	4346
041-20984	HALEY CSAU #345H	4/19/2019	57.98	0	3685
041-20984	HALEY CSAU #345H	4/20/2019	30.14	0	2513.31
041-20984	HALEY CSAU #345H	4/21/2019	41.56	0	3098
041-20984	HALEY CSAU #345H	4/22/2019	32.18	0	2802
041-20984	HALEY CSAU #345H	4/23/2019	21.02	0	2485
041-20984	HALEY CSAU #345H	4/24/2019	18.78	0	2389
041-20984	HALEY CSAU #345H	4/25/2019	21.02	0	2202.77
041-20984	HALEY CSAU #345H	4/26/2019	26.14	0	2569
041-20984	HALEY CSAU #345H	4/27/2019	24.05	0	2335
041-20984	HALEY CSAU #345H	4/28/2019	22.07	0	2515
041-20984	HALEY CSAU #345H	4/29/2019	30.25	0	2344.55
041-20984	HALEY CSAU #345H	4/30/2019	23.16	0	2358
041-20984	HALEY CSAU #345H	5/1/2019	20.1	0	2456
041-20984	HALEY CSAU #345H	5/2/2019	18.07	0	2352
041-20984	HALEY CSAU #345H	5/3/2019	54.87	0	3199

API	Well Site	Date	Oil	Gas	Water
041-20984	HALEY CSAU #345H	5/4/2019	54.2	0	3875
041-20984	HALEY CSAU #345H	5/5/2019	55.98	0	3880
041-20984	HALEY CSAU #345H	5/6/2019	58.03	0	3960
041-20984	HALEY CSAU #345H	5/7/2019	54.18	0	3854
041-20984	HALEY CSAU #345H	5/8/2019	55.13	0	4099
041-20984	HALEY CSAU #345H	5/9/2019	51.71	0	3993
041-20984	HALEY CSAU #345H	5/10/2019	51.96	0	3697.19
041-20984	HALEY CSAU #345H	5/11/2019	32.84	0	3376
041-20984	HALEY CSAU #345H	5/12/2019	10	o	2085
041-20984	HALEY CSAU #345H	5/13/2019	14.02	0	1458
041-20984	HALEY CSAU #345H	5/14/2019	1	0	1
041-20984	HALEY CSAU #345H	5/15/2019	1	0	1
041-20984	HALEY CSAU #345H	5/16/2019	15.04	0	3160.86
041-20984	HALEY CSAU #345H	5/17/2019	18.96	0	3150
041-20984	HALEY CSAU #345H	5/18/2019	17.05	0	3111
041-20984	HALEY CSAU #345H	5/19/2019	16	0	3234
041-20984	HALEY CSAU #345H	5/20/2019	21.96	0	3430
041-20984	HALEY CSAU #345H	5/21/2019	21.97	0	3583
041-20984	HALEY CSAU #345H	5/22/2019	23.93	0	3676
041-20984	HALEY CSAU #345H	5/23/2019	32.41	0	3634
041-20984	HALEY CSAU #345H	5/24/2019	20.01	0	3429
041-20984	HALEY CSAU #345H	5/25/2019	25.01	0	3401
041-20984	HALEY CSAU #345H	5/26/2019	16.07	0	2493
041-20984	HALEY CSAU #345H	5/27/2019	5.96	0	2277
041-20984	HALEY CSAU #345H	5/28/2019	29.06	0	3626
041-20984	HALEY CSAU #345H	5/29/2019	23.55	0	3473
041-20984	HALEY CSAU #345H	5/30/2019	31.45	0	3594
041-20984	HALEY CSAU #345H	5/31/2019	16.55	0	2080.58
041-20984	HALEY CSAU #345H	6/1/2019	14.47	0	2980
041-20984	HALEY CSAU #345H	6/2/2019	14.38	0	3455.33
041-20984	HALEY CSAU #345H	6/3/2019	13.49	0	3191.32
041-20984	HALEY CSAU #345H	6/4/2019	16.92	0	3216
041-20984	HALEY CSAU #345H	6/5/2019	15	0	3717
041-20984	HALEY CSAU #345H	6/6/2019	24.08	0	3920
041-20984	HALEY CSAU #345H	6/7/2019	3.43	0	1664.89
041-20984	HALEY CSAU #345H	6/8/2019	0	0	0
041-20984	HALEY CSAU #345H	6/9/2019	0	0	0
041-20984	HALEY CSAU #345H	6/10/2019	0	0	0
041-20984	HALEY CSAU #345H	6/11/2019	0	0	0
041-20984	HALEY CSAU #345H	6/12/2019	0	0	0
041-20984	HALEY CSAU #345H	6/13/2019	0	0	0
041-20984	HALEY CSAU #345H	6/14/2019	0	0	0
041-20984	HALEY CSAU #345H	6/15/2019	0	0	0
041-20984	HALEY CSAU #345H	6/16/2019	0	0	0
041-20984	HALEY CSAU #345H	6/17/2019	0	0	0
041-20984	HALEY CSAU #345H	6/18/2019	0	0	0

API	Well Site	Date	Oil	Gas	Water
041-20984	HALEY CSAU #345H	6/19/2019	0	0	C
041-20984	HALEY CSAU #345H	6/20/2019	0	0	0
041-20984	HALEY CSAU #345H	6/21/2019	0	0	0
041-20984	HALEY CSAU #345H	6/22/2019	0	0	0
041-20984	HALEY CSAU #345H	6/23/2019	0	0	0
041-20984	HALEY CSAU #345H	6/24/2019	0	0	0
041-20984	HALEY CSAU #345H	6/25/2019	0	0	0
041-20984	HALEY CSAU #345H	6/26/2019	0	0	0
041-20984	HALEY CSAU #345H	6/27/2019	0	0	0
041-20984	HALEY CSAU #345H	6/28/2019	0	0	0
041-20984	HALEY CSAU #345H	6/29/2019	0	0	0
041-20984	HALEY CSAU #345H	6/30/2019	0	0	0
041-20984	HALEY CSAU #345H	7/1/2019	0	0	0
041-20984	HALEY CSAU #345H	7/2/2019	0	0	0
041-20984	HALEY CSAU #345H	7/3/2019	0	0	0
041-20984	HALEY CSAU #345H	7/4/2019	0	0	0
041-20984	HALEY CSAU #345H	7/5/2019	0	0	0
041-20984	HALEY CSAU #345H	7/6/2019	0	0	0
041-20984	HALEY CSAU #345H	7/7/2019	0	0	0
041-20984	HALEY CSAU #345H	7/8/2019	0	0	0
041-20984	HALEY CSAU #345H	7/9/2019	0	0	0
041-20984	HALEY CSAU #345H	7/10/2019	0	0	0
041-20984	HALEY CSAU #345H	7/11/2019	0	0	0
041-20984	HALEY CSAU #345H	7/11/2019	0	0	0
041-20984	HALEY CSAU #345H	7/13/2019	0	0	0
041-20984	HALEY CSAU #345H	7/14/2019	0	0	0
041-20984	HALEY CSAU #345H	7/15/2019	0	0	0
041-20984	HALEY CSAU #345H	7/16/2019	0	0	0
041-20984	HALEY CSAU #345H	7/17/2019	0	Ő	0
041-20984	HALEY CSAU #345H	7/18/2019	0	0	0
041-20984	HALEY CSAU #345H	7/19/2019	0	0	0
041-20984	HALEY CSAU #345H	7/20/2019	0	0	0
041-20984	HALEY CSAU #345H	7/21/2019	0	0	0
041-20984	HALEY CSAU #345H	7/22/2019	0	0	0
041-20984	HALEY CSAU #345H	7/23/2019	0	0	0
041-20984	HALEY CSAU #345H	7/24/2019	0	0	0
041-20984	HALEY CSAU #345H	7/25/2019	0	0	0
041-20984	HALEY CSAU #345H	7/26/2019	0	0	0
041-20984	HALEY CSAU #345H	7/27/2019	0	0	0
041-20984	HALEY CSAU #345H	7/28/2019	0	0	0
041-20984	HALEY CSAU #345H	7/29/2019	0	0	0
041-20984	HALEY CSAU #345H	7/30/2019	0	0	0
041-20984	HALEY CSAU #345H	7/31/2019	0	0	0
041-20984	HALEY CSAU #345H	8/1/2019	0	0	0
041-20984	HALEY CSAU #345H	8/2/2019	0	0	0
041-20984	HALEY CSAU #345H	8/3/2019	0	0	0

API	Well Site	Date	Oil	Gas	Water
041-20984	HALEY CSAU #345H	8/4/2019	0	0	0
041-20984	HALEY CSAU #345H	8/5/2019	0	0	0
041-20984	HALEY CSAU #345H	8/6/2019	0	0	0
041-20984	HALEY CSAU #345H	8/7/2019	0	0	0
041-20984	HALEY CSAU #345H	8/8/2019	4.9	7.2	2884.19

TOTALS 2

2595.4 52.2 214523.5

HCSAU 305H Production Data C-107B Application

API	Well Site	Date	Oil	Gas	Water
041-20976	HALEY CSAU #305H	3/19/2019	100	85	1601.02
041-20976	HALEY CSAU #305H	3/20/2019	179.6	0	3212.02
041-20976	HALEY CSAU #305H	3/21/2019	223.19	0	3450.21
041-20976	HALEY CSAU #305H	3/22/2019	245.32	0	3542.66
041-20976	HALEY CSAU #305H	3/23/2019	254.4	0	3821
041-20976	HALEY CSAU #305H	3/24/2019	263.59	0	4561.02
041-20976	HALEY CSAU #305H	3/25/2019	284.37	0	4690.66
041-20976	HALEY CSAU #305H	3/26/2019	300	0	4446
041-20976	HALEY CSAU #305H	3/27/2019	346.92	0	4086.42
041-20976	HALEY CSAU #305H	3/28/2019	329.97	0	4107
041-20976	HALEY CSAU #305H	3/29/2019	316.67	0	4169
041-20976	HALEY CSAU #305H	3/30/2019	414	0	5070.88
041-20976	HALEY CSAU #305H	3/31/2019	419.56	0	5046.08
041-20976	HALEY CSAU #305H	4/1/2019	339.88	0	3909
041-20976	HALEY CSAU #305H	4/2/2019	422.8	0	3890
041-20976	HALEY CSAU #305H	4/3/2019	378.45	0	3820.91
041-20976	HALEY CSAU #305H	4/4/2019	371.2	0	3490
041-20976	HALEY CSAU #305H	4/5/2019	400.39	0	3605
041-20976	HALEY CSAU #305H	4/6/2019	419.5	0	3585
041-20976	HALEY CSAU #305H	4/7/2019	420.32	0	3860
041-20976	HALEY CSAU #305H	4/8/2019	445.83	0	3544
041-20976	HALEY CSAU #305H	4/9/2019	476.56	0	3325
041-20976	HALEY CSAU #305H	4/10/2019	403.47	0	3343
041-20976	HALEY CSAU #305H	4/11/2019	444.44	0	3625
041-20976	HALEY CSAU #305H	4/12/2019	425	0	3346
041-20976	HALEY CSAU #305H	4/13/2019	414.58	0	3435
041-20976	HALEY CSAU #305H	4/14/2019	425.69	0	3412
	HALEY CSAU #305H	4/15/2019	429.17	0	3365
041-20976	HALEY CSAU #305H	4/16/2019	426.32	0	2960.87
	HALEY CSAU #305H	4/17/2019	415.74	0	3240.79
	HALEY CSAU #305H	4/18/2019	462.98	0	3227
	HALEY CSAU #305H	4/19/2019	469.8	0	3234
	HALEY CSAU #305H	4/20/2019	430.97	0	3024.69
041-20976	HALEY CSAU #305H	4/21/2019	459.14	0	3066
	HALEY CSAU #305H	4/22/2019	452.54	0	3060
	HALEY CSAU #305H	4/23/2019	450.5	0	3094
	HALEY CSAU #305H	4/24/2019	443.72	0	3080
	HALEY CSAU #305H	4/25/2019	441.48	0	2788.23
	HALEY CSAU #305H	4/26/2019	418.3	0	3067
	HALEY CSAU #305H	4/27/2019	441.92	0	3024
041-20976	HALEY CSAU #305H	4/28/2019	440.43	0	3004
041-20976	HALEY CSAU #305H	4/29/2019	451.7	0	2767.45
041-20976	HALEY CSAU #305H	4/30/2019	428.93	0	2752
041-20976	HALEY CSAU #305H	5/1/2019	416.01	0	2742
041-20976	HALEY CSAU #305H	5/2/2019	412.49	0	2656
041-20976	HALEY CSAU #305H	5/3/2019	418.04	이	3016

HCSAU 305H Production Data C-107B Application

API	Well Site	Date	Oil	Gas	Water
041-20976	HALEY CSAU #305H	5/4/2019	405.52	0	2857
041-20976	HALEY CSAU #305H	5/5/2019	398.88	0	2798
041-20976	HALEY CSAU #305H	5/6/2019	380.17	0	2923
041-20976	HALEY CSAU #305H	5/7/2019	381.24	0	2799
041-20976	HALEY CSAU #305H	5/8/2019	369.87	0	2830
041-20976	HALEY CSAU #305H	5/9/2019	346.9	0	2497
041-20976	HALEY CSAU #305H	5/10/2019	364.71	0	2721.81
041-20976	HALEY CSAU #305H	5/11/2019	367.16	0	2771
041-20976	HALEY CSAU #305H	5/12/2019	358.05	0	2775
041-20976	HALEY CSAU #305H	5/13/2019	115.15	0	820
041-20976	HALEY CSAU #305H	5/14/2019	276.09	0	1934
041-20976	HALEY CSAU #305H	5/15/2019	415.67	0	2839
041-20976	HALEY CSAU #305H	5/16/2019	359.96	0	2805.14
041-20976	HALEY CSAU #305H	5/17/2019	360.21	0	2717
041-20976	HALEY CSAU #305H	5/18/2019	351.01	0	2879
041-20976	HALEY CSAU #305H	5/19/2019	311.08	0	2911
041-20976	HALEY CSAU #305H	5/20/2019	281.51	0	2903
041-20976	HALEY CSAU #305H	5/21/2019	283.59	0	2742
041-20976	HALEY CSAU #305H	5/22/2019	294.13	0	2595
041-20976	HALEY CSAU #305H	5/23/2019	307.87	0	2460
041-20976	HALEY CSAU #305H	5/24/2019	302.21	0	2522
041-20976	HALEY CSAU #305H	5/25/2019	302.08	0	2553
041-20976	HALEY CSAU #305H	5/26/2019	229.06	0	2323
041-20976	HALEY CSAU #305H	5/27/2019	139.17	0	1645
041-20976	HALEY CSAU #305H	5/28/2019	312.61	0	2716
041-20976	HALEY CSAU #305H	5/29/2019	315.34	0	2574
041-20976	HALEY CSAU #305H	5/30/2019	299.8	0	2559
041-20976	HALEY CSAU #305H	5/31/2019	157.75	0	1481.42
041-20976	HALEY CSAU #305H	6/1/2019	327.9	0	2305
041-20976	HALEY CSAU #305H	6/2/2019	325.9	0	2672.67
041-20976	HALEY CSAU #305H	6/3/2019	293.03	0	2365.6
041-20976	HALEY CSAU #305H	6/4/2019	295.58	0	2462
041-20976	HALEY CSAU #305H	6/5/2019	253.05	0	2699
041-20976	HALEY CSAU #305H	6/6/2019	237.03	0	2043
041-20976	HALEY CSAU #305H	6/7/2019	273.65	0	2687.11
041-20976	HALEY CSAU #305H	6/8/2019	301.39	0	2191
041-20976	HALEY CSAU #305H	6/9/2019	308.33	0	2110
041-20976	HALEY CSAU #305H	6/10/2019	287.5	0	2237
041-20976	HALEY CSAU #305H	6/11/2019	252.43	0	2290.96
041-20976	HALEY CSAU #305H	6/12/2019	255.56	0	2382
041-20976	HALEY CSAU #305H	6/13/2019	250	0	2336
041-20976	HALEY CSAU #305H	6/14/2019	251.39	0	2206
041-20976	HALEY CSAU #305H	6/15/2019	251.73	0	2177.03
041-20976	HALEY CSAU #305H	6/16/2019	256.94	0	2066
041-20976	HALEY CSAU #305H	6/17/2019	232.85		2121.85
041-20976	HALEY CSAU #305H	6/18/2019	242.74	0	2186.02

HCSAU 305H Production Data C-107B Application

API	Well Site	Date	Oil	Gas	Water
041-20976	HALEY CSAU #305H	6/19/2019	210.23	0	2129.05
041-20976	HALEY CSAU #305H	6/20/2019	228.07	0	2088.93
041-20976	HALEY CSAU #305H	6/21/2019	221.18	0	2197.96
041-20976	HALEY CSAU #305H	6/22/2019	221.53	0	2186
041-20976	HALEY CSAU #305H	6/23/2019	204.17	0	2228
041-20976	HALEY CSAU #305H	6/24/2019	246.53	0	2379
041-20976	HALEY CSAU #305H	6/25/2019	225.94	0	1928.86
041-20976	HALEY CSAU #305H	6/26/2019	224.31	0	2014
041-20976	HALEY CSAU #305H	6/27/2019	211.11	0	2097
041-20976	HALEY CSAU #305H	6/28/2019	210.42	0	2006
041-20976	HALEY CSAU #305H	6/29/2019	211.81	75	1982
041-20976	HALEY CSAU #305H	6/30/2019	213.19	142	2007
041-20976	HALEY CSAU #305H	7/1/2019	218.06	135	1959
041-20976	HALEY CSAU #305H	7/2/2019	216.67	80	2302
041-20976	HALEY CSAU #305H	7/3/2019	181.25	115	1653
041-20976	HALEY CSAU #305H	7/4/2019	191.67	89	1494
041-20976	HALEY CSAU #305H	7/5/2019	206.25	81	1608
041-20976	HALEY CSAU #305H	7/6/2019	200	89	1631
041-20976	HALEY CSAU #305H	7/7/2019	200	93	1582
041-20976	HALEY CSAU #305H	7/8/2019	217.36	102	1652
041-20976	HALEY CSAU #305H	7/9/2019	200	96	1515
041-20976	HALEY CSAU #305H	7/10/2019	216.67	131	1758
041-20976	HALEY CSAU #305H	7/11/2019	205.56	130	1380
041-20976	HALEY CSAU #305H	7/12/2019	204.55	127.01	1838
041-20976	HALEY CSAU #305H	7/13/2019	199	120.01	1710
041-20976	HALEY CSAU #305H	7/14/2019	185.11	83.01	1665
041-20976	HALEY CSAU #305H	7/15/2019	179.56	84.01	1647
041-20976	HALEY CSAU #305H	7/16/2019	187.85	79.97	1963.96
041-20976	HALEY CSAU #305H	7/17/2019	197.22	131	1262
041-20976	HALEY CSAU #305H	7/18/2019	205.56	158	1394
041-20976	HALEY CSAU #305H	7/19/2019	191.67	150	1790
041-20976	HALEY CSAU #305H	7/20/2019	180.56	53	1342
041-20976	HALEY CSAU #305H	7/21/2019	188.89	0	1911
041-20976	HALEY CSAU #305H	7/22/2019	188.89	0	1721
041-20976	HALEY CSAU #305H	7/23/2019		0	1677
041-20976	HALEY CSAU #305H	7/24/2019		0	1699
041-20976	HALEY CSAU #305H	7/25/2019	177.78	0	1457
041-20976	HALEY CSAU #305H	7/26/2019	180.56	0	1753
041-20976	HALEY CSAU #305H	7/27/2019	177.78	0	1754
041-20976	HALEY CSAU #305H	7/28/2019	172.92	0	1801
041-20976	HALEY CSAU #305H	7/29/2019	175	0	1802
041-20976	HALEY CSAU #305H	7/30/2019	169.44	0	1825
041-20976	HALEY CSAU #305H	7/31/2019	156.25	0	1610
041-20976	HALEY CSAU #305H	8/1/2019	94.44	95	863
041-20976	HALEY CSAU #305H	8/2/2019	80.56	29	977
041-20976	HALEY CSAU #305H	8/3/2019	144.44	99	2008

HCSAU 305H Production Data C-107B Application

API	Well Site	Date	Oil	Gas	Water
041-20976	HALEY CSAU #305H	8/4/2019	171.53	86	1977
041-20976	HALEY CSAU #305H	8/5/2019	169.44	37	1970
041-20976	HALEY CSAU #305H	8/6/2019	177.78	17	2001
041-20976	HALEY CSAU #305H	8/7/2019	165.97	38	1986
041-20976	HALEY CSAU #305H	8/8/2019	166.63	87.8	2471.81

TOTALS 41217.14 2917.81 363305.1

DISTRICT I 1625 N. French Dr., Hobbs, NM 66240 Phone (576) 293-6161 Fazi (576) 593-0720 DISTRICT II 611 S. First St., Artesia, NM 68210 Phone (576) 748-1283 Fam (576) 748-9720

State of New Mexico Energy, Minerals and Natural Resources Department

OIL CONSERVATION DIVISION

WELL LOCATION AND ACREAGE DEDICATION PLAT

Form C-102 Revised August 1, 2011

Submit one copy to appropriate
District Office

DISTRICT III 1000 Rio Branco Rd., Antec, NM 67410 Phone (606) 834-6178 Fam (506) 834-6170

1220 S. St. Francis Dr., Santa Fe, NM 67505 Phone (505) 476-3460 Fam (506) 476-3468

30-041-20976

DISTRICT IV

1220 South St. Francis Dr. Santa Fe, New Mexico 87505

KI AMENDED REPORT

30-041-2 0978 1204		12049 Pool Code	Chaveroo, San Andres		
Property Code 303383 7077	18	Property Name HALEY SAUCHAUERSO & A UNDT		Well Number 2H	
ogred No. 164557		Operator Name RIDGEWAY ARIZONA OIL CORP.		Elevation 4374'	

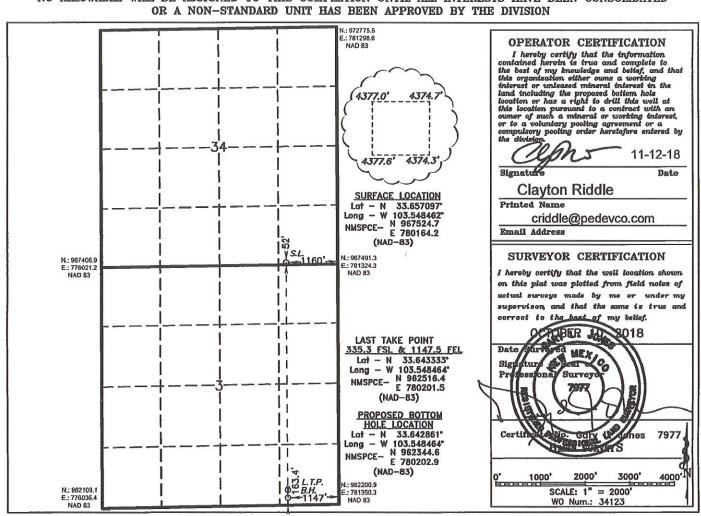
Surface Location

UL or lot No.	Section	Township	Range	Lot Idn	Feet from the	North/South line	Feet from the	East/West line	County
Р	34	7 S	33 E		52	SOUTH	1160	EAST	ROOSEVELT

Bottom Hole Location If Different From Surface

UL or lot No.	Section	Township	Range	Lot Idn	Feet from the	North/South line	Feet from the	East/West line	County
Р	3	8 S	33 E		163.4	SOUTH	1147	EAST	ROOSEVEL
Dedicated Acre	s Joint	or Infill Co	onsolidation	Code Or	der No.	d			
160,1	6 N		U	- 1					

NO ALLOWABLE WILL BE ASSIGNED TO THIS COMPLETION UNTIL ALL INTERESTS HAVE BEEN CONSOLIDATED



DISTRICT I 1625 M. French Dr., Hobbs, NM 68240 Phone (376) 293-0161 Fam (576) 293-0780 DISTRICT II 811 S. First St., Artesia, KM 88210 Phone (676) 746-1833 Fee: (876) 746-9720 DISTRICT III 1000 Rio Brazos Rd., Asteo, NM 87410 Phone (805) 834-6178 Fax (805) 834-6170

1230 S. St. Francis Dr., Santa Fe, Hid 67606 Franc (505) 476-3460 Fax: (506) 476-3402

DISTRICT IV

State of New Mexico Energy, Minerals and Natural Resources Department

OIL CONSERVATION DIVISION

1220 South St. Francis Dr.

Santa Fe. New Mexico 87505

WELL LOCATION AND ACREAGE DEDICATION PLAT

Revised August 1, 201.

Second one copy to appropriate District Office

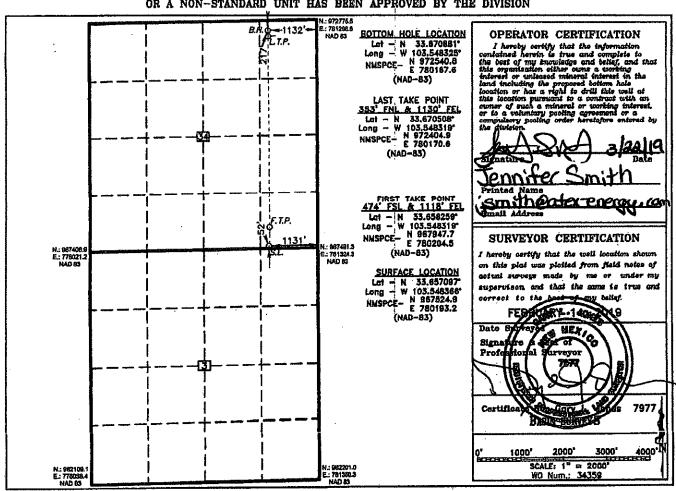
30-041-20984	I I A A I I A A A A	ndres (hoosevelt)
303378	Property Name HALEY CHAVEROO SA UNIT	Well Number 345H
164557	Operator Name : RIDGEWAY ARIZONA OIL: CORP.	Rievation 4376'
	Surface Location	and the second s

North/South Hine UL or lot No. Section Township Range Feet from the Lot lon Feet from the East/West line County Р 34 7 S 33 E 52 SOUTH 1131 **EAST** ROOSEVELT

Bottom Hole Location If Different From Surface

UL or lot No.	Section	Township	Renge	Lot Idn	Peet from the	North/South line	Feet from the	East/West line	County
A	34	7 S	33 E		217	NORTH	1132	EAST	ROOSEVELT
Dedicated Acres	s Joint o	r Infili Co	psolidation (Code On	ier No.	:			
120/60	2								

NO ALLOWABLE WILL BE ASSIGNED TO THIS COMPLETION UNTIL ALL INTERESTS HAVE BEEN CONSOLIDATED OR A NON-STANDARD UNIT HAS BEEN APPROVED BY THE DIVISION



DISTRICT I 1625 N. French Dr., Hobbs, FM 68240 Phone (876) 883-0161 Per: (576) 893-0721 DISTRICT II 811 S. First St., Artesia, NM 88210 Phone (678) 748-1223 Fee: (578) 748-9720 DISTRICT III 1000 Rio Brazos Rd., Astec, NM 67410 Phone (606) 834-6176 Fax (505) 834-6170

1220 S. St. Francis Dr., Santa Fe, NM 87505 Phone (500) 476-3460 Fax: (500) 476-3468

API Number

DISTRICT IV

State of New Mexico
Energy, Minerals and Natural Resources Department

Form C-102 Revised August 1, 2011

Submit one copy to appropriate District Office

Pool Name

OIL CONSERVATION DIVISION 1220 South St. Francis Dr.

Pool Code

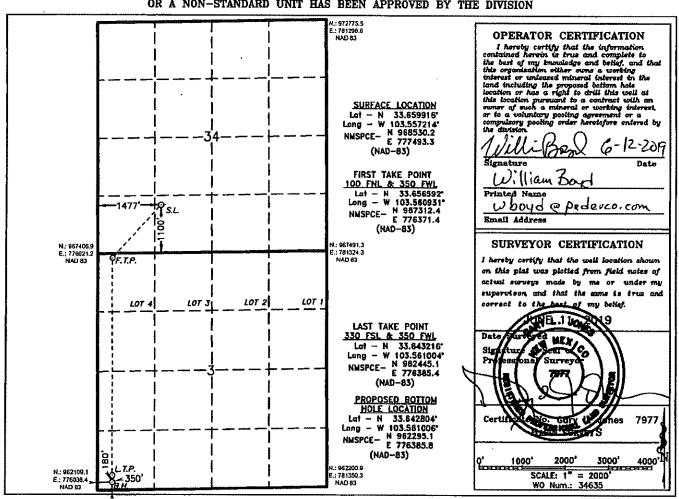
Santa Fe, New Mexico 87505

WELL LOCATION AND ACREAGE DEDICATION PLAT

C AMENDED REPORT

30-01	41,20	1986	10	2049	•	-HAUBRO	D; 5AL.	ANDRE	5	
Property					₩ell Number					
303	378				301H					
16455			Operator Name RIDGEWAY ARIZONA OIL CORP						Elevation 4401	
	Surface Location									
UL or lot No.	Section	Township	Range	Lot Idn	Feet from the	North/South line	Feet from the	East/West Line	County	
N	34	7 S	33 E		1100	SOUTH	1477	WEST	ROOSEVELT	
			Bottom	Hole Loc	cation If Diffe	rent From Sur	face			
UL or lot No.	Section	Township	Range	Lot idn	Feet from the	North/South line	Feet from the	East/West line	County	
М	3	8 S	33 E		180	SOUTH	350	WEST	CHAVES	
Dedicated Acre	s Joint o	r Infill Co	osolidation (Code Or	der No.		•			

NO ALLOWABLE WILL BE ASSIGNED TO THIS COMPLETION UNTIL ALL INTERESTS HAVE BEEN CONSOLIDATED OR A NON-STANDARD UNIT HAS BEEN APPROVED BY THE DIVISION



DISTRICT I 1625 N. French Dr., Hobbs, NM 88240 Phone (575) 393-8161 Faz: (575) 393-0720 DISTRICT II 811 S. First St., Artesia, NM 88210 Phone (675) 748-1283 Far: (575) 748-9720

DISTRICT III 1000 Rio Brazos Rd., Aztec, NM 87410 Phone (505) 334-8178 Fazz (505) 334-8170

DISTRICT IV 1220 S. St. Francis Dr., Santa Fe, NM 87505 Phone (505) 476-3460 Fax: (505) 476-3482

API Number

State of New Mexico Energy, Minerals and Natural Resources Department

Form C-102 Revised August 1, 2011

Submit one copy to appropriate District Office

OIL CONSERVATION DIVISION

1220 South St. Francis Dr. Santa Fe, New Mexico 87505 OCD - HOBBS 07/26/2019 DECEIVED AMENDED PERCET

_	1 1			Double Name	A V LICO, S	AND	NES Wall Man	
	1	Pool Code		СН	AVEROO; S	Pool Name	DEC	
	WELL LO	OCATION	AND	ACREAGE	DEDICATION	PLAT	LI AMENDED	REPURI

30-041-20987	12049	the Chaveroo; San andres			
Property Code 303378	HALEY (Well Number 303H			
OGRID No.	armen a armen a servicio de la composicio della composici	perator Name ARIZONA OIL CORP	Elevation 4400'		

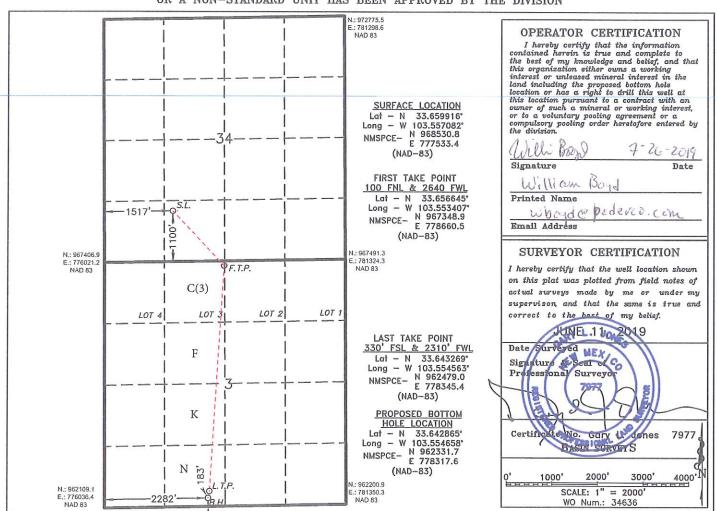
Surface Location

UL or lot No.	Section	Township	Range	Lot Idn	Feet from the	North/South line	Feet from the	East/West line	County
N	34	7 S	33 E		1100	SOUTH	1477	WEST	ROOSEVELT

Bottom Hole Location If Different From Surface

UL or lot No.	Section	Township	Range	Lot Idn	Feet from the	North/South line	Feet from the	East/West line	County
N	3	8 S	33 E		183	SOUTH	2282	WEST	CHAVES
Dedicated Acres	Joint o	r Infill Co	nsolidation (Code Ore	ler No.	•			

NO ALLOWABLE WILL BE ASSIGNED TO THIS COMPLETION UNTIL ALL INTERESTS HAVE BEEN CONSOLIDATED OR A NON-STANDARD UNIT HAS BEEN APPROVED BY THE DIVISION



DISTRICT I
1625 N. French Dr., Hobbs, NM 88240
Fhone (676) 593-9161 Fax: (676) 593-0720
DISTRICT II
811 S. First St., Artesia, NM 68210
Fhone (676) 748-1263 Fax: (676) 748-9720

DISTRICT III 1000 Rto Brazos Rd., Aztec, NM 87410 Phone (606) 834-8178 Fax (606) 834-8170

DISTRICT IV 1220 S. St. Francis Dr., Santa Fe, NM 67505 Phone (505) 476-3460 Far (505) 476-3462

State of New Mexico Energy, Minerals and Natural Resources Department

Form C-102 Revised August 1, 2011

Submit one copy to appropriate District Office

OIL CONSERVATION DIVISION

1220 South St. Francis Dr. Santa Fe, New Mexico 87505

☐ AMENDED REPORT

WO Num.: 34707

	Pool Code			Pool Name	The state of the s	
	Pro	operty Nam	ie		Well	Number
	KM CHAVEROO SAU					202H
	RIDGEWAY A	erator Nam RIZONA				vation 556'
	Surf	ace Loca	ation			
Township Range	Lot Idn Feet i	from the	North/South line	Feet from the	East/West line	County
8 S 33 E	1	95	NORTH	1105	WEST	CHAVES
Bottom	Hole Location	If Diffe:	rent From Sur	ace		
Township Range	, , , , , , , , , , , , , , , , , , , ,		North/South line	Feet from the	East/West line	County
8 S 33 E	1	80	SOUTH	1330	WEST	CHAVES
Infill Consolidation	Code Order No.			#0.500.000000		
					EEN CONSOLI	DATED
				-3		
4357.9' 4354.5' 4357.9' 4354.5'	Lat - N 33.65 Long - W 103.57 NMSPCE - N 967: NMSPCE - R 967: (NAD-83) FIRST TAKE PO 330' FNL & 123 Lat - N 33.65 Long - W 103.52	1022° 11022° 11022° 11022° 11022° 1102° 11		I hereby concontained hereif the best of my this organization interest or under land including location or has this location or has this location purpose or to a voluntar compulsory pool the division. Signature Printed Name Printed Name SURVEYO	rtify that the infin is true and con knowledge and be neither owns a wased mineral intentite proposed bottom a right to drill thresunt to a contrea mineral or worker pooling agreeming order heretofolders.	ormation mplete to lied, and that locking est in the n hole is well at lict with an ling interest, ent or a Date ATION
	330' FSL & 1330 Lat - N 33.64 Long - W 103.64 NMSPCE - N 9625 (NAD-83) PROPOSED BO HOLE LOCAT Lat - N 33.64	1' FWL 3388° 0324° 55.2 78.6		on this plat we actual surveys supervison, and correct to the Date Surveys Signature Professional	as plotted from from ade by me of that the same best of my be y 10 2019 degree of the same	eld notes of r under my is true and lief.
	B S 33 E Bottom Township Range B S 33 E Infill Consolidation LL BE ASSIGNED OR A NON-STAN	Surf Township Range Lot Idn Feet R S 33 E	Surface Location Range S S S S S S S S S	Surface Location	Surface Location Township Range Lot Idn Feet from the 195 NORTH 1105 Bottom Hole Location If Different From Surface Township Range Lot Idn Feet from the 180 SOUTH 1330 Township Range Lot Idn Feet from the 180 SOUTH 1330 Infill Consolidation Code Order No. LL BE ASSIGNED TO THIS COMPLETION UNTIL ALL INTERESTS HAVE BE OR A NON-STANDARD UNIT HAS BEEN APPROVED BY THE DIVISION Surface Location Unit In 180 SOUTH 1330 Surface Location Unit In 180 SOUTH 18	Surface Location Township Range Lot Idn Feet from the 195 NORTH 1105 WEST Bottom Hole Location If Different From Surface Township Range Lot Idn Feet from the 180 NORTH 1105 WEST Bottom Hole Location If Different From Surface Township Range Lot Idn Feet from the North/South line Feet from the East/West line 8 S 33 E S S S S S S S S S S S S S S S S



August 22, 2019

Via Certified Mail

Re:

Notice of Surface Commingling Application

Haley Chaveroo SAU Central Facility

Roosevelt County, NM

Dear:

Please find enclosed, notification of our intent to file for a surface commingling permit at the above mentioned location. Production from the newly drilled KMC 202H (API 30-005-29220) will be taken for storage and sales to the Haley Chaveroo SAU central facility. All production will be metered before entering tanks. Schematics of the facility upgrades, plats of all leases and well locations, well schedules, lease schedules, and a plat of the flowline are enclosed.

If there are any questions please contact me directly via email at wboyd@pedevco.com or by phone (713) 496-0986

Sincerely,

William Boyd

Land & Regulatory Manager

Ridgeway Arizona Oil Corporation

Encl (5)

PARTIES ENTITLED TO NOTICE UNDER NMAC 19.15.26

AMON G CARTER FOUNDATION PO BOX 840738 DALLAS, TEXAS 75284-0738

ANN MURPHY DAILY TR PO BOX 2648 ROSWELL, NEW MEXICO 88202-2648

DANTE BONFIGLI PO BOX 701 WILLITS, CA 95490

DALE A BORUM PO BOX 161 IMBLER, OR 97841

ELIZABETH BORUM 1830 LAKESHORE #304 OAKLAND, CA 94606

JOAN P BORUM 10 CHESHIRE PLACE EAST NORTH PORT, NY 11731

LYNN A BORUM 12144 CHERRYWOOD ST BROOMFIELD, CO 80020

WAYNE A BORUM 17150 NE SLOPE LANE NEWBURG, OR 97132

COMM OF PUBLIC LANDS PO BOX 1148 SANTA FE, NEW MEXICO 87504-1148

COURZZO BEV TRS AMARILLO NTL BANK, TRUSTEE PLAZA ONE BOX ONE AMARILLO, TX 79105-0001

COURZZO CAT TRS
AMARILLO NTL BANK, TRUSTEE
PLAZA ONE BOX ONE
AMARILLO, TX 79105-0001

COURZZO MAR TRS AMARILLO NTL BANK, TRUSTEE PLAZA ONE BOX ONE AMARILLO, TX 79105-0001

MARGARE COX TRS J.M. HOTCHKISS, TRUSTEE 25 AVENIDA DE ORINDA ORINDA, CA 94563

ANN MURPHY DAILY ANN MURPHY DAILY, TRUSTEE PO BOX 2648 ROSWELL, NM 88202-2648

DONNA JEAN GRIMLAND BRUNO 1703 W CUTHBERT MIDLAND, TEXAS 79701

DUGAN PROD CORP P.O. BOX 420 FARMINGTON, NM 87499-0420

EARL R BRUNO FAMILY LTD PRTHP PO BOX 590 MIDLAND, TEXAS 79702-0590

JACALYN H FOOTE 97 ROBERT COURT EAST ARCATA, CA 95521

FRANK LEE BRUNO 107 SUMAC COVE GEORGETOWN, TEXAS 78633

HOTCHKI FML TRS EDWARD A. HOTCHKISS, TRUSTEE 1261 EL CURTOLA BLVD LAFAYETTE, CA 94549

JAY FRANCES A 518 EAST 19TH STREET OAKLAND, CA 94606

MURRY JOHNS TRUST 621 E FROLICH DR MIDWEST CITY, OK 73110 ROBERTA JOHNS 10817 PARKE PLACE MIDWEST CITY, OK 73130

WILLIAM H JOHNS 74 KEN ROAD DEXTER, NM 88230

BONA FAY JONES 2788 EAST MARY LUE STREET IVERNESS, FL 32650

KAY FINKBEINER PO BOX 5052 MIDLAND, TEXAS 79704-5052

KIMBELL ART FOUNDATION 301 COMMERCE ST STE 2300 FORT WORTH, TEXAS 76102

LAURA ELIZABETH MURPHY TR PO BOX 2484 ROSWELL, NM 88202-2484

LEVICK MICHAEL PO BOX 482 CLARKDALE, AZ 86324

MARK B MURPHY PO BOX 2484 ROSWELL, NM 88202-2484

MARK BERTRAM MURPHY TR PO BOX 2484 ROSWELL, NM 88202-2484

MATTHEW BERT MURPHY TR 7 VICTORIA CT ROSWELL, NM 88201

MURPHY ANN J PO BOX 2648 ROSWELL, NM 88202-2648

LAURA E MURPHY TRUST MARK B. MURPHY, TRUSTEE PO BOX 2484 ROSWELL, NM 88202-2484 MURPHY MARK TRS MARK B MURPHY, TRUSTEE PO BOX 2484 ROSWELL, NM 88202-2484

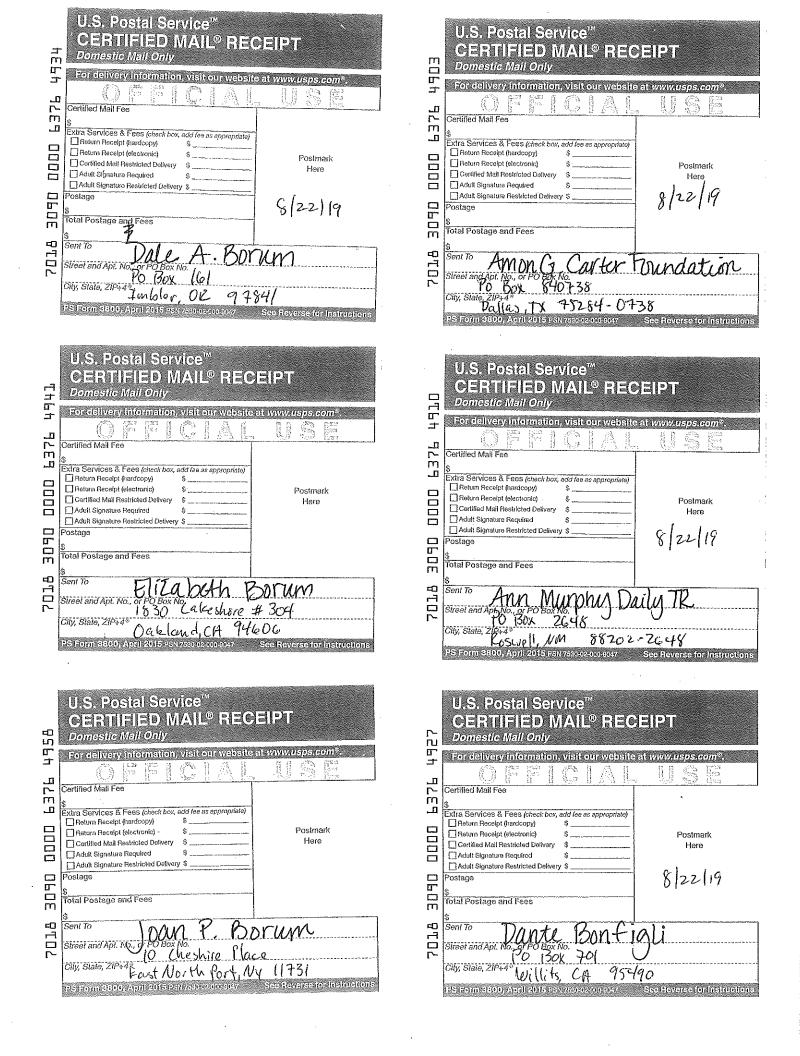
MURPHY MATTHEW
MATTHEW B MURPHY, TRUSTEE
7 VICTORIA COURT
ROSWELL, NM 88201

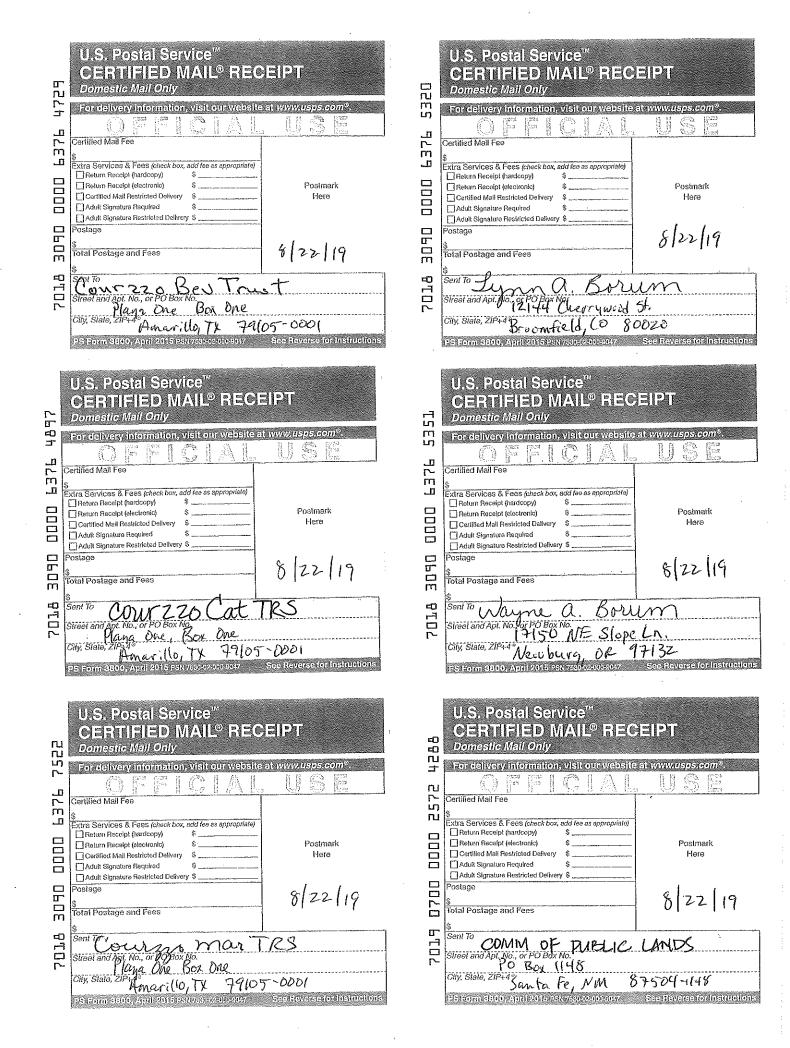
PENNY BRUNO 8515 NORTHVIEW PASS FAIR OAKS RANCH, TX 78015-4924

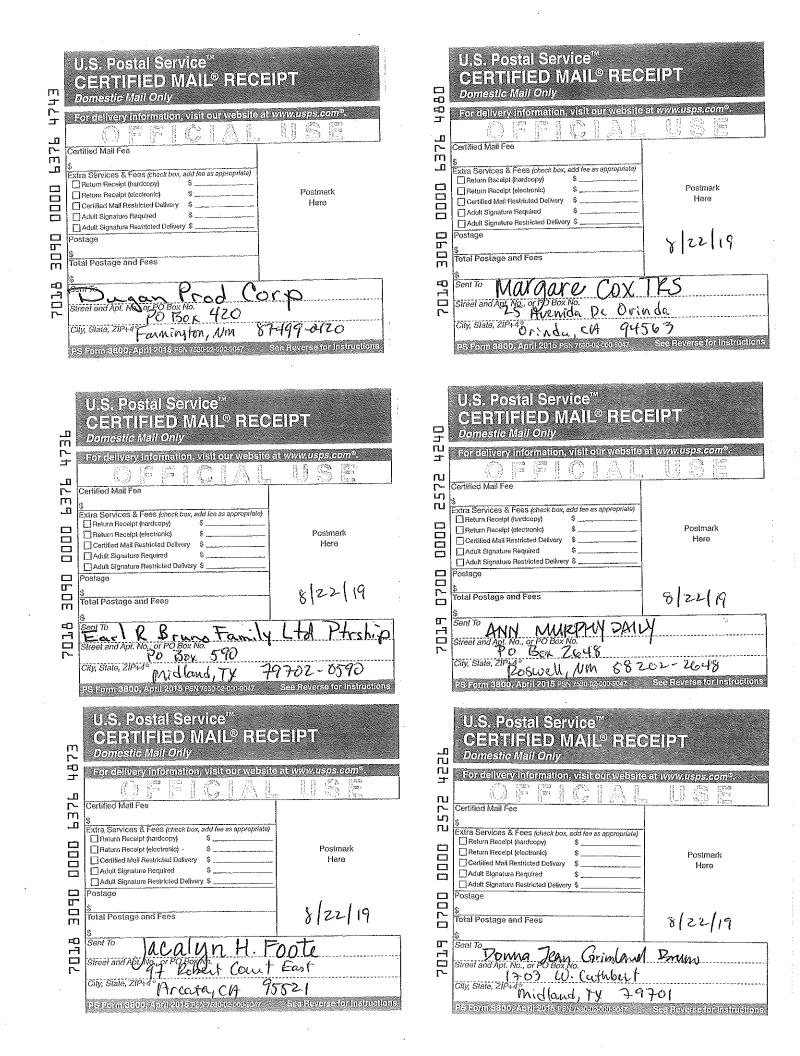
SUNDANCE MINERALS I PO BOX 17744 FORT WORTH, TX 76102-0744

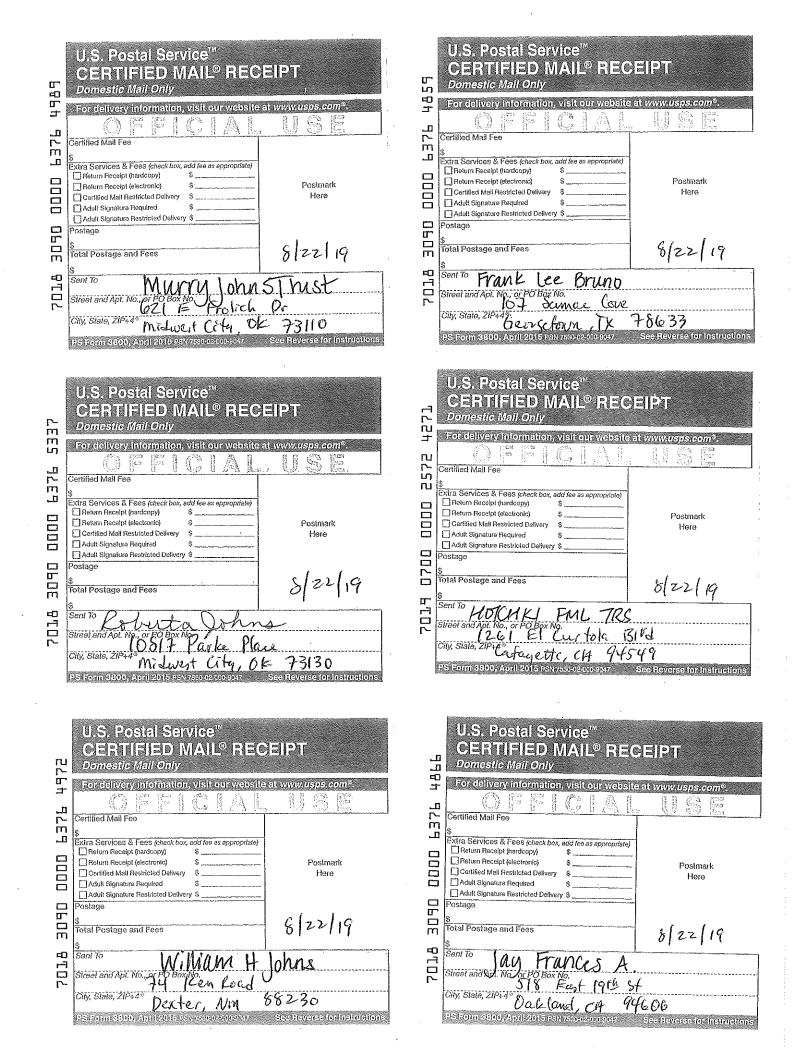
JUDITH L TIPPLE 136 BEAR FLAG RD SONOMA, CA 95476-8185

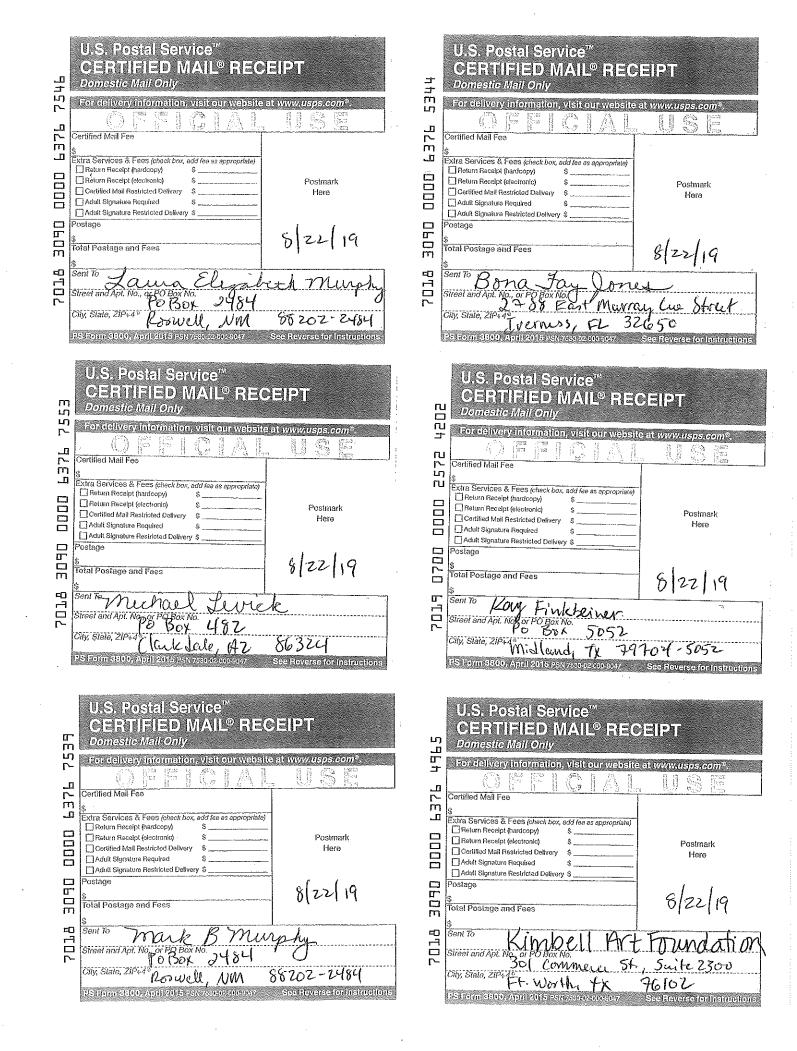
EARL TWEEDY TRUST
EARLENE CASS TWEEDY,TRUSTEE
812 EAST FIFTH
ROSWELL, NM 88201













h드드바	U.S. Postal Service™ CERTIFIED MAIL® REC Domestic Mail Only	EIPT
LΠ	For delivery information, visit our website	at www.usps.com*
П	OFFICIAL	. USE
<u>5</u>	Certified Mail Fee	
'n	S Extra Services & Fees (check box, add fee as appropriate)	
0000	Return Receipt (hardcopy) \$ Return Receipt (electronic) \$ Certified Matt Restricted Delivery \$ Adult Signature Restricted Delivery \$ Adult Signature Restricted Delivery \$	Postmark Here
0700	Postage \$ Total Postage and Fees	8(22/19
	Solar Dolaye and Fees	
7019	Sent TO MURPHY MARYC TR	\$
2	Street and Apt. No., or FO Box No.	1
	City, State, ZIP+40 Roswell, NM	88282-2484
	PS Form 3800, April 2015 PSN 7530-02-000-9047	See Reverse for Instructions


	U.S. Postal Service"	
	CERTIFIED MAIL® REC	AEIPH .
ור	Domestic Mall Only	
	For delivery information, visit our website	at www.usps.com ^o .
1	OFFICIAL	. U 3 E
'n	Certified Mail Fee	
257	\$	
	Extra Services & Fees (check box, add fee as appropriate) Return Receipt (hardcopy) S	Suntanal.
	☐ Return Receipt (electronic) \$ ☐ Certified Mall Restricted Delivery \$	Postmark Here
	Adult Signature Required \$	110
	Postage	8/22/19
1700	\$	
	Total Postage and Fees	
Г	Sent-70	
7019	W	iem M
7	Street and Apt. No. or PO Box No. 1 Victoria Cam	+
	City, State, ZIP+4° Rowell, UM	5820(
	ESTABLISHED FOR ANTIBLISHED FASTER OF SOURCE OF SOURCE	Sectionaricalinations

67.	U.S. Postal Service™ CERTIFIED MAIL® RE(Domestic Mail Only	
T	For delivery information, visit our websit	est www.uses.se
57.2	Certified Mail Fee	USE
0700 0000 2	Stria Services & Fees (check box, add fee as appropriate) Return Receipt (hardcopy) \$ Return Receipt (electronic) \$ Certified Mail Restricted Delivery \$ Adult Signature Required \$ Adult Signature Restricted Delivery \$ Ostage Ostage and Fees	Postmark Here
	W State ZIPLAND BOX Z484	202 - 2484 See Reverse for Instructions

7.50	U.S. Postal Service To CERTIFIED MAIL® REC	
 	For delivery information, visit our website	at www.usps.com".
F37	Certified Mail Fee \$ Extra Services & Fees (check box, add fee as appropriate)	
	Return Receipt fileardcopy) Return Receipt (electronic)	Postmark Here
3090	Postage \$ Total Postage and Fees	8/22/19
7018	Sport TO ATTACH BERT MURD Street and Apt. No., pape Box No. City, State, ZIP+48 Dowell, NM ES Form 2800, April 2015 PSN 7550-02-000-0047	88 201 See Reverse for Instructions

II.S. Pastol Service[®]

	ON SET CONTOURS AND	
	CERTIFIED MAIL® REC	E BT
Γ	Domestic Mail Only	(-)
5	DOMESTIC WAIT ONLY	
LT.	For delivery information, visit our website	al www.usos.com5
	After 2000 1000 In July 13 After 1000 1000 In July 100	ST C VEG. Israel
ш	<u>QFFIGIAL</u>	. USE 1
	Certified Mail Fee) 82274 82525 \$5 72 8
57	th.	
Ш	Extra Services & Fees (check box, edd fee as appropriate)	
_	Return Receipt (hardcopy) \$	
	Return Receipt (electronic) \$	Postmark
0000	Certified Mail Restricted Delivery \$	Here
	Adult Signature Required \$	11010
	Adult Signature Restricted Delivery \$	
020	Postage	1 1 -
	s l	8/22/19
드	Total Postage and Fees	01116
ш	l	
II "	Sent To	
H	MURPHY ANN T	1
7019	Street and Apt. No., py PO Box No.	
<u>r</u> ~	PO BOX 2648	
		(70) 001/11
		8202-2648
	335 Ferrir (\$1000, April 2004;355), 755 (92, ph. 9pp)	See Reverse of Instructions



<u>-</u>	U.S. Postal Service™ CERTIFIED MAIL® REC Domestic Mail Only	1917 1918
=	For delivery information, visit our website	at www.usps.com ⁶ .
ū	OFFICIAL	
D 257	Certified Mail Fee \$ Extra Services & Fees (check box, add fee as appropriate) Return Receipt (hardcopy) \$	
000	Return Receipt (electronic) \$ Certified Mall Restricted Delivery \$ Adult Signature Required \$ Adult Signature Restricted Delivery \$	Postmark Hers
0200	Postage \$ Total Postage and Fees	8/22/19
7019	Street and Apl. No., of PO Box No. Street and Apl. No., of PO Box No. No. Workwitt	Pear
•	City, State, 21P+ Fair Dales Raich, 1 195 Form 9800, April 2015 FSN 7580-02-00-2027	X 15015-4924 See Reverse for Institutions

	U.S. Postal Service [™] CERTIFIED MAIL® RE(
15	Domestic Velicity	VEIDI
	Domestic Mail Only	
<u>_</u> 7	For delivery information, visit our websit	e at www.usps.com*.
7		. USE
637 6	Certified Mail Fee \$	
	Extra Services & Fees (check box, add fee as appropriate) [] Return Receipt (nardcopy) \$	
	Return Receipt (electronic) \$:	Postmark
	Certified Mail Restricted Delivery \$	Here
	Adult Signature Restricted Delivery \$	
	Postage	
Г	o souge	
3090	Total Postage and Fees	
ш		
п	S	
7018	Sent To 1 7 . 1 + +	
	Street and Apt. No., or PO Box No.	***************
1,-	27 East fifth	
	City, State, ZIP+40 D THE II	C6721
	reruch, NM	88701
	PS Form 3800, April 2015 ps/(7500.02000-0M)	See Reverse for Instructions

U,S. Postal Service™ CERTIFIED MAIL® RECEIPT Domestic Mail Only	
For delivery information, visit our website at www.usps.com*.	
Certified Mail Fee	ָּ נ
Strip Services & Fees (check box, add fee as appropriate) Return Receipt (hardcopy) Return Receipt (letectionic) Postmark Postmark Return Receipt (electronic) Postmark P	
Postage \$\ \tau \tau \tau \tau \tau \tau \tau \ta	
Sept To Jance Minerals I Street and Apt. No., or PO Box No. (City, State, 21944) (City, State, 21944)	
City, State, 219448 Ft. Worth, TX 96102 - 0744 PS Form 9800, April 2015 psn 7520-02000 pp.y See Reverse for Instruction	Ŀ