NSL

Initial

Application

Received: 07/07/20

Revised March 23, 2017

RECEIVED: 07/07/20	REVIEWER: LRL	TYPE: NSL	pLEL2018957313

ABOVE THIS TABLE FOR OCD DIVISION USE ONLY



NEW MEXICO OIL CON	
- Geological & Engir	
1220 South St. Francis Drive	e, Santa Fe, NM 87505
A DAMANICTO ATIVE A DD	LICATION CUECKIET
THIS CHECKLIST IS MANDATORY FOR ALL ADMINISTRATIVE	EICATION CHECKLIST (E APPLICATIONS FOR EXCEPTIONS TO DIVISION RULES AND
REGULATIONS WHICH REQUIRE PROCESSII	
Applicant: COG Operating LLC	OGRID Number: 229137
Well Name: Momba Federal Com 903H	API: 30-015-Pending
Pool: Purple Sage; Wolfcamp (Gas)	Pool Code: 98220
	REQUIRED TO PROCESS THE TYPE OF APPLICATION ED BELOW
1) TYPE OF APPLICATION: Check those which apple A. Location – Spacing Unit – Simultaneous Declaration NSL NSP (PROJECT AREA)	
B. Check one only for [1] or [1] [1] Commingling – Storage – Measuremen DHC DTB PLC PC [11] Injection – Disposal – Pressure Increase WFX PMX SWD IPI 2) NOTIFICATION REQUIRED TO: Check those which A. Offset operators or lease holders B. Royalty, overriding royalty owners, reverence. Application requires published notice D. Notification and/or concurrent approve E. Notification and/or concurrent approve F. Surface owner G. For all of the above, proof of notification H. No notice required	OLS OLM E - Enhanced Oil Recovery EOR PPR FOR OCD ONLY Notice Complete Application Content Complete
3) CERTIFICATION: I hereby certify that the informal administrative approval is accurate and complet understand that no action will be taken on this of notifications are submitted to the Division.	ete to the best of my knowledge. I also
Note: Statement must be completed by an indiv	idual with managerial and/or supervisory capacity.
	06/03/2020
Stan Wagner	Date
Print or Type Name	
	(432) 253-9685
	Phone Number

swagner@concho.com e-mail Address



New Mexico Oil Conservation Division 1220 South St. Francis Dr. Santa Fe, NM 87505

RE: Application for Administrative Approval of Non-Standard Location Momba Federal Com 903H

Dear Mr. Lowe:

COG Operating LLC requests administrative approval of a non-standard location for the Momba Federal Com 903H, API number 30-015-Pending. The 903H well is proposed to be completed in the Purple Sage; Wolfcamp pool, Pool Code 98220. This pool has special pool rules specifying the completed interval must be located 330 feet from the exterior boundary of the applicable spacing unit.

Approval of the non-standard completed interval will allow for efficient spacing of horizontal wells and thereby prevent waste.

The proposed completed interval is projected as follows:

Surface Location -

520' FSL & 1550' FEL UL O Sec. 13-26S-28E Eddy County, NM

First Take Point -

10' FNL & 2090' FEL UL B Sec. 24-26S-28E

Last Take Point -

330' FSL & 2090' FEL Lot 3 Sec. 36-26S-28E

Bottom Hole -

200' FSL & 2090' FEL Lot 3 Sec. 36-26S-28E

Proposed Pool- Purple Sage; Wolfcamp (Pool Code 98220)

This will be a horizontal oil completion.

The Horizontal Spacing Unit will be 800 acres, E/2 of Sec 24, E/2 of Sec 25, E/2 of Sec. 36-26S-28E as shown on the enclosed C-102. The HSU defining well is the Momba Federal Com 702H.

Notification List Enclosed

If additional information is needed, please contact me at 432-253-9685 or email at swagner@concho.com.

Sincerely.

Stan Wagner

Regulatory Advisor

DISTRICT I 1625 N. FRENCH DR., HOBBS, NM 88240 Phone: (575) 393-6161 Fax: (575) 393-0720

State of New Mexico Energy, Minerals & Natural Resources Department

DISTRICT II 811 S. FIRST ST., ARTESIA, NM 88210 Phone: (575) 748-1283 Fax: (575) 748-9720

DISTRICT III 1000 RIO BRAZOS RD., AZTEC, NM 87410 Phone: (505) 334-6178 Fax: (505) 334-6170

DISTRICT IV 1220 S. ST. FRANCIS DR., SANTA FE, NM 87505 Phone: (505) 476-3460 Fax: (505) 476-3462

API Number

OIL CONSERVATION DIVISION

1220 SOUTH ST. FRANCIS DR. Santa Fe, New Mexico 87505

Form C-102 Revised August 1, 2011 Submit one copy to appropriate District Office

□ AMENDED REPORT

					W-11 M 1
	98220		Purple Sag	e; Wolfcamp	(Gas)
	Pool Code			Pool Name	
470-3402	WELL LOCATION AND) ACREAGE	DEDICATION	PLAT	

30-015-	98220	Purple Sage; Wolfcamp (Gas)		
Property Code	Prop	erty Name	Well Number	
	MOMBA F	903H		
ogrid No. 229137		ator Name RATING, LLC	Elevation 2905.4	


Surface Location

UL or lot No.	Section	Township	Range	Lot Idn	Feet from the	North/South line	Feet from the	East/West line	County
0	13	26-S	28-E		520	SOUTH	1550	EAST	EDDY

Bottom Hole Location If Different From Surface

UL or lot No.	Section	Township	Range	Lot Idn	Feet from the	North/South line	Feet from the	East/West line	County
3	36	26-S	28-E		200	SOUTH	2090	EAST	EDDY
Dedicated Acres Joint or Infill Consolidation Code			Code Or	der No.					
800									

NO ALLOWABLE WILL BE ASSIGNED TO THIS COMPLETION UNTIL ALL INTERESTS HAVE BEEN CONSOLIDATED OR A NON-STANDARD UNIT HAS BEEN APPROVED BY THE DIVISION



DISTRICT I 1625 N. FRENCH DR., HOBBS, NM 88240 Phone: (575) 393-6161 Fax: (575) 393-0720

State of New Mexico
Energy, Minerals & Natural Resources Department
OIL CONSERVATION DIVISION

DISTRICT III 1000 RIO BRAZOS RD., AZTEC, NM 87410 Phone: (505) 334-6178 Fax: (505) 334-6170

DISTRICT IV 1220 S. ST. FRANCIS DR., SANTA FE, NM 87505 Phone: (505) 476-3460 Fax: (505) 476-3462 Form C-102
Revised August 1, 2011
Submit one copy to appropriate
District Office

□ AMENDED REPORT

WELL LOCATION AND ACREAGE DEDICATION PLAT

	WELL LOCATION AND	ACKEAGE DEDICATION I LAI					
API Number	Pool Code	Pool Name					
30-015-Pending	98220	Purple Sage; Wolfcamp (Gas)					
Property Code	Prop	erty Name	Well Number				
	MOMBA F	MOMBA FEDERAL COM					
OGRID No.	0per	ator Name	Elevation				
229137	COG OPE	RATING, LLC	2905.4'				

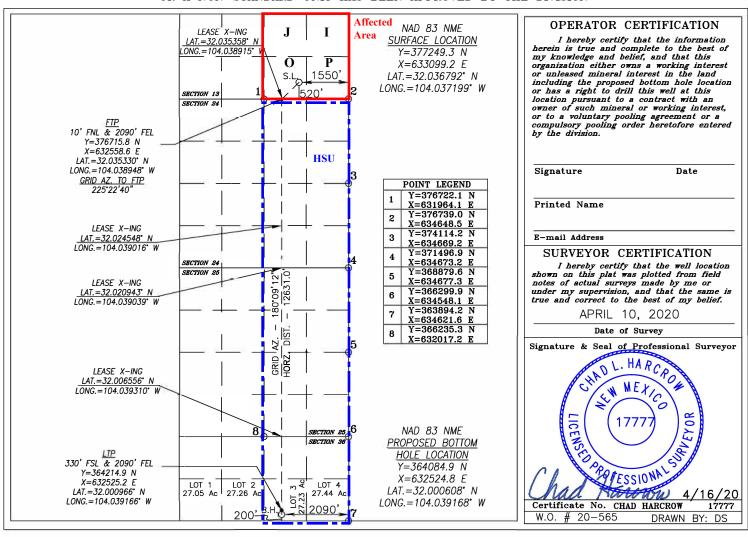
Surface Location

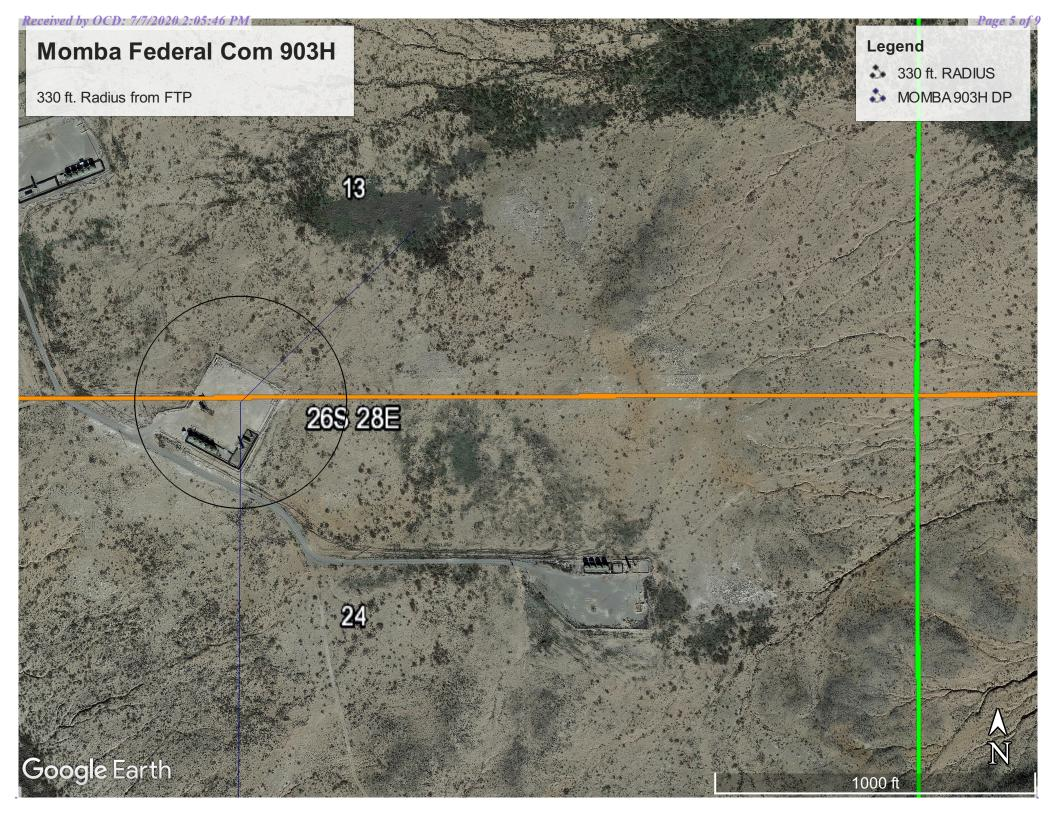
UL or lot No.	Section	Township	Range	Lot Idn	Feet from the	North/South line	Feet from the	East/West line	County
0	13	26-S	28-E		520	SOUTH	1550	EAST	EDDY

Bottom Hole Location If Different From Surface

UL or lot No.	Section	Township	Range	Lot Idn	Feet from the	North/South line	Feet from the	East/West line	County
3	36	26-S	28-E		200	SOUTH	2090	EAST	EDDY
Dedicated Acres Joint or Infill Consolidation Code		Code Or	der No.						
800									

NO ALLOWABLE WILL BE ASSIGNED TO THIS COMPLETION UNTIL ALL INTERESTS HAVE BEEN CONSOLIDATED OR A NON-STANDARD UNIT HAS BEEN APPROVED BY THE DIVISION







Chevron U.S.A., Inc. 6301 Deauville Midland, TX 79706

RE: Application for Administrative Approval of Non-Standard Location Momba Federal Com 903H

To Whom It May Concern,

This letter is to advise you that COG Operating LLC has filed the enclosed Well Dedication and Acreage Plat (C-102) with the New Mexico Oil Conservation Division seeking an Administrative Approval of a non-standard location in Section 24-T26S-R28E, Eddy County.

Should your company have any objection to this location, it must be filed in writing within 20 days from the date of this notice. No response within the 20-day notice period shall constitute an approval / waiver of protest to COG's non-standard location application.

If additional information is needed, please contact me at 432-253-9685 or email at swagner@concho.com.

Sincerely,

Stan Wagner

Regulatory Advisor



MRC Permian Company 5400 LBJ Freeway, Suite 1500 Dallas, TX 75240

RE: Application for Administrative Approval of Non-Standard Location Momba Federal Com 903H

To Whom It May Concern,

This letter is to advise you that COG Operating LLC has filed the enclosed Well Dedication and Acreage Plat (C-102) with the New Mexico Oil Conservation Division seeking an Administrative Approval of a non-standard location in Section 24-T26S-R28E, Eddy County.

Should your company have any objection to this location, it must be filed in writing within 20 days from the date of this notice. No response within the 20-day notice period shall constitute an approval / waiver of protest to COG's non-standard location application.

If additional information is needed, please contact me at 432-253-9685 or email at swagner@concho.com.

Sincerely,

Stan Wagner Regulatory Advisor



OXY USA Inc. 5 Greenway Plaza, Suite 110 Houston, TX 77046

RE: Application for Administrative Approval of Non-Standard Location Momba Federal Com 903H

To Whom It May Concern,

This letter is to advise you that COG Operating LLC has filed the enclosed Well Dedication and Acreage Plat (C-102) with the New Mexico Oil Conservation Division seeking an Administrative Approval of a non-standard location in Section 24-T26S-R28E, Eddy County.

Should your company have any objection to this location, it must be filed in writing within 20 days from the date of this notice. No response within the 20-day notice period shall constitute an approval / waiver of protest to COG's non-standard location application.

If additional information is needed, please contact me at 432-253-9685 or email at swagner@concho.com.

Sincerely,

Stan Wagner

Regulatory Advisor

On June 3, 2020, a copy of the COG Operating LLC, Momba Federal Com 903H, Administrative Application for a Non-Standard Location (NSL) was mailed to the following affected parties:

MRC Permian Company 5400 LBJ Freeway Suite 1500

Dallas, TX 75240

USPS receipt no. 91-7199-9991-7035-2753-4958

Delivered June 23, 2020

Chevron U.S.A., Inc. 6301 Deauville

Midland, TX 79706

USPS receipt no. 91-7199-9991-7035-2753-4941

Delivered June 19, 2020

OXY USA, Inc.

5 Greenway Plaza, Suite 110

Houston, TX 77046

USPS receipt no. 91-7199-9991-7035-2753-4965

Delivered June 23, 2020