Additional

Information

2nd Extension Request 3/16/21



March 16, 2021

New Mexico Oil Conservation Division 1220 S. St. Francis Santa Fe, New Mexico 87504

Attn: Ms. Adrienne Sandoval, Director

Re: Request for Extension of Solaris Water Midstream, LLC Injection Permit-Road Runner SWD #1

Administrative Order SWD-1816 (API 30-015-45099)

Located: Unit A, Sec 33, T25S, R27E, NMPM, Eddy County, New Mexico

Order Date: April 12, 2019

Injection Formations: Devonian formation; 13,305 feet to 14,325 feet

Dear Ms. Sandoval:

Solaris Water Midstream, LLC ("Solaris") hereby requests approval from the Division for a one (1) year extension from the deadline stipulated in Order SWD-1816 to commence injection on the Road Runner SWD #1 well.

The well has not yet been drilled for various reasons, including the ongoing Covid-19 situation.

According to the GIS on the NMOCD website the AOR for the above referenced well has not changed.

I have enclosed a copy of the approved permit for your convenience. If you or your staff have any questions or require additional information, please do not hesitate to contact me at whitney.mckee@solariswater.com or 432-203-9020.

Best regards,

Whitney McKee

Solaris Water Midstream, LLC

Regulatory Specialist

State of New Mexico Energy, Minerals and Natural Resources Department

Michelle Lujan Grisham

Governor

Sarah Cottrell Propst Cabinet Secretary Adrienne Sandoval, Director Oil Conservation Division



Todd E. Leahy, JD, PhDDeputy Secretary

March 25, 2020

Solaris Water Midstream, LLC (OGRID 371643)

c/o Whitney McKee

E-mail contact: whitney.mckee@solarismidstream.com

RE: Administrative Order SWD-1816; Extension of Deadline to Inject

Well: Road Runner SWD Well No. 1 (API 30-015-45099)

Located: Unit A, Sec 33, T25S, R27E, NMPM, Eddy County, New Mexico

Order Date: April 12, 2019

Injection formations: Devonian formation; 13,305 feet to 14,325 feet

Dear Ms. McKee:

Reference is made to your March 16, 2020 request on behalf of Solaris Water Midstream, LLC (the "operator") to extend the deadline stipulated in the above titled order to commence injection for the above referenced well for reasons outlined in your correspondence. The current deadline date to commence injection under said order is one year after issuance of the order: April 12, 2020.

It is the Division's understanding from your correspondence that since the date of issuance of this permit, no additional wells that penetrate the approved injection interval were drilled in the one-mile Area of Review (AOR). Additionally, no new affected parties have been identified in the AOR. Therefore, the extension request could be reviewed administratively for approval.

The Division finds that for reasons you have stated, the granting of this request to extend this administrative order is in the interest of conservation, will prevent waste, and will protect the environment. Therefore, the deadline to commence injection for the existing order is hereby extended until **April 12, 2021**.

All requirements of the above referenced administrative order and agreements in the application remain in full force and effect. Any additional extension of the deadline to commence injection for this administrative order will not be considered unless the operator has already commenced drilling of the referenced well. Otherwise, the injection authority shall expire under the terms of the extended administrative order and the operator shall be required to submit a new application to obtain injection authority for the referenced well.

ADRIENNE SANDOVAL

Director

AS/bl

cc: Oil Conservation Division – Artesia District Office

Order SWD-1816



Legend

ROADRUNNER SWD 1

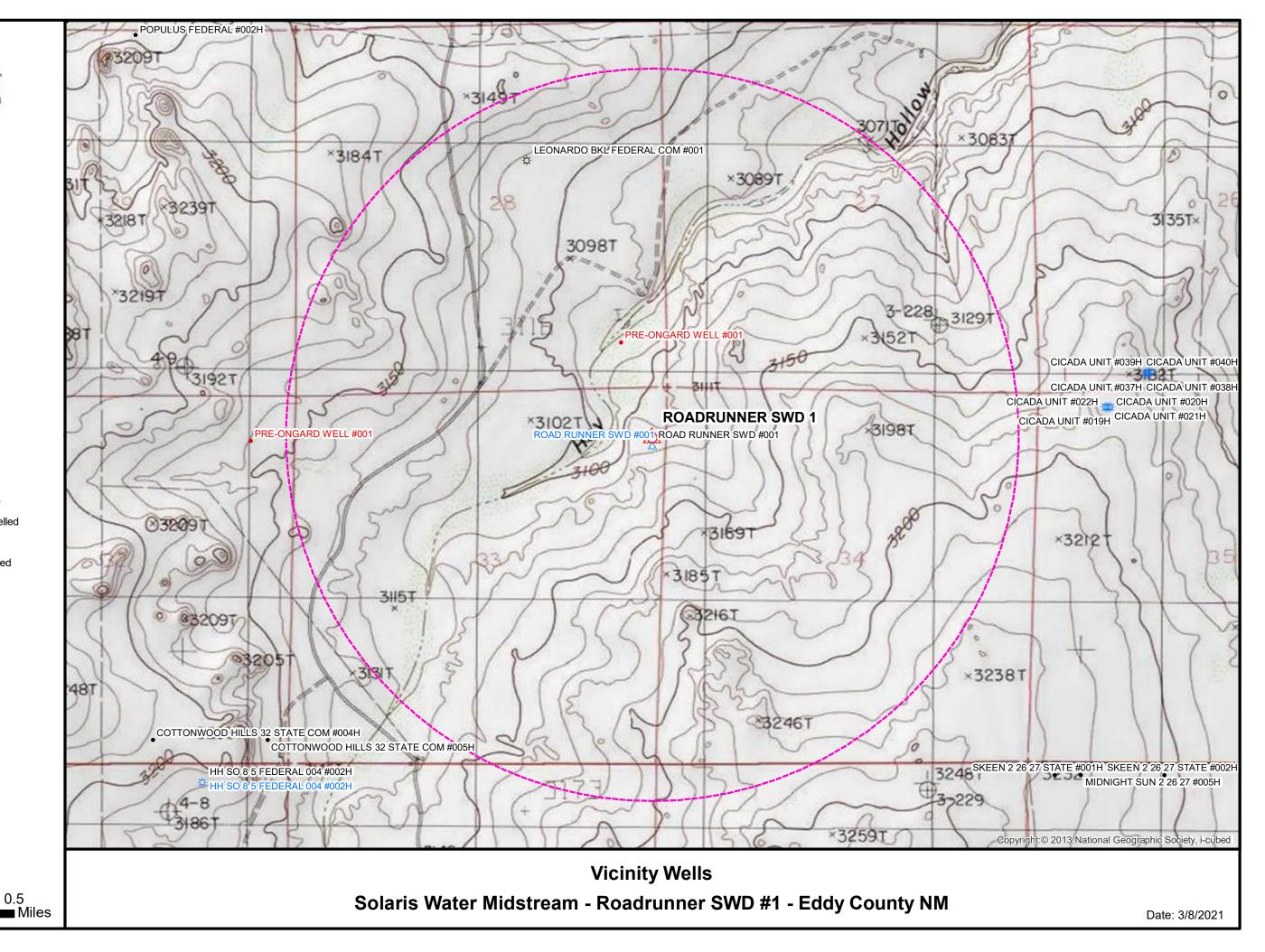
1.0 Mile Radius

NM Wells

- Oil, Cancelled
- Oil, Plugged
- Gas, Cancelled
- Gas, Plugged
- Injection, Active
- Injection, Cancelled
- Injection, New
- Injection, Plugged
- △ Salt Water Disposal, Active
- Salt Water Disposal, Cancelled
- Salt Water Disposal, New
- △ Salt Water Disposal, Plugged



0.25



API	Well Name	Well Type	Well Status	ogrid	ogrid_name	ULSTR	Measured Depth V	ertical Depth
30-015-22763	LEONARDO BKL FEDERAL COM #00	1Gas	Active	7377	EOG RESOURCES INC	G-28-25S-27E	12712	12712
30-015-01146	PRE-ONGARD WELL #001	Oil	Plugged	214263	PRE-ONGARD WELL OPERATOR	A-28-25S-27E	0	0
30-015-45099	ROAD RUNNER SWD #001	Salt Water Disposa	l New	371643	SOLARIS WATER MIDSTREAM, LLC	A-33-25S-27E	0	0



Legend

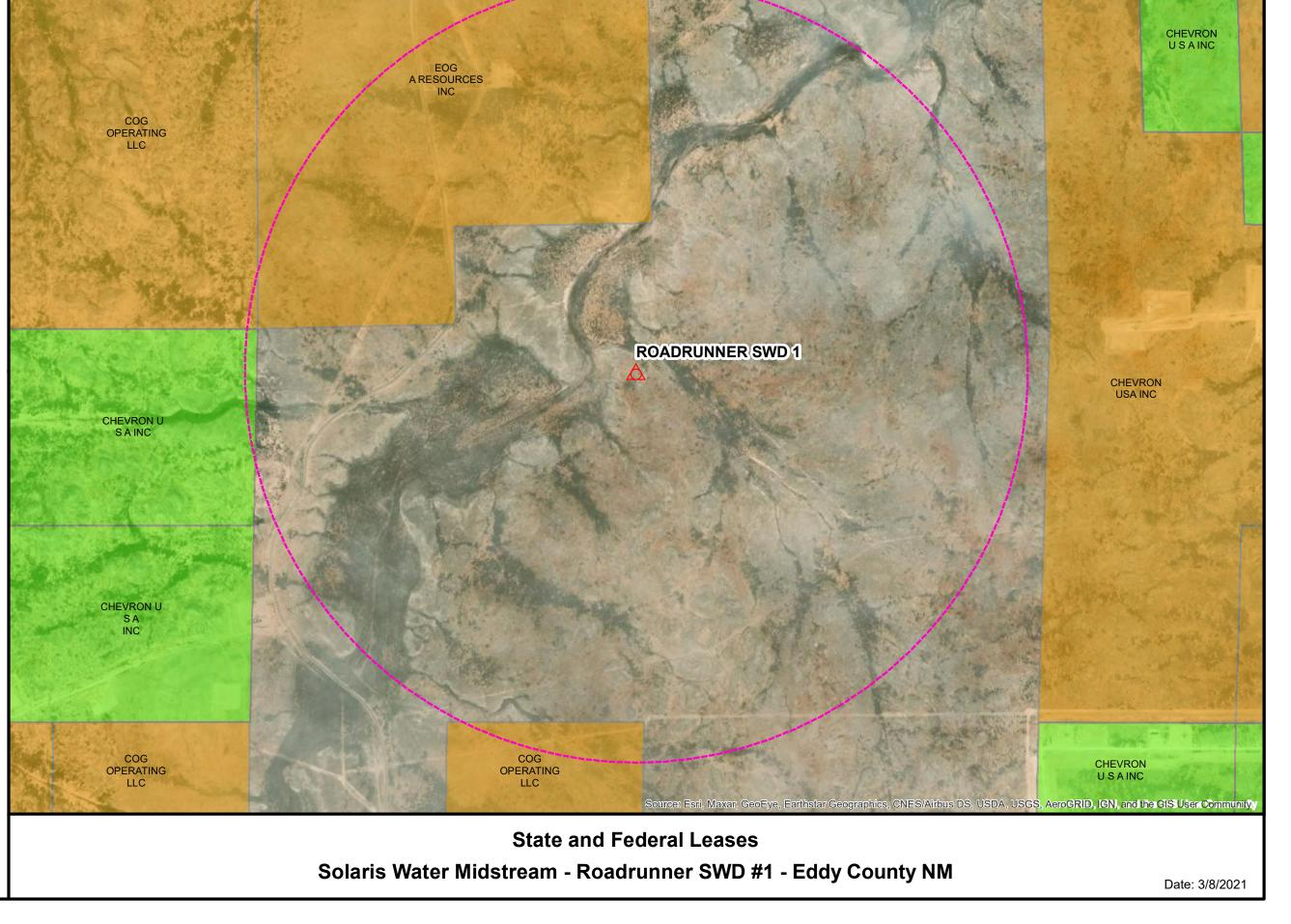
A ROADRUNNER SWD 1

1.0 Mile Radius

BLM Lease

SLO Lease





0.5 ■ Miles 0.25

Table 2 BLM Leases Within 1 Mile

SerialNumb		Name1	Name2	Name3	Name4	
NMNM	092167	EOG RESOURCES INC	COG OPERATING LLC	OXY Y-1 COMPANY		
NMNM	114348	COG OPERATING LLC	OXY Y-1 COMPANY	ABO EMPIRE LLC	EOG RESOURCES INC	
NMNM	113399	COG OPERATING LLC	EOG RESOURCES INC	OXY Y-1 COMPANY		

3/8/2021 Table 3
SLO Leases Within 1 Mile

Solaris Water Midstream Roadrunner SWD #1

Lease Number		Lessee	
V0-7976-0001	CHEVRON USA INC		

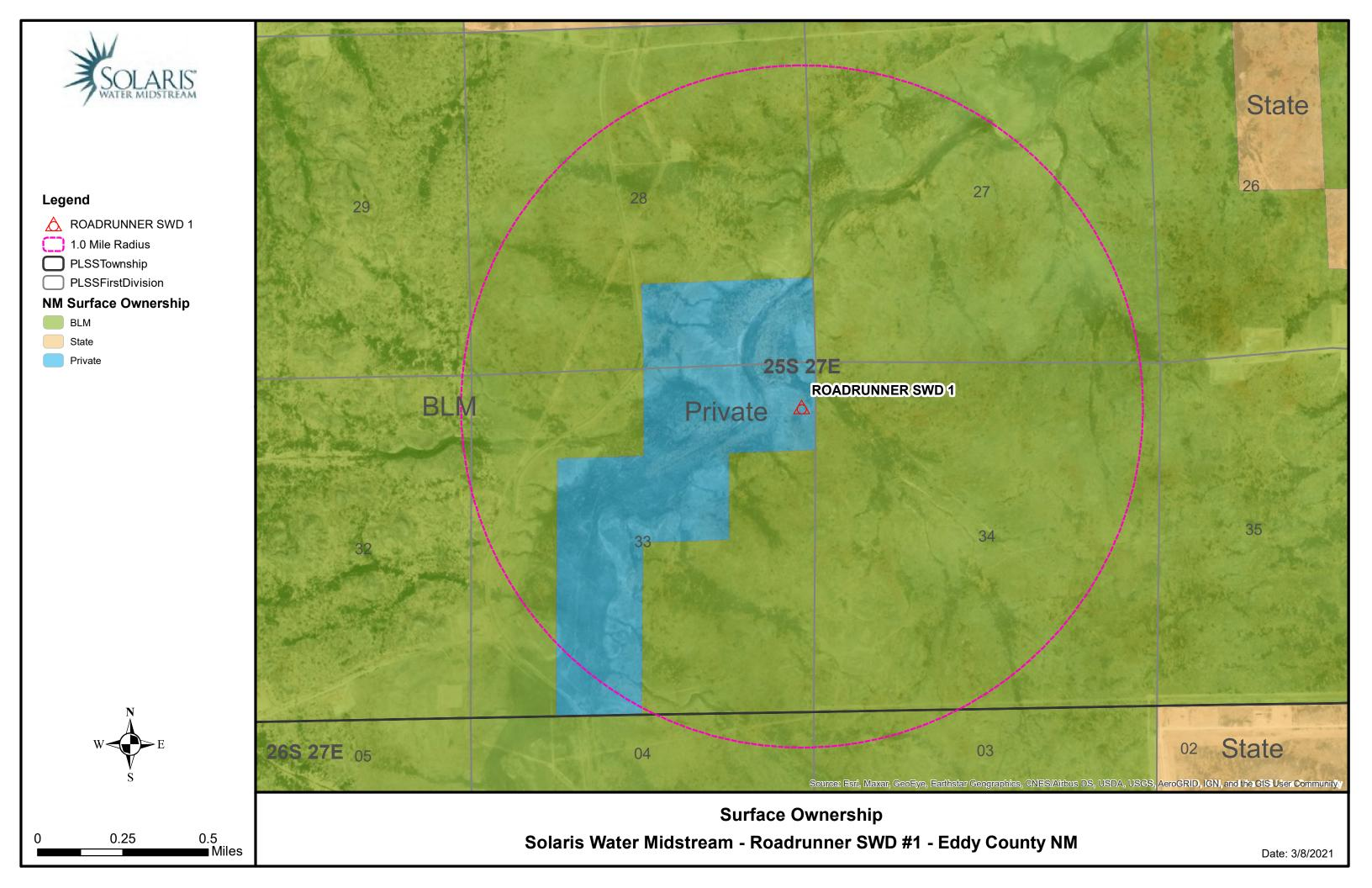


Table 4
Surface Owners Within 1 Mile

Solaris Water Midstream Roadrunner SWD #1

Owner Name

DAVID & LAVERNE MALEY

BUREAU OF LAND MANAGEMENT

Road Runner SWD #1						
Owner Category	Name	Address	Location	Source	Acquisition Deed	
Lessee	ABO Empire, LLC	P. O. Box 900, Artesia, NM 88211	29-25S-27E	BLM Records	NMNM 114348	
			28-25S-27E		NMNM 092167	
			29-25S-27E		NMNM 114348	
Lessee	COG Operating, LLC	600 W Illinois Avenue, Midland, TX 79701	4-25S-27E	BLM Records	NMNM 113399	
			28-25S-27E		NMNM 092167	
			29-25S-27E		NMNM 114348	
Lessee	EOG Resources, Inc.	P. O. Box 4362, Houston, TX 77210	4-25S-27E	BLM Records	NMNM 113399	
			28-25S-27E		NMNM 092167	
			29-25S-27E		NMNM 114348	
Lessee	OXY Y-1 Company	P. O. Box 27570, Houston, TX 77227	4-25S-27E	BLM Records	NMNM 113399	
Lessee	Chevron USA Inc.	6301 Deauville Blvd. Midland, TX 79706	32-25S-27E	SLO Records	V0-7976-0001	
			28-25S-27E	Assessment		
Surface Owner	David and Laverne Maley	P. O. Box 519, Carlsbad, NM 88221	33-25S-27E	County Clerk Records	BK 1094 PG 917	
			32-25S-27E			
			29-25S-27E			
			27-25S-27E			
			34-25S-27E			
			3-25S-27E			
Surface Owner	Bureau of Land Management	620 E. Greene Street, Carlsbad, NM 88220	4-25S-27E	BLM Records	BLM Records	

report on 3/8/2021