NEW MEXICO OIL CONSERVATION DIVISION

- Engineering Bureau -1220 South St. Francis Drive, Santa Fe, NM 87505



ADMINISTRATIVE APPLICATION CHECKLIST

THIS CHECKLIST IS MANDATORY FOR ALL ADMINISTRATIVE APPLICATIONS FOR EXCEPTIONS TO DIVISION RULES AND REGULATIONS

_		WHICH REQUIRE PROCESSING AT T	HE DIVISION LEVEL IN SANTA FE	
Applic	[DHC-Dowledge	ndard Location] [NSP-Non-Standard I nhole Commingling] [CTB-Lease Co ol Commingling] [OLS - Off-Lease S	itorage] [OLM-Off-Lease Measuremen Pressure Maintenance Expansion]	gling]
	[EOR-Qua	lified Enhanced Oil Recovery Certifica	ation] [PPR-Positive Production Respo	nse]
[1]	TYPE OF AP [A]	PLICATION - Check Those Which A Location - Spacing Unit - Simultaneo	pply for [A] Dous Dedication	17 -
	Check [B]	One Only for [B] or [C] Commingling - Storage - Measureme DHC CTB PLC	nt PC OLS OLM	B
	[C]	Injection - Disposal - Pressure Increa	se - Enhanced Oil Recovery IPI	Wall of the state
	[D]	Other: Specify _Surface commingle &	& Off lease sales of natural gas	ZV
[2]	NOTIFICAT: [A]	ON REQUIRED TO: - Check Those Working, Royalty or Overriding	* * * * * * * * * * * * * * * * * * * *	61.S
	[B]	Offset Operators, Leaseholders	or Surface Owner	
	[C]	Application is One Which Requ	ires Published Legal Notice	
	[D]	Notification and/or Concurrent A U.S Bureau of Land Management - Commissione	Approval by BLM or SLO rof Public Lands, State Land Office	
	[E]	For all of the above, Proof of No	tification or Publication is Attached, and/o	or,
	[F]	☐ Waivers are Attached		
[3]		CURATE AND COMPLETE INFORTION INDICATED ABOVE.	RMATION REQUIRED TO PROCESS	тне түре
	/al is accurate ai		ation submitted with this application for action action will be submitted to the Division.	
	Note:	Statement must be completed by an individu	al with managerial and/or supervisory capacity.	
	n Terrell	Ildi Sul	SR Production Engineer	07/14/11
Print o	r Type Name	Signature	Title rterrell@mewbourne.com e-mail Address	Date
			e-man Audress	

دائي

<u>District I</u> 1625 N·French Drive, Hobbs, NM 88240

1625 N. French Drive, Hobbs, NM 88240 <u>District II</u> 1301 W Grand Ave, Artesia, NM 88210 <u>District III</u> 1000 Rio Brazos Road, Aztec, NM 87410 <u>District IV</u> 1220 S St Francis Dr, Santa Fe, NM 87505

E-MAIL ADDRESS __rterrell@mewbourne.com_

State of New Mexico Energy, Minerals and Natural Resources Department

Form C-107-B Revised June 10, 2003

OIL CONSERVATION DIVISION
1220 S. St Francis Drive Santa Fe, New Mexico 87505

Submit the original application to the Santa Fe office with one copy to the appropriate District Office.

87505		7011	W 18 A	appropriate Dis	Liter Office.
APPLICA	TION FOR SURFACE			OWNERSHIP)	
OPERATOR NAME:	Mewbourne Oil Company				
OPERATOR ADDRESS:	PO Box 5270, Hobbs, NM 8	8241			
APPLICATION TYPE:	MD8				
☐ Pool Commingling Lease	Commingling (Lease C	Commingling Off-Leas	e Storage and Measi	urement (Only if not Surfa	ce Commingled)
LEASE TYPE: Fee	☐ State ☒ Federal				
Is this an Amendment to existing Have the Bureau of Land Manag Fee surface & minerals	Order? Yes No If "Yes' ement (BLM) and State Land office	", please include the appro e (SLO) been notified in w	priate Order No riting of the propos	ed commingling	Yes 🔲 No
Tee surface & minerals		OL COMMINGLIN		V	
			T T T T T T T T T T T T T T T T T T T		J -
(1) Pool Names and Codes	Gravities / BTU of Non-Commingled Production	Calculated Gravities / BTU of Commingled Production		Calculated Value of Commingled Production	Volumes
					L
(2) Are any wells producing at					
	n notified by certified mail of the properties \(\sum \) Other (Specify)	roposed commingling?	☐Yes ☐No.		
	the value of production? Yes	□No If "yes", descri	ibe why commingli	ing should be approved	
		ASE COMMINGLINGS with the following in			
(1) Pool Name and Code. No	rth Seven Rivers Glorieta Yeso 97		iiioi iiiatioii		
(2) Is all production from same]No			
	notified by certified mail of the pro	posed commingling?	⊠ Yes □N	0	
(4) Measurement type. Met	ering				
		d LEASE COMMING ts with the following in			
(1) Complete Sections A and E					
	(D) 0====================================	TOD 4 OF 13 == :	CLIDAL		
	(D) OFF-LEASE ST	FORAGE and MEA ets with the following			
(1) Is all production from same			inioi mation		
(2) Include proof of notice to a		····			
	(E) ADDITIONAL INFO	ORMATION (for all	application ty	(pes)	
		ts with the following in			
	ality, including legal location				
	s showing all well and facility local	tions. Include lease number	ers if Federal or Sta	te lands are involved	ĺ
(3) Lease Names, Lease and W	ell Numbers, and API Numbers.				
I hereby certify that the informati	on above is true and complete to the	e best of my knowledge an	d belief.		
SIGNATURE:	/U(TTLE:_SR Production Er		DATE:07/14	/11
TYPE OR PRINT NAME_ Ro	bin Terrell	т	ELEPHONĖ ŇO.:_		

Form \$160-5 (September 2001)

UNITED STATES DEPARTMENT OF THE INTERIOR **BUREAU OF LAND MANAGEMENT**

SUNDRY NOTICES AND REPORTS ON WELLS

FORM APPROVED OMB No. 1004-0135 Expires: January 31, 2004

Date

5. Lease Serial No.

Da 4 44		TIOLO AND ILLI	·	O OIL WELLO			NM-1149	159	
abandoned w	ell. Us	rm for proposals to se Form 3160-3 (AP	D) fo	or to re-ente or such proposa	r an Is.		6. If Indian	, All	ottee or Tribe Name
1.00	IPLIC	PATE - Other Inst	ruct	lons on revers	e sid	9	7. If Unit o	r CA	Agreement, Name and/or No.
1. Type of Well ☐ Gas Well ☐ Gas Well	1 ~:.						8. Well Na		1 N
2. Name of Operator	Othe	<u> </u>							
Mewbourne Oil Company 147	144						9. API We		4 E Fed #1
3a. Address		<u></u>	1 3	3b. Phone No. (inclu	de area	code)	30-015-3		
DO Day 5270 Habba NM 99	241			,					ol, or Exploratory Area
PO Box 5270 Hobbs, NM 88 4. Location of Well (Footage, Sec.,		M or Survey Description		75-393-5905					ers Glorieta Yeso
2070' FNL & 660' FWL, Sec 1			•				11. County Eddy Co	or P	arish, State
12 CHECK AP	PROP	RIATE BOX(ES) T	O IV	JDICATE NATI	IRF O	E NOTICE RE			
	ROI	IGHTE BON(ES) T	<u> </u>				JOKI, O		TILK DATA
TYPE OF SUBMISSION				T	YPE C	F ACTION			·····
_		Acidize		Deepen		Production (Start/	Resume)		Water Shut-Off
✓ Notice of Intent		Alter Casing		Fracture Treat		Reclamation			Well Integrity
Subsequent Report		Casing Repair		New Construction		Recomplete			Other Surface Commingle
		Change Plans		Plug and Abandon	ā	Temporarily Aba	ndon		
Final Abandonment Notice		Convert to Injection		Plug Back		Water Disposal			
determined that the site is ready Mewbourne Oil Company has re # 724913-00 located in SE/SW S 114959 (Quick Draw 14 E Fed # 4025 (Pine Box 21 CN # 1H 30-0 14758 (Limousine 15 CD # 1H 3 14758 (Long Draw 10 C # 1 30-0 14758 (Gunsmoke 9 CD # 1H 30 14758 (Long Draw 4 I # 1 30-0 16031 (West Draw 5/8 PH # 1H 3	quested as a quest	d permission to surface T19S, R25E, Eddy Co 15-36534 & Quick Dra 301) 37818 & Limousine 1: 631, Long Draw 10 D 70, Long Draw 9 H # 1 8239 & Gunsmoke 9 B 12, Long Draw 4 JL # 1	, NM 14 5 FE # 1 3 1 30-0 EF #	I. L # 1 30-015-366 # 1H 30-015-3822 0-015-37251, & Lo 015-37200, & Lon 1H 30-015-37685)	61) 9) ong Dra g Draw	aw 10 E # 1 30-0 9 BO # 1H 30-0	15-36879) 15-38309)	es an	d wells to a single DCP MM
14. I hereby certify that the foregoin Name (PrintedlTyped) Jackie Lathan Signature	ng is tru	Lathan) FOR	Title Date O	7/14/1				
Approved by (Signature)					Name Printed/T	med)		Titl	e

Title 18 U.S.C. Section 1001 and Title 43 U.S.C. Section 1212, make it a crime for any person knowingly and willfully to make to any department or agency of the United States any false, fictitious or fraudulent statements or representations as to any matter within its jurisdiction.

(Printed/Typed) Office

(Continued on next page)

Conditions of approval, if any, are attached. Approval of this notice does not warrant or certify that the applicant holds legal or equitable title to those rights in the subject lease which would entitle the applicant to conduct operations thereon.

Mewbourne Oil Company PO Box 5270 Hobbs, NM 88240 (575) 393-5905

June 30, 2011 Bureau of Land Management Attn: Duncan Whitlock 620 East Green Street Carlsbad, NM 88220

RE: Statement describing how all parties have been informed of proposed commingle.

Duncan

Mewbourne Oil Company has requested permission to surface commingle natural gas production from the following leases and wells to a single DCP MM # 724913-00 located in SE/SW Sec 33, T19S, R25E, Eddy Co, NM.

114959 (Quick Draw 14 E # 1 30-015-36534 & Quick Draw 14 L # 1 30-015-36661) 4025 (Pine Box 21 CN # 1H 30-015-38301)

14758 (Limousine 15 CD # 1H 30-015-37818 & Limousine 15 FE # 1H 30-015-38229) 14758 (Long Draw 10 C # 1 30-015-36631, Long Draw 10 D # 1 30-015-37251, & Long Draw 10 E # 1 30-015-36879)

14758 (Long Draw 9 A # 1 30-015-37470, Long Draw 9 H # 1 30-015-37200, & Long Draw 9 BO # 1H 30-015-38309)

14758 (Gunsmoke 9 CD # 1H 30-015-38239 & Gunsmoke 9 EF # 1H 30-015-37685) 14758 (Long Draw 4 I # 1 30-015-37202, Long Draw 4 JL # 1H 30-015-37585, & Fast Draw 4 EH # 1H 30-015-38636)

6031 (West Draw 5/8 PH # 1H 30-015-38674)

MOC has sent certified letters just like the one Carlsbad BLM received notifying them of MOC's proposal to surface commingle these wells. I have attached the contact list and a copy of one of the letters sent.

Any questions on this matter I may be reached at (575) 390-4816 cell, (575) 393-5905 office, retrell@mewbounre.com email.

Thank you,

Robin Terrell Mewbourne Oil Co Production Super Int

Mewbourne Oil Company 701 South Cecil Hobbs, NM 88240 June 30, 2011

June 30, 2011 Bureau Of Land Management Attn: Duncan Whitlock 620 East Green Street Carlsbad, NM 88220

RE: Explanation for requesting surface commingle

Duncan

Mewbourne Oil Company has requested permission to surface commingle natural gas production from the following leases and wells to a single DCP MM # 724913-00 located in SE/SW Sec 33, T19S, R25E, Eddy Co, NM.

114959 (Quick Draw 14 E # 1 30-015-36534 & Quick Draw 14 L # 1 30-015-36661) 4025 (Pine Box 21 CN # 1H 30-015-38301)

14758 (Limousine 15 CD # 1H 30-015-37818 & Limousine 15 FE # 1H 30-015-38229) 14758 (Long Draw 10 C # 1 30-015-36631, Long Draw 10 D # 1 30-015-37251, & Long Draw 10 E # 1 30-015-36879)

14758 (Long Draw 9 A # 1 30-015-37470, Long Draw 9 H # 1 30-015-37200, & Long Draw 9 BO # 1H 30-015-38309)

14758 (Gunsmoke 9 CD # 1H 30-015-38239 & Gunsmoke 9 EF # 1H 30-015-37685) 14758 (Long Draw 4 I # 1 30-015-37202, Long Draw 4 JL # 1H 30-015-37585, & Fast Draw 4 EH # 1H 30-015-38636)

6031 (West Draw 5/8 PH # 1H 30-015-38674)

MOC will have allocation gas meters on each off these Batteries prior to it being commingled into the common line and sales point. The allocation meters will be Total Flow EFM (6413) on everyone of the batteries and will be kept in good working condition capable of allocating natural gas production back to a single sales point (the DCP MM 724913-00).

This commingle request is for the natural gas phase only. This commingle will not effect the oil phase.

The reason for this commingle is to reduce the amount of Master meters and pipelines to the DCP sales point. The DCP MM is located approximately 2 ½ miles from each of these facilities. Without this approved commingle MOC would need to lay additional 7 gas pipelines along the same ROW and place an additional 7 DCP MM. This cost would be approximately \$35,000 per DCP MM & \$25,000 per gas line and \$10,000 for ROW. The cost is not the only problem with the laying the lines. More surface lines are confusing and not exactly aesthetically pleasing.

If you have questions regarding this matter please contact Robin Terrell (email rterrell@mewbourne.com, office (575) 393-5905, cell (575) 390-4816).

Regards.

Robin Terrell Hobbs District

Production Super Int.

Mewbourne Oil Company PO Box 5270 Hobbs, NM 88240 (575) 393-5905

June 30, 2011 Bureau of Land Management Attn: Duncan Whitlock 620 East Green Street Carlsbad, NM 88220

RE: Statement describing how surface commingle will not reduce value or royalty.

Duncan

Mewbourne Oil Company has requested permission to surface commingle natural gas production from the following leases and wells to a single DCP MM # 724913-00 located in SE/SW Sec 33, T19S, R25E, Eddy Co, NM.

114959 (Quick Draw 14 E # 1 30-015-36534 & Quick Draw 14 L # 1 30-015-36661) 4025 (Pine Box 21 CN # 1H 30-015-38301)

14758 (Limousine 15 CD # 1H 30-015-37818 & Limousine 15 FE # 1H 30-015-38229) 14758 (Long Draw 10 C # 1 30-015-36631, Long Draw 10 D # 1 30-015-37251, & Long Draw 10 E # 1 30-015-36879)

14758 (Long Draw 9 A # 1 30-015-37470, Long Draw 9 H # 1 30-015-37200, & Long Draw 9 BO # 1H 30-015-38309)

14758 (Gunsmoke 9 CD # 1H 30-015-38239 & Gunsmoke 9 EF # 1H 30-015-37685) 14758 (Long Draw 4 I # 1 30-015-37202, Long Draw 4 JL # 1H 30-015-37585, & Fast Draw 4 EH # 1H 30-015-38636)

6031 (West Draw 5/8 PH # 1H 30-015-38674)

All wells will be producing from the same source of supply and gas gravities are very similar. Wells are all producing from Cemetary Yeso Pool # 11795.

Any questions on this matter I may be reached at (575) 390-4816 cell, (575) 393-5905 office, <u>rterrell@mewbounre.com</u> email.

Thank you,

Robin Terrell Mewbourne Oil Co

Sr. Production Engineer

Mewbourne Oil Company is requesting approval for surface commingling and off-lease measurement of natural gas production from the following formations and wells:

		Well Name	API No.	Loc: 1/4 1/4 Sec. Twp. Rng.	<u>Formation</u>	BOPD	Oil Gravity	<u>MCFPD</u>	<u>BTU</u>
	40	Quick Draw "14" E Fed #1	30-015-36534	SW NW 14 T20 R25	Yeso	60		0	NA
	40	Quick Draw "14" L Fed #1	30-015-36661	NW SW 14 T20 R25	Yeso	50	39	0	NA
		With natural gas production fr	rom:						
		Federal Lease No. 4	025						
		Well Name	API No.	Loc: 1/4 1/4 Sec. Twp. Rng.	<u>Formation</u>	<u>BOPD</u>	Oil Gravity	MCFPD	BTU
(K, N)	160	Pine Box "21" CN Fed #1H	30-015-38301	NENW 21 T20 R25	Yeso	180	39	190	1

With natural gas production from:

Federal Lease No.

14758

Well Name	API No.	Loc: 1/4 1/4 Sec. Tw	p. Rng.	<u>Formation</u>	<u>BOPD</u>	Oil Gravity	<u>MCFPD</u>	<u>BTU</u>
Limousine "15" CD Fed#1	30-015-37818	NE NW 15 T20 R25	~B'	Yeso	170	39	200	1431
Limousine "15" FE Fed #1H	30-015-38229	SE NW 15 T20 R25	G	Yeso	180	39	200	1400

Loc: 1/4 1/4 Sec. Twp. Rng.

With natural gas production from:

Federal Lease No.

Well Name

14758

API No.

				~ "		
>	Long Draw "10" C Fed #1	30-015-36631	NE NW 10 T20 R25	Č	Yeso	
2	Long Draw "10" D Fed #1	30-015-37251	NW NW 10 T20 R25	~D"	Yeso	
	Long Draw "10" E Fed #1	30-015-36879	SW NW 10 T20 R25	1 E	Yeso	

ito

Camela (200

Formation

BOPD

Oil Gravity MCFPD

39

39

39

<u>BTU</u>

10

10

1389

1375

1376

(1795)

	With natural gas production from	om:	×	Centry (28-			
	Federal Lease No. 147	<u>758</u>		,				
	Well Name	API No.	Loc: 1/4 1/4 Sec. Twp. Rng.	<u>Formation</u>	BOPD	Oil Gravity	<u>MCFPD</u>	<u>BTU</u>
40	Long Draw "9" A Fed #1	30-015-37470	NE NE 9 T20 R25	Yeso	25	39	25	1399
Tre	Long Draw "9" H Fed #1	30-015-37200	SE NE 9 T20 R25	Yeso	25	39	5	1377
	Long Draw "9" BO Fed #1H	30-015-38309		Say Yeso	NA	39	NA N	IA
\$ 160 B 650) / 1							
	With natural gas production from Federal Lease No. 147	om: 758						
	Well Name	API No.	Loc: 1/4 1/4 Sec. Twp./Rng.	<u>Formation</u>	BOPD	Oil Gravity	<u>MCFPD</u>	<u>BTU</u>
en (c, p)	Gunsmoke "9" CD Fed #1H	30-015-38239	NE NW 9 T20 R25	Yeso	220	39	180	1401
80 (F)	Gunsmoke "9" EF Fed #1H	30-015-37685	SW NW 9 T20 R25	G Yeso	40	39	40	1430
,								


.

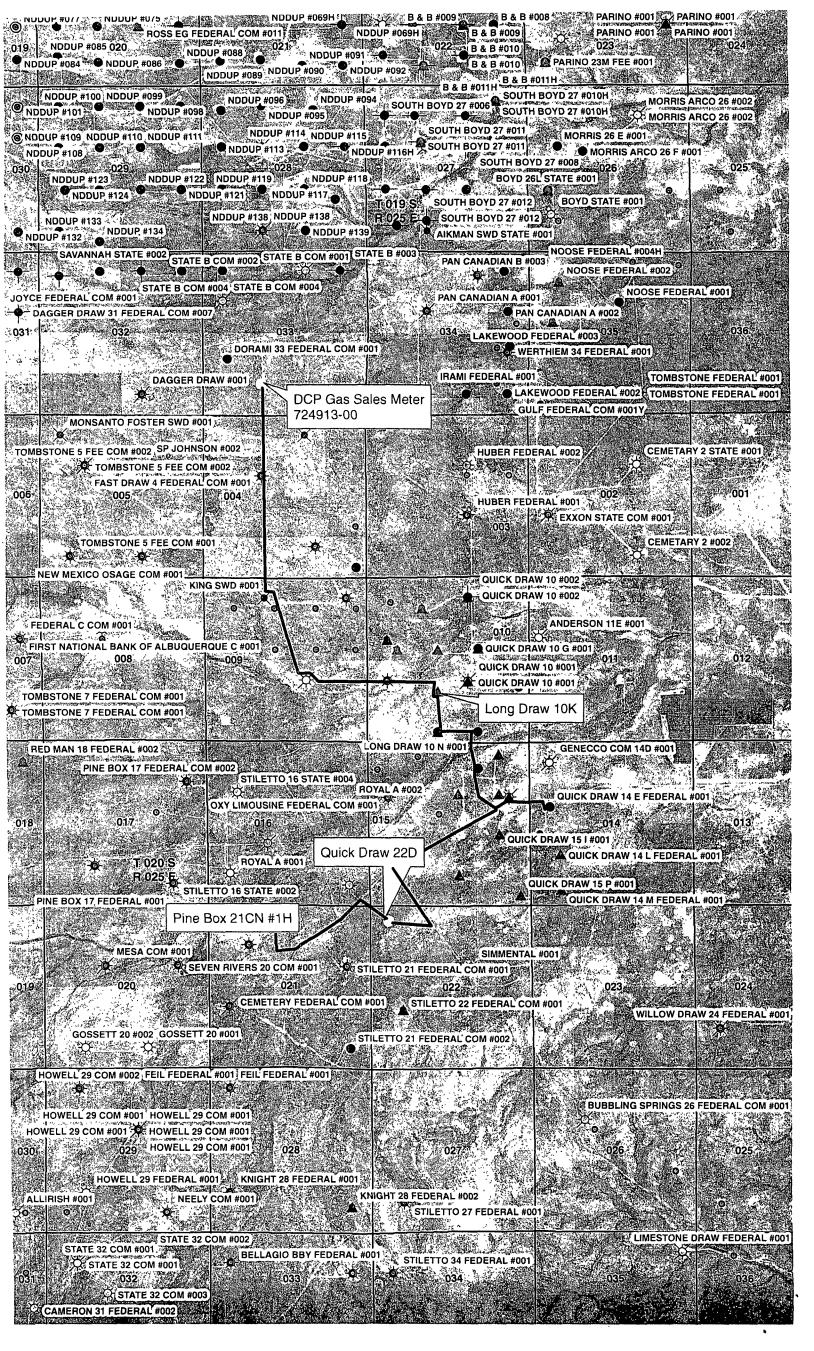
.

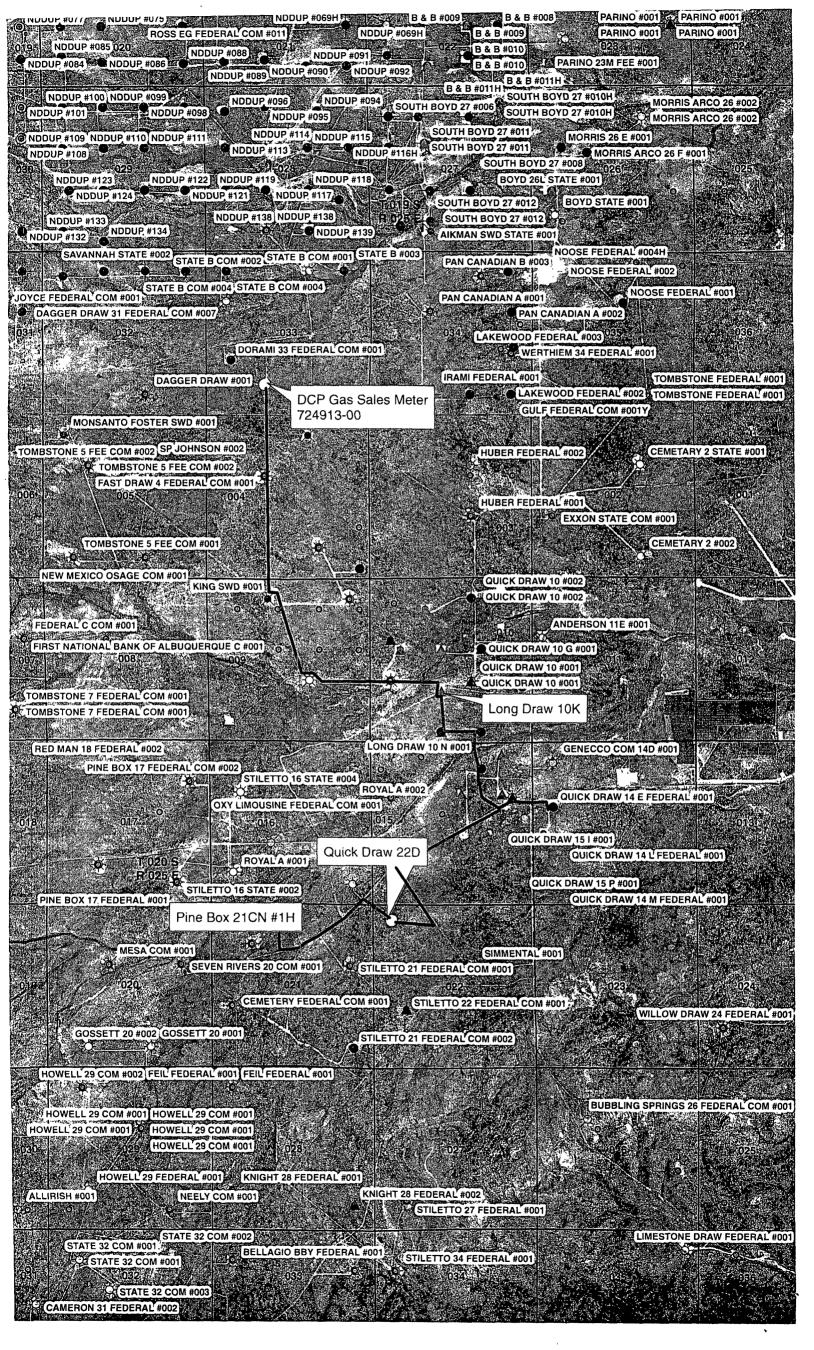
With natural gas production from:


5a5	Federal Lease No. <u>60</u>	<u>31</u>			-			
Sal	Well Name	API No.	Loc: 1/4 1/4 Sec. Twp. Rng.	Formation .	BOPD	Oil Gravity	MCFPD	<u>BTU</u>
120 P,A,H	Wes Draw 5 8 PH Fed# 1H	30-015-38674	SE SE 5 T20 R25	T Yeso	58	39	33	1399
·	With natural gas production from Federal Lease No. 147		X Covered	Your				
·	Well Name	API No.	Loc: 1/4 1/4 Sec. Twp. Rog.	Formation C	BOPD	Oil Gravity	<u>MCFPD</u>	<u>BTU</u>
40	Long Draw "4" Fed #1	30-015-37202	NESE SE 4 T20 R25	I Yeso	3	39	2	1380
120 (TK4)	Long Draw "4" J&Fed #1H	30-015-37585	NWSE SE 4 T20 R25	∀eso	600	39	450	1362
160 EXELY	Fast Draw "4" EH Fed #1H	30-015-38636	SWNW 4 T20 R25	Yeso	300	39	250	1377
+ /								

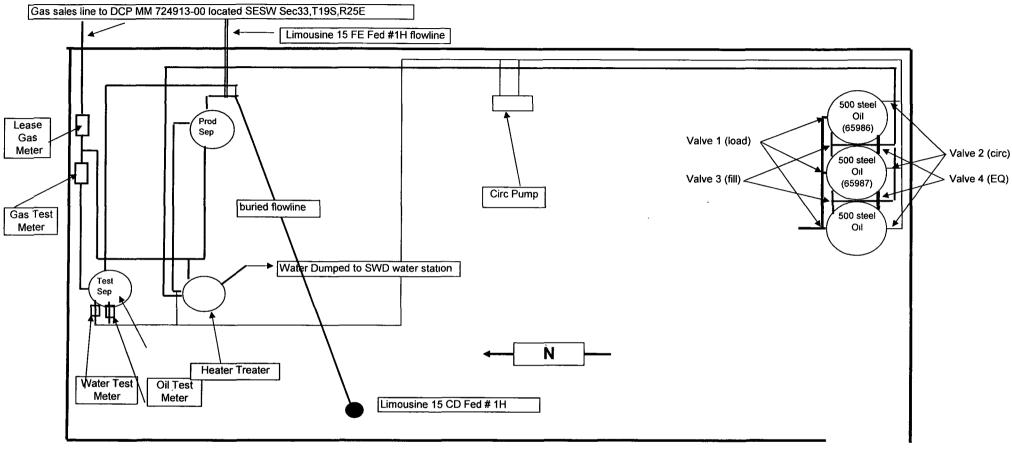
The measuring facility is located at <u>SE SW 1/4</u>, Sec. <u>33</u>, T<u>19</u> S, R <u>25</u> E, DCP M/M 724913-00, Eddy, New Mexico. BLM will be notified if there is any future change in the facility location.






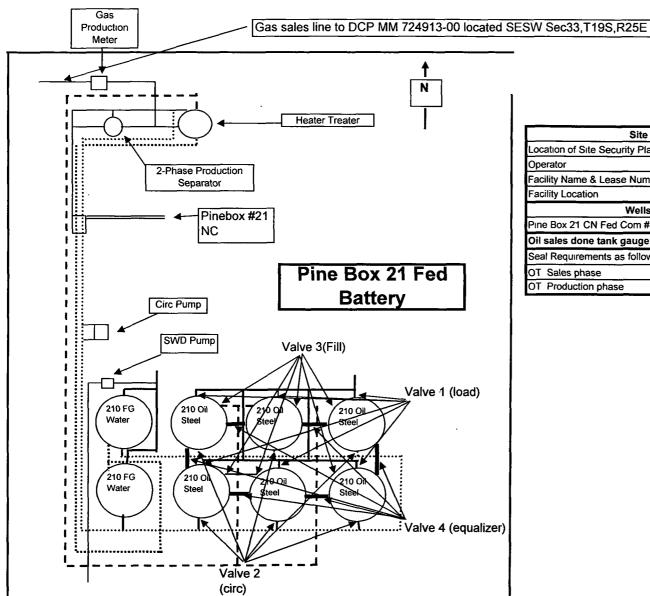







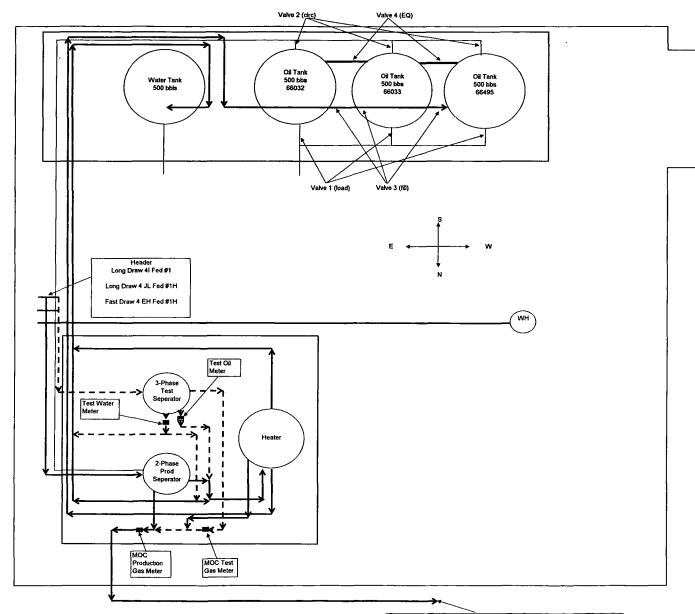
Site Facil	ity Diagram					
Location of Site Security Plan	701 S Cecil Hobbs, NM 8824					
Operator	Mewbourne Oil Compai					
Facility Name & Lease Number	Limousine 15 Fed Ba	ttery/14758				
Facility Location	Location NE/NW Sec 15, T20S, R25					
Wells in Facility & API						
Limousine "15" CD Fed #1	30-	-015-37818				
Limousine "15" FE Fed #1H	30	-015-38229				
Oil sales done tank	gauge to tank truck					
Seal Requirements as follows:	Sealed Closed	Open				
OT Sales phase	2,3,4	1				
OT Production phase	1,2	3,4				






Site Facility Diagram						
Location of Site Security Plan	701 S Cecil F	lobbs, NM 88240				
Operator	Mewbou	rne Oil Company				
Facility Name & Lease Number	Pine Box 21 Fed Battery/4025					
Facility Location	NE/NW Sec 21, T20S, R258					
Wells in Fa	cility & API					
Pine Box 21 CN Fed Com # 1H		30-015-38301				
Oil sales done tank gauge to ta	nk truck					
Seal Requirements as follows:	Sealed Closed	Open				
OT Sales phase	2,3,4	1				
OT Production phase	1,2	3,4				



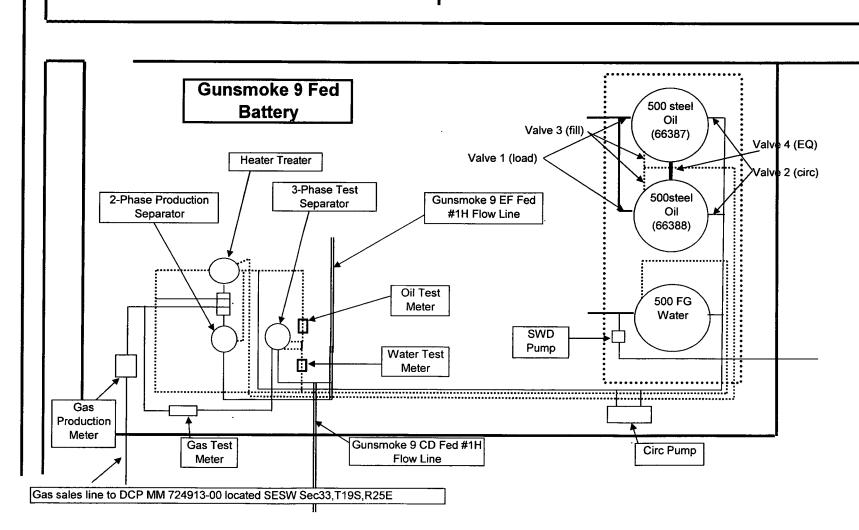


Site Facil	lity Diagram	
Location of Site Security Plan	701 S Cecil H	lobbs, NM 88240
Operator	Mewbou	me Oil Company
Facility Name & Lease Number	Long Draw 4 F	ed Battery/14758
Facility Location	NE/SE Se	c 4, T205, R25E
Wells in F	acility & API	
Long Draw "4" (Fed #1		30-015-37202
Long Draw "4" JL Fed #1H		30-015-37585
Fast Draw "4" EH Fed #1H		30-015-38636
Oil sales done tank gauge to ta	nk truck	
Seal Requirements as follows	Sealed Closed	Open
OT Sales phase	2,3,4	1
OT Production phase	12	3.4


Gas sales line to DCP MM 724913-00 located SESW Sec33,T19S,R25E

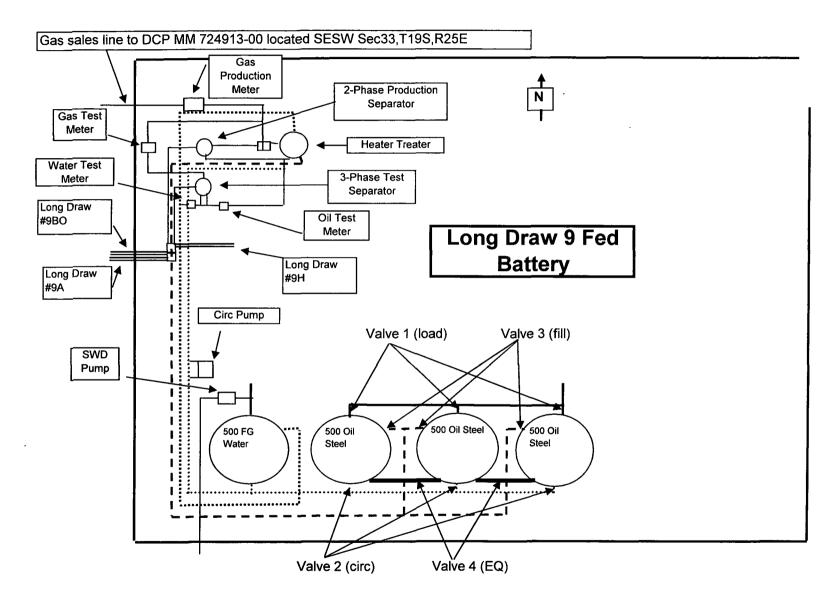







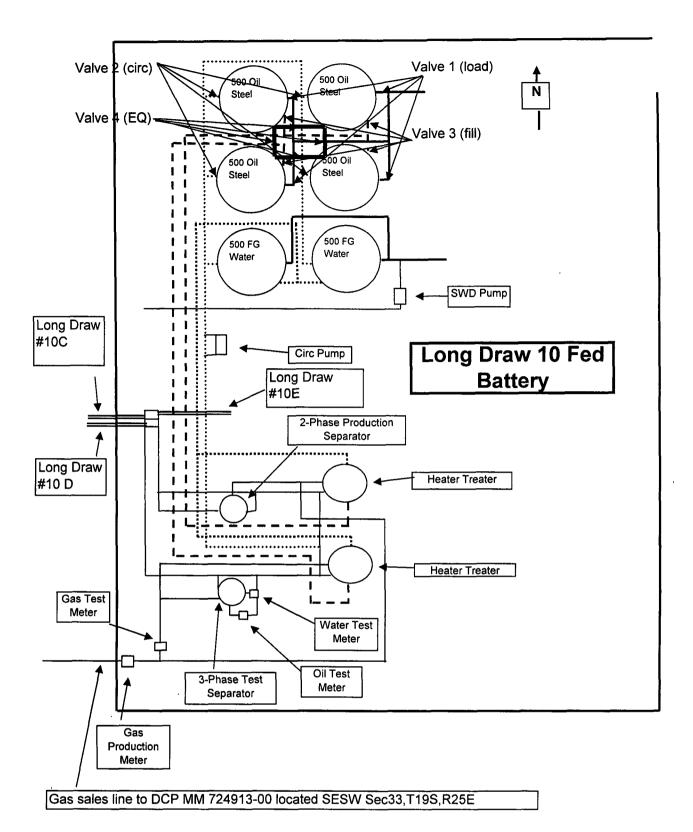
Site Facility Diagram						
Location of Site Security Plan	701 S Cecil Hobl	os, NM 88240				
Operator	Mewbourne	Oil Company				
Facility Name & Lease Number	Gunsmoke 9 Fed	Battery/14758				
Facility Location	SW/NW Sec 9, T20S, R25					
Wells in Fa	Wells in Facility & API					
Gunsmoke "9" CD Fed #1H		30-015-38239				
Gunsmoke "9" EF Fed #1H		30-015-37685				
Oil sales done tank	gauge to tank truck					
Seal Requirements as follows:	Sealed Closed	Open				
OT Sales phase	2,3,4	1				
OT Production phase	1,2 3,4					





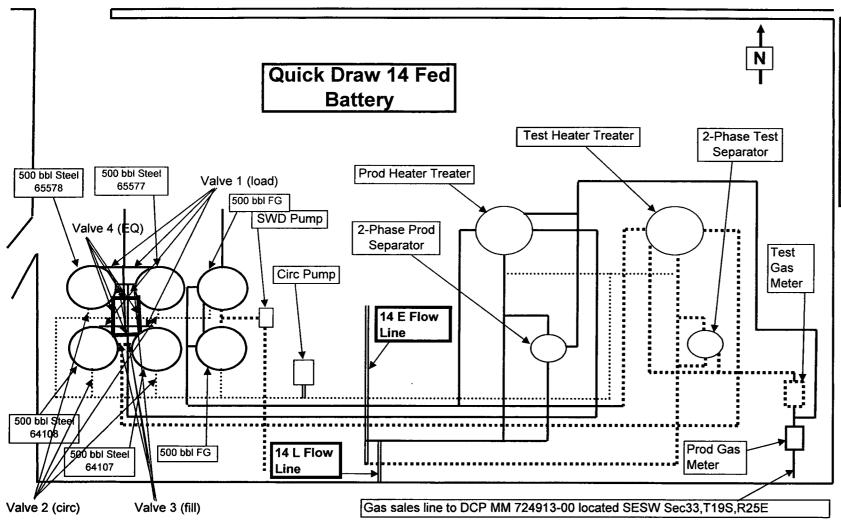
Site Facility Diagram				
Location of Site Security Plan	701 S Cecil Hobbs, NM 88240			
Operator	Mewbourne Oil Company			
Facility Name & Lease Number	Long Draw 9 Fed Battery/14758			
Facility Location	SE/NE Sec 9, T20S, R25E			
Wells in Facility & API				
Long Draw "9" A Fed #1	30-015-37470			
Long Draw "9" H Fed #1	30-015-37200			
Long Draw "9" BO Fed #1H	30-015-38309			
Oil sales done tank gauge to tank truck				
Seal Requirements as follows:	Sealed Closed	Open		
OT Sales phase	2,3,4	1		
OT Production phase	1,2	3,4		






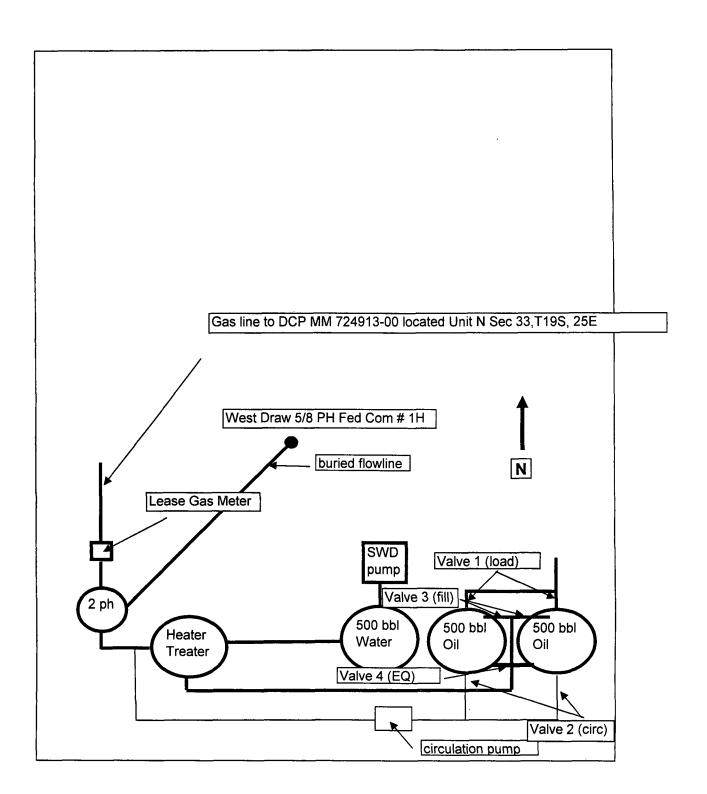
Site Facil	ity Diagram	-		
Location of Site Security Plan	701 S Cecil Hobbs, NM 88240			
Operator	Mewbourne Oil Company			
Facility Name & Lease Number	Long Draw 10 Fed Battery/14758			
Facility Location	SW/NW Sec 9, T20S, R25E			
Wells in Fa	acility & API			
Long Draw "10" C Fed #1	30-015-36631			
Long Draw "10" D Fed #1	30-015-37251			
Long Draw "10" E Fed #1	30-015-36879			
Oil sales done tank gauge to tank truck				
Seal Requirements as follows:	Sealed Closed	Open		
OT Sales phase	2,3,4	1		
OT Production phase	1,2	3,4		





Site Facility Diagram				
Location of Site Security Plan	701 S Cecil Hobbs, NM 88240			
Operator	Mewbourne Oil Company			
Facility Name & Lease Number	Quick Draw 14 Fed Battery/114959			
Facility Location	SW/NW Sec 14, T20S, R25E			
Wells in Facility & API				
Quick Draw "14" E Fed #1	30-015-36534			
Quick Draw "14" L Fed #1	30-015-36661			
Oil sales done tank gauge to tank truck				
Seal Requirements as follows:	Sealed Closed	Open		
OT Sales phase	2,3,4	1		
OT Production phase	1,2	3,4		





Site Facil	ity Diagram		
Location of Site Security Plan	701 S Cecil Hobbs, NM 88240		
Operator	Mewbourne Oil Company		
Facility Name & Lease Number	West Draw 5/8 Fed Battery/6031		
Facility Location	SE/SE Sec 5, T20S, R25E		
Wells in Fa	acility & API		
West Draw 5/8 PH Fed #1H	30-015-38674		
Oil sales done tank	gauge to tank truck		
Seal Requirements as follows:	Sealed Closed	Open	
OT Sales phase	2,3,4	1	
OT Production phase	1,2	3,4	

MEWBOURNE OIL COMPANY

500 W. TEXAS, SUITE 1020 MIDLAND, TEXAS 79701

> (432) 682-3715 FAX (432) 685-4170

July 7, 2011

Via Certified Mail-Return Receipt No. 7009-2250-0000-0618-3810

Wray J. and Nina Shildneck P.O. Box 111 Faywood, New Mexico 88034

Re:

Application for Surface Commingling

Yeso Field

Section 4, 5, 8, 9, 10, 14, 15 and 21 Township 20 South, Range 25 East Eddy County, New Mexico

Dear Mr. and Mrs. Shildneck:

Mewbourne Oil Company (Mewbourne) has filed an application with the New Mexico Oil Conservation Division (Division) seeking authorization to surface commingle natural gas production from the following facilities:

West Draw 5/8 PH Federal Battery (1 well)
Long Draw 4 I Federal Battery (3 wells)
Long Draw 9 H Federal Battery (3 wells)
Gunsmoke 9 Federal Battery (2 wells)
Limousine 15 Federal Battery (2 wells)
Long Draw 10 Federal Battery (3 wells)
Quick Draw 14 Federal Battery (2 wells)
Pine Box 21 CN Federal Battery (1 Well)

to a common sales point located in Unit (N) Section 33, T19S, R25E, Eddy County, New Mexico.

Mewbourne will have allocation gas meters on each of these batteries prior to it being commingled into the common line and sales point. The allocation meters will be on every one of the batteries and will be kept in good working condition capable of allocating natural gas production back to a single sales point.

This commingle application is for the natural gas phase only and will not affect the oil phase.

The reason for this commingle application is to place all wells that include Federal minerals to a common sales point. The Bureau of Land Management (BLM) is not approving surface commingle applications between Federal and Fee or Federal and State leases. The BLM has stated that they are now revoking prior surface commingling orders of this type. Mewbourne will place all Fee leases in the above captioned area into a separate master meter and all Federal leases into one meter.

Yeso Field Surface Commingling Application July 7, 2011 Page 2 of 2

If you object to the application, you must notify the Division in writing no later than 20 days from the date of this letter (the Division's address is 1220 South St. Francis Drive, Santa Fe, New Mexico 87505). Failure to object will preclude you from contesting this matter later.

Should you have any questions regarding the above, please email me at cmitchell@mewbourne.com or call me at (432) 682-3715.

Sincerely,

MEWBOURNE OIL COMPANY

Corey Mitchell
Corey Mitchell

Landman

Working Interest Owners, Royalty Owners, and Overriding Royalty Owners:

A. Elaine Needham 1405 West Washington Artesia, NM 88210

Alan G. Needham 60 West Jackson Road Artesia, NM 88210

Alice A. Dupes 2015 Stratford Road SE Decatur, AL 35601

Alliance Income Fund Limited Partnership P.O. Box 670249 Dallas, Texas 75367-0249

A.R. Meriovsky 10306 Vicksburg Avenue Lubbock, Texas 79424

AriesOne, LP 1301 McKinney, Suite 3350 Houston, Texas 77010

B & L Oil Company 2341 Bobwhite Odessa, Texas 79761 Attn: Mr. Burl Reynolds

Barbara Daniel 2504 W. Hillmont Odessa, Texas 79764

Barbara Kay Scott 11827 153rd Street Ct. E Puyallup, WA 98374-9730

Barbara B. Shelton 11 Oak Place Cedar Crest, NM 87008-9438

Bay Island Resources, LLC P.O. Box 2700 Midland, Texas 79702-2700 Attn: Mr. Sheldon L. Smith Ben Richard Green Estate c/o Anne Green 1202 Beloit Drive Roswell, NM 88201

Beth Boyd Ward P.O. Box 490 Bosque, NM 87006

Bette A. Lindgren W328 54340 Spring Ridge Lane Waukesha, WI 53189

Billy Joe Green 4514 S.W. 169 Pl. Ocala, Florida 34473

Billy R. Needham 9756 Blazing Star La Porte, Texas 77571

Black Stone Natural Resources IV-B, LP 1001 Fannin, Suite 2020 Houston, Texas 77002 Attn: Mr. Ryan Van Winkle

Bobbie N. Brock 1180 W. Bluff Road Orange, Texas 77632

Bobby M. Gleason P.O. Box 53873 Lubbock, Texas 79453

Boling Enterprises, Ltd. P.O. Box 1514 Roswell, New Mexico 88202-1514

Brooks Oil and Gas Interests, Ltd. P.O. Box 23314 Santa Fe, New Mexico 87502 Attn: Mr. David K. Brooks

Burton P. Crain 18126 Cerca Piedra San Antonio, Texas 78259 Cal-Mon Oil Company 500 West Texas Ave, Suite 1200 Midland, Texas 79701-4203

Carmex, Inc P.O. Box 1718 Carlsbad, NM 88221-1718

Carolyn Louise Plummer 1650 Oak Ridge Drive Corinth, Texas 76210

Castello Enterprises, Inc. P.O. Box 8426 Midland, Texas 79708 Attn: Joel S. Castello

Cathy Jones P.O. Box 562 Ruidoso Downs, NM 88346-0562

C.H. Chambers Estate 2425 Spyglass Hill Ct. Abilene, Texas 79606

Challenger Crude, Inc. Building 8, Suite 110 3300 North A Street Midland, Texas 79705-5421

Charlene Crook 464 North 26th Artesia, NM 88210

Charles H. Coll; et al P.O. Box 1818 Roswell, New Mexico 88202-1818

Chesapeake Exploration, LLC 6100 N. Western Avenue Oklahoma City, Oklahoma 73118 Attn: Teresa Long

Chevron Midcontinent, LP 1400 Smith Street Houston, Texas 77002 Attn: Permian Basin Land Department

Cimarron Exploration Company P.O. Box 1592 Roswell, NM 88202-1592 Clay Thornton 1700 Cedar Creek Springs Road, Apt No. 1603 Dallas, Texas 75202

C Mark Wheeler 24 Smith Road, Suite 405 Midland, Texas 79705

Colkelan Corporation 6120 Padre Ct., NE Albuquerque, New Mexico 87111 Attn: Ms. Reta Jones

Courtney P. Holstun, Jr. and Pauline Holstun, Trustees of the Living Trust of Courtney P. Holstun and Pauline Holstun u/t/a dated 9-24-1992 610 South Atkinson Roswell, NM 88203

C.W. Paine Company 969 Prairie Grove Rd. Valley View, Texas 76272

Cynthia Wilson 4601 Mirador Drive Austin, Texas 78735

D' Aun Owen, Individually and as Heir of the Estate of Malcolm G. Garrett 4718 Mill Creek Road Dallas, Texas 75244

D2 Resource, LLC P.O. Box 10187 Midland, Texas 79702 Attn: Mr. Dale Douglas

D2 Royalties, LLC P.O. Box 10187 Midland, Texas 79702 Attn: Mr. Dale Douglas

David T. Holt P.O. Box 680997 Franklin, TN 37068-0997 Dennis D. Corkran P.O. Box 1586 Ignacio, CO 81137

Debco, LLC P.O. Box 608 Roswell, New Mexico 88202-0688

Devon Energy Production Company, LP 20 North Broadway, Suite 1500 Oklahoma City, Oklahoma 73102 Attn: Mr. Ken Gray

Donald E. Fanning and Sons, Inc. 106 Aaron Drive Artesia, NM 88210

Donna Baca 300 North Ellis Street, Space #5 Lake Elsinore, CA 92530

Dorothy Collins 825 E. Llano Drive Hobbs, NM 88240

Douglas C. Koch P.O. Box 540244 Houston, Texas 77254-0244

Douglas Oil & Gas, L.P. P.O. Box 10187 Midland, Texas 79702 Attn: Mr. Dale Douglas

Doyle Province 5230 Mountain Villa Grove Colorado Springs, CO 80917

Elizabeth A. Clark 1617 Thomason Road Carlsbad, New Mexico 88220

Elizabeth S. Ferguson Blanek c/o Stringer Oil and Gas Company P.O. Box 3037 San Angelo, Texas 76902

Elizabeth S. Ferguson c/o Stringer Oil and Gas Company P.O. Box 3037 San Angelo, Texas 76902 Ellen Wayles Terry 5308 7th Avenue South Birmingham, AL 35212

Endeavor Energy Resources, LP 110 North Marienfeld Street, Suite 200 Midland, Texas 79701-4412

Evelyn Bond Gaudin 400 Magazine Street, Ste. 300 New Orleans, LA 70130-2437

Estate of Milton F. Kent c/o S.R. Bengston 10820 SW 74 Court Miami, FL 33156

Explorers Petroleum Corp. P.O. Box 1933 Roswell, New Mexico 88202-1933 Attn: Melissa Randle

F & J Energy Partners, Ltd. 420 Throckmorton Street, Ste. 630 Fort Worth, Texas 76102

Fasken Land and Minerals, Ltd. 303 W. Wall, Ste. 1800 Midland, Texas 79701 Attn: Mrs. Linda Hicks

Flynt Chancellor P.O. Box 1821 Midland, Texas 79702-1821

Frances G. Wallace 202 Ridgelawn Drive Athens, AL 35613-2018

Fred M. Allison, III c/o George A. Karahal 12001 N. Central Expway., Suite 500 Dallas, Texas 75243-3794

Fred S. Reynold & Associates 420 Throckmorton Street, Ste. 630 Fort Worth, Texas 76102

G.D. Ramsey, Jr P.O. Box 87 Grants, NM 87020 Gene F. Lang & Co. 6995 S. Chapparal Circle W. Centennial, CO 80016-2109

George Grosh, Jr. P.O. Box 113 Meeteetse, WY 82433

George N. Needham 4934 Meadowplace La Porte, Texas 77571

Georgia Needham c/o Lewis R. Needham 8345 Cherokee Road Lake Arthur, New Mexico 88253

Gloria Woods 1519 Bleistein Cody, WY 82414

Good Earth Minerals, LLC c/o Deborah L. Goluska P.O. Box 1090 Roswell, New Mexico 88202-1090

Gunsight Limited Partnership P.O. Box 1973 Roswell, New Mexico 88202-1973 Attn: Mr. Robert Armstrong

Harold N. Lovvorn, Jr. 301 E. Washington Street Athens, AL 35611-2653

Harold Parrish 2106 Richey Artesia, New Mexico 88210

Harvard Petroleum Company, LLC and Harvard Energy Partners, LP P.O. Box 936 Roswell, New Mexico 88202-0936

Hawkins Exploration, Inc. 200 N. Loraine Street, Ste. 1350 Midland, Texas 79701 Attn: Mark T. Hawkins Heirs or Devisees of Robert Richard Green, deceased 105 Dolphin Court Aransas Pass, Texas 78336

Helen M. Needham 9756 Blazing Star La Porte, Texas 77571

Harvey E. Yates Company P.O. Box 1933 Roswell, New Mexico 88202-1933 Attn: Melissa Randle

Hanley Petroleum, Inc. 415 W. Wall Street, Ste. 1500 Midland, Texas 79701 Attn: Brett K. Bracken

Heather W. Echols 6003 Meadowview Lane Midland, Texas 79707-1660

Henry E. Terpening 3612 East Castleberry Road Artesia, NM 88210-9731

Home Federal Bank, Trustee of the Nicholas Brandon San Miguel Special Needs Trust dated 3/3/2010 515 Market Street, Suite 500 Knoxville, TN 37902-2145

Jacqueline M. Emmett, Trustee for Alisha Emmett King 22 Pinehurst Street Abilene, Texas 79606-5121

James E. Geitgey, Trustee of the MYJA Trust P.O. Box 51451 Midland, Texas 79710-1451

James H. Yates, Inc P.O. Box 189 Roswell, New Mexico 88202 Attn: Carolyn B. Yates Janet Hanson, Individually and as Executrix of the Estate of Eric K. Hanson, Deceased 2300 North "L" Street Midland, Texas 79705

Janet Elizabeth Vogt 13404 Piedra Grande Place NE Albuquerque, NM 87111

Jayhawk Oil & Gas Corporation 4319 Valley Drive Midland, Texas 79707

Jeffrey Caswell Neal 1311 Doepp Drive Carlsbad, NM 88220

Jerry Elger P.O. Box 2623 Midland, Texas 79702-2623

Jerry L. Needham 641 North 13th Lake Arthur, NM 88253

Judith Gene Hanttula 704 Riverside Drive Carlsbad, NM 88220

June J. Howard 1607 Mountain Shadow Carlsbad, New Mexico 88220

Joseph T. Ingram 10204 Falconbridge Drive Richmond, Virginia 23233-3830

Jo Ann Allen 200 Twin Mountain Rd., Apt. 3-A Wimberley, Texas 78676

John Donald Clayton P.O. Box 3183 Carlsbad, NM 88221

John P. Cavaroc 400 Magazine Street, Ste. 300 New Orleans, LA 70130-2437 Jon F. Coll, II 7335 Walla Walla San Antonio, Texas 78250-5242

Katherine Stuart Terry 5308 7th Avenue South Birmingham, AL 35212

Keith Williams 2015 Coleman Court Midland, Texas 79705

Kenneth L. Jones 21949 N. 261st Ave. Buckeye, AZ 85398

Kaiser-Francis Oil Company 6733 South Yale Avenue Tulsa, Oklahoma 74136 Attn: Mr. Wayne Fields

Kirby Minerals P.O. Box 268947 Oklahoma City, OK 73125

Lamar B. Roemer 35 North Wynden Drive Houston, Texas 77056

Langdale Corporation P.O. Box 3189 Palos Verdes, CA 90274-3189 Attn: Mr. Ian Hunter

Larry Neil Clark 28 County Road 3581 Flora Vista, NM 87415

Lee West Monroe P.O. Box 1168 Blanket, Texas 76432-1168

Leon Jay Clayton, Jr. 459 West Balsam Drive Chandler, AZ 85248

Leslea Ingram Cole 6336 N. Oracle Road, Ste. 326-331 Tucson, Arizona 85704 LHAH Properties, LLC 415 W. Wall Street, Ste. 1500 Midland, Texas 79701 Attn: W.L. Hanley, Jr.

Linn Operating, Inc. P.O. Box 671587 Dallas, Texas 75287-1587

Lonesome Oil, LLC P.O. Box 50880 Midland, Texas 79710 Attn: Kevin Hammit

Louis Berney 1797 15th Avenue Star Prairie, Wisconsin 54026

L R Energy, Inc. 8150 N. Central Exp., Suite 1605 Dallas, Texas 75206

Marshall & Winston, Inc. P.O. Box 50880 Midland, Texas 79710 Attn: Kevin Hammit

Marguerite E. Boyd 1011 West Gregory Normal, IL 61761

Mark P. Godsey, Trustee of the Mark P. Godsey Revocable Trust UTA dated 12-22-1994
3701 South Orange Circle
Broken Arrow, OK 74011-1103

Mark D. Wilson 4501 Green Tree Boulevard Midland, Texas 79707-1607

Mary Gene Bloomquist P.O. Box 716 Castle Rock, CO 80104-0716

Mary Lou Wilson 4501 Green Tree Boulevard Midland, Texas 79707-1607 Manta Oil & Gas Corporation 120 W. Virginia Street, Suite 203 McKinney, Texas 75069

Margaret R. Sheldon P.O. Box 404 Kingsland, Texas 78639

Martin Lee Fanning, Jr. P.O. Box 1226 Artesia, NM 88211

Matlock Minerals Ltd. Company c/o Deborah L. Goluska P.O. Box 1090 Roswell, New Mexico 88202-1090

Max W. Coll, III 7625-2 El Centro Boulevard Las Cruces, New Mexico 88012-9313

McCombs Energy, LLC 5599 San Felipe, Ste. 1200 Houston, Texas 77056-2794 Attn: Mr. Ricky Haikin

Melvin Burke 240 S.W. Edgeway Dr., #393 Beaverton, OR 97006

Merit Energy Company 13727 Noel Road, Ste. 500 Dallas, Texas 75240 Attn: Matt Van Eaton

Michael T. Garrett 920 North Main Street Clovis, New Mexico 88101-5931

Michael San Miguel 4020 Vendome Place New Orleans, LA 70125

Milagros de Gloria, Inc. P.O. Box 10886 Midland, Texas 79702

Millicent K. Knight 64 Pomeroy Road Madison, NJ 07940 Minerals Management Service Royalty Management Program P.O. Box 5810 TA Denver, CO 80217-5810

Minnie Cothran 1214 W. Ave. M Lovington, NM 88260

M L Boling Development, LLC P.O. Box 1514 Roswell, New Mexico 88202-1514

W. Bruce Monroe P.O. Box 1168 Blanket, Texas 76432-1168

Nadel and Gussman Capitan, LLC 601 N. Marienfeld, Ste. 508 Midland, Texas 79701 Attn: Ms. Emerald Johnson

Naomi Glynn Needham Fenk 1501 W. James Ave. Artesia, NM 88210-1141

The Nell Blackmar Limited Partnership 2809 Riverside Drive Roswell, New Mexico 88201 Attn: Judy Kay Smith

Nearburg Exploration Company, LLC 3300 North "A" Street, Bldg. 2, Ste. 120 Midland, Texas 79705 Attn: Mr. Russell Wickman

Nestegg Energy Corporation 2308 Sierra Vista Road Artesia, New Mexico 88210

Nina Shildneck P.O. Box 111 Faywood, New Mexico 88034

Nora Agnes Cockrum c/o Charlotte L. Gleghorn 1606 N. 26th Street Artesia, New Mexico 88210 OXY USA WTP, LP P.O. Box 4294 Houston, Texas 77210-4294 Attn: Mr. Justin R. Moore

Paul A. Nalty 400 Magazine Street, Ste. 300 New Orleans, LA 70130-2437

Peggy Sue Scott 315 Pueblo Road Lake Arthur, New Mexico 88253

Phyllis T. Needham Sallee 310 Runyan Avenue Artesia, NM 88210

Phyllis Sims P.O. Box 260884 Lakewood, Colorado 80226

Raymond B. Parman, Jr. C/O Kristen Parman-Bethard 601 W. Mercer Pl #205 Seattle, WA 98119

Rainbow Royalties 8118 East 63rd Street Tulsa, OK 74133

Raptor Partnership, Ltd. 300 Beardsley Lane, Ste. C-204 Austin, Texas 78746

Read & Stevens, Inc. P.O. Box 1518 Roswell, New Mexico 88202-1518

Reynolds Natural Resources, LP 420 Throckmorton Street, Ste. 630 Fort Worth, Texas 76102 Attn: Mr. Fred Reynolds

Richard A. Blackmar 11 Oak Place Cedar Crest, NM 87008-9438

Robert W. Mitchell, III 10114 South 69th East Avenue Tulsa, Oklahoma 74133 Robin Hall P.O. Box 7343 Ruidoso Downs, NM 88346

The Riggs-Mills Limited Partnership P.O. Box 727 Cedaredge, CO 81413-0727

Robert T. McWhorter, Jr. 303 Cain Street NE, Ste. A Decatur, AL 35601

Roger B. McWhorter 215 Grant Street SE Decatur, AL 35601

Roger T. and Holly L. Elliott Family Limited Partnership, LP 4105 Baybrook Drive Midland, Texas 79707

Robert H. Tweedy, III 1508 Woodland Street NE Decatur, AL 35601-5020

Roy G. Barton, Jr., Trustee of the Roy G. Barton, Sr. and Opal Barton Revocable Trust, UTA dated 1-28-1982 1919 N. Turner Hobbs, New Mexico 88240

Rubicon Oil and Gas II, LP 508 West Wall Avenue, Ste. 500 Midland, Texas 79701 Attn: Gary Green

Ruthea, Inc. 590 Cricketfield Court Thousand Oaks, CA 91361 Attn: Mr. Gordon Anderson

Sammy D. Clark 1617 Thomason Road Carlsbad, New Mexico 88220

Scott Wilson 4601 Mirador Drive Austin, Texas 78735 Scott C. McClure 10811 Golden Sunshine Drive Houston, Texas 77064

Sheila Hazel Daniels 233 Lone Tree Boerne, Texas 78006

Skip Garrett, Individually and as Heir of the Estate of Malcolm G. Garrett P.O. Box 781 Clovis, NM 88102

Stephen M. McClure 705 Villawood Lane Coppell, Texas 75019

Solis Energy, LLC P.O. Box 51451 Midland, Texas 79710-1451 Attn: Mr. Jim Geitgey

Solis Resources, Ltd. P.O. Box 51451 Midland, Texas 79710-1451 Attn: Mr. Jim Geitgey

Spiral, Inc P.O. Box 1933 Roswell, New Mexico 88202-1933 Attn: Melissa Randle

Stringer Family Interests c/o Stringer Oil and Gas Company P.O. Box 3037 San Angelo, Texas 76902

Todd M. Wilson 3608 South County Road 1184 Midland, Texas 79706-6468

Talus, Inc. 1200 Walnut Hill Lane, Ste. 1800 Irving, Texas 75038

TBO Oil & Gas, LLC 4505 Mockingbird Midland, Texas 79707 Attn: Mr. Brett K. Bracken Tierra Oil Company P.O. Box 700968 San Antonio, Texas 78270-0968

Tracy P. Clark P.O. Box 52067 Midland, Texas 79710-2067

Trinity Bay Oil & Gas, Inc. 5219 City Bank Parkway, Suite 270 Lubbock, Texas 79407 Attn: L. Chuck Sammons

Voyager Gas Corporation 6630 Cypresswood Drive, Suite 200 Spring, Texas 77379

Wayne A. Bissett P.O. Box 2101 Midland, Texas 79702

Wells Fargo Bank, NA
Co-Trustee of the Peter Coe Mitchell
Irrevocable 1996 Trust
P.O. Box 1959
Midland, Texas 79702
Attn: Charles N. Wallace, Jr.

Vallee J. Galloway 2605 Westernway Carlsbad, NM 88220

Virginia Garth Terry 5308 7th Avenue South Birmingham, AL 35212

Virginia R. Fort 4312 S. 31st Street, Apt. #42 Temple, Texas 76502 Virginia Smith

Walter E. Thayer, Attorney-in-Fact for Annabelle Jones Thayer 1313 W. Riverside Drive Carlsbad, New Mexico 88220-4032

W. Jean Jones 401 Cimarron Trail Carlsbad, NM 88220-6607 W.H. Mitchell, Jr. and First National Bank of Florence, AL, Co-Trustees u/w/o Armene T. Gilbert P.O. Box 758 Florence, AL 35631-0758

William S. Allison 10 East Independence Shawnee, OK 74801

Wills Royalty, Inc. P.O. Box 1658 Carlsbad, NM 88221-1658

Winston S. Garth, Jr. P.O. Box 791 Athens, AL 35611-0791

Witty Garth Gish P.O. Box 791 Athens, AL 35611-0791

Winston Garth Lovvorn 301 E. Washington Street Athens, AL 35611-2653

Wray J. and Nina Shildneck P.O. Box 111 Faywood, New Mexico 88034

W.W. Browning, Jr. 8080 N. Central Expway., Ste. 780B Dallas, Texas 75206

Yates Petroleum Corporation 105 South 4th Street Artesia, New Mexico 88210 Attn: Chuck Moran

Jones, William V., EMNRD

From: Jones, William V., EMNRD

Sent: Wednesday, August 17, 2011 11:55 AM

To: Robin Terrell

Cc: Gray, Darold, EMNRD; Kautz, Paul, EMNRD; Romero, Kimberly V, EMNRD;

'Wesley_Ingram@blm.gov'; Ezeanyim, Richard, EMNRD

Subject: Surface Lease Commingle Application from Mewbourne Oil Company; T20S R25E Eddy

County N. SEVEN RIVERS; GLORIETA-YESO POOL (97565)

Failed: 8/17/2011 11:55 AM

Tracking: Recipient Delivery

Robin Terrell

Gray, Darold, EMNRD Kautz, Paul, EMNRD

Romero, Kimberly V, EMNRD

'Wesley_Ingram@blm.gov' Ezeanyim, Richard, EMNRD

:Wesley_Ingram@blm.gov

Hello Mr. Terrell,

Am processing this application for surface lease commingling and noticed that several of these wells are still classified as Cemetary; Yeso Pool. I looked at each of these and it appears they actually should be in the N. Seven Rivers; Glorieta-Yeso Pool.

	,					,			
Well_Nm	Well_No	API	PoolNo	Pool_Nm_	DU_Desc	Du_Acres	Bhspot	BH_Sec	Wh_FtNS
LONG DRAW 9H FEDERAL	001	3001537200	11795	CEMETARY;YESO	Н	40	Н	9	2310
LONG DRAW 4 FEDERAL	001	3001537202	11795	CEMETARY;YESO	ı	40	ı	4	1650
LONG DRAW 10 D FEDERAL	001	3001537251	11795	CEMETARY;YESO	D .	40	D	10	810
LONG DRAW 9 A FEDERAL	001	3001537470	11795	CEMETARY;YESO	Α	40	Α	9	875
GUNSMOKE 9 EF FEDERAL COM	001H	3001537685	11795	CEMETARY;YESO	EF	, 80	E	9	2290
LIMOUSINE 15 CD FEDERAL COM	001	3001537818	11795	CEMETARY;YESO.	CD	80	D	15	990
GUNSMOKE 9 CD FEDERAL COM	001H	3001538239	11795	CEMETARY;YESO	CD	80	D	9	990

Would you please file a new C-102 form for each well showing the corrected Pool and send me a copy of each C-102 - for only the wells shown above?

I can then release this permit.

Our geologists are the Pool meisters, so if I am incorrect on any of these, the new district geologist in Artesia or Paul Kautz will let you know.

Thank You,

William V Jones, P.E.
Engineering, Oil Conservation Division
1220 South St. Francis Drive, Santa Fe, NM 87505
Tel 505.476.3448 ~ Fax 505.476.3462



MEWBOURNE OIL COMPANY

701 S. CECIL PO BOX 5270 HOBBS, NM 88240 (575) 393-5905 (575) 397-6252 FAX

August 18, 2011

WILLIAM V JONES, PE ENGINEERING, OIL CONSERVATION DIVISION 1220 SOUTH STREET, FRANCIS DRIVE SANTA FE. NM 87505

SANTA FE, NM 87505

Mr Williams,

Please find enclosed the corrected C-102's showing the correct pool name.

Thank you,

Jackie Lathan

Mewbourne Oil Company

Hobbs Regulatory

575-393-5905

ilathan@mewbourne.com

REDEWED OCL

DISTRICT 1 1625 N. French Dr., Hobbs, NM 88240 DISTRICT II 1301 W. Grand Avenue, Artesia, NM 88210

State of New Mexico Energy, Minerals and Natural Resources Department

Form C-102 Revised October 12, 2005

Submit to Appropriate District Office

BASIN SURVEYS

State Lease - 4 Copies Fee Lease - 3 Copies

DISTRICT III

1000 Rio Brazos Rd., Aztec, NM 87410

OIL CONSERVATION DIVISION 1220 South St. Francis Dr. Santa Fe. New Mexico 87505

DISTRICT IV	,,	-		San	ta Fe, New	Mexico 87505		£	
220 S. St. Francis D	r., Santa Fe, I	N≱ 87505	WELL LO	CATION	AND ACRI	EAGE DEDICATI	ON PLAT	□ AMENDED	REPORT
API	Number			Pool Code			Pool Name		
30-01		1200		1565	N. 9	Seven River		1=-VESC	
Property (Code				Property N	ame	<u>, </u>	Well No	mber
377 F	>9			L	ONG DRAW	"9H" Federa	J	7	
OGRID No					Operator N			Eleva	
147	44			MEWB	OURNE OIL	COMPANY		34,50	<u> </u>
•					Surface Lo	ocation			
UL or lot No.	Section	Township	Range	Lot Idn	Feet from the	· ' · · · · · · · · · · · · · · · · · ·	Feet from the	East/West-line	County
Н	9	20 S	25 E		2310	NORTH	360	EAST	EDDY
			Bottom	Hole Loc	eation If Dif	ferent From Sur	face		
UL or lot No.	Section	Township	Range	Lot Idn	Feet from the	North/South line	Feet from the	East/West line	County
Dedicated Acres	Joint o	r Infill	Consolidation	Code Or	der No.				
NO ALLO	WABLE W					UNTIL ALL INTER N APPROVED BY		EEN CONSOLIDA	TED
	; 			 		-2310	I hereby ce contained herei the best of my this organizatio interest or unle land including location pursua of such a mine a voluntary poc	OR CERTIFICAT rtify that the inform n is true and compil knowledge and belief n either owns a work ased mineral interest the proposed bottom in nt to a contract with ral or working intere- ting agreement or a ing order heretofore of	ation ete to end that ing in the ole an owner it, or to
		,		Lat - N	E LOCATION 32°35'19.38" 104°28'54.99"		Sidnature	<i>P</i> gther	8/17/11 Date

on this plat was plotted from field notes of actual surveys made by me or under my supervison and that the same is true and correct to the best of my belief. Date Sur Signatu Profess eyor Certificate No. 7977

DISTRICT I 1625 N. French Dr., Hobbs, NM 68240 DISTRICT II

State of New Mexico Energy, Minerals and Natural Resources Department Form C-102 Revised October 12, 2005

Submit to Appropriate District Office

State Lease - 4 Copies Fee Lease - 3 Copies

1301 W. Grand Avenue, Artesia, NM 88210 DISTRICT III 1000 Rto Brazos Rd., Aztec, NM 87410

OIL CONSERVATION DIVISION
1220 South St. Francis Dr.
Santa Fe, New Mexico 87505

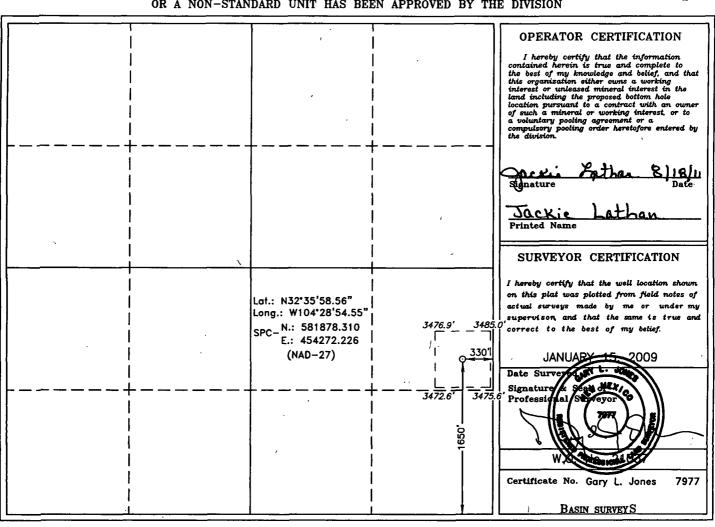
DISTRICT IV
1220 S. St. Francis Dr., Santa Fe, NM 87505

WELL LOCATION AND ACREAGE DEDICATION PLAT

□ AMENDED REPORT

API	Number			Pool Code			Pool Name			
30-01	5 - 3	202	975	97565 N. Seven Rivers; Glorieta-Ye						
Property					Property Nan	ne	Well Number			
377	71			_L	ONG DRAW	"4 1" Fede	ral	1		
	OGRID No. Op							Eleva	tion	
147 44 MEWBOURN					OURNE OIL	COMPANY		347	5'	
	Surface Location									
UL or lot No.	Section	Township	Range	Lot Idn	Feet from the	North/South line	Feet from the	East/West line	County	
<u> </u>	4	20 S	25 E		1650	SOUTH	330	EAST	EDDY	
			Bottom	Hole Loc	ation If Diffe	erent From Sur	face			
UL or lot No.	Section	Township	Range	Lot Idn	Feet from the	North/South line	Feet from the	East/West line	County	
Dedicated Acre	s Joint o	r Infill Co	nsolidation	Code Ord	der No.	1		<u> </u>		

NO ALLOWABLE WILL BE ASSIGNED TO THIS COMPLETION UNTIL ALL INTERESTS HAVE BEEN CONSOLIDATED OR A NON-STANDARD UNIT HAS BEEN APPROVED BY THE DIVISION



DISTRICT I 1625 N. French Dr., Hobbs, NM 68240 DISTRICT II 1301 W. Grand Avenue, Artesia, NM 88210

DISTRICT III

State of New Mexico
Energy, Minerals and Natural Resources Department

Form C-102 Revised October 12, 2005

Submit to Appropriate District Office

Certificate No. Gary L. Jones

BASIN SURVEYS

7977

State Lease - 4 Copies Fee Lease - 3 Copies

OIL CONSERVATION DIVISION

1220 South St. Francis Dr. Santa Fe, New Mexico 87505

1000 Rio Brazos Rd., Aztec, NM 87410
DISTRICT IV

220 S. St. Francis I	Or., Santa Fe, 1	NM 87505	WELL LO	CATIO	N AND A	CRE	AGE DEDICATI	ON PLAT	□ AMENDEI	REPORT
_	Number			Pool Code	i i		_	Pool Name		
30-015		<u>51</u>	975	65				ers: 6lor	<u>ieta-Yesa</u>	
Property		1		V	-	rty Nar			Well N	umber
3780			,		LONG DF			<u> </u>	1	
14774	о. Ч			MEW	-	tor Nar OIL	ECOMPANY		Eleve 344	tion 4
			,		Surfac	e Loc	ation			
UL or lot No.	Section -	Township	Range	Lot Idn	Feet from	n the	North/South line	Feet from the	East/West line	County
D	10	20 S	25 E		810	0	NORTH	790	WEST	(EDD
	·	<u> </u>	Bottom	Hole L	ocation If	Diff	erent From Sur	face		.l.,
UL or lot No:	Section	Township	Range	Lot Idn	Feet from		North/South line	Feet from the	East/West line	County
	 	1		1			,	!		
Dedicated Acre	s Joint o	r Infill C	consolidation	Code	Order No.					
	OWABLE W						UNTIL ALL INTER APPROVED BY		EEN CONSOLID	ATED
790 - 790 -	3442.0'	Lat — N Lona — W 1	LOCATION 32*35*34.34" 104*28*41.50" 579428.740 455384.903 –27)	 — —		 -		I hereby ce contained here the best of my this organization interest or unle land including location pursua of such a mine a voluntary poc	OR CERTIFICA' rtify that the infort in is true and comp knowledge and belie; n either owns a wor- lased mineral interes the proposed bottom nt to a contract with ral or working inter- lting agreement or a ting order heretofore	nation lete to lete to and that king in the hole an owner est, or to
	· 		·	 		 	, '	Signature Signature Printed Nam	Sathan Lathan	Blis Date
· 	-		· — — -	+ 		- -	_ 	I hereby certify on this plat we actual surveys supervison an	that the well locat as plotted from field made by me or d that the same is e best of my belie	ion shown I notes of under my true and
_	 	. _		 		; - + -		Date Surveye Signature & Professional	e al of	

DISTRICT I 1625 N. French Dr., Hobbs, NM 88240 DISTRICT II 1301 W. Grand Avenue, Artesia, NM 88210

DISTRICT III

State of New Mexico Energy, Minerals and Natural Resources Department

Form C-102 Revised October 12, 2005

Submit to Appropriate District Office

State Lease - 4 Copies Fee Lease - 3 Copies

OIL CONSERVATION DIVISION 1000 Rio Brazos Rd., Aztec, NM 87410

1220 South St. Francis Dr. Santa Fe, New Mexico 87505

☐ AMENDED REPORT

DISTRICT IV 1220 S. St. Francis Dr., Santa Fe, NM 87505

WELL LOCATION AND ACREAGE DEDICATION PLAT

30-015 37	470 97565 1	V. Seven Rivers: 61	
Property Code	Propert LONG DRAW "	y Name	Well Number
0GRID No. 14744	Operato MEWBOURNE	or Name OIL COMPANY	Elevation 3450'

Surface Location

UL or lot No.	Section	Township	Range	Lot Idn	Feet from the	North/South line	Feet from the	East/West line	County
A /	9	20 S	25 E		875	NORTH	330	EAST	EDDY

Bottom Hole Location If Different From Surface

UL or lot No.	Section	Township	Range	Lot Idn	Feet from the	North/South line	Feet from the	East/West line	County
Dedicated Acres	Joint o	r Infill Co	nsolidation (Code Ore	ier No.				
40	,								

NO ALLOWABLE WILL BE ASSIGNED TO THIS COMPLETION UNTIL ALL INTERESTS HAVE BEEN CONSOLIDATED OR A NON-STANDARD UNIT HAS BEEN APPROVED BY THE DIVISION

	OR A NON-SIAN	DARD UNIT HAS BE	3457.2'.8	OPERATOR CERTIFICATION I hereby certify that the information contained herein is true and complete to
 	- 	 		the best of my knowledge and belief, and that this organization either owns a working interest or unleased mineral interest in the land including the proposed bottom hole location pursuant to a contract with an owner of such a mineral or working interest, or to a voluntary pooling agreement or a compulsory pooling order heretofore entered by the division.
			SURFACE LOCATION Lat - N 32'35'33.58" Long - W 104'28'54.60" NMSPCE - N 579353.760 E 454264.183 (NAD-27)	Sanature Lathan Blight, Sanature Lathan Printed Name
 	- — — — — -		i +	SURVEYOR CERTIFICATION
			 	I hereby certify that the well location shown on this plat was plotted from field notes of actual surveys made by me or under my supervison and that the same is true and correct to the best of my belief.
	 	 	 	Date Surveyed MEX Co Professional Surveyor
		•	 	Certificate No. Cary Jones 7977
			<u> </u>	Basin surveyS

DISTRICT 1 1625 N. French Dr., Hobbs, NM 88240 DISTRICT II 1301 W. Grand Avenue, Artesia, NM 88210

DISTRICT IV

State of New Mexico Energy, Minerals and Natural Resources Department

Form C-102 Revised October 15, 2009

Submit one copy to appropriate District Office

DISTRICT III 1000 Rio Brazos Rd., Aztec, NM 87410

1220 S. St. Francis Dr., Santa Fe, NM 87505

1220 South St. Francis Dr.

OIL CONSERVATION DIVISION Santa Fe, New Mexico 87505

☐ AMENDED REPORT

	WELL LOCATION AND	ACREAGE DEDICATION PI	LAT AMENDED REPORT
API Number	Pool Code	Poc	ol Name
30-015-	97565	N. Seven Rivers:	Glorieta - Yeso
Property Code	Prop	erty Name	Well Number
38082	GUNSMOKE "9"	EF FEDERAL COM	1H
OGRID No.	Oper	ator Name	Elevation
14744	MEWBOURNE	OIL COMPANY	3462'


UL or lot No. Section Township Range Lot. Idn Feet from the North/South line Feet from the East/West line County 9 20 S 25 E 2290 **NORTH** 2310 **EAST EDDY** G

Surface Location

Bottom Hole Location If Different From Surface Lot Idn | Feet from the | North South line | Feet from the

E E	q	20 S	.	25E	Lot Idn	2240	North	333	West	Eddy
Dedicated Act	es Joint o	or Infill	Cons	solidation (Code Or	der No.				

NO ALLOWABLE WILL BE ASSIGNED TO THIS COMPLETION UNTIL ALL INTERESTS HAVE BEEN CONSOLIDATED OR A NON-STANDARD UNIT HAS BEEN APPROVED BY THE DIVISION



DISTRICT I 1625 N. French Dr., Hobbs, NM 88240 DISTRICT II

State of New Mexico Energy, Minerals and Natural Resources Department

Form C-102 Revised October 15, 2009

Submit one copy to appropriate
District Office

DISTRICT III 1000 Rio Brazos Rd., Aztec, NM 87410

DISTRICT IV 1220 S. St. Francis Dr., Santa Fe, NM 87505 OIL CONSERVATION DIVISION

1220 South St. Francis Dr.

Santa Fe, New Mexico 87505

WELL LOCATION AND ACREAGE DEDICATION PLAT

		HONERGE DEDICATION		
API Number	Pool Code	P	ool Name	
30-015-3	7818 97565	N. Seven Rivers	· Glori	eta-Yeso
Property Code		pperty Name	, –	Well Number
38155	LIMOUSINE "15	" CD FEDERAL COM	~	1H
OGRID No.	Оре	erator Name		Elevation
14744	MEWBOURN	E OIL COMPANY		3409'

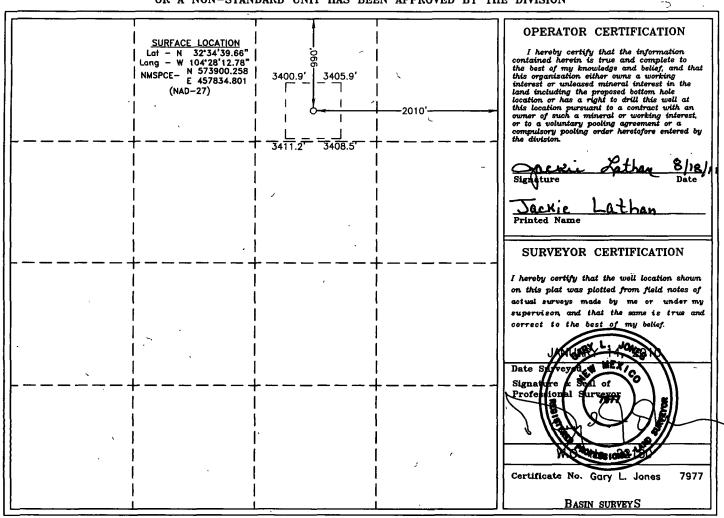
Surface Location

UL or lot No.	Section	Township	Range	Lot Idn	Feet from the	North/South line	Feet from the	East/West line	County
В	15	20 S	25 E		990	NORTH	2010	EAST	EDDY

Bottom Hole Location If Different From Surface

UL or lot No.	Section	Township	Range	Lot Idn	Feet from the	North/South line	Feet from the	East/West line	County
D	15	205	25E		969	North	343	West	Edoly
Dedicated Acres Join		r Infill Co	nsolidation	Code Or	der No.		,	-	

NO ALLOWABLE WILL BE ASSIGNED TO THIS COMPLETION UNTIL ALL INTERESTS HAVE BEEN CONSOLIDATED OR A NON-STANDARD UNIT HAS BEEN APPROVED BY THE DIVISION



DISTRICT I
1625 N. French Dr., Hobbs, NM 88240
DISTRICT II
1301 W. Grand Avenue, Artesia, NM 88210

DISTRICT III

State of New Mexico Energy, Minerals and Natural Resources Department

Form C-102 Revised October 15, 2009

Submit one copy to appropriate
District Office

OIL CONSERVATION DIVISION

1220 South St. Francis Dr. Santa Fe, New Mexico 87505

1000 Rio Brazos Rd., Aztec, NM 87410 DISTRICT IV 1220 S. St. Francis Dr., Santa Fe, NM 87605

☐ AMENDED REPORT

WELL LOCATION AND ACREAGE DEDICATION PLAT API Number Pool Code 1565 <u> 30-015-38239</u> Property Code Property Name Vell Number 38349 GUNSMOKE "9" CD FEDERAL 1H OGRID No. Operator Name Elevation 4744 3478' MEWBOURNE OIL COMPANY

Surface Location

UL or lot No.	Section	Township	Range	Lot Idn	Feet from the	North/South line	Feet from the	East/West line	County
В	9	20 S	25 E		990	NORTH	2310	EAST .	EDDY

Bottom Hole Location If Different From Surface

UL or lot No.	Section	Townsh	ship Range		Lot Idn	Feet from the	North/South line	Feet from the	East/West line	County
\mathcal{D}	9	20	s	25 E		943	North	332	West	Eddy
Dedicated Acres Joint or Infill			Co	nsolidation (Code	Order No.				ī
80	,									

NO ALLOWABLE WILL BE ASSIGNED TO THIS COMPLETION UNTIL ALL INTERESTS HAVE BEEN CONSOLIDATED OR A NON-STANDARD UNIT HAS BEEN APPROVED BY THE DIVISION

