DATE 1 20.17

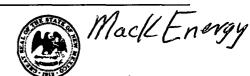
SUSPENSE

ENGINEER

ABOVE THIS LINE FOR DIVISION USE ONLY

NEW MEXICO OIL CONSERVATION DIVISION - Engineering Bureau -

1220 South St. Francis Drive, Santa Fe, NM 87505



ADMINISTRATIVE A	PPLICATION CHECKLIST 30	-025-40339
THIS CHECKLIST IS MANDATORY FOR ALL ADMINISTRATIVE A		, (
[PC-Pool Commingling] [OLS - Off-Le [WFX-Waterflood Expansion] [P [SWD-Salt Water Disposal	dard Proration Unit] [SD-Simultaneous Dedica se Commingling] [PLC-Pool/Lease Comming ease Storage] [OLM-Off-Lease Measurement PMX-Pressure Maintenance Expansion] I] [IPI-Injection Pressure Increase] ertification] [PPR-Positive Production Respo	ling]]
1] TYPE OF APPLICATION - Check Those When [A] Location - Spacing Unit - Simular NSL NSP St	ultaneous Dedication	
Check One Only for [B] or [C] [B] Commingling - Storage - Meas DHC CTB P	surement LC PC OLS OLM A	-30-175-32E
	Increase - Enhanced Oil Recovery	Lea
[D] Other: Specify	· · · · · · · · · · · · · · · · · · ·	
21 NOTIFICATION REQUIRED TO: - Check 7 [A] Working, Royalty or Over	Those Which Apply, or ☐ Does Not Apply riding Royalty Interest Owners	
[B] Offset Operators, Leaseho	lders or Surface Owner	
[C] Application is One Which	Requires Published Legal Notice	
	rrent Approval by BLM or SLO nissioner of Public Lands, State Land Office	
[E] For all of the above, Proof	of Notification or Publication is Attached, and	/or,
[F] Waivers are Attached		
SUBMIT ACCURATE AND COMPLETE IS OF APPLICATION INDICATED ABOVE.	NFORMATION REQUIRED TO PROCESS	тне түре
41 CERTIFICATION: I hereby certify that the in pproval is accurate and complete to the best of my kn pplication until the required information and notification	nowledge. I also understand that no action will	
Note: Statement must be completed by an in	dividual with managerial and/or supervisory capacity.	
Gerry W. Sherrell Juny W. She	Production Clerk	1/17/12
Print or Type Name Signature 2 1 2 1 2 1 3 3 3 4 5 6 7 7 7 7 7 7 7 7 7 7 7 7	Title	Date
PC-12HV	jerrys@mec.com e-mail Address	•

State of New Mexico

Energy, Minerals and Natural Resources Department

Form C-102

Revised October 12, 2005

State Lease - 4 Copies Fee Lease - 3 Copies

DISTRICT I 1625 N. FRENCH DR., HOBBS, NM 88240

DISTRICT IV

DISTRICT II 1301 W. GRAND AVENUE, ARTESIA, NM 88210

DISTRICT III 1000 Rio Brazos Rd., Aztec, NM 87410

OIL CONSERVATION DIVISION 1220 SOUTH ST. FRANCIS DR. Santa Fe, New Mexico 87505

WELL LOCATION AND ACREAGE DEDICATION PLAT

Submit to Appropriate District Office

1220 S. ST. FRANCIS DR., SANTA FE, NM 87505	WEED ECCHION THIS FICK	Ende Debioninon i En	☐ AMENDED REPORT
API Number 30 -025 - 40339	Pool Code 49940	Pearsall; Abo	o
Property Code 38762	Property Name BROOK FED		Well Number 4
0GRID No. 0/3837	Operator Name MACK ENERGY CO		Elevation 3907'


Surface Location

UL or lot No.	Section	Township	Range	Lot Idn	Feet from the	North/South line	Feet from the	East/West line	County
А	30	17-S	32-E		750	NORTH	1120	EAST	LEA

Bottom Hole Location If Different From Surface

UL or lot No.	Section	Township	Range	Lot Idn	Feet from the	North/South line	Feet from the	East/West line	County
Α	30	17-S	32-E		990	NORTH	990	EAST	LEA
Dedicated Acres	Joint or In	til (Consolidation Code	On	ler No.				

NO ALLOWABLE WILL BE ASSIGNED TO THIS COMPLETION UNTIL ALL INTERESTS HAVE BEEN CONSOLIDATED OR A NON-STANDARD UNIT HAS BEEN APPROVED BY THE DIVISION



State of New Mexico

Energy, Minerals and Natural Resources Department

Form C-102

DISTRICT I 1625 N. FRENCH DR., HOBBS, NM 88240

DISTRICT II 1301 W. GRAND AVENUE, ARTESIA, NM 88210

DISTRICT III 1000 Rio Brazos Rd., Aztec, NM 87410

Dedicated Acres

80

Joint or Infill

Consolidation Code

OIL CONSERVATION DIVISION 1220 SOUTH ST. FRANCIS DR. Santa Fe, New Mexico 87505


Revised October 12, 2005 Submit to Appropriate District Office State Lease - 4 Conies Fee Lease - 3 Conies

DISTRICT IV 1220 S. ST. FRANCIS DR., SANTA FE, NM 87505	WELL LOCATION AND AC	REAGE DEDICATION PLAT	☐ AMENDED REPORT
API Number 30 -025 - 40339	Pool Code 4480	Baish: Wolfcam	ρ
Property Code 38762	Property Na BROOK FI	sme	Well Number 4
OGRID No. 0/3837	Operator No MACK ENERGY (Elevation 3907'
	0.5.7		

Surface Location UL or lot No. Section Township Range Lot Idn Feet from the North/South line Feet from the East/West line County Α 30 17 - S32-F 750 NORTH 1120 **FAST** LEA Bottom Hole Location If Different From Surface UL or lot No. Section Township Lot Idn Feet from the North/South line East/West line County Range Feet from the 17-S 30 990 990 **EAST** Α 32-E NORTH LEA

NO ALLOWABLE WILL BE ASSIGNED TO THIS COMPLETION UNTIL ALL INTERESTS HAVE BEEN CONSOLIDATED OR A NON-STANDARD UNIT HAS BEEN APPROVED BY THE DIVISION

Order No.



STRICT I 1625 N. FRENCH DR., HOBBS, NM 88240

State of New Mexico

Energy, Minerals and Natural Resources Department AUG 2 2 2011

Form C-102

DISTRICT II 1301 W. GRAND AVENUE, ARTESIA, NM 88210

DISTRICT IV

OIL CONSERVATION DIVISION 1220 SOUTH ST. FRANCIS DR. Santa Fe, New Mexico 87505

Revised October 12, 2005 to Appropriate District Office State Lease - 4 Copies For Lease - 3 Copies

DISTRICT III 1000 Rio Brazos Rd., Aztec, NM 87410

WELL LOCATION AND ACREAGE DEDICATION PLAT

□ AMENDED REPORT

1220 S. ST. FRANCIS DR., SANTA FE, N	M87505 WEED DOCKTION AND	ACKEAGE DEDICATION I DA	AMENDED REPORT				
API Number	Pool Code	Pool Na	me				
30-025-41	244 44500	Maljamar Yeso μ	lest				
Property Code	Pro	porty Name	Well Number				
39762	BROO	BROOK FEDERAL					
OCRID No.	Орх	prator Name	Elevation				
013837	MACK ENER	GY CORPORATION	3928'				

Surface Location

UL or lot No.	Section	Township	Range	Lot Ida	Feet from the	North/South line	Feet from the	East/West line	County
Α.	30	17-S	32-E		635	NORTH	10	EAST	LEA

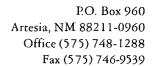
Bottom Hole Location If Different From Surface

UL or lot No.	Section	Township	Range	Lot Idn	Feet from the	North/South line	Feet from the	East/West Ime	County
A	30	17 ⁻ S	32-E		330	NÖRTH	330	EAST	LEA
Deficated Acres	foint or la	en	Consolidation Code	Ore	lar No.	:			
40						ľ			

NO ALLOWABLE WILL BE ASSIGNED TO THIS COMPLETION UNTIL ALL INTERESTS HAVE BEEN CONSOLIDATED OR A NON-STANDARD UNIT HAS BEEN APPROVED BY THE DIVISION

N.659813 9 E 663545 3 S E 664873.6 GRID AZ -3197131 GRID AZ			
N. 658494 0 E 663553 4 DETAIL	E 663545 9	E 664873.6 S L SEF DETAIL RZ. DIST -442 5	I hereby certify that the information herein is true and complete to the best of my knowledge and belief, and that this organization either owns a working interest or mileased amoral interest in the lead including the proposed bottom bole location or but a right to drill this well at this location pursuant to a contract with an owner of such mineral or working interest, or to a whitney pooling agreement or a
	GEODETIC COORDINATES NAD 27 NME SURFACE LOCATION Y=659184 0 N X=664867 1 E LAT.=32.811035' N LONG =103 796721' W BOTTOM HOLE LOCATION Y=659487 7 N	DETAIL 39.32 1' 39.37 7' 10 0 1 1 1 1 1 1 1 1 1 1 1 1 1 1 1 1 1	Signature Shengel 5/27/30/1/ Signature Date Jerry W. Sherrell Printed Name SURVEYOR CERTIFICATION I bereby certify that the well location shown on this plat was platted from field notes of actual surveys made by me or maker my supervision, and that the same is true and correct to the best of my bolic. NOVEMBER, 10, 2010 Date Surveyed, ME, 2010 Signature & Seal of Professional Surveyor 3239 AMALIA DULING 18, 20/2016 Certificate No. Cany Eidson 12841

COANINED AUG 2 4 2011





January 18, 2012

Bureau of Land Management 620 E. Greene Street Carlsbad. New Mexico 88220-6292

RE: Brook Federal Lease

Dear Sirs:

Mack Energy Corporation has submitted application to the NMOCD for approval to Surface Commingling. We intend to commingle production from the Maljamar; Yeso, Pearsall; Abo and Baish; Wolfcamp. The Brook lease NMLC-060199B, Sec. 30 T17S R32E, containing 80 acres. Tank Battery is located in the NE/4NE/4. The Brook Federal #1 currently produces the Yeso and we have submitted paperwork to Drill the Brook Federal #4 to the Abo/Wolfcamp formation to test.

If you have any questions or need additional information please don't hesitate to call. Your prompt attention to this matter is greatly appreciated.

Sincerely,

Mack Energy Corporation

Yenry W. Shenell

Jerry W. Sherrell Production Clerk

JWS/

MEMO

DATE:

January 16, 2012

TO:

Bureau of Land Management

NMOCD

FROM:

Travis K. Lanning

RE:

BROOK FEDERAL #1 & 4

LC-060199-B T17S, R32E

Section 30: E/2NE/4,

Lea County, New Mexico

Mack Energy Corporation respectfully requests approval to surface commingle production in our Brook Federal Lease (LC-060199-B). The Brook Federal #1 produces from the Yeso Formation and the Brook Federal #4 will produce from the Wolfcamp or Abo Formation. Production would be commingled at the Brook Federal #1 tank battery.

Both wells will have identical working and revenue interests in the zones being commingled.

Please do not hesitate to contact me should you require any further information.

Sincerely,

Mack Energy Corporation

Travis K. Laming

Land Manager