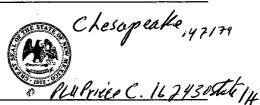
•				016-10				
DATE IN 3 . 6, 12	SUSPENSE	ENGINEER	PB	LOGGED IN 3 16 , 12	TYPE NSL	APP NO. 170	664636	8

ABOVE THIS LINE FOR DIVISION USE ONLY

## NEW MEXICO OIL CONSERVATION DIVISION

- Engineering Bureau -

1220 South St. Francis Drive, Santa Fe, NM 87505



		ADMINISTRATIVE AP	PLICATION CHECKL	IST —
	THIS CHECKLIST IS	MANDATORY FOR ALL ADMINISTRATIVE APPL WHICH REQUIRE PROCESSING A	ICATIONS FOR EXCEPTIONS TO DIVISION TO THE DIVISION LEVEL IN SANTA FE	
Appl	[DHC-Dov	ns: andard Location] [NSP-Non-Standar vnhole Commingling] [CTB-Lease ool Commingling] [OLS - Off-Leas [WFX-Waterflood Expansion] [PN	d Proration Unit] [SD-Simultane Commingling] [PLC-Pool/Leas e Storage] [OLM-Off-Lease Me //X-Pressure Maintenance Expan  IPI-Injection Pressure Increase]	e Commingling] casurement] sion] tion Response]
[1]	TYPE OF A [A]	PPLICATION - Check Those Which Location - Spacing Unit - Simultan NSP SD		0-16-245-30E
	Chec [B]	k One Only for [B] or [C]  Commingling - Storage - Measurer  DHC CTB PLC		
	[C]	Injection - Disposal - Pressure Incr WFX PMX SWI		2 5 E 14/9/9/9/
	[D]	Other: Specify		<u>=</u>
[2]	NOTIFICAT [A]	TION REQUIRED TO: - Check Tho Working, Royalty or Overridi	A A V '	• • •
	[B]	Offset Operators, Leaseholder	s or Surface Owner	1 Love Swing
	[C]	Application is One Which Re	quires Published Legal Notice	silled, 100
	[D]	Notification and/or Concurrent U.S. Bureau of Land Management - Commission	at Approval by BLM or SLO oner of Public Lands, State Land Office	ched, and/or,
	[E]	For all of the above, Proof of	Notification or Publication is Atta	ched, and/or,
	[F]	Waivers are Attached		
[3]		CURATE AND COMPLETE INFO ATION INDICATED ABOVE.	ORMATION REQUIRED TO I	PROCESS THE TYPE
	val is <mark>accurate</mark> a	TION: I hereby certify that the information and complete to the best of my knowlequired information and notifications.	edge. I also understand that no ac	
Δ	Note	: Statement must be-completed by an indiv	idual with managerial and/or supervisor	y capacity.
Hd	am G. Rav	My asc	Afterney	3/5/12
rrint (	or Type Name	Signature	Title <u>agran tuna</u> e-mall Address	holland hartcov



Adam G. Rankin Associate Phone 505-954-7294 Fax 505-983-6043 AGRankin@hollandhart.com

March 5, 2012

## **VIA HAND DELIVERY**

Jami Bailey
Oil Conservation Division
New Mexico Department of
Energy, Minerals and Natural Resources
1220 South St. Francis Drive
Santa Fe, New Mexico 87505

Re:

Application of Chesapeake Operating, Inc. for administrative approval of an unorthodox well location for its PLU Pierce Canyon 16 24 30 State No. 1H well in the Bone Spring Pool Section 16, Township 24 South, Range 30 East, N.M.P.M., Eddy County, New Mexico.

Dear Ms. Bailey:

Chesapeake Operating, Inc. (OGRID No. 147179) hereby seeks administrative approval pursuant to the provisions of Division Rule 19.15.15.13 NMAC for an unorthodox well location for its PLU Pierce Canyon 16 24 30 State No. 1H to be located in Section 16, Township 24 South, Range 30 East, N.M.P.M., Eddy County, New Mexico. The proposed wildcat well is to be drilled at a surface location 50 feet from the South line with a projected penetration point 330 feet from the South line and 1980 feet from the East line of Section 16. The bottom-hole location will be 100 feet from the North line and 1980 feet from the East line of Section 16. A 162.26-acre project area has been dedicated to this horizontal well comprised of the W/2 E/2 of Section 16.

**Exhibit A** is a land plat for Section 16 and surrounding sections that shows the proposed non-standard location of the PLU Pierce Canyon 16 24 30 State No. 1H in relation to adjoining units and existing wells. This location is unorthodox because the Bone Spring formation under this acreage is governed by the Division's statewide rules which provide for wells on 40-acre spacing units to be located no closer than 330 feet to the outer boundary of the spacing unit. The bottomhole location of this well will be located 100 feet from the North line of Section 16 for engineering reasons, and is, therefore, closer to the section line than allowed by Division rules.

**Exhibit B** is the Well Location and Acreage Dedication Plat (Form C-102), which shows that the proposed PLU Pierce Canyon 16 24 30 State No. 1H well encroaches on the spacing and proration unit to the North.



Pierce Canyon 16 24 30 State No. 1H March 5, 2012 Page 2

**Exhibit** C is a list of the affected parties. Pursuant to 19.15.4.12(A)(2)(c) NMAC, affected parties are those toward whom the non-standard location encroaches. Here, the proposed bottomhole location encroaches on to the North. The affected working interest is BOPCO, LP. A copy of this application with all attachments was mailed to the notice recipient.

Your attention to this application is appreciated.

Sincerely,

Adam G. Rankin

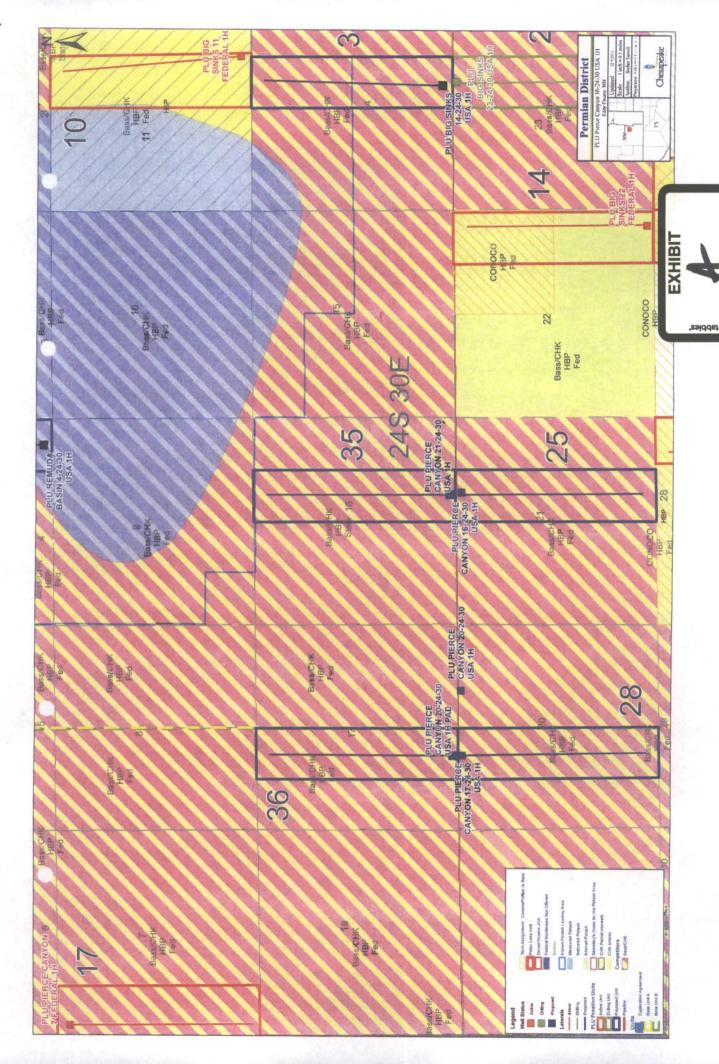
ATTORNEY FOR CHESAPEAKE OPERATING, INC.

**AGR** 

cc: David K. Brooks

Monty Montgomery, BOPCO

Teresa Long, Chesapeake Operating, Inc. w/o encls



DISTRICT I
1826 N. French Dr., Hobbs, NM 88240
Phose (675) 393-6181 Fax: (876) 393-6720
DISTRICT II
811 S. First St., Artesia, NM 68210
Phose (675) 746-1225 Fax: (875) 748-0720
DISTRICT III
1000 Rio Brazos Rd., Aztec, NM 87410
Phose (605) 334-6173 Fax: (805) 334-6170

1220 S. St. Prancis Dr., Sants Pc. NK 87505 Phone (505) 478-3480 Pax: (505) 476-3462

DISTRICT IV

State of New Mexico
Energy, Minerals and Natural Resources Department

Form C-102 Revised August 1, 2011

Submit one copy to appropriate District Office

## OIL CONSERVATION DIVISION

1220 South St. Francis Dr. Santa Fe, New Mexico 87505

WELL LOCATION AND ACREAGE DEDICATION PLAT

☐ AMENDED REPORT

30-015-40126			1	Pool Code 96403		Pool Name WILDCAT; BONE SPRING			
Property Code		T `	Property Name					Well Number	
			PLU	PIERCE	CANYON 1	6 24 30 STAT	Ē	1H	
OGRID No.		Operator Name				Blevation			
147179				CHESAPEAKE OPERATING CO.				3355'	
					Surface Loc	ation			
UL or lot No.	Section	Township	Range	Lot Idn	Feet from the	North/South line	Feet from the	East/West line	County
0	16	24 S	30 E		50	SOUTH	1980	EAST	EDDY
			Bottom	Hole Lo	cation If Diffe	erent From Sur	face		
UL or lot No.	Section	Township	Range	Lot Idn	Feet from the	North/South line	Feet from the	East/West line	County
В	16	24 S	30 E	]	100	NORTH	1980	EAST	EDDY
Dedicated Acre	s Joint	or Infill Co	acitabiloza	Code Or	der No.	<del> </del>	· · · · · · · · · · · · · · · · · · ·	<u> </u>	·
162.26									

NO ALLOWABLE WILL BE ASSIGNED TO THIS COMPLETION UNTIL ALL INTERESTS HAVE BEEN CONSOLIDATED OR A NON-STANDARD UNIT HAS BEEN APPROVED BY THE DIVISION

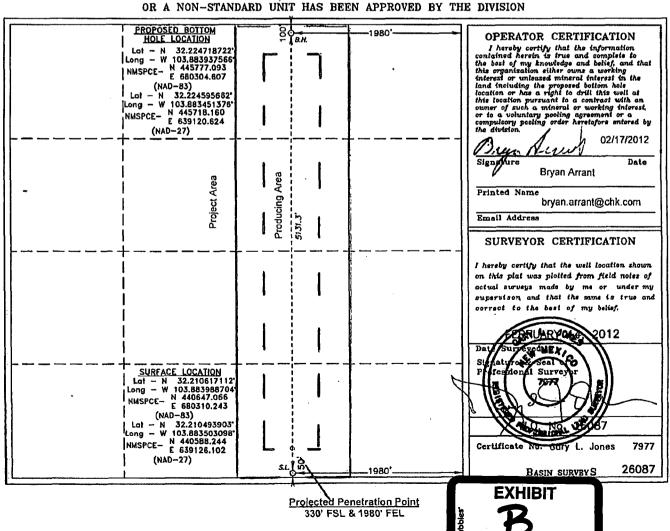


Exhibit C
Chesapeake's NSL Application
PLU Pierce Canyon 16 24 30 State No. 1H

BOPCO, LP 201 Main Street, Suite 3100 Ft. Worth, TX 76102



Adam G. Rankin Phone 505-988-4421 Fax 505-983-6043 agrankin@hollandhart.com

February 29, 2012

# VIA E-MAIL AND UPS OVERNIGHT DELIVERY

BEPCO\*

Attn.: Monty Montgomery 201 Main Street, Suite 3100 Fort Worth, Texas 76102

Re: Application of Chesapeake Operating, Inc. for administrative approval of an unorthodox well location for its PLU Pierce Canyon 16 24 30 State 1H well in the Bone Spring Pool Section 16, Township 24 South, Range 30 East, N.M.P.M., Eddy County, New Mexico.

Dear Mr. Montgomery:

Chesapeake Operating, Inc. has submitted the above-referenced application to the New Mexico Oil Conservation Division for an unorthodox well location for its PLU Pierce Canyon 16 24 30 State 1H well. This well is located in Section 16, Township 24 South, Range 30 East, N.M.P.M., Eddy County, New Mexico, and is to be drilled horizontally in the Bone Spring pool at a surface location 50 feet from the South line and a penetration point 330 feet from the South line, and approximately 1980 feet from the East line of Section 16. The bottom-hole location will be at an unorthodox location 100 feet from the North line and 1980 feet from the East line of Section 16.

Division Rules provide that an application may be approved sooner if the applicant obtains waivers from affected parties. We therefore request your waiver of objection to this administrative application. We respectfully request you that you sign this letter and return it by e-mail delivery to me (agrankin@hollandhart.com) as soon as possible.

Thank you for your consideration of this matter. Should you wish to discuss please feel free to call Teresa Long at (405) 935-9175.

Adam C. Paulin

Adam G. Rankin

BEPCO\*agrees to waive objection to Chesapeake Operating, Inc.'s application for an unorthodox well location for its PLU Pierce Canyon 16 24 30 State 1H well.

By: W. Munk Melunden Date: 3.5.2012
Name & Title

W. Frank McCreight, Sr. Vice President

\*now known as BOPCO, L.P.

Holland & Hart up

Phone [505] 988-4421 Fax [505] 983-6043 www.hollandhart.com

110 North Guadalupe Suite 1 Santa Fe, NM 87501 Mailing Address P.O. Box 2208 Santa Fe, NM 87504-2208

Denver Aspen Boulder Colorado Springs DenverTech Center, Billings Boise Chevenne, Jackson Hole, Las Vocase, Salt Jalo City, Carry



Adam G. Rankin Phone 505-988-4421 Fax 505-983-6043 agrankin@hollandhart.com

March 5, 2012

# CERTIFIED MAIL RETURN RECEIPT REQUESTED

## TO AFFECTED PARTIES

Re: Application of Chesapeake Operating, Inc. for administrative approval of an unorthodox well location for its PLU Pierce Canyon 16 24 30 State No. 1H well in the Bone Spring Pool Section 16, Township 24 South, Range 30 East, N.M.P.M., Eddy County, New Mexico.

#### Ladies and Gentlemen:

Enclosed is a copy of the above-referenced application which was filed with the New Mexico Oil Conservation Division on this date by Chesapeake Operating Co. for administrative approval of an unorthodox well location for its PLU Pierce Canyon 16 24 30 State No. 1H. The proposed wildcat well is to be drilled at a surface location 50 feet from the South line with a projected penetration point 330 feet from the South line and 1980 feet from the East line of Section 16. The bottom-hole location will be 100 feet from the North line and 1980 feet from the East line of Section 16.

As an owner of an interest that may be affected by the proposed well, you may object to this application. Objections must be filed in writing within twenty days from this date at the Division's Santa Fe office that is located at 1220 South Saint Francis Drive, Santa Fe, New Mexico, 87505. If no objection is received within this twenty-day period, this application for an unorthodox well location may be approved.

Sincerely,

Adam G. Rankin

ATTORNEY FOR CHESAPEAKE OPERATING, INC.

**Enclosures**