6/13/12 DATE IN	SUSPEN	NSE Ezeanyim 6/13/12 OLM PJD0 1216540040 LOGGED IN LOGGED IN TYPE APP NO.
	•	ABOVE THIS LINE FOR DIVISION USE ONLY
		NEW MEXICO OIL CONSERVATION DIVISION
		- Engineering Bureau -
		1220 South St. Francis Drive, Santa Fe, NM 87505
		ADMINISTRATIVE APPLICATION CHECKLIST
THIS CHECK		IANDATORY FOR ALL ADMINISTRATIVE APPLICATIONS FOR EXCEPTIONS TO DIVISION RULES AND REGULATIONS
Application A	cronym	WHICH REQUIRE PROCESSING AT THE DIVISION LEVEL IN SANTA FE
		ndard Location] [NSP-Non-Standard Proration Unit] [SD-Simultaneous Dedication] nhole Commingling] [CTB-Lease Commingling] [PLC-Pool/Lease Commingling]
[2,		pol Commingling] [OLS - Off-Lease Storage] [OLM-Off-Lease Measurement]
		[WFX-Waterflood Expansion] [PMX-Pressure Maintenance Expansion] [SWD-Salt Water Disposal] [IPI-Injection Pressure Increase]
(E	OR-Qua	lified Enhanced Oil Recovery Certification] [PPR-Positive Production Response]
1] TYPE	COF AI	PPLICATION - Check Those Which Apply for [A]
.]	[A]	Location - Spacing Unit - Simultaneous Dedication API PJ00 1216540040
		NSL NSP SD (Welname TRAYIS 33K STATE COM
	Checl	k One Only for [B] or [C]
	[B]	Commingling - Storage - Measurement
		$\Box DHC \Box CTB \Box PLC \Box PC \Box OLS \boxtimes OLM = $
	[C]	Injection - Disposal - Pressure Increase - Enhanced Oil Recovery
		WFX PMX SWD PI EOR PPR O
	[D]	Other: Specify 5
		Other: Specify
2] NOTI	FICAT [A]	ION REQUIRED TO: - Check Those Which Apply, or Does Not Apply Working, Royalty or Overriding Royalty Interest Owners
	[A]	
	[B]	Offset Operators, Leaseholders or Surface Owner
	[C]	Application is One Which Requires Published Legal Notice
	[D]	Notification and/or Concurrent Approval by BLM or SLO U.S. Bureau of Land Management - Commissioner of Public Lands, State Land Office
	[E]	\Box For all of the above, Proof of Notification or Publication is Attached, and/or, $\int \nabla V$
	[F]	Waivers are Attached
	[+]	

E

ł

[3] SUBMIT ACCURATE AND COMPLETE INFORMATION REQUIRED TO PROCESS THE TYPE OF APPLICATION INDICATED ABOVE.

[4] **CERTIFICATION:** I hereby certify that the information submitted with this application for administrative approval is **accurate** and **complete** to the best of my knowledge. I also understand that **no action** will be taken on this application until the required information and notifications are submitted to the Division.

Note: Statement must be completed by an individual with managerial and/or supervisory capacity.

<u>Melanie Crawford</u> Print or Type Name	Signature	ie Goudard	<u>Regulatory Analyst</u> Title	Date
		_	Melanie.Crawford@dvn.c	om

х . . . District I 1625 N. French Drive, Hobbs, NM 88240 District II 1301 W. Grand Ave, Artesia, NM 88210 District III 1000 Rio Brazos Road, Aztec, NM 87410 District IV 1220 S. St Francis Dr, Santa Fe, NM 87505 State of New Mexico Energy, Minerals and Natural Resources Department

OIL CONSERVATION DIVISION

1220 S. St Francis Drive Santa Fe, New Mexico 87505 Submit the original application to the Santa Fe office with one copy to the appropriate District Office.

APPLICATION FOR SURFACE COMMINGLING (DIVERSE OWNERSHIP) OPERATOR NAME: Devon Energy Production Co., LP **OPERATOR ADDRESS:** 333 W. Sheridan Avenue, Oklahoma City, OK 73102 APPLICATION TYPE: Pool Commingling Lease Commingling Pool and Lease Commingling Off-Lease Storage and Measurement (Only if not Surface Commingled) LEASE TYPE: Fee State Federal Is this an Amendment to existing Order? Yes XNo If "Yes", please include the appropriate Order No. Have the Bureau of Land Management (BLM) and State Land office (SLO) been notified in writing of the proposed commingling \boxtimes Yes \square No (A) POOL COMMINGLING Please attach sheets with the following information Gravities / BTU of Calculated Gravities / Calculated Value of (1) Pool Names and Codes Non-Commingled BTU of Commingled Commingled Volumes Production Production Production (2)Are any wells producing at top allowables? Yes (3) Has all interest owners been notified by certified mail of the proposed commingling? \square Yes \square No. (4)Measurement type: Metering Other (Specify) Will commingling decrease the value of production? Yes No If "yes", describe why commingling should be approved (5) **(B) LEASE COMMINGLING** Please attach sheets with the following information Pool Name and Code. (1)(2) Is all production from same source of supply? \Box Yes \Box No (3) Has all interest owners been notified by certified mail of the proposed commingling? □Yes □No (4) Measurement type: Metering Other (Specify) (C) POOL and LEASE COMMINGLING Please attach sheets with the following information (1)Complete Sections A and E. (D) OFF-LEASE STORAGE and MEASUREMENT Please attached sheets with the following information (1)Is all production from same source of supply? Xes No (2)Include proof of notice to all interest owners. (E) ADDITIONAL INFORMATION (for all application types) Please attach sheets with the following information A schematic diagram of facility, including legal location. (1)(2)A plat with lease boundaries showing all well and facility locations. Include lease numbers if Federal or State lands are involved. (3) Lease Names, Lease and Well Numbers, and API Numbers.

I hereby certify that the information above is true and complete to the best of my knowledge and belief.

SIGNATURE: MULANE Crawford

TITLE: Regulatory Analyst

DATE: 10-8-12

TELEPHONE NUMBER: 405-552-4524

Submit 3 Copies To Appropriate District	State of New Me	xico	Form C-103
Office District I	Energy, Minerals and Natur	ral Resources	May 27, 2004
1625 N. French Dr., Hobbs, NM 88240			WELL API NO.
District II	OIL CONSERVATION	DIVISION	30-015-27894
1301 W. Grand Ave., Artesia, NM 88210 District III			5. Indicate Type of Lease
1000 Rio Brazos Rd., Aztec, NM 87410	1220 South St. Fran		FED 🗌 STATE 🛛 FEE 🗌
District IV	Santa Fe, NM 87	505	6. State Oil & Gas Lease No.
1220 S. St. Francis Dr., Santa Fe, NM			
87505 SUNDRY NOTIC	ES AND REPORTS ON WELLS		7. Lease Name or Unit Agreement Name
(DO NOT USE THIS FORM FOR PROPOSA		G BACK TO A	7. Lease Name of Omt Agreement Name
DIFFERENT RESERVOIR. USE "APPLICA			Travis 23K State Com
PROPOSALS.)			8. Well Number
1. Type of Well: Oil Well 🛛 🤇	Gas Well 🗌 Other 🔲		1
2. Name of Operator			9. OGRID Number
Devon Energy Pr	oduction Company, LP		6137
3. Address of Operator			10. Pool name or Wildcat
333 W. Sheridan Avenue, Oklahoma City, OK 73102 (405) 552-4524			59860 Travis; Upper Penn
4. Well Location			· · · · · · · · · · · · · · · · · · ·
Unit Letter :	feet from the line an	ıd f	eet from the line
	wnship 18S Range 28E	NMP	
	11. Elevation (Show whether DR,	RKB, RT, GR, etc.)	
	n/a	· · · · ·	
Pit or Below-grade Tank Application _ or	Closure 🗌		
Pit typeDepth to Groundwat	erDistance from nearest fresh w	ater well Dist	ance from nearest surface water
Pit Liner Thickness: mil	Below-Grade Tank: Volume	bbls; Co	nstruction Material
12. Check Ap	ppropriate Box to Indicate Na	ature of Notice,	Report or Other Data
NOTICE OF INT		SUB	SEQUENT REPORT OF:
PERFORM REMEDIAL WORK	PLUG AND ABANDON	REMEDIAL WORK	
		COMMENCE DRI	
PULL OR ALTER CASING		CASING/CEMENT	— — —
OTHER: Off Lease Measurement, S	— —		
STIER. On Loase measurement, e		OTHER:	
13. Describe proposed or comple	eted operations. (Clearly state all p		give pertinent dates, including estimated date
			tach wellbore diagram of proposed completion

Devon Energy Production Co., LP respectfully requests to Off Lease Measurement, Sales & Storage the production for the Travis 23K State Com 1 well. The production will flow to the tank battery and CDP located at the Turkey Town State Com 1 located in Section 23-T18S-R28E in Eddy County, NM. The Travis 23K State Com 1 facilities are separate from the Turkey Town State Com 1 facilities. No other wells are connected to the gas line and reported gas volumes are the CDP sales meter volumes.

ROW will or has already been obtained.

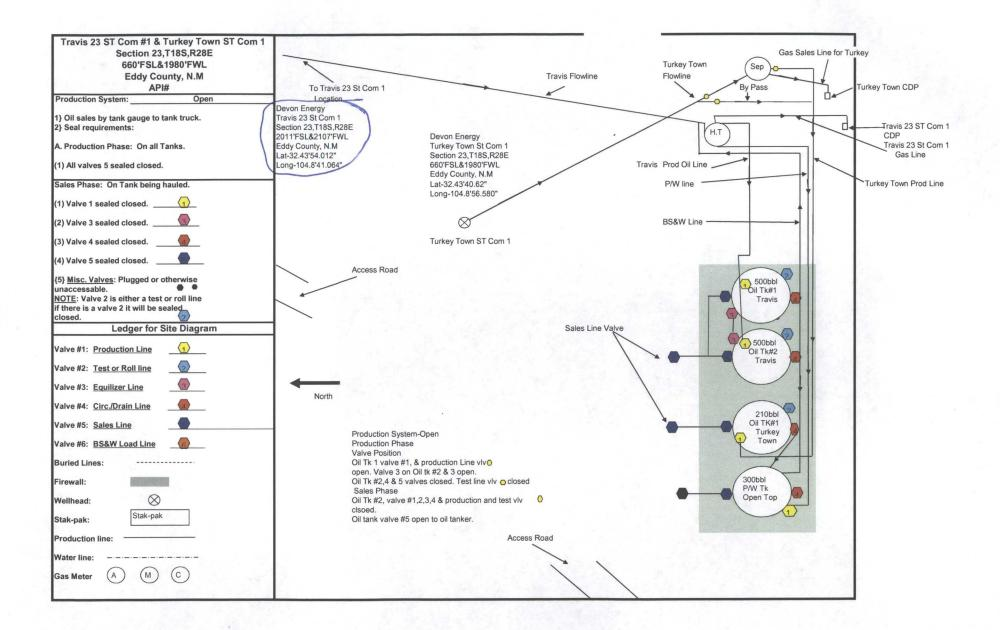
or recompletion.

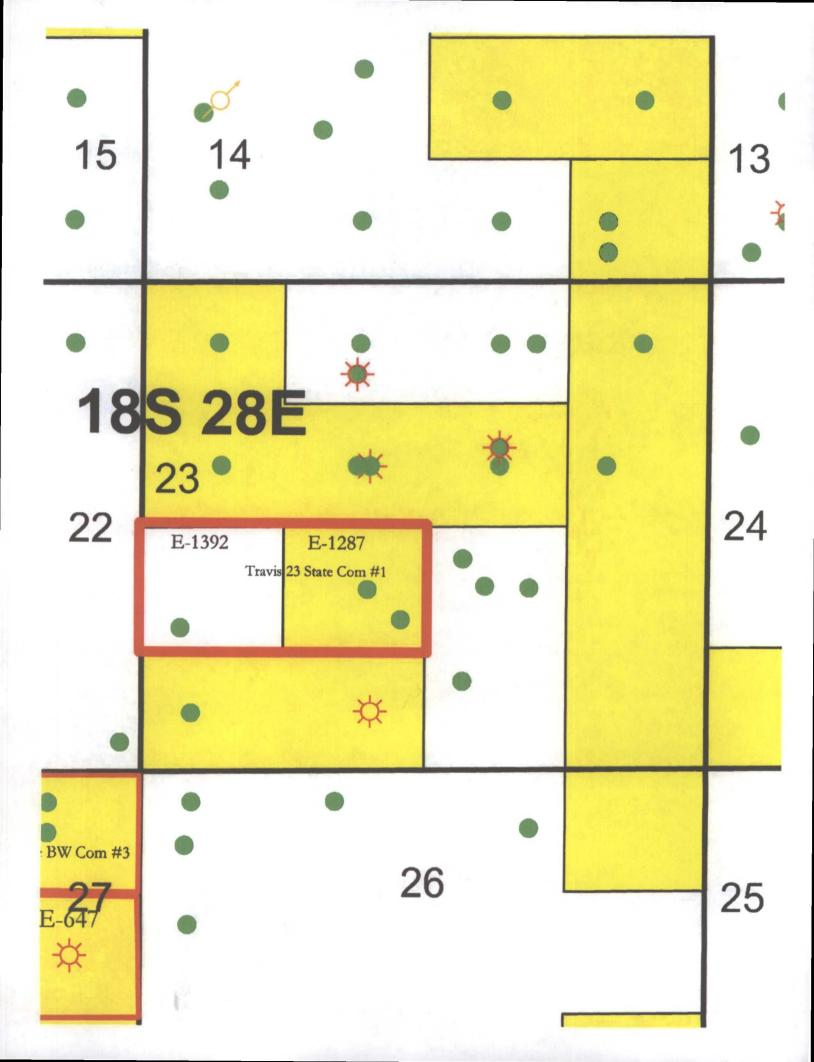
The working interest, royalty interest and overriding royalty interest owners are not identical; parties have been notified via certified mail (see attached).

I hereby certify that the information above is true and complete to the best of my knowledge and belief. I further certify that any pit or below-grade tank has been/will be constructed or closed according to NMOCD guidelines [], a general permit [] or an (attached) alternative OCD-approved plan [].

SIGNATURE:	elanie (ige	afend TITLE: Regulatory Analyst	DATE: 6-8-12
Type or print name For State Use Only	Melanie Crawford	E-mail address: Melanie.Crawford@dvn.com	Telephone No. (405) 552-4524
APPROVED BY:		TITLE	DATE

Conditions	of	Approval	(if	any):







Devon Energy Corporation 333 W. Sheridan Oklahoma City, OK 73102

June 8, 2012

CERTIFIED MAIL RETURN RECEIPT REQUESTED

Interest Owners

Re: Request for Off Lease Measurement, Sales & Storage Travis 23K State Com 1 Sec 23T18S R28E API # 30-015-27894 Pool 59860 Travis; Upper Penn Eddy County, New Mexico

Gentlemen:

This is to advise you that Devon Energy Production Company, LP, is filing an application with the New Mexico Oil Conservation Division ("NMOCD") seeking approval to permit off lease measurement, sales & storage of production from the above well.

A copy of our application submitted to the Division is attached.

Any objections or requests that a hearing should be held regarding this application must be submitted to the New Mexico Oil Conservation Division Santa Fe office within 20 days from the date of this letter.

Please contact the undersigned at (405) 552-4524 should you have any questions or need anything further.

Sincerely,

Devon Energy Production Company, L.P.

Melane

Melanie Crawford Regulatory Analyst Enclosure



Devon Energy Production Company 333 W. Sheridan Avenue Oklahoma City, Oklahoma 73102 Phone: (405)-552-4524 <u>Melanie.Crawford@dvn.com</u>

June 8, 2012

Mr. Richard Ezeanyim State of New Mexico Oil Conservation Division 1220 S. St. Francis Drive Santa Fe, New Mexico 87505

Re: Off Lease Measurement, Sales, & Storage Travis 23K State Com 1 API: 30-015-27894 Sec 23-T18S-R28E Lease E-1392; E-1287 Pool Code: 59860 Travis; Upper Penn Eddy County, New Mexico

:21 d 21 MUL 2102 5

Dear Mr. Ezeanyim:

Please find attached the OCD Form C-103, C-107B and BLM Form 3160-5 Sundry Notice of Intent to Off Lease Measurement, Sales & Storage the above well. The working interest, royalty interest and overriding royalty interest owners in are not uniformed; notifications have been sent via certified mail (see attached).

BLM sundry approval and BLM conditions of approval attached.

Should you require any additional information or assistance, please do not hesitate to contact me at (405)-552-4524.

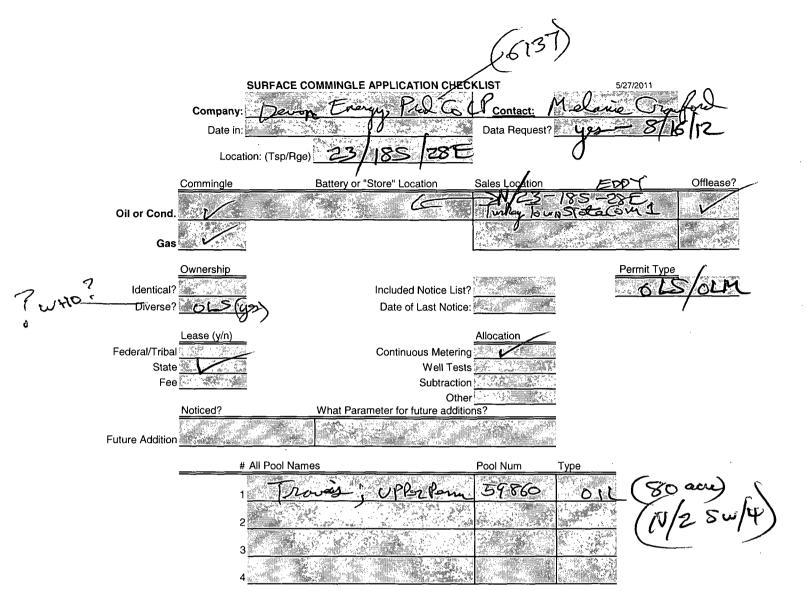
Very truly yours,

DEVON ENERGY PRODUCTION COMPANY, L.P.

milanie (iau) ord

Melanie Crawford Regulatory Analyst

Enclosures



Offlease?	SurfLoc	API Numbers	Pool#(s)	Acres	Descr.	DHC Permit
\sim	K	30-015-27894	1	80	KL	
	l.					

Trais 23K STOLE Com # 2 30-015-27894 KS /23/18/28E/EDDY (2011 F54/2107 FME)

Jones, William V., EMNRD

From:Jones, William V., EMNRDSent:Thursday, August 16, 2012 2:21 PMTo:'Crawford, Melanie'Subject:Offlease Sales application from Devon: Travis 23K State Com #1 (one oil well, one pool, oil and gas)

Hello Melanie,

Richard normally handles surface commingles, but has asked me to complete this evaluation of your application.

I know this is a State lease, but I can't find the list of parties that were notified and the date they were notified – would you please send?

Apparently this oil well is spaced in the N/2 SW/4 Sec 23 T18S R28E so the owners to be notified would be all owners in that 80 acres who get a check from sales of this well. Let me know if it is only Devon and the State Land Office.

1

I apologize if you have already sent this.

Thanks in advance,

William V. Jones, P.E. 505-476-3448W 505-476-3462F Engineering Bureau, Oil Conservation Division 1220 South St. Francis Dr. Santa Fe, NM 87505

Jones, William V., EMNRD

From:	Crawford, Melanie <melanie.crawford@dvn.com></melanie.crawford@dvn.com>
Sent:	Thursday, August 16, 2012 3:27 PM
То:	Jones, William V., EMNRD
Subject:	RE: Offlease Sales application from Devon: Travis 23K State Com #1 (one oil well, one pool, oil and gas)
Attachments:	Travis 23K State Com 1_Notifcation Labels.doc

Here is the Travis list and I mailed it to them on 6/11/12.

From: Jones, William V., EMNRD [mailto:William.V.Jones@state.nm.us]
Sent: Thursday, August 16, 2012 4:09 PM
To: Crawford, Melanie
Subject: RE: Offlease Sales application from Devon: Travis 23K State Com #1 (one oil well, one pool, oil and gas)

Melanie, Do you know about this Travis ownership? I have the permit written....

Thanks, Will

From: Crawford, Melanie [mailto:Melanie.Crawford@dvn.com]
Sent: Thursday, August 16, 2012 2:54 PM
To: Jones, William V., EMNRD
Subject: RE: Offlease Sales application from Devon: Travis 23K State Com #1 (one oil well, one pool, oil and gas)

Will

Here are the lists of the owners that I sent information too.

Thanks -

Mel

From: Jones, William V., EMNRD [mailto:William.V.Jones@state.nm.us]
Sent: Thursday, August 16, 2012 3:20 PM
To: Crawford, Melanie
Subject: Offlease Sales application from Devon: Travis 23K State Com #1 (one oil well, one pool, oil and gas)

Hello Melanie,

Richard normally handles surface commingles, but has asked me to complete this evaluation of your application.

I know this is a State lease, but I can't find the list of parties that were notified and the date they were notified – would you please send?

Apparently this oil well is spaced in the N/2 SW/4 Sec 23 T18S R28E so the owners to be notified would be all owners in that 80 acres who get a check from sales of this well. Let me know if it is only Devon and the State Land Office.

I apologize if you have already sent this.

Thanks in advance,

William V. Jones, P.E. 505-476-3448W 505-476-3462F Engineering Bureau, Oil Conservation Division 1220 South St. Francis Dr. Santa Fe, NM 87505

Confidentiality Warning: This message and any attachments are intended only for the use of the intended recipient(s), are confidential, and may be privileged. If you are not the intended recipient, you are hereby notified that any review, retransmission, conversion to hard copy, copying, circulation or other use of all or any portion of this message and any attachments is strictly prohibited. If you are not the intended recipient, please notify the sender immediately by return e-mail, and delete this message and any attachments from your system.

Yates Petroleum Corporation 105 S 4th St Artesia, NM 88210

Vilas Sheldon Marital Trust PO Box 5555 McAllen, TX 78502-555

Read & Stevens Inc PO Box 1518 Roswell, NM 88202

Bean Family Limited Company PO Box 1738 Roswell, NM 88202-1738

Khody Land & Minerals Co 3817 NW Expressway, Ste 950 Oklahoma City, OK 73112

Sacramento Partners Ltd 105 S 4th Street Artesia, NM 88210

May Oil & Gas LLC 714 E Kaliste Saloom Rd, Ste A1 Lafayette, LA 70508-2529

Beverly J Smith Estate 965 Decatur Ave Ventura, CA 93004

State of New Mexico PO Box 1148 Santa Fe, NM 87504-1148 Certified Mailing Number: 7010-1060 0000-0923-3220

Certified Mailing Number: 7010 1060 0000 0923 3237

Certified Mailing Number: 7010 1060 0000 0923 3244

Certified Mailing Number: 7010-1060 0000-0923-3251


Certified Mailing Number: 7010-1060 0000-0923-3268

Certified Mailing Number: 7010-1060 0000-0923-3275

Certified Mailing Number: 7010-1060 0000-0923-3282

Certified Mailing Number: 7010-1060 0000-0923-3299

Certified Mailing Number: 7010-1060 0000-0923-3305



1/12 AILED 6