7.ZZ.OS

TYPE NSC

DS4N0520328678

ABOVE THIS LINE FOR DIVISION USE ONLY

## NEW MEXICO OIL CONSERVATION DIVISIONS

- Engineering Bureau -

1220 South St. Francis Drive, Santa Fe, NM 87505



warr@hollandhart. com

PM 2 48

		ADMINISTRATIVE APPLICATION CHECKLIST
TI	HIS CHECKLIST IS M	ANDATORY FOR ALL ADMINISTRATIVE APPLICATIONS FOR EXCEPTIONS TO DIVISION RULES AND REGULATIONS WHICH REQUIRE PROCESSING AT THE DIVISION LEVEL IN SANTA FE
Applic	DHC-Dow PC-Pq	
[1]	TYPE OF AF	PPLICATION - Check Those Which Apply for [A]  Location - Spacing Unit - Simultaneous Dedication  NSL NSP SD
	Check [B]	Cone Only for [B] or [C] Commingling - Storage - Measurement DHC CTB PLC PC OLS OLM
	[C]	Injection - Disposal - Pressure Increase - Enhanced Oil Recovery  WFX PMX SWD IPI EOR PPR
	[D]	Other: Specify
[2]	NOTIFICAT [A]	ION REQUIRED TO: - Check Those Which Apply, or Does Not Apply  Working, Royalty or Overriding Royalty Interest Owners
	[B]	Offset Operators, Leaseholders or Surface Owner
	[C]	Application is One Which Requires Published Legal Notice
	[D]	Notification and/or Concurrent Approval by BLM or SLO U.S. Bureau of Land Management - Commissioner of Public Lands, State Land Office
	[E]	For all of the above, Proof of Notification or Publication is Attached, and/or,
	[F]	☐ Waivers are Attached
[3]		CURATE AND COMPLETE INFORMATION REQUIRED TO PROCESS THE TYPE ATION INDICATED ABOVE.
[4] approvapplic	val is <b>accurate</b> a	<b>TION:</b> I hereby certify that the information submitted with this application for administrative nd <b>complete</b> to the best of my knowledge. I also understand that <b>no action</b> will be taken on this quired information and notifications are submitted to the Division.
,	Note	: Statement must be completed by an individual with managerial and/or supervisory capacity.
WILL Print o	IAM F. CA	RR Signature Title Tate



July 1, 2005

## **HAND-DELIVERED**

Mark E. Fesmire, P. E.
Director
Oil Conservation Division
New Mexico Department of Energy,
Minerals and Natural Resources
1220 South Saint Francis Drive
Santa Fe, New Mexico 87505

Re: Application of H. L. Brown Operating, L.L.C. administrative approval of an unorthodox gas well location for its Federal "28" Well No. 3, to be drilled at an unorthodox oil well location 2310 feet from the South line and 660 feet from the East line of Section 28, Township 7 South, Range 37 East, N.M.P.M., Roosevelt County, New Mexico.

### Dear Mr. Fesmire:

H. L. Brown Operating, L.L.C. hereby seeks administrative approval pursuant to the provisions of Division Rule 104 F (2)-(4) adopted on August 12, 1999, of an unorthodox well location for its Federal "28" Well No. 3 to drilled at a surface location 2310 feet from the South line and 660 feet from the East line of Section 28, Township 7 South, Range 37 East, N.M.P.M., Roosevelt County, New Mexico. This well will be drilled to a depth of approximately 9,000 feet to test the Devonian formation, North Bluitt Siluro-Devonian Pool. Pursuant to the Special Rules and Regulations for this pool, adopted by Division Order No. R-8586, a standard 80-acre spacing and proration unit comprised of the N/2 SE/4 of Section 28 will be dedicated to the well.

This well location in the Devonian formation is unorthodox because the Special Rules and Regulations for the North Bluitt Siluro-Devonian Pool provide for wells to be located within 150 feet of the center of a governmental quarter-quarter section or lot. (Rule 4). The proposed unorthodox well location is 330 feet from the northern boundary of the dedicated N/2 SE/4 spacing unit or 180 feet closer than permitted under these rules. The acreage dedication plat for the well (Division Form C-102) is attached as **Exhibit A.** A topographic map showing the proposed well location is attached as **Exhibit B**.



This unorthodox well location is needed for geological reasons. Attached hereto as **Exhibit C** is a seismic structure map that shows that the proposed location for the H. L. Brown Federal "28' Well No. 3. This location is in a position to effectively recover the remaining hydrocarbons in the Devonian formation from this N/2 SE/4 spacing unit for it is structurally high to any standard location in this spacing unit and is needed to efficiently drain the remaining reserves under this acreage.

Attached hereto as **Exhibit D** is a plat that shows the subject area, the 80-acre spacing unit comprised of the N/2 SE/4 of Section 28, the proposed unorthodox location and the adjoining spacing units and wells. The acreage shaded yellow is operated by H. L. Brown and the working interest in all of the shaded acreage is identical. This well encroaches on the N/2 of Section 28, Township 27 South, Range 7 East. NMPM. Since the offsetting tracts are operated by H. L. Brown and the working interest and royalty interest is identical in the dedicated spacing unit and in all offsetting tracts, there are no affected parties to whom notice of this application must be provided pursuant to Division Rule 1207(A).

Enclosed is a proposed administrative order of the Division.

Your attention to this application is appreciated.

Silling &

William F. Carr

Attorney for H. L. Brown, Inc.

**Enclosures** 

cc:

Peter Courtney

H. L. Brown Operating, L.L.C.

432, 688, 3737

DISTRICT I 1625 N. Prench Dr., Hobbs. NM 88240 DISTRICT II 811 South First, Artesia, NM 88210

1000 Rio Brazos Rd., Aztec, NM 87410

2040 South Pacheco, Santa Fe, NM 87505

DISTRICT III

DISTRICT IV

State of New Mexico Znergy, Minerals and Natural Resources Department

Form C-102 Revised March 17, 1999

Submit to Appropriate District Office State Lease - 4 Copies Fee Lease - 3 Copies

## OIL CONSERVATION DIVISION

2040 South Pacheco Santa Fe, New Mexico 87504-2088

☐ AMENDED REPORT

#### WELL LOCATION AND ACREAGE DEDICATION PLAT

API Number	Pool Code	Pool Name			
Property Code		erty Name "28" COM	Well Number		
OGRID No.	······································	Operator Name			
	H.L. BROWN (	PERATING L.L.C.	4060'		


#### Surface Location

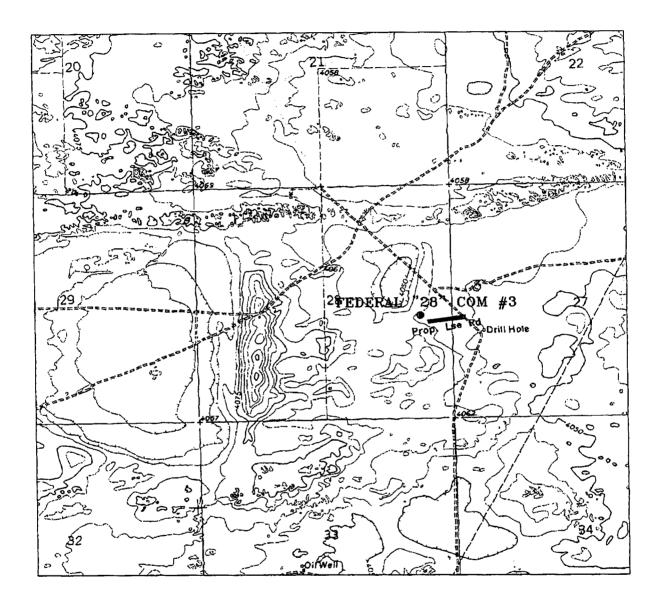
UL or lot No.	Section	Township	Range	Lot Idn	Feet from the	North/South line	Feet from the	East/West line	County
1	28	7 S	37 E		2310	SOUTH	660	EAST	ROOSEVELT

#### Bottom Hole Location If Different From Surface

UL or lot No.	Section	Township	Range	Lot Idn	Feet from the	North/South line	Feet from the	East/West line	County
Dedicated Acre	Joint o	r Infill Co	nsolidation	Code Or	der No.				)

#### NO ALLOWABLE WILL BE ASSIGNED TO THIS COMPLETION UNTIL ALL INTERESTS HAVE BEEN CONSOLIDATED OR A NON-STANDARD UNIT HAS BEEN APPROVED BY THE DIVISION





H L\_Brown Operating

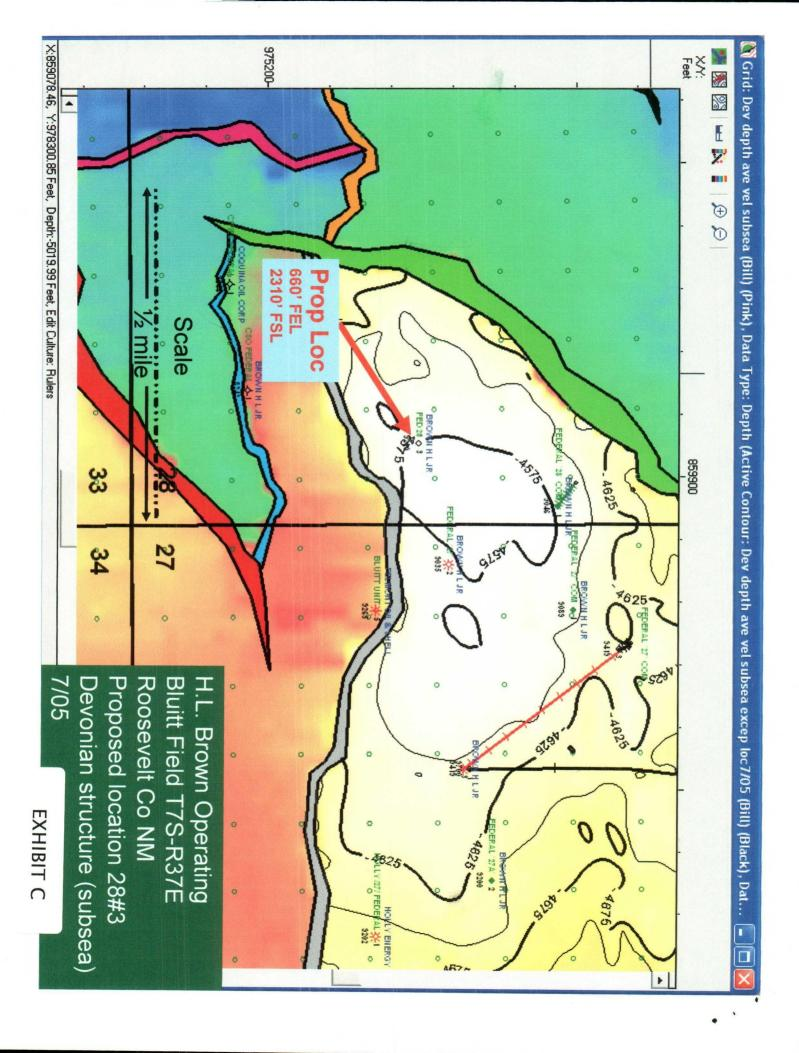
FEDERAL "28" COM #3 Located at 2310' FSL and 660' FEL Section 28, Township 7 South, Range 37 East, N.M.P.M., Roosevelt County, New Mexico.



P.O. Box 1786 1120 N. West County Rd. Hobbs, New Mexico 88241 (505) 393-7316 - Office (505) 392-3074 - Fax basinsurveys.com

	W.O. Number: 5486AA - KJG #1
	Survey Date: 06-08-2005
İ	Scale: 1" = 2000'
ľ	Date: 06-10-2005

H.L. BROWN OPERATING L.L.C.



. Mackki.	zer, etal	5 ( J.D. Wraver ) all sec.
Carla E Douglas Salmon 4 · 1 · 90 DIS 39	Roy Barton,etal	FJ. Lowe Partners Schlicher, 4:1:95 83626 41300  R G. Borton, Jr
0.555	Mack Kizer etal(5)	C.R Smith L.E. Opperman 9 1 93  J.D. 77122 5488
L.E. Oppermun 9 1 93 77122 5+99	F. J. Schlicher, et al. 1.6.91	H.L. Brown, Jr. 8 · 1 · 95 6 2 2 4 9
US. Mack Kizer, etal(S)	Griffith E, Stone Roy.9/32M.1 Chisos, Ltd. Wanda McCormock	Betty U.S. Howkins, etal weaver (5)
<b>3</b> ,	1.88 / 67249	(H.L. Brown, Jr.) Fed. Fed.  Fed.  Fed.  12852
2	Federal 20 Com. 81 Unit (Soci Ltd. 154450	(Sool Lid.)
000	rederio 28 Com es Una H   Proposed   Propose	(DIA (1 27-57)
U.S P.M. Kizer	etal(S) Feb.	Fed. " P.M. (Dovoil) Kizer, etal (S) U. 5. 35 540)
Sool Ltd., etal	(Sool Ltd., etal) (Felmont) HBP 0474	Sool Ltd. FourMile. Yates Pet etal etal 19740   HBP   9 · 1 · 93   77 1 2 3   78 00   1 · 1 · 1 · 1 · 1 · 1 · 1 · 1 · 1 · 1
	1 1 1 1 1 1 1 1 1 1 1 1 1 1 1 1 1 1 1	Sool Ltc.   Sool Lto etal   3.1.85   U.5. HBP   24495   W.L.   10474   24495   W.L.   10474   10495   Beggs
H.L. Brown Operating L.L.C.  North Bluitt Area Roosevelt Co., New Mexico Federal 28 Com. #3 Location	red 1.3 Mil	1.2 Mir. JH.L. Brown Oper. (5) 1.5 Fed Sool Ltd. etal U.S.
Federal 27-4 Location  1"=1,000' 5/05  EXHIBIT C	U.S. J.D. weaver	Brown - X

July \_\_\_, 2005

H.L.Brown Operating, L.L.C. c/o Holland & Hart, LLP Post Office Box 2208 Santa Fe, New Mexico 88501-2208

Attention: William F. Carr

Administrative Order NSL-

Dear Mr. Carr:

34.0°

Reference is made to the following: (i) your application dated June 30, 2005 on behalf of the operator, H. L. Brown, L.L.C.. ("H. L. Brown"); and (ii) the records of the New Mexico Oil Conservation Division ("Division") in Santa Fe: all concerning H. L. Brown's request for an unorthodox gas well location to be applicable to the Devonian formation, Bluitt Siluro-Devonian Pool, that is:

- (1) developed on 80-acre spacing; and
- (2) governed by the Special Rules and Regulations for the North Bluitt Siluro-Devonian Pool which provide for wells on 80-spacing units to be located within 150 feet of the center of a governmental quarter-quarter section or lot. (Rule 4). The proposed unorthodox well location is 330 feet from the northern boundary of the dedicated N/2 SE/4 spacing unit or 180 feet closer than permitted under these rules.

The N/2 SE/4 of Section 28, Township 7 South, Range 37 East, NMPM, Roosevelt County, New Mexico is to be dedicated to this well in order to form a standard 80-acre lay-down spacing and proration unit.

This application has been duly filed under the provisions of the Special Rules and Regulations for the North Bluitt Siluro-Devonian Pool.

H. L. Brown's location for the Federal "28' Well No. 3 is structurally high to any standard location in this spacing unit and is in a position to effectively recover the remaining hydrocarbons in the Devonian formation from this N/2 SE/4 spacing unit.

By the authority granted me under the provisions of Rule 5 of the Special Rules and Regulations for the North Bluitt Siluro-Devonain Pool, the following described well to be drilled at an unorthodox gas well location within this 80-acre unit is hereby approved:

# Federal "28" Well No. 3 2310' FSL & 660' FEL (Unit G)

Jurisdiction of this case is retained for the entry of such further orders as the Division may deem necessary.

Sincerely,

Mark E. Fesmire

Director

cc: New Mexico Oil Conservation Division – Hobbs

U. S. Bureau of Land Management - Carlsbad