# 1R-427-127

# APPROVALS

YEAR(S):

2013

#### Hansen, Edward J., EMNRD

From: Hansen, Edward J., EMNRD

**Sent:** Wednesday, February 20, 2013 3:25 PM **To:** Hack Conder (hconder@riceswd.com)

Cc: Leking, Geoffrey R, EMNRD; Laura Pena (Ipena@riceswd.com); Katie Jones

<kjones@riceswd.com> (kjones@riceswd.com); Scott Curtis (scurtis@riceswd.com)

**Subject:** Remediation Plan (1R427-127) Termination - ROC EME N-6 Site

**RE:** Termination Request

for the Rice Operating Company's

**EME N-6 Site** 

Unit Letter N, Section 6, T21S, R36E, NMPM, Lea County, New Mexico

Remediation Plan (1R427-127) Termination

Dear Mr. Conder:

The New Mexico Oil Conservation Division (OCD) has received Rice Operating Company's report and request to close the above-referenced site, dated February 1, 2013 (received February 4, 2013). The reports are acceptable to the OCD.

The above-referenced report, submitted in accordance with 19.15.29 NMAC (Rule 29; formally, Rule 116), indicates that Rice Operating Company has met the requirements of 19.15.29 NMAC; therefore, the OCD approves the report and hereby notifies you that the remediation plan (1R427-127) is terminated in accordance with 19.15.29 NMAC.

Please be advised that OCD approval of this report does not relieve the owner/operator of responsibility should operations pose a threat to ground water, surface water, human health or the environment. In addition, OCD approval does not relieve the owner/operator of responsibility for compliance with any OCD, federal, state, or local laws and/or regulations.

If you have any questions regarding this matter, please contact me at 505-476-3489.

Edward J. Hansen Hydrologist Environmental Bureau

# RICE Operating Company

122 West Taylor • Hobbs, New Mexico 88240 Phone: (575) 393-9174 • Fax: (575) 397-1471

CERTIFIED MAIL RETURN RECEIPT NO. 7007 2560 0000 4569 8807

RECEIVED

February 1, 2013

Mr. Edward Hansen New Mexico Energy, Minerals, & Natural Resources Oil Conservation Division, Environmental Bureau 1220 S. St. Francis Drive Santa Fe, New Mexico 87505 FEB - 4 2013

Oil Conservation Division 1220 S. St. Francis Drive Santa Fe, NM 87505

RE: Termination Request

EME N-6 (1R427-127): UL/N Sec. 6, T21S, R36E

RICE Operating Company – Eunice Monument Eumont SWD System

Mr. Hansen:

Rice Operating Company (ROC) is the service provider (agent) for the EME Saltwater Disposal (SWD) System and has no ownership of any portion of the pipeline, well, or facility. The System is owned by a consortium of oil producers, System Parties, who provide all operating capital on a percentage ownership/usage basis.

#### **Background**

In 2001, ROC initiated work on the former N-6 junction box. The site is located in UL/N, Sec. 6, T21S, R36E. NM OSE records indicate that groundwater would likely be encountered at a depth of approximately 157 +/- feet. After the former junction box was removed, composite samples were collected from the sidewalls and the bottom of the resulting hole. The composite samples were sent to a commercial for analysis of chloride, TPH and BTEX, resulting in a sidewall chloride concentration of 427 mg/kg, a diesel range organics (DRO) concentration of 256 mg/kg and concentrations of gasoline range organics (GRO) and BTEX below detectable limits. The bottom composite resulted in a chloride concentration of 259 mg/kg, a DRO concentration of 80.6 mg/kg and concentrations of gasoline range organics (GRO) and BTEX below detectable limits. The excavation was backfilled to ground surface and contoured to the surrounding area. This site is located next to a lease road and driving surface; therefore, seeding was not necessary. A new, water-tight junction box was built over the same location.

The junction box site location map, final report, laboratory analysis, disposal manifests and current photodocumentation are attached.

#### Recommendations

Site investigation demonstrates that residual chloride and hydrocarbons in the vadose zone will not with reasonable probability contaminate groundwater in excess of NMOCD standards. This site meets the requirements of the NMOCD-approved Revised Junction Box Upgrade Work Plan (July 16, 2003). As such, ROC request termination of the regulatory file, or similar closure status.

Please contact me at (575)393-9174 if you have any questions or wish to discuss this site. Thank you for your time and consideration.


Sincerely,

**RICE Operating Company** 

Hack Conder

**Environmental Manager** 

enclosures



Site Location Map


RICE *Operating Company* (ROC) 112 West Taylor Hobbs, NM 88240 Phone: (575) 393-9174 Fax: (575) 397-1471

25	30	29	28	27	26	25	30   29
20 S 36E			20S 37E	34		30	20 S 38E 31 32
36	31	32	33	34	35	36	31 32
		1 100	1 4 10				
1 6	5	4 Hwy 175	1 1 3	2	11/	6	5
EME	= N-6	1.775	# 1 st st			* * * * * * * * * * * * * * * * * * *	
		1-1-1-7			1/->		
		11-1					
12 7	8	9	10	11	12	7	8
4	(			7 7 70		1 : 1	
			77		1		
13 18	- 17	16	- 15	14	13	18	37E
21 S 36E 2 S 35E	Hwy 176	$ c-\rangle$	- W + L	4			
				Home I		1	
24 19	20	21	22	23 MW 8	24	19	20 2
				1		1	in a second
I Find		<b>建</b> Z			7	C. W.	30
25 30	29	28	27	26	25	30	
		-1		35	36	31 EL	INICE, NM
36 \31	32	33	34	\ \*\ \*\ \*\ \*\ \*\ \*\ \*\ \*\ \*\ \	4.1		
1 6	5	- 4	3	2	1 2 1	1 6	5
22S 35E	1	223	36E			22	S 37E
12 1	8	9	10	11	. 12	77	8
. 51	NVIRONMEAN		T'A	-			N A



EME N-6

UL N SECTION 6 T-21-S R-36-E LEA COUNTY, NM





RICE *Operating Company* (ROC) 112 West Taylor Hobbs, NM 88240 Phone: (575) 393-9174 Fax: (575) 397-1471

### RICE OPERATING COMPANY JUNCTION BOX FINAL REPORT

BOX LOCATION

OLUD OVOTELL	LUNISTICAL	UNIT	SECTION	BOX LOC		00111707		DIMENDIONIO	<u> </u>
SWD SYSTEM				COUNTY	Length	DIMENSIONS Width	Depth		
EME	N-6	N	6	21S	36E	LEA	5' 5'		4'
LAND TYPE:	BLM	STATEX	FEEL	ANDOWNER			OTHER		
Depth to Groun	ndwater	157	feet	NMOCI	O SITE ASSE	SSMENT	RANKING S	SCORE:	0
Date Started		9-29-01	Date C	ompleted	12-7-00	OCD \	Vitness	NONE	
Soil Excavated		cubic yar	ds Ex	xcavation Le	ngth 5'	Width	5'	Depth	4' feet
Soil Disposed		cubic yar	ds C	Offsite Facility			Location	<del></del>	
NAL ANALY							Sample De		- · · · · · · · · · · · · · · · · · · ·
	BTEX and (	Chloride labo	oratory tes procedure	of bottom and t results comp s pursuant to	pleted by usin NMOCD guid	g an appro lelines.	oved lab an	d testing	
Sample Location	Benzene ma/ka	Tolu ma		Ethyl Benzene ma/ka	Total Xylenes mg/kg	E .	RO /ka	DRO ma/ka	Chlorides ma/ka
SIDEWALLS .	<0.005	T .	005	<0.005	<0.005		50	256	427
воттом	<0.005	<0.0	005	<0.005	<0.005	< !	50	80.6	259
eneral Descriptio		_	DITION AC	TION ON IT.		_ _	CHLOF	DEPTH	· · · · · · · · · · · · · · · · · · ·
							DEWALLS	2'	400
							воттом	6'	170
						_			
					-				
		<del> </del>			<del> </del>	_			
						_			
I HEREB	Y CERTIFY	THAT THE	-	TION ABOVE		ID COMPI	ETE TO TH	HE BEST O	F MY
TE	FEE	RUARY 14. 20	ر 001	<b>o</b> PRII	NTED NAME_	JAMES S	STURGILL		
NATURE	anıı.	Stus	ail	<del>/</del>	, —		NTAL TECHN	ICIAN	
			J	· · · · · · · · · · · · · · · · · · ·					:



PHONE (915) 673-7001 · 2111 BEECHWOOD - ABILENE, TX 79803

PHONE (505) 393-2326 . 101 E. MARLAND . HOBBS, NM 88240

ANALYTICAL RESULTS FOR RICE OPERATING CO. ATTN: JAMES STURGILL 122 W. TAYLOR HOBBS, NM 88240

FAX TO:

Receiving Date: 11/14/00
Reporting Date: 11/16/00
Project Number: NOT GIVEN

Project Name: N-6 EME

Project Location: UN SEC 6-T21S-R36E

Sampling Date: 11/14/00

Sample Type: SOIL

Sample Condition: COOL & INTACT

Sample Received By: AH

Analyzed By: BC

ETHYL TOTAL TOLUENE **XYLENES** BENZENE BENZENE LAB NO. SAMPLE ID (mg/Kg) (mg/Kg) (mg/Kg) (mg/Kg) 11/15/00 11/15/00-11/15/00. ANALYSIS DATE 11/15/00 <0.005 < 0.005 < 0.015 H5342-1 N-6-SIDE EME <0.005 <0.005 <0.005 < 0.015 H5342-2 N-8 BOTTOM EME <0.005 0.095. 0.087. 0.266 0,094 Quality Control -0,100 0.300 0.100 True Value QC 0,100 93.8 94.7 87.2 88.6 % Recovery 1:4 3.8 0.5 2.8 Relative Percent Difference

METHOD: EPA SW-848 8260

Date

H5342B,XLS



PHONE (915) 673-7001 - 2111 BEECHWOOD - ABILENE, TX 79803

PHONE (505) 393-2326 · 101 E. MARLAND · HOBBS, NM 88240

ANALYTICAL RESULTS FOR RICE OPERATING CO. ATTN: JAMES STURGILL 122 W. TAYLOR HOBBS, NM 88240 FAX TO:

Receiving Date: 11/14/00
Reporting Date: 11/15/00
Project Number: NOT-GIVEN

Project Name: N-8 EME

Project Location: UN-SEC 6-T21S-R36E

Sampling Date: 11/14/00

Sample Type: SOIL

Sample Condition: "COOL & INTACT

Sample Received By: AH Analyzed By: BC/AH

•	GRO	DRO	•
	(C <sub>6</sub> -C <sub>10</sub> )	(>C10-C28)	CIT
LAB NUMBER SAMPLE ID	(mg/Kg)	(mg/Kg)	(mg/Kg)

ANALYSIS DATE		11/14/00	11/14/00	11/15/00		
H5342-1-	142-1- N-8-SIDE EME		256	427		
H5342-2	N-6 BOTTOM EME	<50	80.6	259		
Quality Control		787	804	954		
True Value QC		-800	-800	1000		
% Recovery		98.3	100	95.4		
Relative Percer	it Difference	7.7	0.9	4.9		

METHODS: TPH-GRO & DRO: EPA-SW-846-8015 M; CIT Std. Methods 4500-CIB
\*Analyses performed on 1:4 w.v. aqueous extracts.

Chemist Chamist

Date


H5342A.XLS

#### CHAIN-OF-CUSTODY AND ANALYSIS REQUEST

ARDINAL LABORATORIES, INC.
2111 Beechwood, Abilene, TX 79603 101 East Marland, Hobbs, NM 88240

	(915) 673-7001 Fax (915) 673-7020	(505) 393-2326 Fax	((505) 393-2476										`		•	
Company Name:	15, CE DPERATING	BILLETO		ANALYSIS REQUEST												
Project Manager	: JAMES STURGIL	P.O. 株														
Address:	22 W. TAYIOZ	Company:				:										
<b>сну:</b> 110/0	State: $\bigcap M$ Zip	Attn:				ł										
Phone #:	Fax #:	Address:			1								,	İ		
Project #:	Project Owner:		City:		<u> </u>		İ						.			
Project Name:	N-6 EME		State: Zip:			l				· '						
Project Location	: UN-Sec 6 725	R36E	Phone #:				ļ									
Sampler Name:			Fax #:		][	•	l									
FOR LAB USE ONLY		MATRIX	PRESERV SAMP	ING			ļ									
	dWC	# CONTAINERS GROUNDWATER WASTEWATER SOIL CRUDE OIL				-				ļ						
	ğ	# CONTAINERS GROUNDWATER WASTEWATER SOIL CRUDE OIL SLUDGE			8015											
Lab I.D.	Sample I.D.	TAIN NDV	OTHER: ACID/BASE: OTHER: OTHER:													
	RAE RAE	# CONTA GROUND WASTEW SOIL CRUDE O	ACID/BA OTHER:		V		.									
1162119-	(a) (b) (b) (c) (c) (c) (c) (c) (c) (c) (c) (c) (c		5 8 5 DATE	TIME		_			<b> </b>	<del>                                     </del>	<del> </del>	<del> </del>	<del> </del>			
11-7-71%	N-6 BOFTOM EME		11/4/11	<u> </u>	L				<b> </b> -	ļ	<b> </b>		<del> </del>			
	IN TO BOTION EML	<del>  '                                   </del>	<del>                                     </del>	<del> </del>	$\vdash$				ļ	<b> </b>	<del> </del>					
		1-1-1-1-	<del>                                      </del>	-					<b> </b>	<del>                                     </del>	$\vdash$					
				<del>-</del>					<b></b>	l	<b> </b>	<del> </del>				<u> </u>
	The same state of the same sta				Ī		•			:	1					
·																
															<u> </u>	
DI EASE NOW-					<u> </u>				<u> </u>							<u> </u>
analyses. All claims including	of Damages. Cardinal's liability and client's exclusive remedy for any claim g those for negligence and any other cause whatsoever shall be deemed to profinel be liable for incidental or consequental damages, including without it	eal/red unless made in writing and rec	ceived by Cardinal within 30 days after co	rapietion of the app	Scable				30 (	daye past o	due at the r	ate of 24%		from the s	counts more original data	
affiliates or successors arisir	ng out of or religious to performance of services hereunder by Cardinal,	regardless of whether such claim is b				□Yet	, pq	No		Phone						
Sampler Relinquished: Date: Received By:				ılt:	☐ Yes		No No		Fax #:							
Hamla	TINU 1:30	1	0	REMARK	S:											
Relinquished By		eceived By: (Lab Sta	<b>M</b> · //	-						-						
-	Time: 10	JAMIN	N1 ///	1								•				
Delivered By	: (Circle One)	Sample Condit	tion CHECKED BY:	-												
Sampler - UPS		(Initials)														
		No No				·										
		A discount of the contract of														

<sup>†</sup> Cardinal cannot accept verbal changes. Please fax written changes to 505-393-2476.



## **Current Photodocumentation**

RICE *Operating Company* (ROC) 112 West Taylor Hobbs, NM 88240 Phone: (575) 393-9174 Fax: (575) 397-1471

#### EME N-6 (1R427-127) Unit Letter N, Section 6, T21S, R36E



Facing North 1/29/2013



Facing East 1/29/2013