[A] Location - Spacing Unit - Simultaneous Dedication \mathcal{NCRA} State [A] NSL NSP SD \square <			- Engineerin 1220 South St. Francis Dri	ve, Santa Fe, NM 87		
Application Acronyms: INSL-Non-Standard Location] [MSP-Mon-Standard Protection Unit] [SD-Simultaneous Dedication] [DNL-Non-Standard Location] [MSP-Mon-Standard Protection Unit] [SD-Simultaneous Dedication] [DNL-Downhole Commingling] [OLS - Off-Lease Storage] [OLM-Off-Lease Measurement] [WFX-Waterflood Expansion] [IPM-Self Water Disposal [IPML-Pressure Maintenance Expansion] [SDM-Self Water Disposal [IPFIN-Pressure Maintenance Expansion] [I] TYPE OF APPLICATION - Check Those Which Apply for [A] 30-039-31180 [A] Location - Spacing Unit - Simultaneous Dedication	TH					
[A] Decention - Specing Onn - Simultaneous Decication	Applic	[NSL-Non-Sta [DHC-Dow [PC-Pc	ndard Location] [NSP-Non-Sta nhole Commingling] [CTB-L col Commingling] [OLS - Off- [WFX-Waterflood Expansion] [SWD-Salt Water Dispose	Indard Proration Uni ease Commingling] Lease Storage] [C [PMX-Prossure Ma I]] [IPI-Injection Pr	t] [SD-Simultaneou [PLC-Pool/Lease ()LM-Off-Lease Meas Intenance Expansio essure Increase]	iommingling] urement] n]
 [B] Commingling - Storage - Measurement DHC □ CTB □ PLC □ PC □ OLS □ OLM [C] Injection - Disposal - Pressure Increase - Enhanced Oil Recovery □ WFX □ PMX □ SWD □ IPI □ EOR □ PPR [D] Other: Specify [2] NOTIFICATION REQUIRED TO: - Check Those: Which Apply, or □ Does Not Apply [A] □ Working, Royalty or Overriding Royalty Interest Owners [B] □ Offset Operators, Leaseholders or Surface Owner [C] □ Application is One Which Requires Published Legal Notice [D] Notification and/or Concurrent Approval by BLM or SLO U.S. Bureau of Land Management - Commissioner of Public Lands, State Land Office [E] □ For all of the above, Proof of Notification or Publication is Attached, and/or, [F] □ Waivers are Attached [3] SUBMIT ACCURATE AND COMPLETE INFORMATION REQUIRED TO PROCESS THE TYPE OF APPLICATION INDICATED ABOVE. [4] CERTIFICATION: I hereby certify that the information submitted with this application for administrative approval is accurate and complete to the best of my knowledge 1 also understand that no action will be taken on thi application until the required information and notifications are submitted to the Division. Note: Statement must be completed by an andividual with managerial and/or supervisory capacity. 	[1]		Location - Spacing Unit - Sin	nultaneous Dedication	30-03 N(RA	sq-31180 state
 [C] Injection - Disposal - Pressure Increase - Enhanced Oil Recovery WFX PMX SWD IPI EOR PPR [D] Other: Specify [D] Other: Specify [A] Working, Royalty or Overriding Royalty Interest Owners [B] Offset Operators, Leaseholders or Surface Owner [C] Application is One Which Requires Published Legal Notice [D] Notification and/or Concurrent Approval by BLM or SLO U.S. Bureau of Land Managament - Commissioner of Public Lands, State Land Office [E] For all of the above, Proof of Notification or Publication is Attached, and/or, [F] Waivers are Attached [3] SUBMIT ACCURATE AND COMPLETE INFORMATION REQUIRED TO PROCESS THE TYPE OF APPLICATION INDICATED ABOVE. [4] CERTIFICATION: I hereby certify that the information submitted with this application for administrative approval is accurate and complete to the best of my knowledge I also understand that no action will be taken on thi application until the required information and notifications are submitted to the Division. Note: Statement must be completed by an andividual with managerial and/or supervisory capacity. 			Commingling - Storage - Mer		· · · · · · · · · · · · · · · · · · ·	
 [B] □ Offset Operators, Leascholders or Surface Owner [C] □ Application is One Which Requires Published Legal Notice [D] □ Notification and/or Concurrent Approval by BLM or SLO U.S. Bureau of Land Management Commissioner of Public Lands, State Land Office [E] □ For all of the above, Proof of Notification or Publication is Attached, and/or, [F] □ Waivers are Attached [3] SUBMIT ACCURATE AND COMPLETE INFORMATION REQUIRED TO PROCESS THE TYPE OF APPLICATION INDICATED ABOVE. [4] CERTIFICATION: I hereby certify that the information submitted with this application for administrative approval is accurate and complete to the best of my knowledge. I also understand that no action will be taken on the application until the required information and notifications are submitted to the Division. Note: Statement must be completed by an individual with managerial and/or supervisory capacity. 		[C]				ECE!
 [B] □ Offset Operators, Leascholders or Surface Owner [C] □ Application is One Which Requires Published Legal Notice [D] □ Notification and/or Concurrent Approval by BLM or SLO U.S. Bureau of Land Management Commissioner of Public Lands, State Land Office [E] □ For all of the above, Proof of Notification or Publication is Attached, and/or, [F] □ Waivers are Attached [3] SUBMIT ACCURATE AND COMPLETE INFORMATION REQUIRED TO PROCESS THE TYPE OF APPLICATION INDICATED ABOVE. [4] CERTIFICATION: I hereby certify that the information submitted with this application for administrative approval is accurate and complete to the best of my knowledge. I also understand that no action will be taken on the application until the required information and notifications are submitted to the Division. Note: Statement must be completed by an individual with managerial and/or supervisory capacity. 		[D]	Other: Specify			
 [B] □ Offset Operators, Leaseholders or Surface Owner [C] □ Application is One Which Requires Published Legal Notice [D] □ Notification and/or Concurrent Approval by BLM or SLO U.S. Bureau of Land Management - Commissioner of Public Lands, State Land Office [E] □ For all of the above, Proof of Notification or Publication is Attached, and/or, [F] □ Waivers are Attached [3] SUBMIT ACCURATE AND COMPLETE INFORMATION REQUIRED TO PROCESS THE TYPE OF APPLICATION INDICATED ABOVE. [4] CERTIFICATION: I hereby certify that the information submitted with this application for administrative approval is accurate and complete to the best of my knowledge. I also understand that no action will be taken on the application until the required information and notifications are submitted to the Division. Note: Statement must be completed by an individual with managerial and/or supervisory capacity. 	[2]					
 [D] Notification and/or Concurrent Approval by BLM or SLO U.S. Bureau of Land Management - Commissioner of Public Lands, State Land Office [E] For all of the above, Proof of Notification or Publication is Attached, and/or, [F] Waivers are Attached [3] SUBMIT ACCURATE AND COMPLETE INFORMATION REQUIRED TO PROCESS THE TYPE OF APPLICATION INDICATED ABOVE. [4] CERTIFICATION: I hereby certify that the information submitted with this application for administrative approval is accurate and complete to the best of my knowledge. I also understand that no action will be taken on thi application until the required information and notifications are submitted to the Division. Note: Statement must be completed by an Individual with managerial and/or supervisory capacity. 		[B]	Offset Operators, Leasel	olders or Surface Ov	vner	
U.S. Bureau of Land Management - Commissioner of Public Lands, State Land Office [E] For all of the above, Proof of Notification or Publication is Attached, and/or, [F] Waivers are Attached [3] SUBMIT ACCURATE AND COMPLETE INFORMATION REQUIRED TO PROCESS THE TYPE OF APPLICATION INDICATED ABOVE. [4] CERTIFICATION: I hereby certify that the information submitted with this application for administrative approval is accurate and complete to the best of my knowledge. I also understand that no action will be taken on thi application until the required information and notifications are submitted to the Division. Note: Statement must be completed by an individual with managerial and/or supervisory capacity.		[C]	Application is One White	ch Requires Publishe	d Legal Notice	
 [F] Waivers are Attached [3] SUBMIT ACCURATE AND COMPLETE INFORMATION REQUIRED TO PROCESS THE TYPE OF APPLICATION INDICATED ABOVE. [4] CERTIFICATION: I hereby certify that the information submitted with this application for administrative approval is accurate and complete to the best of my knowledge. I also understand that no action will be taken on the application until the required information and notifications are submitted to the Division. Note: Statement must be completed by an individual with managerial and/or supervisory capacity. 		[D]	Notification and/or Cond U.S. Bureau of Land Management - C	current Approval by I ommissioner of Public Lands, S	BLM or SLO tate Land Office	
 [3] SUBMIT ACCURATE AND COMPLETE INFORMATION REQUIRED TO PROCESS THE TYPE OF APPLICATION INDICATED ABOVE. [4] CERTIFICATION: I hereby certify that the information submitted with this application for administrative approval is accurate and complete to the best of my knowledge. I also understand that no action will be taken on the application until the required information and notifications are submitted to the Division. Note: Statement must be completed by an addividual with managerial and/or supervisory capacity. Note: Statement must be completed by an addividual with managerial and/or supervisory capacity. Note: Statement must be completed by an addividual with managerial and/or supervisory capacity. Note: Statement must be completed by an addividual with managerial and/or supervisory capacity. Note: Statement must be completed by an addividual with managerial and/or supervisory capacity. Note: Statement must be completed by an addividual with managerial and/or supervisory capacity. Note: Statement must be completed by an addividual with managerial and/or supervisory capacity. Note: Statement must be completed by an addividual with managerial and/or supervisory capacity. Note: Statement must be completed by an addividual with managerial and/or supervisory capacity. Note: Statement must be completed by an addividual with managerial and/or supervisory capacity. Note: Statement must be completed by an addividual with managerial and/or supervisory capacity. Note: Statement must be completed by an addividual with managerial and/or supervisory capacity. Note: Statement must be completed by an addividual with managerial and/or supervisory capacity. Note: Statement must be completed by an addividual with managerial and/or supervisory capacity. Note: Statement must be completed by an addividual with managerial and/or supervisory capacity. 		[E]	For all of the above, Pro	of of Notification or	Publication is Attach	ed, and/or,
OF APPLICATION INDICATED ABOVE. [4] CERTIFICATION: I hereby certify that the information submitted with this application for administrative approval is accurate and complete to the best of my knowledge. I also understand that no action will be taken on the application until the required information and notifications are submitted to the Division. Note: Statement must be completed by an individual with managerial and/or supervisory capacity. John Austin Akers Vice President of Lind		[F]	Waivers are Attached		* *	
approval is accurate and complete to the best of my knowledge. I also understand that no action will be taken on the application until the required information and notifications are submitted to the Division. Note: Statement must be completed by an individual with managerial and/or supervisory capacity. John Austin Akers	[3]				REQUIRED TO PR	OCESS THE TYPE
John Austin Akers	approv	al is accurate a	and complete to the best of my l	cnowledge/ I also un	derstand that no acti	
John Austin Akers Vice President of Land S [3]		Note	: Statement must be completed by a	n Individual with manage	erial and/or supervisory	capacity.
				T		

District 1 1623 N. French Drive, Hobbs, NM 88240

1220 S. St. Francis Dr., Santa Fe, NM 87505

District II 811 S. First St., NM 88210

#6F

Well No.

Oil Conservation Division 1220 South St. Francis Dr. Santa Fe, New Mexico 87505

State of New Mexico

Energy, Minerals and Natural Resources Department

Form C-107A Revised August 1, 2011

APPLICATION TYPE Single Well Establish Pre-Approved Pools EXISTING WELLBORE

___Yes __x_No

Logos Operating, LLC

4001 N. Butler, Bldg 7101 Farmington, NM 87401

cc. NM 87410

APPLICATION FOR DOWNHOLE COMMINGLING

Address

Operator NCRA State

Lease

District III

District IV

Unit Letter F, Section 16, T24N, R6W Unit Letter-Section-Township-Range

County

Rio Arriba

OGRID No._289408__ Property Code_310176__ API No.__ 30-039-31180___ Lease Type: __ _Federal _X_State ___ Fee

DATA ELEMENT	UPPER ZONE	INTERMEDIATE ZONE	LOWER ZONE
Pool Name	Devils Fork Mesa Verde		Devils Fork Gallup
Pool Code	17620		17610
Top and Bottom of Pay Section (Perforated or Open-Hole Interval)	Est: 4502: 4514:		Est. 15280: 5790:
Method of Production (Flowing or Artificial Lift)	Pumping		Pumping
Bottomhole Pressure (Note: Pressure data will not be required if the bottom performation in the lower zone is within 150% of the depth of the top performation in the upper zone)	Estal 900 psi		Esti 2400 pši
Oil Gravity or Gas BTU (Degree API or Gas BTU)	Est. Oil Graviry 44.8 1350 BTU Gas 🖌		Est. Oil Gravity 39 1289.4 BTU Gas
Producing, Shut-In or New Zone	New Zone		New Zone
Date and Oil/Gas/Water Rates of Last Production. (Note: For new zones with no production history, applicant shall be required to attach production estimates and supporting data.)	Rates: Est. 25 bond, Est. 75 mcfd		Rates: Est. 50 bopd, Est. 125 mcfd
Fixed Allocation Percentage (Note: If allocation is based upon something other than current or past production, supporting data or explanation will be required.)	The allocation of produced volumes will be based on flowback results and offset production data from the NCRA Nos. 1 and 4		The allocation of produced volumes will be based on flowback results and offset production data from the NCRA Nos. 1 and 4

ADDITIONAL DATA

Are all working, royalty and overriding royalty interests identical in all commingled zones? If not, have all working, royalty and overriding royalty interest owners been notified by certified mail?	YesX No Yes No
Are all produced fluids from all commingled zones compatible with each other?	YesXNo
Will commingling decrease the value of production?	Yes NoX
If this well is on, or communitized with, state or federal lands, has either the Commissioner of Public Lands or the United States Bureau of Land Management been notified in writing of this application?	YesX No
NMOCD Reference Case No. applicable to this well: Case No. 5331- Order No. R-4882: Approved in 1975	
	•

Attac	hments:

C-102 for each zone to be commingled showing its spacing unit and acreage dedication. Production curve for each zone for at least one year. (If not available, attach explanation.) For zones with no production history, estimated production rates and supporting data. Data to support allocation method or formula. Notification list of working, royalty and overriding royalty interests for uncommon interest cases.

Any additional statements, data or documents required to support commingling.

PRE-APPROVED POOLS

If application is to establish Pre-Approved Pools, the following additional information will be required:

List of other orders approving a	lownhole commingling within the p	proposed Pre-Approved Pools	
List of all operators within the			
Proof that all operators within t	he proposed Pre-Approved Pools w	ere provided notice of this application.	
Bottomhole pressure data.	1.1	<u>.</u>	
I hereby certify that the info	rmarion above is type and comp	lete to the best of my knowledge and belief.	····.
SIGNATURE	harmon	TITLE:_VP of LandDATE5/31/2013	
TYPE OR PRINT NAME	John Austin Akers	TELEPHONE NO. (303) 550-187	7

E-MAIL ADDRESS aakers@logosresourcesllc.com



4001 N. Butler Blvd. Bldg 7101 Farmington, NM 87401 Phone: (832) 794-1355 Fax: (303) 974-1767

May 31, 2013

NMSLO- Oil and Gas Division/Minerals 310 Old Santa Fe Trail Santa Fe, NM 87501

Re: Logos Operating, LLC Regulatory documents

To whom it may concern:

Enclosed please find one courtesy copy of the following documents which were mailed to the New Mexico Oil Conservation Division on May 31, 2013:

- C107A: Downhole Commingle Form for NCRA State 6F well
- C107A: Downhole Commingle Form for NCRA State 7A well

Please contact me with any questions or concerns you may have regarding these documents.

Very truly yours, /

John Austin Akers

John Austin Akers Vice President of Land 303-550-1877



4001 N. Butler Ave, Bidg 7101 Farmington, NM 87401 Phone: (505) 215-8215 Fax: (303) 974-1767

Date: May 31, 2013

To: NMOCD

Re: NCRA 6F - Downhole Commingle Allocation

Dear NMOCD,

Logos Operating, LLC (OGRID 289408) proposes to downhole commingle the NCRA 6F (API 30-039-31180) Devils Fork Gallup and Devils Fork Mesa Verde formations. The NCRA 6F commingle proposal is based on the success obtained in the offset NCRA #1 (API 30-039-05486) and NCRA #4 (API 30-039-82326) which were commingled in the Devils Fork Gallup and Devils Fork Mesa Verde formations based on the pre-approved comingle order No. R-4882

The allocation formula will be based on results obtained from the flowback operations after completion and based on the provisions of R-4882

Regards,

John Austin Akers Vice President of Land

District I State of New Mexico 1055 N. Franch Dr., Hobbs, NM 88340 State of New Mexico Phone: (57) 393-0161 Fue: (57) 393-0720 Energy, Minerals and Natural Resources 811 S. Frent St., Anneis, NM 88340 Oil Conservation Division Phone: (57) 414-0720 Dill Conservation Division Phone: (50) 34-6173 1220 S. St Francis Dr. Phone: (50) 47-63470 Santa Fe, NM 87505 Phone: (50) 47-63470 Will L OCCATION AND ACCE ACCE DEDICATION PLAT

Form C-102 August 1, 2011 Permit 161\$80

WELL LOCATION AND ACREAGE DEDICATION PLAT

1. API Number 30-039-31180 4. Property Code	2. Pool Code 17620	3. Poel Name FORK MESAVERDE	
4. Property Code	5. Property	6. Well No.	
310176	NCRA ST	006	
7. OGRID No.	5. Operator	9. Elevation	
289408	LOGOS OPERA	6735	

10. Surface Location

F 16 24N 06W F 2240 N 2172 W RIO AR	ł	UL - Lot		Township			Feet From		Faet From		County
	1	F	16	24N	06W	F	2240	N	2172	W	RIO ARRI

UL - Lot	Section	Township	Range	Lot	Ide	Feet From	N/S L	ine	Faat From	E/W Line	County
	cated Acres	13.	Joint or Infill		14	Consolidation (Code			15. Order No.	

NO ALLOWABLE WILL BE ASSIGNED TO THIS COMPLETION UNTIL ALL INTERESTS HAVE BEEN CONSOLIDATED OR A NON-STANDARD UNIT HAS BEEN APPROVED BY THE DIVISION

OPERATOR CERTIFICATION by certify that the information contained herein is decomplete to the best of only knowledge and belief, at this organization either owns a working interest varied mineral interest in the land including the red bottom hole location(s) or har a right to drill if at this location pursues to a constrait with an of such a mineral or working interest, or to a ary pooling agreement or a compulsory pooling heretofore entered by the division ed By: DAVID PAUL GONZALES VICE PRESIDENT OF OPERATIONS 2/8/2013
SURVEYOR CERTIFICATION by certify that the well location shown on this plat toned from field noise of actual surveys made by under my supervision, and that the same is true mreer to the best of my bolng! red By: David Russell of Survey: 12/11/2012

District I State of New Mexico 16253 Franch Dr., Hobbs, Md 8236 State of New Mexico Phone (375) 935-0161 Fax: (375) 335-0720 Energy, Minerals and Natural Resources 811 S. Frank S., Atmin, NM 8210 Oil Conservation Division Phone (375) 945-0123 Fax: (375) 345-0720 Division Dimmer III 1220 S. St Francis Dr. Phone (355) 94-6172 Fax: (305) 314-6170 Santa Fe, NM 87505 Phone (355) 94-6170 Fax: (305) 416-61642 Santa Fe, NM 87505

Form C-102 August 1, 2011 Permit 161580

WELL LOCATION AND ACREAGE DEDICATION PLAT

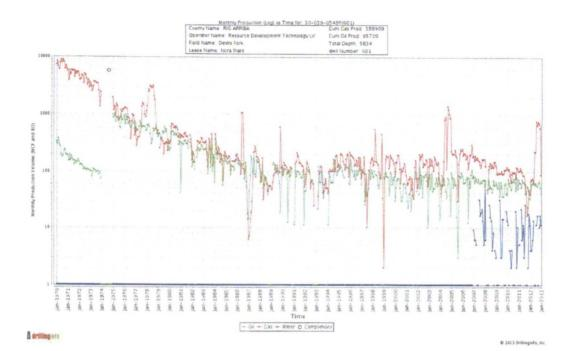
1. API Number	2. Pool Code		3. Poel Name		
30-039-31180	17610		K GALLUP (ASSOCIATED)		
4. Property Code	5. Prope	ny Name	6. Well No.		
310176	NCRA	STATE	006		
7. OGRID No.	8. Open		9. Elevation.		
289408	LOGOS OPEJ		6735		
289408		EATING, LLC	6735		

		11	Bottom	Hole Lou	ation If Di	forent Fro	m Surface		
F	16	24N	06W	F	2240	N	2172	W	RIO ARRIBA
UL - Lot	Section	Township	Range	Lot Idn	Feet From	N'S Line	Feet From	E W Line	Country

		11.	Bottom	Hole Loo	ation If Di	fferent Fro	om Surface		
UL - Lot	Section	Township	Range	Lot Ide	Feet From	N S Line	Fast From	E.W.Line	County
	cated Acres 0.00	13. 3	ioint ar Indill	14	Consolidation	Code		15. Order No.	

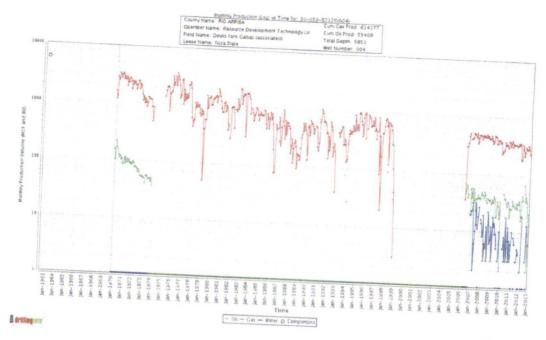
NO ALLOWABLE WILL BE ASSIGNED TO THIS COMPLETION UNTIL ALL INTERESTS HAVE BEEN CONSOLIDATED OR A NON-STANDARD UNIT HAS BEEN APPROVED BY THE DIVISION

•	OPERATOR CERTIFICATION I have by certify that the information contained herein is true and complete to the best of my knowledge and beliefy and that this organization either owns: a working buterest or unleased mineral interest in the land including the proposal bottom hole location(s) or has a right to drill this well at this location pursuant to a contract with an owner of such a mineral or working interest, or to a voluntary pooling agreement or a computory pooling order heretofore entered by the division. E-Signed By: DAVID PAUL GONZALES Title: VICE PRESIDENT OF OPERATIONS Dure: 28-0013
	I hereby certify that the well location shown on this plat was plotted from field notes of actual surveys made by me or under my supervision, and that the same is true and correct to the basi of my bellaf.
	Surveyed By: David Russell
	Date of Survey: 12/11/2012
	Certificate Number: 10201



1 of 1

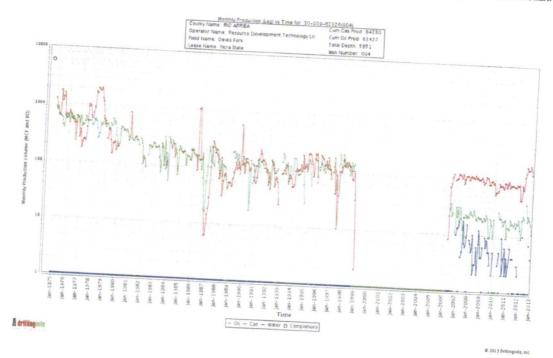
5/31/2013 12:00 PM



@ 2013 Drittingtofe, Inc.

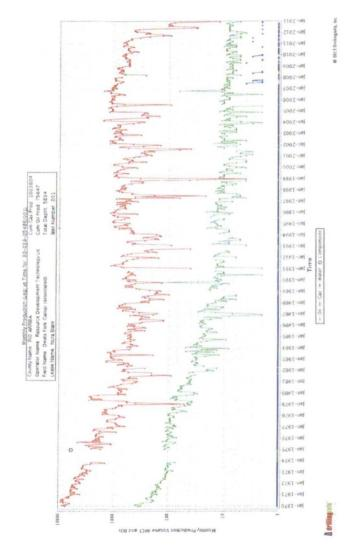
1 of 1

5/31/2013 12:01 PM



l of 1

5/31/2013 12:01 PM



5/31/2013 11:59 AM

l of l