<u>District I</u> 1625 N. French Dr., Hobbs, NM 88240 District II 811 S. First St., Artesia, NM 88210 District III
1000 Rio Brazos Road, Aztec, NM 87410 District IV 1220 S. St. Francis Dr., Santa Fe, NM 87505

State of New Mexico **Energy Minerals and Natural Resources**

Oil Conservation Division 1220 South St. Francis Dr. Santa Fe, NM 87505

NM OIL CONSERVATION

ARTESIA DISTRICT


Form C-141

Revised August 8, 2011 OCT 17 2014

Submit 1 Copy to appropriate District Office in accordance with 19.15.29 NMAC.

Release Notification ar	nd Corrective Action
-------------------------	----------------------

NAB142	933:3	358		A		OPERA'	ΓOR			al Report	F	Final Report
Name of Co				200737	(Contact: Tony Savoie						
Address: 52	2 W. Meri	nod, Suite 7	04 Carlst	oad, N.M. 88220	1	Telephone 1	No. 575-887-732	29				
Facility Nan	ne: James	Ranch Unit	#48		F	Facility Typ	e: Exploration a	and Pro	duction			
Surface Owner: Federal Mineral Owner: F						Federal API No. 30-015-27791						
Surface Owiler. Federal Milicial Owiler. 1						Cucrai			7111110	- 30 013 27	771	
				LOCA	TION	OF RE	LEASE					
Unit Letter M	Township 22S	Feet from the 900	North/S Sout	South Line Feet from the 330		East/West Line West		County Eddy				
				Latitude N 32.4	02359	_Longitud	e <u>W 103.84216</u>	7				
				NAT	URE (OF REL	EASE					
Type of Relea	ase: Crude	oil and Produc	ced Water			1	Release: 6 Bbls.			Recovered: 2	Bbls. O	il and 56
							s. Produced water		Bbls water			10/15/14
Source of Rel	lease: Produ	iced water tan	1k			10/15/14 ti	lour of Occurrenc me unknown		approxim	Hour of Disc ately 10:00 a	ı.m	10/15/14 at
Was Immedia	ate Notice (Whom? NMOCI	D Mike I	Bratcher ar	nd Heather Pa	atterson	
		\boxtimes	Yes L	No Not Re	quired	BLM Jim	Amos					
By Whom? T	ony Savoie	<u> </u>				Date and F	lour: 10/15/14 at 3	3:25 p.m).			
Was a Water		hed?					olume Impacting t					
] Yes ⊠] No								
If a Watercou	irse was Im	pacted, Descr	ibe Fully.	k		l	* *					
Describe Cau	se of Probl	em and Reme	dial Actio	n Taken.*The wate	er transf	er pump faile	ed to start due to b	olow fus	es in the co	ontrol panel.		
The fuses we	re replaced	and the pump	was retur	ned to normal ope	ration.							
		and Cleanup A										
				earthen containme								
				around the tanks. mpacted by the rel								
racinty, the te	anks will be	Tomo voa una	ine area i	inputited by the re-	- Cuse VIII	n oe ereanea	up in accordance	to the .				garaerinesi
				is true and compl								
				nd/or file certain re ce of a C-141 repo								
				investigate and re								
or the environ	iment. In a	ddition, NMC	OCD accep	otance of a C-141 r								
federal, state,	or local lav	ws and/or regu	ulations.									
							OIL CON	<u>SERV</u>	<u>ATION</u>	<u>DIVISIO</u>	<u>N</u>	
Signature:		Danie	ب					J. 1	# J			
Approved by Environmental Specialist:							BULEY_					
Printed Name	e: Tony Sav	oie						<u> </u>				
Title: Waste	Managemer	nt and Remedi	iation Spe	cialist	A	Approval Da	te: 10/20/14	- _I	Expiration	Date:		
E-mail Addre	ess: tasavoie	e@basspet.com	m			Conditions o	f Approval:					
		· · · · · · · · · · · · · · · · · · ·		Dhana, 422 556 93	Re	mediation	n per O.C.D. 🖪	lules 8	Guideii	nestached	Ш	
Date: 10/17/ Attach Addit		ets If Necess		Phone: 432-556-8		TER THA	MEDIATION P		JAL NU	'		
		2RP-1/			<u> </u>	NEN INA	14 1 14 (A) 1-				1)	RP-1556



FIELD SPILL REPORT

Distribution List: CJ Barry, TA Savoie, RL Gawlik, JR Smitherman, SF Johnson, FD Schoch, G Fletcher, J Fuqua, A Ruth, A Thompson, S Walters, B Blevins, G Goodgame

DATE: October 15, 2014

LOCATION OF SPILL SITE: JRU 48 Battery API 30-015-27791 (M-12-22S-30E)

GPS COORDINATES (Lat & Long): 32.402359 -103.842167

ESTIMATED VOLUMES (Oil & Water Separately):

*If BBLs Recovered are not available at time of Initial Report: Send in Followup report when numbers are known

			*BBIs	Net	1		*BBIs	
Volume spilled:		BBIs Spilled	Recovered	Spilled		BBIs Spilled	Recovered	Net Spilled
On ground /or earth berm -	Oil:	6	2	4	Water:	73	56	17
Contained in impervious liner -	Oil:			0	Water:			0
Total:	Oil:	6	2	4	Water:	73	56	17


DESCRIPTION (What happened?):


Water transfer pump went down on electrical failure (blown panel fuse). Pump was returned to normal operation.


SPILL RESPONSE (How was the spill cleaned up?):

Vacuum truck recovered 2 BBL Oil & 56 bbl PW. EH&S was notified same day and was on-site first thing 10-16-14. The BLM and OCD were notified 10-15-14 at 3:25 PM by TS.

PICTURE ATTACHMENT:







Patterson, Heather, EMNRD

From:

Savoie, Tony A. <TASavoie@BassPet.Com>

Sent:

Wednesday, October 15, 2014 3:40 PM

To:

Patterson, Heather, EMNRD

Subject:

Fwd: JRU-48

Sorry I left u off the first msg

Sent from my iPhone

Begin forwarded message:

From: <TASavoie@BassPet.Com<mailto:TASavoie@BassPet.Com>>

Date: October 15, 2014 3:25:38 PM MDT

To: "mike.bratcher@state.nm.us<mailto:mike.bratcher@state.nm.us>"

<mike.bratcher@state.nm.us<mailto:mike.bratcher@state.nm.us>>, Jim Amos

<James Amos@blm.gov<mailto:James Amos@blm.gov>>

Cc: Bradley Blevins < BBlevins@BassPet.Com<mailto:BBlevins@BassPet.Com>>, Robert Gawlik

<RGawlik@BassPet.Com<mailto:RGawlik@BassPet.Com>>

Subject: JRU-48

We ran the tanks over at the JRU-48, vacuum truck recovered 2 bbls oil and 58 bbls pw Bradley will review tomorrow and get an estimate on what soaked into the ground inside the dirt containment Thanks Tony

Sent from my iPhone

2RP-2556