ABOVE THIS LINE FOR DIVISION USE ONLY

NEW MEXICO OIL CONSERVATION DIVISION



- Engineering Bureau -1220 South St. Francis Drive, Santa Fe, NM 87505

		ADMINISTRATIVE APPLICA			
		IANDATORY FOR ALL ADMINISTRATIVE APPLICATIONS FO WHICH REQUIRE PROCESSING AT THE DIVIS		SION RULES AND R	EGULATIONS
Appil	[DHC-Dow [PC-Po	ndard Location] [NSP-Non-Standard Proration Inhole Commingling] [CTB-Lease Comming Info Commingling] [OLS - Off-Lease Storage	ling] [PLC-Pool/Le] [OLM-Off-Lease re Maintenance Exp lon Pressure Increase [PPR-Positive Prod	ease Comming Measurement] pansion] se] luction Respor	ling] se]
[1]	TYPE OF A	PPLICATION - Check Those Which Apply fo	IIAI	15L 7-	
	[A]	Location - Spacing Unit - Simultaneous Ded ☑ NSL ☐ NSP ☐ SD	2.	2853	duction com
	Check	c One Only for [B] or [C]	,~Hib	SC45 081	935 pm 540
	[B]	Commingling - Storage - Measurement DHC CTB PLC PC		OLM 30-6	935 pn 5tm 144 125 - 4250
	[C]	Injection - Disposal - Pressure Increase - Enl WFX PMX SWD II	nanced Oil Recovery	DDD FOU	
	[D]	Other: Specify	· · · · · · · · · · · · · · · · · · ·	_ Spr	+6 Bone 1715 55610
[2]	NOTIFICAT [A]	TON REQUIRED TO: - Check Those Which Working, Royalty or Overriding Royalt		ot Apply	55610
	[B]	☐ Offset Operators, Leaseholders or Surfa	ice Owner		
	[C]	Application is One Which Requires Pul	olished Legal Notice		
	[D]	Notification and/or Concurrent Approv. U.S. Bureau of Land Management - Commissioner of Public	al by BLM or SLO Lends, State Lend Office		
	[E]	For all of the above, Proof of Notification	on or Publication is A	Attached, and/o	r,
	[F]	Waivers are Attached			
[3]		CURATE AND COMPLETE INFORMAT ATION INDICATED ABOVE.	ION REQUIRED T	O PROCESS	THE TYPE
	oval is accurate a	TION: I hereby certify that the information su and complete to the best of my knowledge. I a equired information and notifications are submi	lso understand that n	plication for ad o action will b	ministrative e taken on this
	Note	: Statement must be completed by an individual with r	managerial and/or super	visory capacity.	
	nnifer L. Bradfute	2 STOT		Attorney	4/03/15
Print	or Type Name	Signature	Title		Date
			jlb@mo e-mail Address	odrall.com	



April 3, 2015

Jennifer L. Bradfute 505.848.1845 Fax: 505.848.1882 jlb@modrall.com

David Catanach
Oil Conservation Division
New Mexico Department of Energy,
Minerals and Natural Resources
1220 South Saint Francis Drive
Santa Fe, New Mexico 87505

Re: Application of Matador Production Company for administrative approval of an unorthodox well location for its Hibiscus State 08-19S-35E RN #124H Well (API 30-025-42502) located in the E/2N/2 of Section 8, Township 19S, Range 35 East, N.M.P.M., Lea County, New Mexico.

Dear Mr. Catanach:

Matador Production Company (OGRID No. 228937) seeks administrative approval of an unorthodox well location for its **Hibiscus State 08-19S-35E RN #124H** Well (API 30-025-42502) to be completed within the Scharb; Bone Springs Pool (Pool Code 55610) underlying Section 8, Township 19S, Range, 35E, Lea County, New Mexico. Attached as **Exhibit A** is a C-102 for the well. This well is a horizontal well that will be drilled as follows:

- Surface Hole Location: 200 feet from the South line and 352 feet from the East line of Section 5 (Unit P);
- <u>First Perforation Point</u>: 330 feet from the North line and 350 feet from the East line of Section 8 (Unit A);
- Last Perforation Point: 330 feet from the South line and 350 feet from the East line of Section 8 (Unit P); and
- Bottom Hole Location: 260 feet from the South line and 350 feet from the East line of Section 8.

Matador Production Company is requesting this NSL in order to efficiently produce its interests in Section 8. The Special Pool Rules, governed by Division Order R-2589, as amended, for the Scharb-Bone Spring Pool require 80-acre spacing units and wells to be located more than 460 feet from the section line. As a result, the completed interval for this well encroaches on

Modrall Sperling Roehl Harris & Sisk P.A.

Bank of America Centre 500 Fourth Street NW Suite 1000 Albuquerque, New Mexico 87102

PO Box 2168 Albuquerque, New Mexico 87103-2168

Tel: 505.848.1800 www.modrall.com the spacing units in the SE/4 SE/4 of Section 5 (Unit P), the W/2 W/2 of Section 9 (Units D, E, L and M) and the NE/4 NE/4 of Section 17 (Unit A). In addition, notice is being given to affected persons in the spacing units covering the SW/4 SW/4 of Section 4 (Unit M) and the NW/4 NW/4 of Section 16 (Unit D). Exhibit B is a land plat for Section 8 that shows the proposed Hibiscus State 08-19S-35E RN #124H Well in relation to adjoining units and existing wells.

Exhibit C is a list of the parties affected by the encroachment to the North and the South. Each of these parties have been provided notice of this application by certified mail, return receipt requested, advising them that if they have any objection to this well, it must be filed with the New Mexico Oil Conservation Division within 20 days of the mailing of this notice. In addition, a copy of this application has also been provided to the New Mexico State Land Office.

Your attention to this matter is appreciated.

Sincerely,

Jennifer L. Bradfute

Attorney for Matador Production

Company

cc: New Mexico State Land Office

Post Office Box 1148

Santa Fe, New Mexico 87504

District 1
1623 N. French Dr., Hobbs, NM 88240
Phone: (375) 393-6161 Fex: (575) 393-0720
District II
811 3, First St., Artesia, NM 88210
Phone: (575) 748-1283 Fex: (575) 748-9720
District III
1000 Rio Brazos Road, Azeo, NM 87410
Phone: (505) 334-6178 Fex: (505) 334-6170
District IV
1220 S, SI. Francis Dr., Sante Fe, NM 87505
Phone: (505) 476-3460 Fex: (505) 476-3462

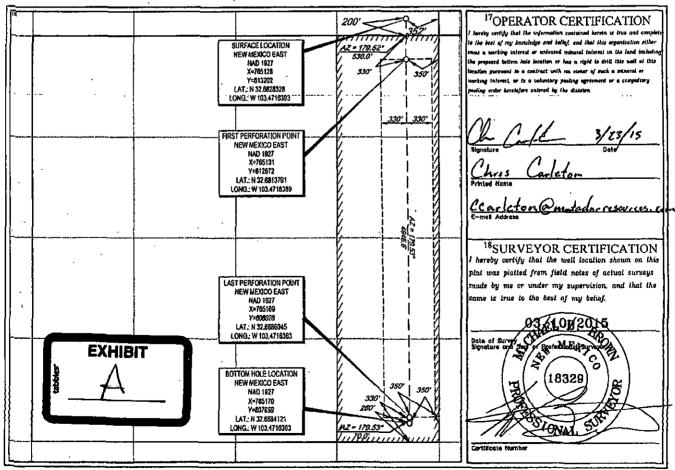
State of New Mexico Energy, Minerals & Natural Resources Department OIL CONSERVATION DIVISION 1220 South St. Francis Dr. Sante Fe, NM 87505

FORM C-102 Revised August 1, 2011 Submit one copy to appropriate District Office

AMENDED REPORT

WELL LOCATION AND ACREAGE DEDICATION PLAT API Number SCHARB;BONE SPRING ჳი ~ი⊋ 55610 Well Number #124H HIBISCUS STATE COM 08-19S-35E RN OGRID No. Operator Name Elevation MATADOR PRODUCTION 3849 COMPANY ¹⁰Surface Location East/West fine Feel from the UL or lot no. Section Township Lot (dn Feet from the Rauge 200' SOUTH 352' LEA P 19-S 35-E EAST Feet from the East/West ! UL, or lot no. Feet from the North/South lin 350' 8 19-S 35-E 260' SOUTH EAST LEA Dedicated Acres Joint or Infill Order No. 160.00

No allowable will be assigned to this completion until all interests have been consolidated or a non-standard unit has been approved by the division.



SASURVEYMATADOR_REBOURCESHIDISCUS_COM_STATE_68-198-35E_RN_1204H;FINAL_PRODUCTS\LO_HBISCUS_STATE_COM_68_199_35E_RN_124H;DW3-3/19/2015-7:10:29 PM jitovali

List of Surrounding Operators and Lessees & Ownership Plat

Area of Interest: E2E2 Section 8 T19S R35E Lea County, New Mexico Completion Date: 3/25/2015

<u>B</u>

Lands:

SE/4 Section 5, Township 19S, Range 35E

Lessee:

MRC Permian

5400 LBJ Freeway Suite 1500

Dallas, TX 75240

<u>C</u>

Lands:

SW/4 SW/4 Section 4, Township 19S, Range 35E

Lessee:

Pubco Petroleum Corp.

PO Box 869

Albuquerque, NM 87103

D

Lands:

SE/4 NW/4 Section 9, Township 19S, Range 35E 80 acres 30-015-28195 Scharb

9 #002 (Holding Units E and F)

Operator:

Linn Operating

600 Travis, Suite 5100 Houston, TX 77002

Lands:

N/2 NW/4 Section 9, Township 19S, Range 35E

Lessee:

MRC Permian

5400 Lynn B. Johnson Suite 1500

Dallas, TX 75240

Lands:

W/2 SW/4, SW/4NW/4 Section 9, Township 19S, Range 35E

Lessee:

Thomas Clifton 1201 FNB Building Midland, TX 79701


Lands:

 \mathbf{E}

NW/4 NW/4 Section 16, Township 19S, Range 35E

Lessee:

Adventure Exploration Partners LLC



PO Box 11354 Midland, TX 79702

<u>F</u>

Lands:

N/2 NE/4, Section 17, Township 19S, Range 35E

Lessee:

COG Operating LLC 600 W. Illinois Ave Midland, TX 79701

Lands:

NE/4 NE/4 Section 17, Township 19S, Range 35E

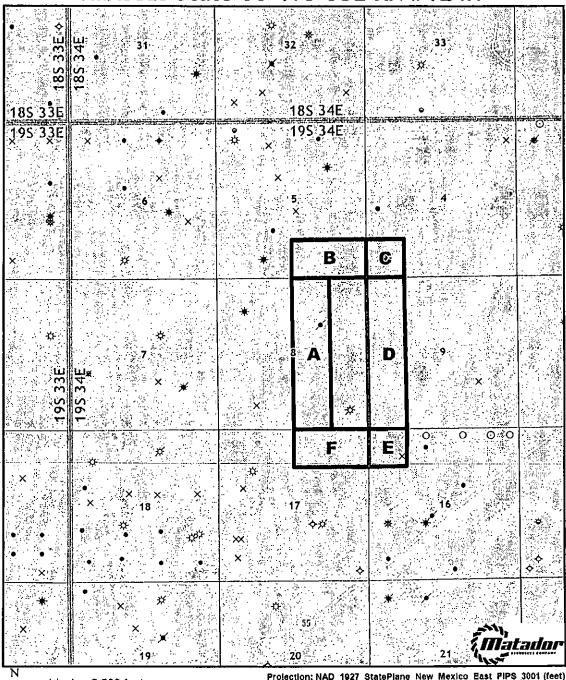
Lessee:


Featherstone Development Corp.

PO Box 429

Roswell, NM 88202

Hibiscus State 08-19S-35E RN #124H







LAWYERS

EXHIBIT C:

Notification List for the Application of Matador Production Company for administrative approval of an unorthodox well location for its Hibiscus State 08-19S-35E RN #124H Well (API 30-025-42502) located in the E/2N/2 of Section 8, Township 19S, Range 35 East, N.M.P.M., Lea County, New Mexico.

Jennifer L. Bradfute 505.848.1845 Fax: 505.848.1882 jlb@modrall.com

MRC Permian 5400 LBJ Freeway Suite 1500 Dallas, TX 75240

Pubco Petroleum Corp. PO Box 869 Albuquerque, NM 87103

Linn Operating 600 Travis, Suite 5100 Houston, TX 77002

Thomas Clifton 1201 FNB Building Midland, TX 79701

Adventure Exploration Partners LLC
PO Box 11354 500 W Texas Ave, Suite 1000
Midland, TX 79702 Midland, TX 79701

COG Operating LLC One Concho Center 600 W. Illinois Ave Midland, TX 79701

Featherstone Development Corp. PO Box 429 Roswell, NM 88202

Modrall Sperling Roehl Harris & Sisk P.A.

Bank of America Centre 500 Fourth Street NW Sulte 1000 Albuquerque, New Mexico 87102

PO Box 2168 Albuquerque, New Mexico 87103-2168

Tel: 505.848.1800 www.modrall.com



LAWYERS

April 3, 2015

VIA CERTIFIED MAIL RETURN RECEIPT REQUESTED

Jennifer L. Bradfute 50\$.848.1845 Fax: \$0\$.848.1882 jlb@modrafl.com

TO AFFECTED PARTIES

Re: Application of Matador Production Company for administrative approval of an unorthodox well location for its Hibiscus State 08-19S-35E RN #124H Well (API 30-025-42502) located in the E/2N/2 of Section 8, Township 19S, Range 35 East, N.M.P.M., Lea County, New Mexico.

Ladies and Gentlemen:

Enclosed in this notice is a copy of the above referenced application filed with the New Mexico Conservation Division on this date. Any objections that you have to this application must be filed in writing with the New Mexico Oil Conservation Division, 1220 South St. Francis Drive, Santa Fe, New Mexico 87505, within twenty (20) days from the date the Division receives the above referenced application. If no objections are received within twenty days, this application may be administratively approved by the Division.

If you have any questions concerning this application, please contact:

Chris Carleton Matador Production Company One Lincoln Centre 5400 LBJ Freeway, Suite 1500 Dallas, TX 75240

Phone: 972-371-5284

If you have no objection to this application, please sign the waiver as indicated below and return the original. Your assistance and cooperation in this matter are appreciated.

Sincerely,

Jennifer L. Bradfule

Attorney for Matador Production

Company

Modrall Sperling Roehl Harris & Sisk P.A.

Bank of America Centre 500 Fourth Street NW Suite 1000 Albuquerque, New Mexico 87102

PO Box 2168 Albuquerque, New Mexico 87103-2168

Tel: 505.848.1800 www.modrail.com

WAIVER

hereby	waives objection to the above
referenced Application for Unorthodox Loca	
35E RN #124H Well (API 30-025-42502), I	located in the E/2N/2 of Section 8,
Township 19S, Range 35 East, N.M.P.M., L.	ea County, New Mexico.
Details	
Dated:	Gi
	Signature

McMillan, Michael, EMNRD

From:

Hope Knauls < hknauls@cimarex.com>

Sent:

Monday, April 06, 2015 7:30 AM

To:

McMillan, Michael, EMNRD

Subject:

RE: GTO 10 State Com Well No.1

Hi Mr. McMillian~ We tested each zone independently. We perf'd and tested Mississippian for several days then set several CIBPs w/ cmt on top and perf'd the Atoka testing it independently as well for several weeks. We drilled out CIBPs after production rates were established. This was not based on production logs.

Thank you Hope

Hope Knauls Cimarex Energy Regulatory Tech 918-295-1799 hknauls@cimarex.com

From: McMillan, Michael, EMNRD [mailto:Michael.McMillan@state.nm.us]

Sent: Friday, April 03, 2015 12:51 PM

To: Hope Knauls

Subject: GTO 10 State Com Well No.1

Ms. Knauls:

Can you tell me how you arrived at the percentages? Did you test the zones? Was it based on well logs? This is the last thing I need to recommend signature.

Thank You

Michael A. McMillan

Engineering and Geological Services Bureau, Oil Conservation Division 1220 South St. Francis Dr., Santa Fe NM 87505 O: 505.476.3448 F. 505.476.3462 Michael.mcmillan@state.nm.us



Midland, TX

	CEIPT Coverage Provided)			
	Ж	For delivery Inform	ation visa our website	at www.usps.com,;
1	모	OFF	<u> ICIAL</u>	USE
i	938	Postson		MAUGUER
į	1	Certified Fee		
į	000	Patum Receipt Pee (Endocument Required)		الاستعادي
		Restricted Delivery Fee (Endorsement Required)		
.	0800	Total Postage & Fees	\$6-69	10118
į		FEATHER	Smult De	v. Co.
. !	7013	F	O. Gax Az	7
. !		Cabu Standard Standard	SELL, NAM	88202
- 1		PS Form 3801, August 2		Seq Hever we for histophines
1	4200	U.S. Postal S CERTIFIED (Damestic Mail C	Gervice 15 D MAIL 18 REC	CEIPT
	7013 0600 0000 9380 Y	Postago Cortillod Flase Regions Processor Flase (Christmensment Respirator) Repetitude Distancy Flase Endonessement Respirator) Total Prostago & Flase Salest Apr. No.: Salest A	S/S1	
	0000 9340	OFF Postage Continued Float Pleature Recognition Recognition Recognition These Postage & Flores Barri To Street Ann.	s/61 Operation	USE USE



McMillan, Michael, EMNRD

From:

Jennifer L. Bradfute < jlb@modrall.com>

Sent:

Monday, April 06, 2015 12:48 PM

To:

McMillan, Michael, EMNRD

Cc:

Earl E. DeBrine

Subject:

RE: NSL - Hibiscus State 08-19S-35E

Thank you Mr. McMillan.

Yes, all of the affected persons in SW/4 of Section 4 have been notified.

Thank you, Jennifer



Jennifer L. Bradfute Modrall Sperling | <u>www.rnodrall.com</u> P.O. Box 2168 | Albuquerque, NM 87103-2168 500 4th St. NW, Ste. 1000 | Albuquerque, NM 87102 D: 505.848.1845 | O: 505.848.1800 | F: 505.848.1891

From: McMillan, Michael, EMNRD [mailto:Michael.McMillan@state.nm.us]

Sent: Monday, April 06, 2015 12:47 PM

To: Jennifer L. Bradfute

Subject: RE: NSL - Hibiscus State 08-19S-35E

How about Section 4?

From: Jennifer L. Bradfute [mailto:jlb@modrall.com]

Sent: Monday, April 06, 2015 12:45 PM

To: McMillan, Michael, EMNRD

Cc: Earl E. DeBrine

Subject: NSL - Hibiscus State 08-19S-35E

Mr. McMillan,

This email is confirming that all of the affected persons have been notified in SW/4 of Section 4, the NW/4 of Section 16 and the SE/4 of Section 5, Township 19 South, Range 34 East.

Thank you, Jennifer Bradfute

McMillan, Michael, EMNRD

From:

Jennifer L. Bradfute <ilb@modrall.com>

Sent:

Monday, April 06, 2015 12:45 PM

To:

McMillan, Michael, EMNRD

Cc:

Earl E. DeBrine

Subject:

NSL - Hibiscus State 08-19S-35E

Mr. McMillan,

This email is confirming that all of the affected persons have been notified in SW/4 of Section 4, the NW/4 of Section 16 and the SE/4 of Section 5, Township 19 South, Range 34 East.

Thank you, Jennifer Bradfute



Jennifer L. Bradfute Modrall Sperling | <u>www.modrall.com</u> P.O. Box 2168 | Albuquerque, NM 87103-2168 500 4th St. NW, Ste. 1000 | Albuquerque, NM 87102 D: 505.848.1845 | O: 505.848.1800 | F: 505.848.1891

Any U.S. federal tax advice contained herein (including any attachments), unless specifically stated otherwise, is not intended or written to be used, and cannot be used, for the purposes of (i) avoiding penalties under the Internal Revenue Code or (ii) promoting, marketing or recommending to another party any transaction or matter herein.

Modrall, Sperling, Roehl, Harris & Sisk, P.A. THIS MESSAGE IS INTENDED ONLY FOR THE USE OF THE INDIVIDUAL OR ENTITY TO WHICH IT IS ADDRESSED AND MAY CONTAIN INFORMATION THAT IS CONFIDENTIAL, EXEMPT FROM DISCLOSURE UNDER APPLICABLE LAW, AND PROTECTED BY THE ATTORNEY-CLIENT PRIVILEGE. If the reader of this message is not the intended recipient or agent responsible for delivering the message to the intended recipient, you are hereby notified that any review, dissemination or copying of this communication is strictly prohibited. If you have received this electronic transmission in error, please do not read it, delete it from your system without copying it, and notify the sender by reply e-mail or by calling 505.848.1800, so that our address record can be corrected. Thank you.

This email was Anti Virus checked by Astaro Security Gateway. http://www.astaro.com



XTO Energy Inc. 810 Houston Street Fort Worth, Texas 76102-6298 (817) 870-2800 (817) 885-1806 Fax

April 28, 2015

Jennifer L. Bradfute
Attorney for Matador Production Company
Bank of America Centre
500 Fourth Street NW
Suite 1000
Albuquerque, NM 87102

Chris Carleton Matador Production Company One Lincoln Centre 5400 LBJ Freeway, Suite 1500 Dallas, Tx 75240

RE: An

Application of Matador Production Company for administrative approval of an unorthodox well location for its hibiscus State 08-19S-35E RN #124H Well (API 30-025-42502) located in the E/2N/2 of Section 8, Township 19S, Range 35E, N.M.P.M., Lea County, NM

Ladies and Gentlemen:

XTO Energy Inc. is in receipt of your letter dated April 23, 2015. The attached Waiver will indicate that we have no objections to your proposed location.

Good luck with your well. If there is ever anything we can do for you, let me know. I look forward to working with you in the future.

Sincerely,

Keith R. Sawyer

Division Landman-Permian Basin

817-885-2905

Enclosure (1)

Tom Anderson-XTO Energy

WAIVER

XTO ENERGY MC. hereby waives objection to the above referenced Application for Unorthodox Location for the Hibiscus State 08-19S-35E RN #124H Well (API 30-025-42502), located in the E/2N/2 of Section 8, Township 19S, Range 35 East, N.M.P.M., Lea County, New Mexico.

Dated: 4/28/15

Signature