ABOVE THIS LINE FOR DIVISION USE ONLY

NEW MEXICO OIL CONSERVATION DIVISION - Engineering Bureau -



1220 South St. Francis Drive, Santa Fe, NM 87505

A	DMINISTRA	ATIVE A	DDI ICATI	ON CHE	CKLICT
-		ALIVEA	PPLICATI	UNCHE	CILLISI

		ADMINIOTRATIVE	ALL FIGHTION CHECKES	
TI	HIS CHECKLIST IS I		E APPLICATIONS FOR EXCEPTIONS TO DIVISION RU SING AT THE DIVISION LEVEL IN SANTA FE	LES AND REGULATIONS
Appli	[DHC-Do [PC-F	andard Location] [NSP-Non-Standard Location] [NSP-Non-Standard CTB-Location] [CTB-Location] [OLS - Office [WFX-Waterflood Expansion] [SWD-Salt Water Dispose	andard Proration Unit] [SD-Simultaneous ease Commingling] [PLC-Pool/Lease Cor -Lease Storage] [OLM-Off-Lease Measur [PMX-Pressure Maintenance Expansion sal] [IPI-Injection Pressure Increase] Certification] [PPR-Positive Production	nmingling] ement]]
[1]	TYPE OF A [A]	PPLICATION - Check Those Location - Spacing Unit - Sin	multaneous Dedication Oferotor, Mac	OLM 96 CK Enersy Gor, Fee 1
	Chec [B]	Commingling - Storage - Me	AP1:30-015.	42136
	[C]	Injection - Disposal - Pressur	re Increase - Enhanced Oil Recovery SWD	
	[D]	Other: Specify		+1
[21	NOTIFICATE [A]		k Those Which Apply, or Does Not Applyerriding Royalty Interest Owners	у
	[B]	Offset Operators, Lease	holders or Surface Owner	
	[C]	Application is One Whi	ch Requires Published Legal Notice	
	[D]		current Approval by BLM or SLO	
	[E]	For all of the above, Pro	of of Notification or Publication is Attache	d, and/or,
	[F]	☐ Waivers are Attached		
[31		CURATE AND COMPLETE ATION INDICATED ABOVE	INFORMATION REQUIRED TO PRO	CESS THE TYPE
	val is accurate	and complete to the best of my	e information submitted with this application knowledge. I also understand that no actionations are submitted to the Division.	
		Statement must be completed by an	Individual with managerial and/or supervisory ca	pacity.
Jerry \	W. Sherrell	Jeny W. S Signature	Sheroll Production Clerk	7/13/15
	r Type Name	Signature	Title	Date
			jerrys@mec.com e-mail Address	

<u>District I</u> 1625 N. French Drive, Hobbs, NM 88240

District II

811 S. First St., Artesia, NM 88210 District III 1000 Rio Brazos Road, Aztec, NM 87410

District IV

1220 S. St Francis Dr, Santa Fe, NM 87505

State of New Mexico

Energy, Minerals and Natural Resources Department

Form C-107-B Revised August 1, 2011

OIL CONSERVATION DIVISION (

Santa Fe, New Mexico 87505

2015 JUL 10 P

Submit the original application to the Santa Fe office with one copy to the 3:appropriate District Office.

APPLICATION :			(DIVERSE	OWNERSHIP)				
OPERATOR NAME: MACK I	ENERGY CORPORAT	NOI						
OPERATOR ADDRESS: PO BOX	960 ARTESIA, NM 8	8211-0960						
APPLICATION TYPE:								
☐ Pool Commingling ☐ Lease Commingli	ng Pool and Lease C	ommingling X Off-Lease	Storage and Measi	urement (Only if not Surfa	ce Commingled)			
LEASE TYPE: X Fee □ :	State							
Is this an Amendment to existing Order	? ∏Yes □No If	"Yes", please include t	he appropriate C	Order No.				
Have the Bureau of Land Management	(BLM) and State Land	l office (SLO) been not	ified in writing o	of the proposed comm	ingling			
☐ Yes ☐ No								
		L COMMINGLINGS with the following in						
	Gravities / BTU of	Calculated Gravities /		Calculated Value of				
(1) Pool Names and Codes Non-Commingled Production BTU of Commingled Production Commingled Production Volumes								
		1						
100		1						
		1						
		-						
(2) Are any wells producing at top allowa	bles? Tyes T No	<u> </u>	ļ		ļ			
(3) Has all interest owners been notified b		posed commingling?	□Yes □No.					
(4) Measurement type: Metering [. 50						
(5) Will commingling decrease the value	of production?	☐ No If "yes", descri	ibe why commingl	ing should be approved				
···	(B) LEAS	SE COMMINGLIN	G		<u>- —</u>			
		s with the following in			`			
(1) Pool Name and Code:								
(2) Is all production from same source of				_	_			
(3) Has all interest owners been notified by		osed commingling?	☐ Yes ☐ N	lo	2015			
(4) Measurement type:	Other (Specify)				C/mi			
					<u>C</u> .			
	(C) POOL and	LEASE COMMIN	GLING		<u></u>			
	` ,	s with the following in			တ			
(1) Complete Sections A and E.		,						
	····				====			
1)	, -	ORAGE and MEA			10			
		ts with the following	information		9			
(1) Is all production from same source of		o			22			
(2) Include proof of notice to all interest of	wners. Attached							
(E) A	DITIONAL INFO	RMATION (for all	application t	(nas)				
(E) Al		s with the following in		(pes)				
(1) A schematic diagram of facility, inclu								
(2) A plat with lease boundaries showing		ons. Include lease number	ers if Federal or Sta	ate lands are involved.				
(3) Lease Names, Lease and Well Numbe								
I hereby certify that the information above is SIGNATURE:	s true and complete to the	best of my knowledge an	d belief.					

TYPE OR PRINT NAME Jerry W. Sherrell TELEPHONE NO.: <u>575-748-1288</u> E-MAIL ADDRESS: <u>dweaver@mee.com</u>

MEMO

DATE:

June 25, 2015

TO:

NMOCD

FROM:

Travis K. Lanning

RE:

Lava Fee #1

T23S, R27E, NMPM Section 3: SE/4SE/4,

Eddy County, New Mexico

Mack Energy Corporation respectfully requests approval for off-lease measurement for Gas at our Mammoth Fee #1 (NE/4SW/4, 3-23S, 27E).

Please do not hesitate to contact me should you require any further information.

Sincerely,

Mack Energy Corporation

Travis K. Lanting
Land Manager

2015 ||||}

AM g

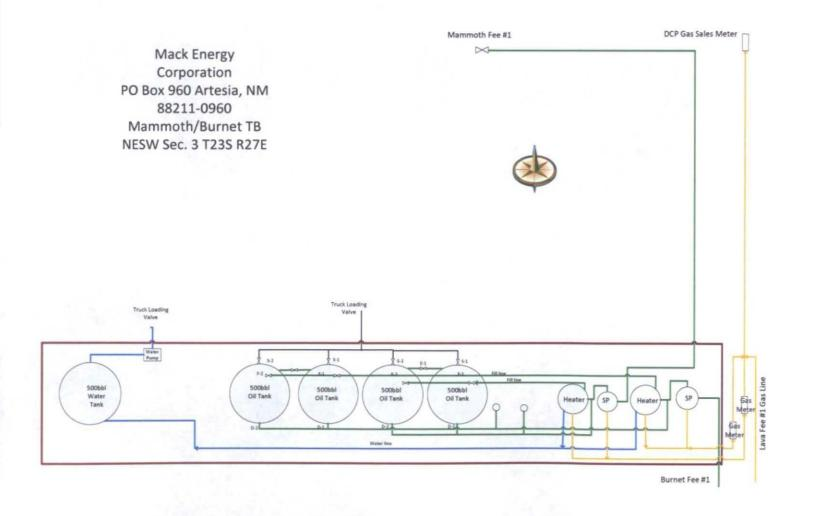
2

רחזיז יחוד	
Ο.)
	•
ح	,
\Im	;

	DIVISION OF INT	TEREST		
	Lava Fee #			
<u>-</u> -	Lava Fee #	<u> </u>		
	T23S, 27E, Eddy Count	v NM		
	Section 03: SE/4SE		-	
OWNER#	OWNER	WI NRI	TYP INT	SUS STA
017473	Eugene C. Walterscheid	0.05000000	RI	TITLE
	1401 Wood Avenue			
	Carlsbad, NM 88220			
017474	Mary Helen Cox	0.02500000	RI	TITLE
· · · · · · · · · · · · · · · · · · ·	6502 Porter Road			
	Carlsbad, NM 88220			
017475	Roy Don Kelly	0.02500000	RI	TITLE
	34 Kelly Road Carlsbad, NM 88220			
	Carisbad, NM 88220			
017476	Barbara Faye Rauch	0.01686667	RI	DIVOR
	8402 National Parks Highway Carlbad, NM 88220			
017477	Frances Louise Van Dolsen 3504 Holiday Avenue, NE	0.01666667	RI	DIVOR
	Albuquerque, NM 87111			
017478		0.01666667	RI	TITLE
01/4/6	Carolyn E. Martin 1344 Kerry Lane, Apt. A	0.01000067	KI	IIILE
	Azle, TX 76020-2225			
022279	Michael A. Simons	0.02500000	RI	DIVOR
022270	1221 Felsmere Drive	0.0230000	111	- DIVOIC
	Pflugerville, TX 78660			
022278	Sally S. McGovern	0.02500000	RI	DIVOR
	1209 East Pine Street			
	Silver City, NM 88061-7130			
015468	Gabler Energy Investments, LLC	0.00078125	ORRI	TITLE
	1008 N. County Road 1110 Midland, TX 79706			
	Midland, TX 79706			
021950	Riley Resources, LLC	0.00625000	ORRI	TITLE
	5519 Rio Grande Avenue Midland, TX 79707			
-	Wichard, TX 70701			
021951	AUing, LLC	0.00625000	ORRI	TITLE
	P O BOX 438 Lott, TX 76656			
- 00/05/				
004974	Charles R. Wiggins P O Box 10862	0.00312500	ORRI	TITLE
	Midland, TX 79702-7862			
018142	Trevor S Turmelle	0.00058594	ORRI	TITLE
010112	17521 Arratia	0.00000334		
	El Paso, TX 79938			
021535	Vincent Gonzales and wife, Teryn Gos	nzales 0.00058594	ORRI	TITLE
	6021 89th Street			
	Lubbock, TX 79424			!
020724	Justin McClelland	0.00058593	ORRI	TITLE
	505 La Fonda Drive Roswelli, NM: 88201			
				
020726	James W Marbach 1762 Queen Highway	0.00058593	ORRI	TITLE
	Carlsbad, NM 88220			
000540	000 0	0.04055055	000	D" 100
022510	COG Production, LLC 550 West Texas Avenue, Suite 100	0.01250000	ORRI	DIVOR
	Midland, TX 79701			

5107	2017
	=======================================
σ	,
۵	
လ ပ	٠

101	Chase Oil Corporation	[0.00000000]	0.0004070	VVI	IAIIIA
	P. O. Box 1767				
	Artesia, NM 88211-1767				
110	Robert C. Chase	0.05000000	0.03843750	WI	MIN
	P. O. Box 297				
	Artesia, NM 88211-0297				
185	Ventana Minerals LLC	0.05000000	0.03843750	WI	MIN
_	P. O. Box 359				
	Artesia, NM 88211-0359				
195	DiaKan Minerals LLC	0.05000000	0.03843750	WI	MIN
· · · · · · · · · · · · · · · · · · ·	P. O. Box 693				
	Artesia, NM 88211				
	TOTAL	1.00000000	1.000000000		
		-	<u></u>		1-14-2015 /
	<u> </u>	<u> </u>	ll		



District,1 1625 N. French De., Hobbs, NM 88240 Phone, (575) 393-6161. Past (575) 393-0720. District II \$11 S. First St., Arresta, NM 55210 Phone, (575) 743-1283 Fax: (575) 748-9720 1000 Rio Brazos Road, Aztec, NNI \$7410 Phone: (505) 334-6178 Fax: (505) 334-6170 Daniel IV 1220 S. St. Crancis Dr., Santa Fe, NM 97505

Phone: (505) 476-3 (60 Pay: (505) 476-3 (62

State of New Mexico Energy, Minerals & Natural Resources Department OIL CONSERVATION DIVISION 1220 South St. Francis Dr. Santa Fc, NM 87505

Form C-102 Revised August 1, 2011 Submit one copy to appropriate District Office

■ AMENDED REPORT

WELL LOCATION AND ACREAGE DEDICATION PLAT

API Number	2 Pool Corte	¹ Paol Name	
30-015-42136	10380	Cass Draw; Bone Spring	
³ Property Code		Property Name	" Well Number
40442		1	
OGRID No.		*Operator Name	" Elevation
13837	MACK ENERGY CORPORATION		3093.1
<u> </u>	tn C	Surface Leasting	

Surface Location

U1. or lot no.	Section	Township	Range	Lot 1dn	Feet from the	North/South line	Feet from the	East/West line	County
P	3	23 S	27 E		1150	SOUTH	1150	EAST .	EDDY
Il Pottom Hole Location If Different From Surface									

Bottom Hole Location If Different From Surface

Ut. or lat no.	Section 3	Tawnship 23 S	Range 27 E	f.at ldn	Feet from the 965	North/South line SOUTH	Feet from the 965	East/West fine EAST	County EDDY
12 Dedicated Acres	Joint o	r Infili II C	ouvolidation	Code 13 Or	der No.			• .	

No allowable will be assigned to this completion until all interests have been consolidated or a non-standard unit has been approved by the division.

	N89'29'41"E	2652.18 FT N89'28'55"E	2651.41 FT	"OPERATOR CERTIFICATION
	NW CORNER SEC. 3	N/4 CORNER SEC. 3	NE CORNER SEC. 3	I hereby certify that the information contained herein is true and complete
	LAT. = 32.3414054'N	LAT. = 32;3414594'N	LAT. = 32.3415144'N	to the best of my browledge and belief, and that this organization cuber
	LONG. = 104,1864496'W	LONG. = 104.1778641'W	LONG. = 104.1692811'W	mans it working interest or unleased mineral interest in the land including
1	NMSP EAST (FT) N = 487966.38	! NNSP EAST (FT) N = 487989.76	NMSP EAST (FT) N = 488013.72	the proposed bottom hole for ation or has a right to drill this well at this
١,		E = 589351.67	E = 592002.35 8	, bruther personnt to a contract with an owner of such a mineral or working
100 00 10	<u> </u>	· 1	1 2	interest, or to a coluntary pooling agreement or a compulsory pooling
غ ∥	101 4	101.3 101.2	1011	Degler herselies' entered by the dission
1	1	NOTE:	<u> </u>	Morina Weewer 5.715
∥ ,	,[ATITUDE AND ECHCITUDE COORDINATES ARE SHOWN USING THE NORTH	<u> </u> <u> </u>	11/2/2010
8		1 AMERICAN DATUM OF 1983 (NAD83).	2634.36	Signature Date
2000,09		USTED NEW MEXICO STATE PLANE EAST COORDINATES ARE GRID (NADB3). BASIS	j 36	Deana Weaver
# =	ı	OF BEARING AND DISTANCES USED ARE	; [⊐	Printed Name
1		NEW MEXICO STATE PLANE EAST COORDINATES MODIFIED TO THE	!	Franço (Artic
ij.		SURFACE.		dweaver@mec.com
1	ľ	1	l į	1:-mail Address
	W/4 CORNER SEC. 3	<u> </u>	'E/4 CORNER SEC. 3	
	TAT. = 32.3342473'N LONG. = 104.1866046'W	LAVAL FEE #1	TLAT." = 32,3342764'N LONC. = 104,1694695'W	"CLIDALENCE CEDITIFICATION
	NWSP EAST (FT)	ELEV. = 3093.1	NIMSP EAST (FT)	"SURVEYOR CERTIFICATION
4	N = 485362.27	LAT. = 32.3301926'N' (NAD83) LONG. = 104.1732981'W	N = 485380.53	I hereby certify that the well location shown on this
	E = 586655.89	1	E = 591948.20	plat was plotted from field notes of actual surveys
∥ ಕ		N = 483893.09	ଛ	
NO.28		F = 500767.92 SURFACE	18	mude by me for undaring supervision, and that the
6		BOTTOM OF HOLE LOCATION	S44'32'06'E S44'32'06'E S44'32'06'E	same is true and carrect to the best of my belief.
H	!	LAT. = 32.3296852'N	\	same is true and correct to the best of my belief. MARCHY 2014
١		LONG. = 104.1727120W		
Ě	,	MMSP EAST (FT)	1150'	Date of Survey (12797)
2637.83		N = 483708.80 BOTTOM = E = 590949.23 OF HOLE	965 — 8	1 2 (2/9/1/5)
"	SW CORNER SEC. 3	1 1 1 1 1 1 1 1 1 1 1 1 1 1 1 1 1 1 1 1		
	LAT. * 32,3269992'N	S/4 CORNER SEC. 3 SE CORNER SEC. 0 LAT. = 32.3270207'N LAT. = 32.3270399'A		Jon No Istanda
	LONG 104.1867611 W /	LONG. = 104.1782808'W LONG. = 104.1696559'W		
ğ .	NMSP EAST (FT)	NMSP EAST (FT) NMSP EAST (FT	P	Significate and Seal of [Volesing at Surveyor:
}	N = 482725.43 $E \approx 586611.17$	N = 482736.97 N = 482747.89		Certificate Number: EBASION F. JARAMILLO, PLS 12797
		E = 589230.57 $E = 591894.87$	2664.74 FT	SURVEY NO. 2664
L	\$89'44'52 " W	2620.04 FT S89'45'54"W	2004.74 11	SULTET NO. 1984

District.]
1625 N. French Dr., Hobbs, NM 88240
Phone (575) 393-6161 Fast (575) 393-6720
District Ji
514 N. Firat St., Artesia, NM 58210
Plante, (575) 748-1289 Fast (573) 748-9720
District Ji
1000 Rio Brazos Road, Azter, NM 57410
Phone, (305) 334-6175 Fast (505) 334-6170
District JM
1220 S. St. Francis Dr., Santa Fe. NM 57505

Phone: (505) 176-3 (60 Pax: (505) 176-3 (62

State of New Mexico Energy, Minerals & Natural Resources Department OIL CONSERVATION DIVISION 1220 South St. Francis Dr. Santa Fe, NM 87505

Form C-102 Revised August 1, 2011 Submit one copy to appropriate District Office

☐ AMENDED REPORT

WELL LOCATION AND ACREAGE DEDICATION PLAT

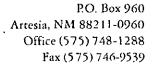
30-015-42136	WC-015 G-06 S233704H; Upper V	Volfcamp	
Property Code 40442		* Well Number 1	
13837	MACK EN	Operator Name ERGY CORPORATION	* Elevation 3093.1

Surface Location

UL or tot no. P	Section 3	Township 23 S	Range 27 E	Cot Ida	Feet from the £150	North/South line SOUTH	Feet from the 1150	East/West line EAST	County EDDY
			" Bo	ttom Hol	e Location I	Different From	n Surface		
UL, or lat no.	Section 2	Township 23 S	Range 27 E	f,ot Edin	Feet from the	North/South line SOUTH	Feet from the 965	East/West line EAST	County EDDY

No allowable will be assigned to this completion until all interests have been consolidated or a non-standard unit has been approved by the division.

۱		N89'29'41"E	2652.18 fT	N89'28'55'E	2651.41 FT	_	"OPERATOR CERTIFICATION Thereby comply that the information committee thereby comply that the information committee thereby is more and complete.
		NW CORNER SEC. 3	N/4 CORNER SEC. 3		NE CORNER SEC. 3		[· · · · · · · · · · · · · · · · · · ·
		LAT. = 32.3414054'N	LAT. = 32,3414594'N		LAT. = 32.3415144'N	1	to the hear of new knowledge and belief, and that this organization cather
		LONG. = 104.1864496'W	LONG. = 104.1778641'W		LONG. = 104,1692B11'W	1	mans a working interest or unleased mineral interest in the land including
1		NMSP EAST (FT)	; NMSP EAST (FT) N # 487989.76		NMSP EAST (FT) N = 488013.72	1	the proposed bottom half location or has a right to drill this well at this
II.	_	N = 487966.38 E = 586700.21	E = 589351.67	i	E = 592002.35		be allow pursuant to a contract with an owner of their a mineral or working
1	ĝ	E = 300/00.21	!		C = 55200E,35	10	1
H	હે	1.07)			ಠ	interest, or to a volumery profitte agreement or a compulsory profiting
1	HO0.28,30,	LOT -] Let 3 Let	4	1.70,1	1.10,41	adder heronofine entered by the division
$\ $	Ň		NOTE:]≇	Deana Waver 5.7.15
			ATTUDE AND LONGITUDE COORDINATES ARE SHOWN USING THE NORTH].,	Deanaway 3. 1.13
H	õ		: AMERICAN DATUM OF 1983 (NADB3).	1		8	Signature Date
ı	2605.09		USTED NEW MEXICO STATE PLANE EAST			2634.36	Deana Weaver
1	귀	'	COORDINATES ARE CRID (NADB3), BASIS OF BEARING AND DISTANCES USED ARE	i		lä.	Deana weaver
f	7		NEW MEXICO STATE PLANE EAST	ł			Printed Name
#	- }		COORDINATES MODIFIED TO THE SURFACE.	!			
1		j	1	1		1	_dweaver@mec.com
			1	,		i	E-mail Address
1		W/4 CORNER SEC. 3		+	E/4_CORNER_SEC3 LAT= 32,33427641N.	ĺ	
ľ	- 1	LONG. = 104.1866046W	LAVA! FEE #1	1	LONG. = 104.1694695'W	· .	*SURVEYOR CERTIFICATION
1	•	NMSP EAST (FT)	ELEV. = 3093.1	1	NIKSP EAST (FT)		
i		N = 485362.27	LAT. = 32.3301926'N' (NAD83) LONG. = 104.1732981'W	1	N = 485380.53	i	I hereby certify that the well location shown on this
1	1	E = 586655.89	NMSP EAST (FT)	i	E = 591948.20		plat was ploued from field notes of actual surveys
ľ	3	1	N = 483893.09		Ì	S	made by me or under my supervision, and that the
L	8	ľ	E = 500767.92 Su	RFACE		60.10S	17/4 · VX 5 \
ı	81,85,00N	1		L MOLTA	_ \$44'32'06'E	54 W	same is true and convect to the best of my belief.
H	7	+	BOTTON OF, HOLE LAT. = 32.3296852'N	٧,٧	<u> </u>	*	same is true and correct to the best of my belief. MARCHY, 2014; 51 bit Ety.
	-		LONG. = 104.1727120 W		\ / -		MARCHA, 2014
1	7637.81	!	nimsp East (FT)	<u>.</u>	1150'	26.	Date of Survey / 1000
	7	'		зоттом	965	2633.80	Dale of Survey (12797)
		t	E = 590949.23 Of	HOLE	""	-	
U	ן ⊏	SW CORNER SEC. 3	S/4 CORNER SEC. 3 SE CO	ENER SEC. &	20,	ī	11-10 0/0/
ŀ		LAT. = 32.3269992'N		2.3270399'N	\$ 1 2		
8		LONG. = 104.1867611'W [04.1696559TW	1 86		
		NWSP EAST (FT) N = 482725.43		SP EAST (FT) = 482747.89] "	1	Significate and Scale of Processing Surveyor:
B		E = 585611.17		= 591894.67		į.	Centificate Number: FIRAMONT, JARAMILLO, PLS 12797
	L	S89'44'52"W			2664,74 FT		SURVEY NO 2664
ч							





VIA CERTIFIED MAIL 7015 0640 0006 7031 4660

Eugene C. Walterschied 1401 Wood Ave. Carlsbad, NM 88220

Dear Sir or Madam:

This letter will serve as notice, that Mack Energy Corporation has requested administrative approval from the NMOCD for Off Lease Measurement for our Lava Fee Lease Gas Production, gas sales point is located on the Burnett Fee Lease.

The Lava Fee Lease is located SE/4SE/4 Sec. 3 T23S R27E Eddy County, NM. The gas sales meter will be location on the Mammoth Fee CTB NE/4 SW/4 Sec. 3 T23S R27E Eddy County, NM. Mack Energy will install a gas production meter to maintain proper allocation for the Lava Fee lease.

Should your company have any objection, it must be filed in writing within twenty (20) days from the date of this notice. The Division Director may approve the application for Off Lease Storage Measurement if no objection has been made within the 20 days after the application has been received.


Sincerely,

Jerry W. Sherrell Production Clerk

leng W. Shavell

JW\$/

Enclosures





VIA CERTIFIED MAIL 7015 0640 0006 7031 4677

Mary Helen Cox 6502 Porter Road Carlsbad, NM 88220

Dear Sir or Madam:

This letter will serve as notice, that Mack Energy Corporation has requested administrative approval from the NMOCD for Off Lease Measurement for our Lava Fee Lease Gas Production, gas sales point is located on the Burnett Fee Lease.

The Lava Fee Lease is located SE/4SE/4 Sec. 3 T23S R27E Eddy County, NM. The gas sales meter will be location on the Mammoth Fee CTB NE/4 SW/4 Sec. 3 T23S R27E Eddy County, NM. Mack Energy will install a gas production meter to maintain proper allocation for the Lava Fee lease.

Should your company have any objection, it must be filed in writing within twenty (20) days from the date of this notice. The Division Director may approve the application for Off Lease Storage Measurement if no objection has been made within the 20 days after the application has been received.

Sincerely,

Jerry W. Sherrell Production Clerk

long W. Shenall

JWS/

Enclosures



P.O. Box 960 Artesia, NM 88211-0960 Office (575) 748-1288 Fax (575) 746-9539

June 29, 2015

VIA CERTIFIED MAIL 7015 0640 0006 7031 4684

Roy Don Kelly 34 Kelly Road Carlsbad, NM 88220

Dear Sir or Madam:

This letter will serve as notice, that Mack Energy Corporation has requested administrative approval from the NMOCD for Off Lease Measurement for our Lava Fee Lease Gas Production, gas sales point is located on the Burnett Fee Lease.

The Lava Fee Lease is located SE/4SE/4 Sec. 3 T23S R27E Eddy County, NM. The gas sales meter will be location on the Mammoth Fee CTB NE/4 SW/4 Sec. 3 T23S R27E Eddy County, NM. Mack Energy will install a gas production meter to maintain proper allocation for the Lava Fee lease.

Should your company have any objection, it must be filed in writing within twenty (20) days from the date of this notice. The Division Director may approve the application for Off Lease Storage Measurement if no objection has been made within the 20 days after the application has been received.

Sincerely,

Jerry W. Sherrell Production Clerk


JWS/

Enclosures

2015 JL

೦೧

79 9





VIA CERTIFIED MAIL 7015 0640 0006 7031 4691

Barbara Faye Rauch 8402 National Parks Highway Carlsbad, NM 88220

Dear Sir or Madam:

This letter will serve as notice, that Mack Energy Corporation has requested administrative approval from the NMOCD for Off Lease Measurement for our Lava Fee Lease Gas Production, gas sales point is located on the Burnett Fee Lease.

The Lava Fee Lease is located SE/4SE/4 Sec. 3 T23S R27E Eddy County, NM. The gas sales meter will be location on the Mammoth Fee CTB NE/4 SW/4 Sec. 3 T23S R27E Eddy County, NM. Mack Energy will install a gas production meter to maintain proper allocation for the Lava Fee lease.

Should your company have any objection, it must be filed in writing within twenty (20) days from the date of this notice. The Division Director may approve the application for Off Lease Storage Measurement if no objection has been made within the 20 days after the application has been received.

Sincerely.

Jérry W. Sherrell Production Clerk


JWS/

Enclosures

တ

AM 9

 \mathbb{S}^{2}





VIA CERTIFIED MAIL 7015 0640 0006 7031 4707

Frances Louise Van Dolsen 3504 Holiday Ave., NE Albuquerque, NM 87111

Dear Sir or Madam:

This letter will serve as notice, that Mack Energy Corporation has requested administrative approval from the NMOCD for Off Lease Measurement for our Lava Fee Lease Gas Production, gas sales point is located on the Burnett Fee Lease.

The Lava Fee Lease is located SE/4SE/4 Sec. 3 T23S R27E Eddy County, NM. The gas sales meter will be location on the Mammoth Fee CTB NE/4 SW/4 Sec. 3 T23S R27E Eddy County, NM. Mack Energy will install a gas production meter to maintain proper allocation for the Lava Fee lease.

Should your company have any objection, it must be filed in writing within twenty (20) days from the date of this notice. The Division Director may approve the application for Off Lease Storage Measurement if no objection has been made within the 20 days after the application has been received.

Sincerely,

Jerry W. Sherrell Production Clerk

r W. Shavell

JWS/

Enclosures

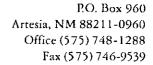
2015

တ

3

φ.

 \mathbb{S}





VIA CERTIFIED MAIL 7015 0640 0006 7<u>031 4714</u>

Carolyn E. Martin 1344 Kerry Lane, Apt. A Azie, TX 76020-2225

Dear Sir or Madam:

This letter will serve as notice, that Mack Energy Corporation has requested administrative approval from the NMOCD for Off Lease Measurement for our Lava Fee Lease Gas Production, gas sales point is located on the Burnett Fee Lease.....

The Lava Fee Lease is located SE/4SE/4 Sec. 3 T23S R27E Eddy County, NM. The gas sales meter will be location on the Mammoth Fee CTB NE/4 SW/4 Sec. 3 T23S R27E Eddy County, NM. Mack Energy will install a gas production meter to maintain proper allocation for the Lava Fee lease.

Should your company have any objection, it must be filed in writing within twenty (20) days from the date of this notice. The Division Director may approve the application for Off Lease Storage Measurement if no objection has been made within the 20 days after the application has been received.

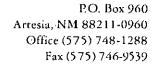
Sincerely.

Jerry W. Sherrell Production Clerk

W. Shenell

JWS/

Enclosures





VIA CERTIFIED MAIL 7015 0640 0006 7031 4721

Michael A. Simons 1221 Felsmere Drive Pflugerville, TX 78660

Dear Sir or Madam:

This letter will serve as notice, that Mack Energy Corporation has requested administrative approval from the NMOCD for Off Lease Measurement for our Lava_Fee_Lease_Gas_Production,_gas_sales_point_is_located_on_the_Burnett_Fee_Lease.

The Lava Fee Lease is located SE/4SE/4 Sec. 3 T23S R27E Eddy County, NM. The gas sales meter will be location on the Mammoth Fee CTB NE/4 SW/4 Sec. 3 T23S R27E Eddy County, NM. Mack Energy will install a gas production meter to maintain proper allocation for the Lava Fee lease.

Should your company have any objection, it must be filed in writing within twenty (20) days from the date of this notice. The Division Director may approve the application for Off Lease Storage Measurement if no objection has been made within the 20 days after the application has been received.

Sincerely,

Jerry W. Sherrell Production Clerk

lung W. Shanall

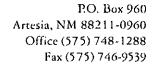
JWS/

Enclosures

O:

-3 -9

Ņ





VIA CERTIFIED MAIL 7015 0640 0006 7031 4738

Sally S. McGovern 1209 East Pine Street Silver City, NM 88061-7130

Dear Sir or Madam:

This letter will serve as notice, that Mack Energy Corporation has requested administrative approval from the NMOCD for Off Lease Measurement for our Lava Fee Lease Gas Production, gas sales point is located on the Burnett Fee Lease.

The Lava Fee Lease is located SE/4SE/4 Sec. 3 T23S R27E Eddy County, NM. The gas sales meter will be location on the Mammoth Fee CTB NE/4 SW/4 Sec. 3 T23S R27E Eddy County, NM. Mack Energy will install a gas production meter to maintain proper allocation for the Lava Fee lease.

Should your company have any objection, it must be filed in writing within twenty (20) days from the date of this notice. The Division Director may approve the application for Off Lease Storage Measurement if no objection has been made within the 20 days after the application has been received.

Sincerely,

Jerry W. Sherrell Production Clerk

lung W. Shene a

JWS/

Enclosures

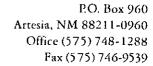
1115 JU

.

_

_

 \mathbb{Z}





VIA CERTIFIED MAIL 7015 0640 0006 7031 4745

Gabler Energy Investments LLC 1008 N. Country Club Rd. 1110 Midland, TX 79706


Dear Sir or Madam:

This letter will serve as notice, that Mack Energy Corporation has requested administrative approval from the NMOCD for Off Lease Measurement for our Lava Fee Lease Gas Production, gas sales point is located on the Burnett Fee Lease.

The Lava Fee Lease is located SE/4SE/4 Sec. 3 T23S R27E Eddy County, NM. The gas sales meter will be location on the Mammoth Fee CTB NE/4 SW/4 Sec. 3 T23S R27E Eddy County, NM. Mack Energy will install a gas production meter to maintain proper allocation for the Lava Fee lease.

Should your company have any objection, it must be filed in writing within twenty (20) days from the date of this notice. The Division Director may approve the application for Off Lease Storage Measurement if no objection has been made within the 20 days after the application has been received.

Sincerely,	د ~
Jung W. Shenall	מוזף לווני
Jerry W. Sherrell Production Clerk	' ဘ
JWS/	. AM
	9
Enclosures	23





VIA CERTIFIED MAIL 7015 0640 0006 7031 4752

Riley Resources, LLC 5519 Rio Grande Ave. Midland, TX 79707

Dear Sir or Madam:

This letter will serve as notice, that Mack Energy Corporation has requested administrative approval from the NMOCD for Off Lease Measurement for our Lava Fee Lease Gas Production, gas sales point is located on the Burnett Fee Lease.

The Lava Fee Lease is located SE/4SE/4 Sec. 3 T23S R27E Eddy County, NM. The gas sales meter will be location on the Mammoth Fee CTB NE/4 SW/4 Sec. 3 T23S R27E Eddy County, NM. Mack Energy will install a gas production meter to maintain proper allocation for the Lava Fee lease.

Should your company have any objection, it must be filed in writing within twenty (20) days from the date of this notice. The Division Director may approve the application for Off Lease Storage Measurement if no objection has been made within the 20 days after the application has been received.

Sincerely,

Jerry W. Sherrell

lung W. Shenell

Production Clerk

JWS/

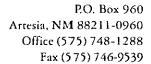
Enclosures

3 =

တ

9.

 $\frac{3}{3}$





VIA CERTIFIED MAIL 7015 0640 0006 7031 4769

AUing, LLC PO Box 438 Lott, TX 76656

Dear Sir or Madam:

This letter will serve as notice, that Mack Energy Corporation has requested administrative approval from the NMOCD for Off Lease Measurement for our Lava Fee Lease Gas Production, gas sales point is located on the Burnett Fee Lease.

The Lava Fee Lease is located SE/4SE/4 Sec. 3 T23S R27E Eddy County, NM. The gas sales meter will be location on the Mammoth Fee CTB NE/4 SW/4 Sec. 3 T23S R27E Eddy County, NM. Mack Energy will install a gas production meter to maintain proper allocation for the Lava Fee lease.

Should your company have any objection, it must be filed in writing within twenty (20) days from the date of this notice. The Division Director may approve the application for Off Lease Storage Measurement if no objection has been made within the 20 days after the application has been received.

Sincerely,

Jerry W. Sherrell Production Clerk

Lung W. Shenell

JWS/


Enclosures

2015 JUL

ථ

AN 9

 $\stackrel{\sim}{\sim}$





VIA CERTIFIED MAIL 7015 0640 0006 7031 4776

Charles R. Wiggins PO Box 10862 Midland, TX 79702-7862

Dear Sir or Madam:

This letter will serve as notice, that Mack Energy Corporation has requested administrative approval from the NMOCD for Off Lease Measurement for our Lava Fee Lease Gas Production, gas sales point is located on the Burnett Fee Lease.

The Lava Fee Lease is located SE/4SE/4 Sec. 3 T23S R27E Eddy County, NM. The gas sales meter will be location on the Mammoth Fee CTB NE/4 SW/4 Sec. 3 T23S R27E Eddy County, NM. Mack Energy will install a gas production meter to maintain proper allocation for the Lava Fee lease.

Should your company have any objection, it must be filed in writing within twenty (20) days from the date of this notice. The Division Director may approve the application for Off Lease Storage Measurement if no objection has been made within the 20 days after the application has been received.

Sincerely,

Jerry W. Sherrell **Production Clerk**


leny W. Shenell

JWS/

Enclosures

 \odot

9





VIA CERTIFIED MAIL 7015 0640 0006 7031 4783

Tevor S. Turmelle 17521 Arratia El Paso, TX 79938

Dear Sir or Madam:

This letter will serve as notice, that Mack Energy Corporation has requested administrative approval from the NMOCD for Off Lease Measurement for our Lava Fee Lease Gas Production, gas sales point is located on the Burnett Fee Lease.

The Lava Fee Lease is located SE/4SE/4 Sec. 3 T23S R27E Eddy County, NM. The gas sales meter will be location on the Mammoth Fee CTB NE/4 SW/4 Sec. 3 T23S R27E Eddy County, NM. Mack Energy will install a gas production meter to maintain proper allocation for the Lava Fee lease.

Should your company have any objection, it must be filed in writing within twenty (20) days from the date of this notice. The Division Director may approve the application for Off Lease Storage Measurement if no objection has been made within the 20 days after the application has been received.

Sincerely,

Jerry W. Sherrell Production Clerk

lung W. Shewall

JWS/


Enclosures

35、温

כל

<u>∵</u>3

 \sim





VIA CERTIFIED MAIL 7015 0640 0006 7031 4790

Vincent Gonzales 6021 89th Street Lubbock, TX 79424

Dear Sir or Madam:

This letter will serve as notice, that Mack Energy Corporation has requested administrative approval from the NMOCD for Off Lease Measurement for our Lava Fee Lease Gas Production, gas sales point is located on the Burnett Fee Lease.

The Lava Fee Lease is located SE/4SE/4 Sec. 3 T23S R27E Eddy County, NM. The gas sales meter will be location on the Mammoth Fee CTB NE/4 SW/4 Sec. 3 T23S R27E Eddy County, NM. Mack Energy will install a gas production meter to maintain proper allocation for the Lava Fee lease.

Should your company have any objection, it must be filed in writing within twenty (20) days from the date of this notice. The Division Director may approve the application for Off Lease Storage Measurement if no objection has been made within the 20 days after the application has been received.

Sincerely,

Jerry W. Sherrell Production Clerk

Lung W. Shanall

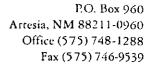
JWS/

Enclosures

ග

当 9

 $\sum_{i=1}^{n}$





VIA CERTIFIED MAIL 7015 0640 0006 7031 4806

Justin McClelland 505 La Fonda Drive Roswell, NM 88201

Dear Sir or Madam:

This letter will serve as notice, that Mack Energy Corporation has requested administrative approval from the NMOCD for Off Lease Measurement for our Lava Fee Lease Gas Production, gas sales point is located on the Burnett Fee Lease.

The Lava Fee Lease is located SE/4SE/4 Sec. 3 T23S R27E Eddy County, NM. The gas sales meter will be location on the Mammoth Fee CTB NE/4 SW/4 Sec. 3 T23S R27E Eddy County, NM. Mack Energy will install a gas production meter to maintain proper allocation for the Lava Fee lease.

Should your company have any objection, it must be filed in writing within twenty (20) days from the date of this notice. The Division Director may approve the application for Off Lease Storage Measurement if no objection has been made within the 20 days after the application has been received.

Sincerely.

Jerry W. Sherrell Production Clerk

leny W. Shanall

JWS/

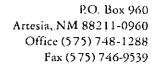
Enclosures

אַווּך קוווי

ф

ΑM

.





VIA CERTIFIED MAIL 7015 0640 0006 7031 4813

James W. Marbach 1762 Queen Highway Carlsbad, NM 88220

Dear Sir or Madam:

This letter will serve as notice, that Mack Energy Corporation has requested administrative approval from the NMOCD for Off Lease Measurement for our Lava Fee Lease Gas Production, gas sales point is located on the Burnett Fee Lease.

The Lava Fee Lease is located SE/4SE/4 Sec. 3 T23S R27E Eddy County, NM. The gas sales meter will be location on the Mammoth Fee CTB NE/4 SW/4 Sec. 3 T23S R27E Eddy County, NM. Mack Energy will install a gas production meter to maintain proper allocation for the Lava Fee lease.

Should your company have any objection, it must be filed in writing within twenty (20) days from the date of this notice. The Division Director may approve the application for Off Lease Storage Measurement if no objection has been made within the 20 days after the application has been received.

Sincerely,

Jerry W. Sherrell Production Clerk

W. Shevell

JWS/

Enclosures

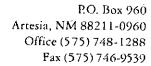
5

ဘ

79

<u>က</u>

 $\frac{2}{3}$





VIA CERTIFIED MAIL 7015 0640 0006 7031 4820

COG Production, LLC 550 West Texas Ave. Suite 100 Midland, TX 79701

Dear Sir or Madam:

This letter will serve as notice, that Mack Energy Corporation has requested administrative approval from the NMOCD for Off Lease Measurement for our Lava Fee Lease Gas Production, gas sales point is located on the Burnett Fee Lease.

The Lava Fee Lease is located SE/4SE/4 Sec. 3 T23S R27E Eddy County, NM. The gas sales meter will be location on the Mammoth Fee CTB NE/4 SW/4 Sec. 3 T23S R27E Eddy County, NM. Mack Energy will install a gas production meter to maintain proper allocation for the Lava Fee lease.

Should your company have any objection, it must be filed in writing within twenty (20) days from the date of this notice. The Division Director may approve the application for Off Lease Storage Measurement if no objection has been made within the 20 days after the application has been received.

Sincerely,

Jerry W. Sherrell **Production Clerk**

lang W. Shevell

JWS/

Enclosures

ω.