

AE Order Number Banner

Report Description

This report shows an AE Order Number in Barcode format for purposes of scanning. The Barcode format is Code 39.



App Number: pDD00000082002

DD - 8
AMOCO PRODUCTION CO



STATE OF NEW MEXICO ENERGY AND MINERALS DEPARTMENT OIL CONSERVATION DIVISION

1935 - 19

1933 - 1985 POST OFFICE BOX 2088

STATE LAND OFFICE BUILDING SANTA FE. NEW MEXICO 87501 1505) 827-5800

July 17, 1985

Amoco Production Company Petroleum Center Building 501 Airport Drive Farmington, New Mexico 87401

Attention: W. J. Holcomb

ADMINISTRATIVE ORDER DD-8 (SNSL)

Gentlemen:

Under the provisions of Rule 111 (C) and (D), Amoco Production Company made application to the New Mexico Oil Conservation Division on May 8, 1985, for permission to directionally drill and complete three wells shown on Exhibit "A"..

The Division Director Finds That:

- (1) The application has been duly filed under the provisions of Rule 111 (D) of the Division Rules and Regulations;
- (2) Satisfactory information has been provided that all offset operators have been duly notified;
- (3) The applicant, Amoco Production Company, is the owner and operator of said wells, the unorthodox surface locations and orthodox bottomhole locations of which are listed on said Exhibit "A".
- (4) The applicant seeks to directionally drill said wells to avoid the surface owner's cultivated fields.
- (5) Said operator proposes to kick off at such a depth feasible to be within 50 feet of said bottomhole locations (See Exhibit "A").
- (6) The acreage dedicated to said wells is shown on Exhibit "A".

- (7) The applicant should be required to determine the subsurface location of the bottom of the hole by means of a continuous multi-shot directional survey conducted subsequent to said directional drilling, if said well is to be completed as a producing well.
- (8) Approval of the subject application will prevent the drilling of unnecessary wells, avoid the augmentation of risk arising from the drilling of an excessive number of wells, and otherwise prevent waste and protect correlative rights.

IT IS THEREFORE ORDERED THAT:

- (1) The applicant, Amoco Production Company, is hereby authorized to directionally drill said wells listed on Exhibit "A" whose unorthodox surface locations and orthodox bottomhole locations are listed on said Exhibit "A".
- (2) That said kick-off point should be adequate to penetrate the zone of interest within 50 feet of said bottomhole locations.

PROVIDED HOWEVER, that prior to the above-described directional drilling, the applicant shall establish the location of the kick-off point by conducting a continuous multi-shot directional survey of the well.

PROVIDED FURTHER, that subsequent to the above-described directional drilling, should said well be a producer, a continuous multi-shot directional survey shall be made of the wellbore from total depth to the kick-off point with shot points not more than 100 feet apart; that the operator shall cause the surveying company to forward a copy of the survey report directly to the Santa Fe office of the Division, P. O. Box 2088, Santa Fe, New Mexico 87501, and the operator shall notify the Division's Aztec District Office of the date and time said survey is to be commenced.

- (3) Form C-105 shall be filed in accordance with Division Rule 1105 and the operator shall indicate thereon true vertical depth in addition to measured depths.
- (4) That the acreage dedicated to said wells should be that as listed on Exhibit "A".
- (5) Jurisdiction of this cause is retained for the entry of such further orders as the Division may deem necessary.



W. J. Holcomb District Manager July 1, 1985

Mr. Gilbert Quintana New Mexico Oil Conservation Division P. O. Box 2088 Santa Fe, NM 87501

File: DDL-701-400.1

Application for Directional Drilling Gallegos Canyon Unit No. 236R SE/SE Section 14, T28N, R12W San Juan County, New Mexico

L 29 1985 OIL CONSERVATION DIVISION SANTA FE

Amoco Production Company

Petroleum Center Building 501 Airport Drive

505-325-8841

Farmington, New Mexico 87401

Amoco Production Company hereby requests approval to directionally drill the Gallegos Canyon Unit No. 236R. The proposed surface location is 515' FSL x 770 FEL, Section 14, T28N, R12W. The proposed bottom hole location is 1850' FSL x 1190' FEL Section 14, T28N, R12W.

The reason the subject well is being deviated is to avoid the surface owner's cultivated fields.

A copy of this application is being sent by certified mail to the offset lease holders, Southland Royalty Company and Texaco, with the request that they furnish you a waiver of objection and return one copy of the same to me.

Sincerely,

Original Signed W. J. Holcomb by BDS

LJM/ct

Attachments

Texaco Inc.

Mr. Ernie Busch New Mexico Oil Conservation Division 1000 Rio Brazos Road Aztec, NM 87410

R. J. Criswell cc: Rm. AB 1152

hereby waives objection to Amoco's application to directionally drill the above referenced well.

AM17

Manager-Operations

LEAR

PETROLEUM EXPLORATION, INC.

950 ONE ENERGY SQUARE / PHONE 214/363-6085 4925 GREENVILLE AVENUE / DALLAS, TEXAS 75206

July 26,1985

Mr. Gilbert Quintana New Mexico Oil Conservation Division P.O.Box 2088 Santa Fe, New Mexico 87501



RE: File DDL-699-400.1

Application for Directional

Drilling

Gallegos Canyon Unit No. 222E SE/SE Section 12-T28N-R13W San Juan County, New Mexico

Dear Sir:

Enclosed please find an executed form requested by Amoco Production Company. Lear Petroleum Exploration, Inc. approves the directional drilling of the above referenced well.

A copy of this letter and an executed approval form will also be forwarded to Mr. W. J. Holcomb, Amoco Production Company.

Sincerely,

Art Henderson Drilling Engineer

AH/sh

cc: W. J. Holcomb Amoco Production Company Petroleum Center Building 501 Airport Drive Farmington, New Mexico 87401



Release Immediately STATE OF NEW MEXICO

ENERGY AND MINERALS DEPARTMENT

OIL CONSERVATION DIVISION

1914	Dat	te	- 17-8	5	
Y ANAYA VERNOR		* v		*	POST OFFICE BOX 2088 STATE LAND OFFICE BUILDIN
**************************************					SANTA FE, NEW MEXICO 875 (505) 827-5800
			· · · · · · · · · · · · · · · · · · ·		
Operator		PROD.		1	
	ETROLE UM	REPORT DE	UK-	•	
<u> </u>	FARMING	TON, NA	4 87401		
Attention:		丁. HÓLC	OMB		
SA AND		9	DLE LOCK	ations .	
> # AND OR	THO 00 X	Bolton	(D)		1
ADMINI	STRATIVE OR	DER DD		(SNSL	·)
Gentlemen:					
	,	, ,	1 (a) and	(D) 4M 0	ĈĎ
Under the p	rovisions (of Rule II. de applica	tion to th	e New Mexi	
P200.CO. Conservation	Dirrigion	on N	1AY - B	- 1789	for 2 WE
permission	to direct	cionally o	rill and	F. A	
SHOWN			-KItiBIT		
	n Director				
	The applica	ation has	been duly	filed unde	r the
provisions	of Rule l	[11 (D) of	the Divi	sion Rules	and
Regulations			- 10 m	· 1 - 3	
(2)	Satisfactor	y informat	ion has bee	en provided	that arr
	rators have			4.5	•
(3)	The applica	ant, AMO	co peod	SAID WEL	is Ex
UNDETH OPO X	and operat	cation of	which	STED ON SAID	ATT.
the		line and	etaion ARE	teet II	om the VA
		a loe	1 \ / -\	1,11	
POLI		County	New Mexic	. ·	1
	mho applica	nt seeks t	o direction	hally drill	said well
(4)	off from	the vertica	ar a del	our or appear	
		drilling	such a M	to avoid the	surface
owner's cultiv	ated fields	-		CO avoi~	
			1	The state of the s	- Secton
<u> </u>				to kic	koff at
5.) S	aid ope	an un		to be u	uithin
Su	ch a de		albis.	e locati	ONS
	of Sqi		om viol'	E IOCA!	~ N >

20 - (Eust)	(SARIN DUKOLU) 2/5 OF ZECTIVE	(Joyah Griph) Els unt or sec. In	CLOLUM CHIMO STREET OF SET 18	(BUTTED WORDED	PIGECLIONIES.
Tolono so, tankaniaki	COMPANY WISH MAN HER STEP (BARENCE) (1160, LEST RESULTED HERE)	1820 ENT (2007)	(230 MOTTING) 1330 6201 (201 MOTTING) 1330 6201 (201 MOTTING) 1300 1300 1000 1000 1000 1000 1000 100	HOUTHOUL AND BEEN ALL SESSEE	PULLEROS COMAON
	ASTIFER 1820, EET 1830 EET 183	6 - 4	HOW WERE C	B ROMAN	



Mr. Gilbert Quintana New Mexico Oil Conservation Division P. O. Box 2088 Santa Fe, NM 87501

File: DDL-507-400.1

Application for Directional Drilling Gallegos Canyon Unit No. 222E SE/SE Section 12, T28N, R13W San Juan County, New Mexico

Amoco Production Company

Petroleum Center Building 501 Airport Drive Farmington, New Mexico 87401 505-325-8841



Amoco Production Company hereby requests approval to directionally drill the Gallegos Canyon Unit No. 222E. The proposed surface location is 790' FSL x 630' FEL, Section 12, T28N, R13W. The proposed bottom hole location is 1190' FSL x 1650' FEL Section 12, T28N, R13W.

The reason the subject well is being deviated is to avoid the surface owner's cultivated fields.

Sincerely,

LJM/ct

Attachments

Mr. Ernie Busch

New Mexico Oil Conservation Division

1000 Rio Brazos Road

W. J. Holcomby

Aztec, NM 87410

cc: R. J. Criswell

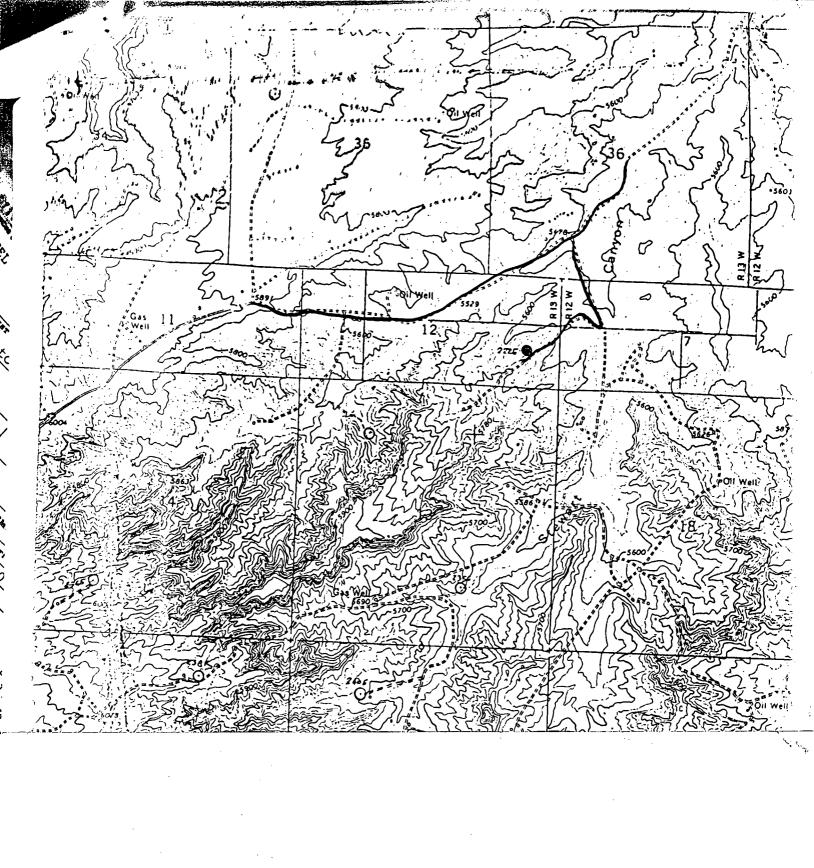
Rm. AB 1152

Staked Surface Location

NEW MEXICO OIL CONSERVATION COMMISSION WELL LOCATION AND ACREAGE DEDICATION PLAT

Form C-102 Supersedes G-128 Elfective 1-1-65

		All distances	must be from t	se outer boun	fortee of the Sec	tion.	•
Operator	e f. 70		Legs	•			Well No.
AMOCO PROI	DUCTION COMP	ANY	GA	LLEGOS C	ANYON UNI	r	222E
Unit Letter	Section	Township		Range	County	***	
P	12	28N	Į.	13h	r .	San Juan	
Actual Footage Loc	ation of Wells		····			out out.	
790	feet from the	South	ine and	630	6A 6 AL	East	.
Ground Level Elev:	Producing F		Pool	<u> </u>	feet from the	<u> </u>	line Dedicated Acreage:
5678	Dakot	a & Gallup	Pac	in Dale		C-11	i
					ota/Total		364.5/80 Acres
1. Outline th	e acreage dedi	cated to the sub	ject well by	r colored p	encil or hach	ure marks on t	the plat below.
2. If more th interest an		is dedicated to	the well, out	line each a	and identify t	he ownership	thereof (both as to working
		different owners unitization, forc			well, have t	he interests o	f all owners been consoli-
X Yes	□ No If	answer is "yes,"	type of con	solidation .	Uniti	zed	
				6.			
		e owners and tra-	ct descriptio	ns which h	ave actually	been consolie	lated. (Use reverse side of
this form if	necessary.)	 			·		
No allowab	le will be assig	ned to the well u	ntil all inter	ests have	been consoli	dated (by cor	nmunitization, unitization,
							n approved by the Commis-
sion.	•				•		••
······································	· •		·				CERTIFICATION
				•			
		3 3				I hereby	certify that the information con-
	364.5 Acr	es 32.			,	tained h	erein is true and complete to the
	·	W W			·	best of a	ny knowledge and bellef.
S	ec. 12		Sec	. 7	1	1	inal Cianad Ru
, ,	30.	and the same of	İ	• • .			inal Signed by D. Lawson
	. 1					1 1100000 -	
			<u>- то</u> -	7	1	D. I). Lawson
	- 8	630 8	1	-		Position	oist.
		. 8	1		ţ	Adm	. Supervisor
A . 1.	I		, 	<u> </u>		Company	
	5281		5,	4,		Amod	co Production Co.
The second second	1 × 5	<u> </u>	*		and the state of	Date	**
·		•				1-31-8	. · · · · · · · · · · · · · · · · · · ·
				•			
	Scal	le: 1" - 2000'					
		n				I hereby	certify that the well location
	DECE	IVED					this plat was plotted from field
•	REO-			۰ ۱	· [77]		octual surveys made by me or
4.5	MAR S	2 6 1985		EIV!	E 1111		supervision, and that the same
				15 11 m	- 10)		and correct to the best of my
	BUREAU OF LA	ND MANAGEMELA RESOURCE AREA	111 15 0		_	1 .	e and belief.
<i>:</i>	FARMINGTON	N.C.	101	· ~ 10X	C_{i}	, , , , , , , , , , , , , , , , , , ,	• und berren
			TIM WIL	IR 18 198	all.	1	
		,	• • • • • • • • • • • • • • • • • • • •				
•			OIF	DIST.	<u> </u>	Date Survey	1ANO
<u>*</u>			<u> </u>	DIDI.	-	Febru	GALBURS SUR 185
:						Registered	Protos long! Endineer
•.						and Edu	(ASA)
. 19	•	_				dela	TENDOT 9
l.	, , 🕥	·	/ -	1:		Fred V	Kern Jr.
Jak	ed I	n face	400	at106	7	Centificate	No
	**				-	3750	S KERR.






May 8, 1985

Mr. Gilbert Quintana New Mexico Oil Conservation Division P. O. Box 2088 Santa Fe, NM 87501

File: DDL-505-400.1

Application for Directional Drilling Gallegos Canyon Unit No. 234E NW/NW Section 14, T28N, R13W San Juan County, New Mexico **Amoco Production Company**

Petroleum Center Building 501 Airport Drive Farmington, New Mexico 87401 505-325-8841



Amoco Production Company hereby requests approval to directionally drill the Gallegos Canyon Unit No. 234E. The proposed surface location is 910' FNL x 790' FWL, Section 14, T28N, R13W. The proposed bottom hole location is 1600' FNL x 1850' FWL Section 14, T28N, R13W.

The reason the subject well is being deviated is to avoid the surface owner's cultivated fields.

Sincerely,

LJM/ct

Attachments

cc: Mr. Ernie Busch

New Mexico Oil Conservation Division

1000 Rio Brazos Road Aztec, NM 87410

W. J. Holcombros

cc: R. J. Criswell Rm. AB 1152

Km. AB 115

Staked Surface Location

STATE OF NEW MEXICO
ENERGY AND MINERALS DEPARTMENT SA

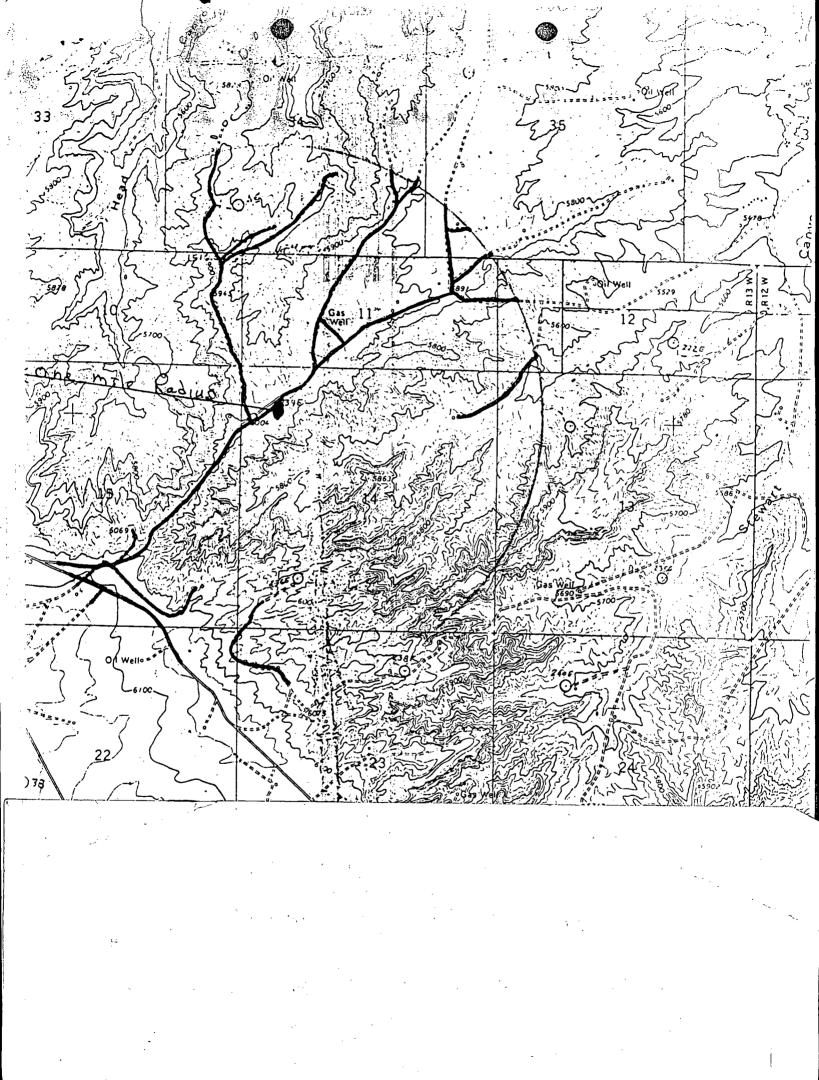
P. O. BOX 2018

Form C-107 kevisêd 10-1

SANTA FE, NEW MEXICO 87501

All distances must be from the cuter houndaries of the Section

I Community			Leu		,	· · · · · · · · · · · · · · · · · · ·	Well No.
AMOCG PROD	UCTION COMPAN	Y		GALLEGOS CANYON UNI		የ ጥ	23l.E
Unit Letter	Section	Township	***	Range Count		<u>`</u>	
D	14	2	8n	13W	Sa	in Juan	
Actual Footage Loca	ition of Well:	North		790		West	
Ground Level Elev:	Producing For		line and Pool		feet from the		line
5990	Dakota	٤ Galluj	p Ba	sin Dakota	/Totah C	allup Ext.	320/80 Acres
1. Outline the	e acreage dedica	ted to the		•		ire marks on the pl	at below.
*				And the second	85 Ts.		
2. If more th	an one lease is	dedicated	to the well, ou	tline each an	d identify th	ne ownership there	of (both as to working
interest an	d royalty).					*	
3. Il more tha	n one lease of d	ifferent ow	nership is dedi	cated to the w	rell, have th	ie interests of all	owners been consoli-
	ommunitization, u						
i un Gal eige gebeen	i. Liineed ee o <mark>h</mark> tys ja mõnek kansanaa ja ja vanna s	ar watan		11.1	Theirie	- wight	
[X] Yes	No If an	iswer is "y	es;" type of co	nsolidation _	Unitiz	rea	
If answer is	s "no," list the o	owners and	tract descripti	ons which ha	ve actually	been consolidated.	(Use reverse side of
this form if	necessary.)	<u> </u>	•			:	<u> </u>
							tization, unitization,
	ng, or otherwise)	or until a n	ion-standard un	t, eliminating	such intere	ests, has been app	roved by the Commis-
sion.	<u> </u>						4-2
						CE	RTIFICATION
	!	. #	•	1		Lam constant	
9		-		1		VI I	that the information con-
6	· . ·			1 : 1		U 1 .	true and complete to the velocities of the veloc
790' .	l		4.7	, ¦ ⊙	• •.	Original Signed	
				i	- 1 1	D.D. Lawson	
 				i		D. D. Lav	vson
j.		•		!		Position	
	1			!		Dist. Adm	in. Supervisor
	1					Company	dustion Company
	Sec			i		Date Pro	duction Company
						i 1	/8/85
	<u> </u>						
	1		REC	EIVE	D		y that the well location
		,*	rec	1 4 1985			lat was plotted from field surveys made by me or
	1			1	*		ision, and that the same
	The state of the s		BUREAU OF LA	AND MANAGEN APE CLIPCE A	IENT	1 1	rrect to the best of my
4.	1:	1				knowledge and b	ellef.
		-	 ,-	!			•
	. 1	·		11	*		
	1			1	i	Date Surveyed	- 1/0 Del 2
	I .					January 18	
٠.	. I					and Land Surve	1 1 1
,	t		-	1 1		tuck	example
9	<u>. </u>		<u> </u>			Fred B. Ke	rr dr.
	Stak.	ed '	Sur fa	ce Lo	scati	OH BURGER	





May 8, 1985

Mr. Gilbert Quintana New Mexico Oil Conservation Division P. O. Box 2088 Santa Fe, NM 87501

File: DDL-506-400.1

Application for Directional Drilling Gallegos Canyon Unit No. 236R SE/SE Section 14, T28N, R13W San Juan County, New Mexico

OIL CONSERVATION DIVISION

SANTA FE

Amoco Production Company

Petroleum Center Building 501 Airport Drive

Farmington, New Mexico 87401 505-325-8841

Amoco Production Company hereby requests approval to directionally drill the Gallegos Canyon Unit No. 236R. The proposed surface location is 515' FSL x 770 FEL, Section 14, T28N, R12W. The proposed bottom hole location is 1850' FSL x 1190' FEL Section 14, T28N, R12W.

The reason the subject well is being deviated is to avoid the surface owner's cultivated fields.

Sincerely,

LJM/ct

Attachments

Mr. Ernie Busch

New Mexico Oil Conservation Division

1000 Rio Brazos Road

W. J. Holcombass

Aztec, NM 87410

cc: R. J. Criswell Rm. AB 1152

Staked Surface Location

HEW MEXICO

IL CONSERVATION DIVIS - N

F. O. BOX 2048

SANTA FE. NEW MEXICO 07501

Form C-102 kevised (10-1)

All distances must be from the cuter houndaries of the Yestlan.

·					130			
amodo prod	DUCTION COMPAN	Y	GALLEGOS CAN	יייי איייי אייייי	236R			
Unit Letter	Section	Township	Range	County				
Р	14	28N	13W	San Juan				
Actual Footage Loc	feet from the	South line and	770 10	et from the Eas	t line			
Ground Level Elev: 5781	Producing Form	ta & Gallup	_{P∞1} Basin Dakota/	Totah Gallup	Ext. 320/80			
1. Outline the	e acreage dedica	ted to the subject we	Il by colored pencil	or hachure marks	on the plat below.			
 Outline the acreage dedicated to the subject well by colored pencil or hachure marks on the plat below. If more than one lease is dedicated to the well, outline each and identify the ownership thereof (both as to working interest and royalty). 								
		llerent ownership is d nitization, force-poolir		, have the interes	ts of all owners been consoli-			
X Yes	No If an	swer is "yes;" type of	consolidation	Unitized				
		wners and tract descr	iptions which have a	ictually been cons	solidated. (Use reverse side of			
	necessary.)	1	<u> </u>					
					communitization, unitization, been approved by the Commis-			
					CERTIFICATION			
İ	! !		1 ,	11	CERTIFICATION			
	i		1	I he	reby cerilly that the information con-			
	i		į	' L I	ed herein is true and complete to the			
	į		1 - n	best	of my knowledge and belief.			
	i		FINE	11	·			
	Ì	DEC	BISAGB5	Name				
-			B 12/085 MANAGEMEN F LAND MANAGE ARE	17	iginal Signed By			
	1	77	NO MAINTUE ARE	Positio	D.B. Lawson District			
	ĺ	SEAU C	TON RUSOUT	Adr	ninistrative Supervisor			
	!	BUREMING		Compa	ny Duradication Company			
	1		1	Amo	co Production Company			
	1 56	ec.	1	Date	2/5/85			
			1					
					1			
	ļ.		1	11 1	reby certify that the well location			
	.1	1),	1		n on this plat was plotted from field			
	1	j	1		of actual surveys made by me or my supervision, and that the same			
	İ				ue and correct to the East of my			
			ļ	II I	ledge and belief.			
		<u> </u>						
		Ĭ		Date Su	rvoyed			
	1		ŀ ·		ary 18, 1985			
.	1		(Q)—	<i>(13.1 ' - 1</i> 11 ' ' ' ' ' ' ' '	red Professional Engineer			
	1	Į.	1 7	1 2				
	ı			Fred	be Kerr dr.			
	Lane		1		nie No.			
	KRA ?	Surface	hocatio	n	and the second			

STATE OF NEW MEXICO

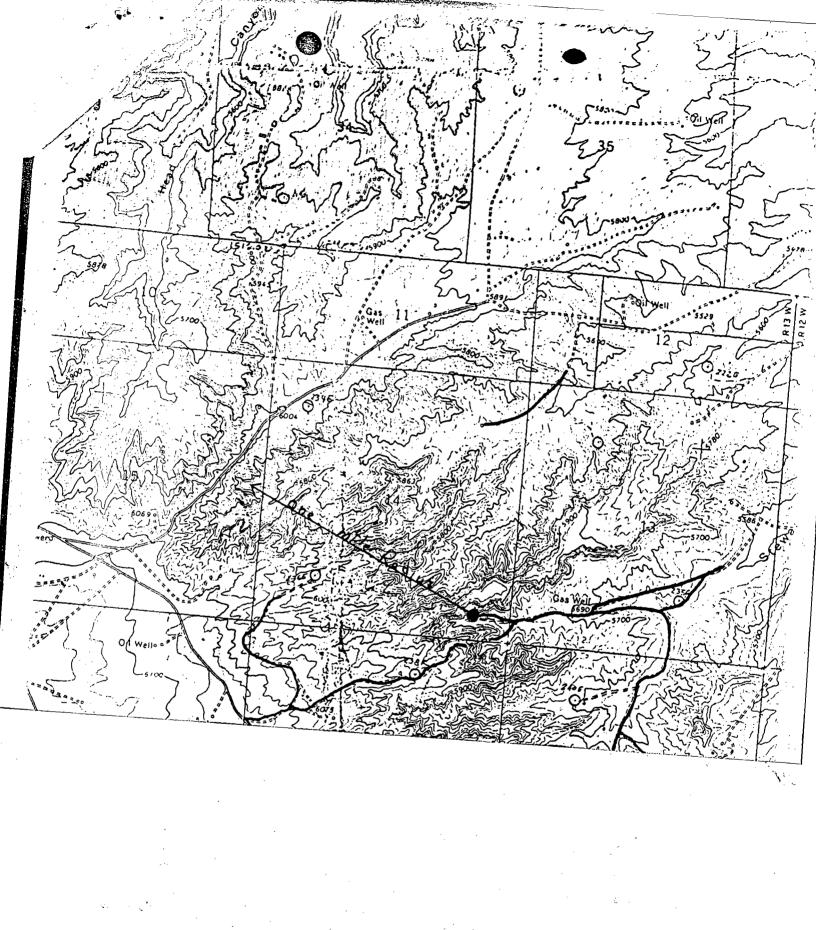
OIL CONSERVATION DIVISION

P. O. BOX 2088

Form C-102 Revised 10-1-78

ENERGY AND MINERALS DEPARTMENT SANTA FE, NEW MEXICO 87501

'All distances must be from the outer boundaries of the Section.								
Guerator			Lease			Well No.		
Amoco Produ				s Can	yon Unit	236R		
1 - 1	ction	Township	Range		County			
Actual Footage Location	14	28N	1 13	W	San Juan			
1850 test from the South to 1100 Book								
Ground Level Elev.	Froducing Form		Pool	1661	Tionithe Last	Ine Dedicated Acreage:		
5781	Dakota 8	Gallup	Basin DA	.kota/	Totah Gallup	1		
Actions								
 Outline the acreage dedicated to the subject well by colored pencil or hachure marks on the plat below. If more than one lease is dedicated to the well, outline each and identify the ownership thereof (both as to working interest and royalty). 								
dated by comm	3. If more than one lease of different ownership is dedicated to the well, have the interests of all owners been consolidated by communitization, unitization, force-pooling.ctc?							
X Yes	No II ans	wer is "yes;" type o	l consolidation	<u>U</u>	nitized			
If answer is "this form if nee		vners and tract desc	riptions which	have act	ually been consolid	ated(Use-reverse side of		
No allowable w	ill be assigned	to the well until all	interests have	been co	onsolidated (by con	munitization, unitization,		
forced-pooling,	or otherwise) or	until a non-standard	unit, eliminat	ing such	interests, has been	approved by the Division.		
Pca	naces	l Botton	a Hole		ocation			
	PUSEU	7011011	11010		000	CERTIFICATION		
ř	ľ	j			· []			
	1		i		I hereby	certify that the information con-		
	ı				toined be	rain is true and complete to the		
[1		ľ		11 /	knowledge and belief.		
	1.		.1			Sharraw		
	1	ĺ	1		Nume). Shaw		
<u></u>	+			 -		Supervisor		
	1		1		Position			
	1		i		Amod	co Production Co.		
	[! !		Сопрату			
			i		Date	5-8-85		
in .	İ.		1		Date			
	1		ł					
	l		İ	ì .				
4	1		. 1			certify that the well location		
į.	* 1		-			this plat was plotted from field scrual surveys made by me or		
	j	i	I <u>O</u>	-1190		supervision, and that the same		
;	l	i	!			nd carrect to the best of my		
	1			-	knowledge	and belief.		
	<u> </u>							
	I		100			1		
	l		1 00		Date Surveye	·d		
)	I		11					
	 		i		8 1	roteasional Engineer		
	i	<u> </u>	1		and/or Lund	Paraekot		
	1	1	!]					
f-					Certificate N	0,		
(330 660 BU 13	20 1460 1960 2	310 2640 2000	1900 1000	800	0			







Amoco Production Company

Petroleum Center Building 501 Airport Drive Farmington, New Mexico 87401 505-325-8841

W. J. Holcomb District Manager

July 1, 1985

Mr. Gilbert Quintana New Mexico Oil Conservation Division P. O. Box 2088 Santa Fe, NM 87501

File: DDL-701-400.1

Application for Directional Drilling Gallegos Canyon Unit No. 236R SE/SE Section 14, T28N, R12W San Juan County, New Mexico

Amoco Production Company hereby requests approval to directionally drill the Gallegos Canyon Unit No. 236R. The proposed surface location is 515' FSL x 770' FEL, Section 14, T28N, R12W. The proposed bottom hole location is 1850' FSL x 1190' FEL Section 14, T28N, R12W.

The reason the subject well is being deviated is to avoid the surface owner's cultivated fields.

A copy of this application is being sent by certified mail to the offset lease holders, Southland Royalty Company and Texaco, with the request that they furnish you a waiver of objection and return one copy of the same to

Sincerely,
W. J. Holcombals

LJM/ct

Attachments

cc: Mr. Ernie Busch

New Mexico Oil Conservation Division

1000 Rio Brazos Road Aztec, NM 87410 cc: R. J. Criswell Rm. AB 1152

hereby waives objection to Amoco's application to directionally drill the above referenced well.



Amoco Production Company

Petroleum Center Building 501 Airport Drive Farmington, New Mexico 87401 505-325-8841

W. J. Holcomb District Manager July 1, 1985

Mr. Gilbert Quintana New Mexico Oil Conservation Division P. O. Box 2088 Santa Fe, NM 87501

File: DDL-700-400.1

Application for Directional Drilling Gallegos Canyon Unit No. 234E NW/NW Section 14, T28N, R13W San Juan County, New Mexico



Amoco Production Company hereby requests approval to directionally drill the Gallegos Canyon Unit No. 234E. The proposed surface location is 910' FNL x 790' FWL, Section 14, T28N, R13W. The proposed bottom hole location is 1600' FNL x 1850' FWL Section 14, T28N, R13W.

The reason the subject well is being deviated is to avoid the surface owner's cultivated fields.

A copy of this application is being sent by certified mail to the offset lease holders, Southland Royalty Company and Texaco, with the request that they furnish you a waiver of objection and return one copy of the same to me.

Sincerely,

LJM/ct

Attachments

cc: Mr. Ernie Busch

New Mexico Oil Conservation Division

1000 Rio Brazos Road

W. J. Holcombas

Aztec, NM 87410

cc: R. J. Criswell

Rm. AB 1152

hereby waives objection to Amoco's application to directionally drill the above referenced well.



Amoco Production Company

Petroleum Center Building 501 Airport Drive Farmington, New Mexico 87401 505-325-8841


W. J. Holcomb District Manager

July 1, 1985

Mr. Gilbert Quintana New Mexico Oil Conservation Division P. O. Box 2088 Santa Fe, NM 87501

File: DDL-699-400.1

Application for Directional Drilling Gallegos Canyon Unit No. 222E SE/SE Section 12, T28N, R13W San Juan County, New Mexico



Amoco Production Company hereby requests approval to directionally drill the Gallegos Canyon Unit No. 222E. The proposed surface location is 790' FSL x 630' FEL, Section 12, T28N, R13W. The proposed bottom hole location is 1190' FSL x 1650' FEL Section 12, T28N, R13W.

The reason the subject well is being deviated is to avoid the surface owner's cultivated fields.

A copy of this application is being sent by certified mail to the offset lease holders, Sun Oil and Lear Petroleum, with the request that they furnish you a waiver of objection and return one copy of the same to me.

Sincerely,

LJM/ct

Attachments

cc: Mr. Ernie Busch

New Mexico Oil Conservation Division

1000 Rio Brazos Road Aztec, NM 87410

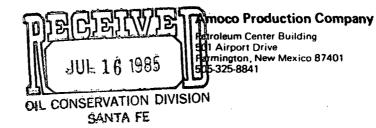
W. J. Holcombas

cc: R. J. Criswell Rm. AB 1152

hereby waives objection to Amoco's application to directionally drill the above referenced well.



July 1, 1985



Mr. Gilbert Quintana New Mexico Oil Conservation Division P. O. Box 2088 Santa Fe. NM 87501

File: DDL-701-400.1

Application for Directional Drilling Gallegos Canyon Unit No. 236R SE/SE Section 14, T28N, R12W R13W San Juan County, New Mexico

Amoco Production Company hereby requests approval to directionally drill the Gallegos Canyon Unit No. 236R. The proposed surface location is 515' FSL x 770' FEL, Section 14, T28N, R12W. 13 The proposed bottom hole location is 1850' FSL x 1190' FEL Section 14, T28N, R12W. 13

The reason the subject well is being deviated is to avoid the surface owner's cultivated fields.

A copy of this application is being sent by certified mail to the offset lease holders, Southland Royalty Company and Texaco, with the request that they furnish you a waiver of objection and return one copy of the same to

Sincerely,

Original Signed W. J. Holcomb by BDS

LJM/ct

Attachments

cc: Mr. Ernie Busch

New Mexico Oil Conservation Division

1000 Rio Brazos Road

Aztec, NM 87410

cc: R. J. Criswell Rm. AB 1152

Amoco's application to directionally drill the above referenced well at the

Corrected location

THAT 7-11-85



July 1, 1985



Amoco Production Company

Petroleum Center Building 501 Airport Drive Farmington, New Mexico 87401 505-325-8841

Mr. Gilbert Quintana New Mexico Oil Conservation Division P. O. Box 2088 Santa Fe, NM 87501

File: DDL-700-400.1

Application for Directional Drilling Gallegos Canyon Unit No. 234E NW/NW Section 14, T28N, R13W San Juan County, New Mexico

Amoco Production Company hereby requests approval to directionally drill the Gallegos Canyon Unit No. 234E. The proposed surface location is 910' FNL x 790' FWL, Section 14, T28N, R13W. The proposed bottom hole location is 1600' FNL x 1850' FWL Section 14, T28N, R13W.

The reason the subject well is being deviated is to avoid the surface owner's cultivated fields.

A copy of this application is being sent by certified mail to the offset lease holders, Southland Royalty Company and Texaco, with the request that they furnish you a waiver of objection and return one copy of the same to me.

Sincerely,

Original Signed W. J. Holcomb by BDS

LJM/ct

Attachments

Mr. Ernie Busch

New Mexico Oil Conservation Division

R. J. Criswell cc:

Rm. AB 1152

1000 Rio Brazos Road

Aztec, NM 87410

hereby waives objection to Amoco's application to directionally drill the above referenced well.