

WALTER DUNGAN OIL PROPERTIES Post Office Box 137 Durango, Colorado

July 14, 1967

New Address: 1800 Security Life Building Denver, Colorado 80202

Re:

Walter Duncan, North Hogback 6, No. 2,  $SW_4^1NW_4^1$  6, T29N-R16W, San Juan County, New Mexico

Mr. George M. Hatch State of New Mexico Oil Conservation Commission Box 2088 Santa Fe, New Mexico

Dear Mr. Hatch:

Thank you for your letter of July 11th. I am sorry we have not replied sooner to your letter of June 9th; however, we have been in the midst of an office relocation.

There are no offsetting operators to notify in the case of the subject unorthodox location. Walter <u>Duncan owns all of Section 6 and</u> <u>all of Section 1</u>. Therefore, we are completely surrounded by our own acreage. We do request that you grant the approval to this location.

Yours very truly,

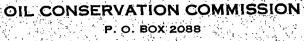
WALTER DUNCAN

Raymond T. Duncan

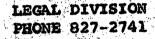
MAIN OFFICE O

267 JUL 17 AM 8

RTD:br



SANTA FE, NEW MEXICO



July 11, 1967

Mr. Walter Duncan Post Office Box 137 Durango, Colorado

Attention: Mr. Raymond T. Duncan

Re: Walter Duncan North Hogback 6 Well No. 2, SW/4 NW/4 of Section 6, Township 29 North, Range 16 West, NMPM, San Juan County, New Mexico

Gentlemen:

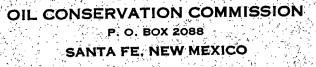
By letter of June 9, 1967, I notified you that your application for administrative approval of an unorthodox location for the abovedescribed well would be held in abeyance until you notified the Commission that offset operators had been notified.

The Commission would appreciate hearing from you as to whether or not you are still interested in receiving approval of the nonstandard location.

Very truly yours,

GEORGE M. HATCH Attorney

GMH/esr



LEGAL DIVISION PHONE 827-2741

June 9, 1967

Mr. Walter Duncan Post Office Box 137 Durango, Colorado

Attention: Mr. Raymond T. Duncan

Re: Walter Duncan North Hogback 6 Well No. 2, SW/4 NW/4 of Section 6, Township 29 North. Range 16 West, NMPM, San Juan County, New Mexico

Gentlemen:

P

Rule 104 F of the Commission Rules and Regulations requires all operators of proration or spacing units offsetting the unit for which the unorthodox location is sought to be notified of the application by certified or registered mail.

The plat you submitted does not identify the offset ownership to the west of your proposed unit.

Your application will be held in abeyance until you notify the offset operators, both direct and diagonal, to the west of your proposed unit of your application and inform the Commission that the operators have been notified.

Very truly yours,

GEORGE M. HATCH Attorney

GMH/esr

cc: Oil Conservation Commission - Aztec

WALTER DUNGAN Post Properties Post Properties DURANGO, COLORADO June 8, 1967

> Re: Walter Duncan North Hogback 6 Well No. 2  $SW_{4}^{1}NW_{4}^{1}$  6-29N-16W San Juan County, New Mexico

New Mexico Oil Conservation Commission Attention: Mr. A. L. Porter, Jr. Box 2088 Santa Fe, New Mexico

Dear Mr. Porter:

z

Enclosed is a copy of Well Location and Acreage Dedication plat for our proposed North Hogback 6 No. 2 test. Also enclosed for your information are copies of our letter to the Oil Conservation Commission in Aztec dated June 3rd and their reply dated June 7th.

As noted on the plat, the location is staked 130' from the south line of the  $SW_{4}^{1}NW_{4}^{1}$  of Section 6. It is impossible to move the location to the north because of the group of buildings which is also shown on the plat. Walter Duncan is lessee of all of Section 6 under Navajo Tribal Lease 14-20-0603-10008. Mr. Weldon Julander has a Designation of Operator covering the  $SW_{4}^{1}SE_{4}^{1}$  of this section; however, that acreage is in no way affected by our proposed location.

Your early consideration and approval of this location are respectfully requested. If there is any other information you need in this regard, please let us know.

Yours very truly,

WALTER DUNCAN

Kaymond J. Duncan

Raymond T. Duncan (6)

RTD:br Encls.

cc: OCC, Aztec Mr. Tom Dugan

Dictated, but not read

## 00 HOIL JO NIV June 3, 1967

Jun 9

5

New Mexico Oil and Gas Conservation Commission 1000 Rio Brazos Road Aztec, New Mexico

Gentlemen:

Enclosed in duplicate are copies of Application for Permit to Drill and Well Location and Acreage Dedication Plat for our proposed North Hogback 6, No. 2.

This location is staked 130' north of the south line of the  $SW_2NW_2^{\frac{1}{2}}$ as noted on the plat. A location 330' north of the south line is impossible due to a group of buildings which is also shown on the plat. Your approval of this location as staked is respectfully requested.

If we may furnish any additional information in this regard, please let us know.

Yours very truly,

WALTER DUNCAN

RTD:br Encl.

Raymond T. Duncan

Dictated, but not read

MEXICO OIL CONSERVATION COMMISSION WELL LOCATION AND ACREAGE DEDICATION PLAT

Form (10) Supervisies (128) Effective (11-1)

<ul> <li>hit Letter</li> <li>ctual Footage Loca</li> <li>2666</li> <li>cound Level Elev:</li> <li>5005</li> <li>1. Outline the</li> <li>2. If more that interest and</li> <li>3. If more that dated by co</li> <li>Yes</li> <li>If answer is this form if No allowab</li> </ul>	6 tion of Well: feet from the Producing Format Deal e acreage dedicated an one lease is ded d royalty). n one lease of diffi- ommunitization, unit No If answ s "no," list the ow necessary.) le will be assigned	tion <b>kota</b> d to the subject edicated to the erent ownership tization, force-p wer is "yes," ty mers and tract to the well unt	well, outlin p is dedicate pooling.etc? ype of consol descriptions	16 W 330 undesig olored penc a each and ed to the we lidation which have	feet from the feet from the mated il or hachure identify the ell, have the e actually be en consolidat	San Jus Vest De e marks on the ownership ther interests of a een consolidate ited (by commu- sts, has been ap	line edicated Acreage: 40 Acres
<ul> <li>ctual Footage Loca</li> <li>2666</li> <li>cound Level Elev:</li> <li>5005</li> <li>1. Outline the</li> <li>2. If more that interest and</li> <li>3. If more that dated by co</li> <li>Yes</li> <li>If answer is this form if No allowabl forced-poold</li> </ul>	6 tion of Well: feet from the Producing Format Deal e acreage dedicated an one lease is ded d royalty). n one lease of diffi- ommunitization, unit No If answ s "no," list the ow necessary.) le will be assigned	29 k rth line tion kota d to the subject edicated to the erent ownership tization, force-p wer is "yes," ty mers and tract to the well unti	e and Pool ct well by ca e well, outlin p is dedicate pooling. etc? ype of consol descriptions il all interes	16 W 330 undesig olored penc a e each and ed to the we lidation which have ts have bee	feet from the feet from the mated il or hachure identify the ell, have the e actually be en consolidat	<b>Vest</b> De e marks on the ownership ther interests of a een consolidate ited (by commu- sts, has been ap	line edicated Acreage: Acres plat below. reof (both as to working ll owners been consoli- ed. (Use reverse side of mitization, unitization, oproved by the Commis-
<ul> <li>2666</li> <li>cound Level Elev: 5005</li> <li>1. Outline the</li> <li>2. If more that interest and</li> <li>3. If more that dated by co</li> <li>Yes</li> <li>If answer is this form if No allowabl forced-poold</li> </ul>	feet from the Producing Format Producing Format Date an one lease dedicated an one lease is de d royalty). n one lease of diffeon munitization, unit No If answ s "no," list the ow necessary.) le will be assigned	tion <b>kota</b> d to the subject edicated to the erent ownership tization, force-p wer is "yes," ty mers and tract to the well unt	Pool ct well by co e well, outlin p is dedicate pooling. etc? ype of consol descriptions il all interes	undesigned pence olored pence are each and ed to the we lidation which have	feet from the mated il or hachure identify the ell, have the e actually be en consolidat	De e marks on the p ownership ther interests of a een consolidate uted (by commu- sts, has been ap	edicated Acreage: <b>4</b> (1) Acres plat below. reof (both as to working ll owners been consoli- d. (Use reverse side of mitization, unitization, pproved by the Commis-
5005 1. Outline the 2. If more that interest and 3. If more that dated by co U Yes If answer is this form if No allowabl forced-poold	Producing Format Producing Fo	tion <b>Kota</b> I to the subject edicated to the erent ownership tization, force-p wer is "yes," ty mers and tract to the well unt	Pool ct well by co e well, outlin p is dedicate pooling. etc? ype of consol descriptions il all interes	olored penc e each and ed to the we lidation which have	<b>mated</b> il or hachure identify the ell, have the e actually be en consolida	e marks on the ownership ther interests of a een consolidate ited (by commu sts, has been ap	edicated Acreage: <b>40</b> Acres plat below. reof (both as to working ll owners been consoli- d. (Use reverse side of mitization, unitization, proved by the Commis-
<ul> <li>2. If more that interest and</li> <li>3. If more that dated by co</li> <li>Yes</li> <li>If answer is this form if No allowabl forced-pool</li> </ul>	an one lease is de d royalty). n one lease of difformmunitization, uni D No If answ s "no;" list the ow necessary.) le will be assigned	edicated to the erent ownership tization, force-p wer is "yes," ty mers and tract to the well unt	well, outlin p is dedicate pooling.etc? ype of consol descriptions	e each and ed to the we lidation which have	identify the ell, have the e actually be en consolida	ownership ther interests of a een consolidate ited (by commu sts, has been ap	reof (both as to working Il owners been consoli d. (Use reverse side of mitization, unitization, oproved by the Commis-
dated by co Yes If answer is this form if No allowab forced-pooli	ommunitization, unit No If answ s "no;" list the ow necessary.) le will be assigned	tization, force-p wer is "yes," ty mers and tract to the well unt	pooling. etc? ype of consol descriptions il all interes	lidation which have ts have bee	e actually be en consolida	een consolidate nted (by commu sts, has been ap	d. (Use reverse side o nitization, unitization oproved by the Commis
forced-pooli						sts, has been ap	oproved by the Commis
		1		- <b>I</b> 	, <sub>,</sub>		tify that the information con
2666'						tained hereir best of my ki	n is true and complete to th nowledge and belief. <b>d T. Duncan</b>
OF	group of build Proposed Loca		<b>N.</b>			Company Box 137, Date	lter Duncan Durango, Colo 3, 1967
130'						I hereby ce shown on thi notes of act under my sup	rtify that the well locations splat was plotted from field ual surveys made by me opervision, and that the same correct to the best of m
						Date Survering Registered Pro and or Land Su	fessional Engineer

## State of New Missico \_ Oil Conservation Commission



AZTEC

LAND COMMISSIONER GUYTON B. HAYS MEMBER

NW SW?

STATE GEOLOGIST A. L. PORTER, JR. SECRETARY - DIRECTOR

June 7, 1967

Walter Duncan Oil Properties P. O. Box 137 Durango, Colorado

Attn: Mr. Raymond Duncan

Dear Mr. Duncan:

We have your letter of June 3, 1967, requesting approval of a non-standard location in the SW/4 NW/4 of Section 6, Township 29 North, Range 16 West, San Juan County.

Only the Secretary Director has authority to grant administrative exception to the spacing requirements. Therefore, your application should be directed to Mr. A. L. Porter, Jr., Box 2088, Santa Fe, New Mexico.

It will also be necessary that you furnish proof that the offset Tandowner in the NW/4 SE/4 of Section 6 has been notified of you application or in the alternative he may furnish you a waiver letter. If you own this acreage please so state in your application. Please send a copy of your application to this office.

Yours very truly,

Emery C/ Arnold Supervisor, District #3

ECA:mc cc: A. L. Porter, Jr. Oil Conservation Commission Santa Fe, New Mexico OIL CONSERVATION COMMISSION 1000 RIO BRAZOS ROAD AZTEC, NEW MEXICO

œ. E

June 7, 1967

Walter Duncan Oll Properties P. 0. Box 137 Durango, Colorado

Attn: Mr. Raymond Duncan

Dear Mr. Duncan;

10 2000

We have your letter of June 3, 1967, requesting approval of a non-standard location in the SW/4 NW/4 of Section 6, Township Only the Secretary Director has authority to grant administrative

exception to the spacing requirements. Therefore, your application should be directed to Mr. A. L. Porter, Jr., Box 2088, Santa Fe.

It will also be necessary that you furnish proof that the offset landowner in the NW/4 SE/4 of Section 6 has been notified of you application or in the alternative he may furnish you a walver letter. If you own this acreage please so state in your application. Please send a copy of your application to this office.

Yours very truly,

Emery C. Arnold Supervisor, District #3

ECA:mc cc: A. L. Porter, Jr. 011 Conservation Commission Santa Fe, New Mexico