HAR 5 + 3 b 72 Pate 1 M NSL-5 + 4 b worket 8 in M NSL-5 + 1 b worket 8 Union Oil and Gas Division: Central Region P. O. Box 671 Union Oil Company of California 500 North Marienfeld, Midland, Texas 79701 Telephone (915) 682-9731 NEVENVED (76) MAR 1 / 1972 SAVATION COMM.

March 15, 1972

Oil Conservation Commission P. O. Box 2088 Santa Fe, New Mexico 87501

Gentlemen:

**Midland District** 

Union Oil Company of California respectfully requests administrative approval of an unorthodox location for its T. Lee No. 1 located 1230' from the north line and 1500' from the west line of Section 29, T-22-S, R-27-E, Eddy County, on a 320 acre dedication for a development Morrow gas well. A standard location was precluded by the presence of a concrete irrigation ditch, forcing relocation to the south and west to maintain geologic position.

By a copy of this letter, registered mail, we are notifying the offset operators shown on the attached list.

Enclosed are copies of area map and Form C-102.

Very Truly yours,

W. Coombes

District Operations Manager

GWC:CHD:gl

Enclosures

AMENDED LOCATION

# NEW MEXICO OIL CONSERVATION COMMISSION WELL LOCATION AND ACREAGE DEDICATION PLAT

, , •ª

• ۱

4

Form C-102 Supersedes C-128 Effective 1-1-65

	All dist	ances must be from	the outer houndaries o	f the Section.		
Operator			ase			Well tim.
UNION OIL C	O. OF CALIF.		T LEE			1
Thit Letter Section	Township		Runge	County		
<b>c</b> 29	22 5	оитн	27 EAST	E	YOC	
Actual Foctage Location of Wel		,				
	the NORTH	line and 1	500 fe	et from the W	'EST	line
and the second se	lucing Formation		ol Undesignate			dicated Acroage:
Ground Exter Elect	Morrow		arlsbad Morpov			320
						7551613
1. Outline the acreage	e dedicated to the	e subject well	by colored pencil	or hachure n	narks on the <sub>l</sub>	plat below.
2. If more than one linterest and royalty	).					
3. If more than one lea dated by communitia	zation, unitization	, force-pooling.	etc?			
X Yes No	If answer is '	'yes," type of c	onsolidation <u>Les</u>	ise agreet	ments prov	ide pooling
		, ,				· · · ·
		•	tions which have a	ictually been	n consolidate	d. (Use reverse side of
this form if necessa		<u> </u>				
					,	nitization, unitization,
forced-pooling, or ot	herwise) or until a	non-standard u	nit, eliminating su	ch interests	, has been ap	proved by the Commis-
sion.						
II T Union 100%		1			C	ERTIFICATION
W.I Union 100%			1			
R.I		ł	1		I hereby cert	ify that the information con-
John Gentry 100%	; }		•		-	is true and complete to the
12	i t		1			nowledge and belief.
		•			Best of my kr	iowreage and berret.
		W.I Uni	on $100\%$			11
1500'		R.I Tom	1	97	None D	
			ffith Trust 25		1111st	Baue.
			ffith et al 25	II ⊢	Jusition	cincip
			IIIII EL AL Z.	/0	District	Drilling Supt.
W.I Union 100%			1			
R.I Tom Lee			1		using my	0
Chas. Eskri	ldge 40%	İ				Co. of California
		1	1		Date Maria 10	1070
i		ŧ.			March 13,	1972
	بالالا والثالية الروبارين المرجد والمسمك الشقارب والقاط	L				
			ENGINEER & LAND		shown on this notes of action under my sup	tify that the well location s plat was plotted from field wal surveys made by me or ervision, and that the same correct to the best of my d belief.
		HEION	576 Transmerico		and or 1 and 10	iesstonal Engineer rveyor
					Som	West.
Participation for the second sec		154 Parat	real produces	atriat	portitionte :10.	676
0 330 660 90 1320	1633 1950 2310 20	40 2000	1500 1000	500 O		010

Union Oil and Gas Division: Central Region P. 0. Box 671 Union Oil Company of California 500 North Marienfeld, Midland, Texas 79701 Telephone (915) 682-9731

umiom

March 15, 1972

OFFSET OPERATORS (Mailing List Attached)

Gentlemen:

As detailed in the attached letter Union Oil Company of California is requesting approval of an unorthodox location for its T. Lee No. 1, South Carlsbad Morrow Pool, Eddy County, New Mexico.

Please signify your waiver of objection to the granting of our application by signing below and forwarding one copy of this letter to the Oil Conservation Commission, Santa Fe, in the self-addressed, stamped envelope enclosed.

Very truly yours,

W. Coombes

District Operatons Manager

GWC:CHD:gl

COMPANY

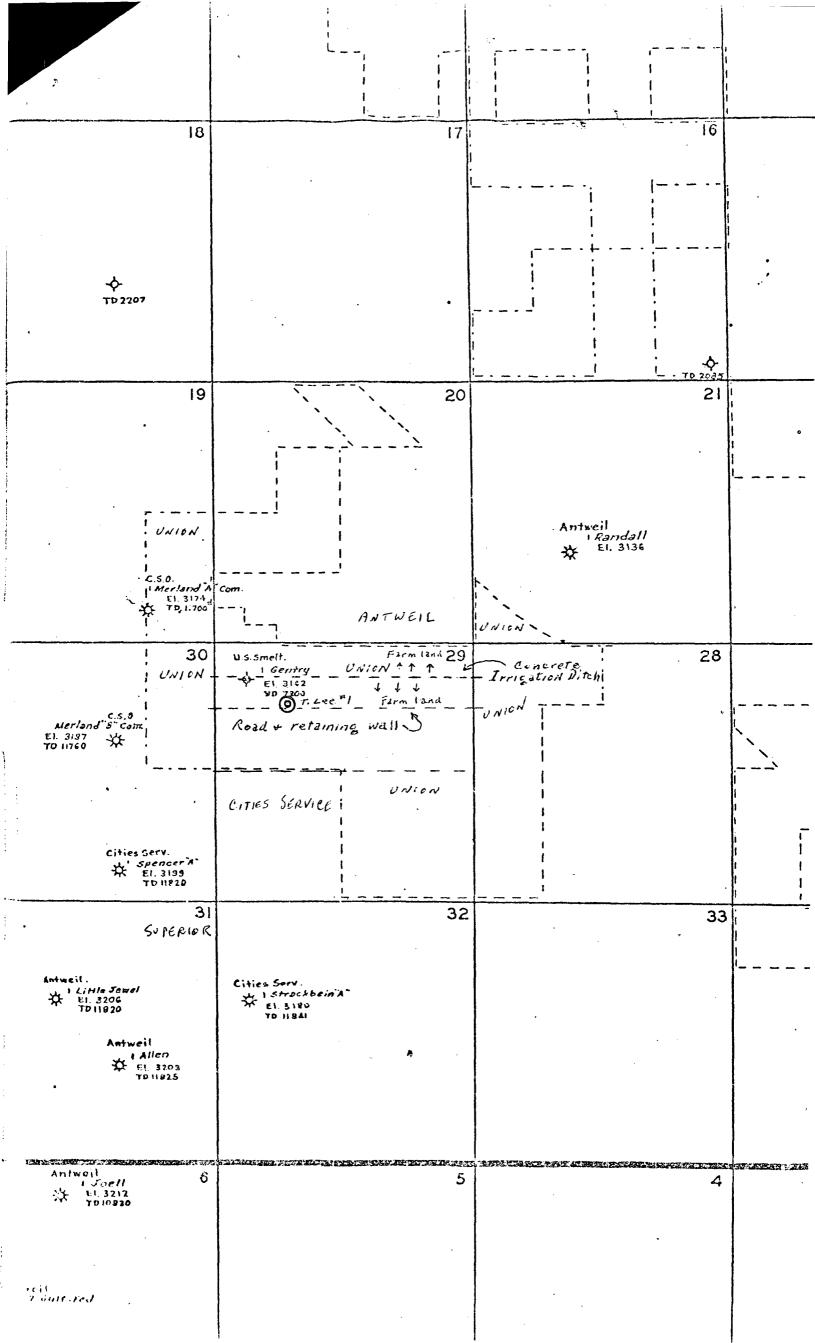
BY

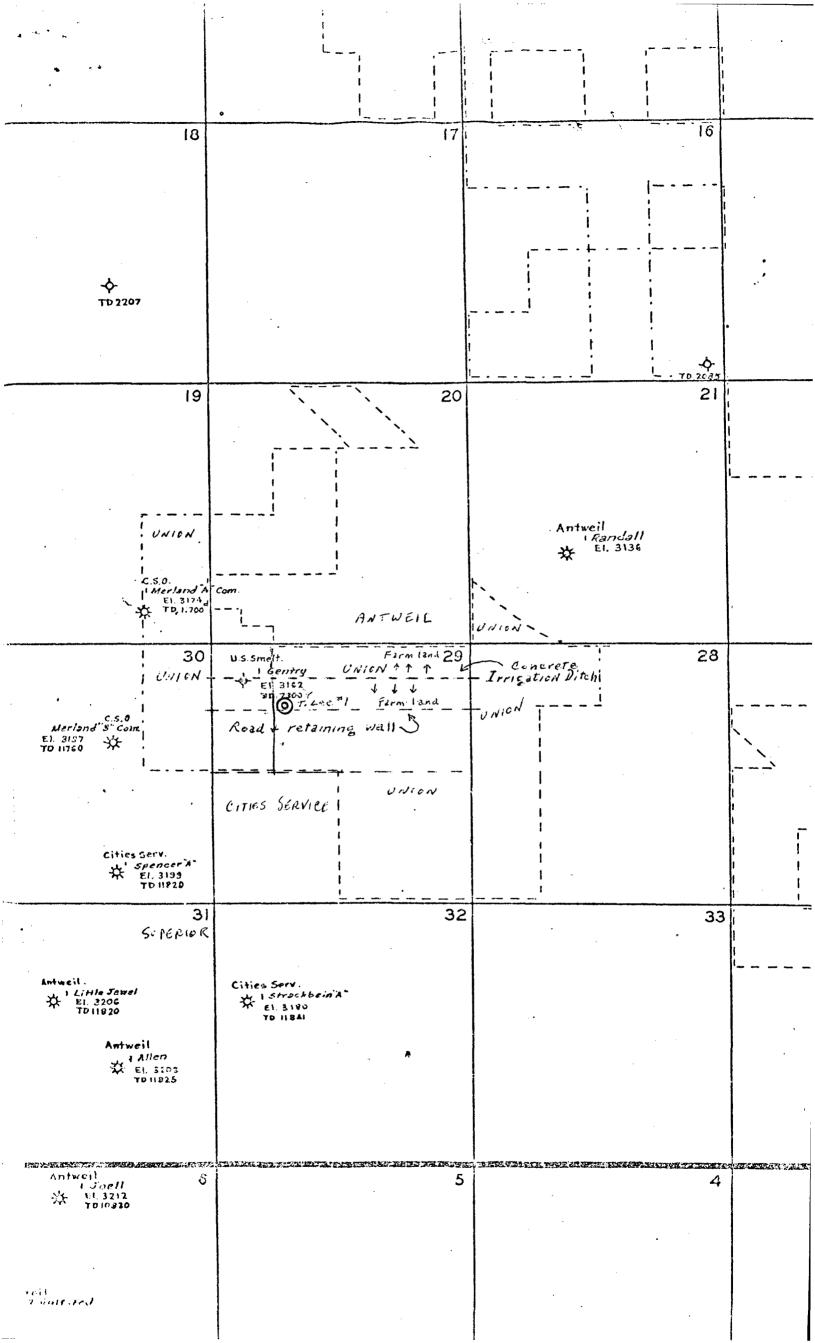
DATE


Cities Service Oil Company 800 Vaughn Building Midland, Texas 79701

Superior Oil Company P. O. Box 1900 Midland, Texas 79701

• Morris R. Antweil P. O. Box 2010 Hobbs, New Mexico 88240







Union Oil and Gas Division: Central Region

Union Oil Company of California 500 North Marienfeld, Midland, Texas 79701 Telephone (915) 682-9731 RECEIVED APR 4 1972

**П** (76)

**Midland District** 

·April 3, 1972

Mr. George M. Hatch Oil Conservation Commission State of New Mexico P.O. Box 2088 Santa Fe, New Mexico 87501

Dear Mr. Hatch:

Please refer to your letter of March 23, 1972, regarding request for unorthodox location approval of our T. Lee Well No. 1.

We are enclosing five copies of Form C-101 and three copies of Form C-102 amending the location to 1230' from north line and 1980' from west line of Sec. 29, T-22S, R-27E, Eddy County, New Mexico. Should any further information be required for administrative approval, please advise.

Yours very truly,

W. Coombes G

District Operations Manager

GWC: chd

Enclosures

•	NEW MEXICO OIL CONS	FIVED	)		
NO. OF COPIES RECEIVED		AM	IENDED LOCA	TION	-
DISTRIBUTION	NEW MEXICO OIL CONS	ERVATION COMMISSIO	ON R	orm C-101	• •
SANTA FE		HAK I IO	R	evised 1-1-6	5
FILE		,	[	5A. Indicate	Type of Lease
U.S.G.S.			1	STATE	FEE X
			1	5. State Oil d	Gas Lease No.
OPERATOR					
			R	IIIII	
APPLICATION FOR PE	RMIT TO DRILL, DEEPEN	, OR PLUG BACK		///////	
1a. Type of Work				7. Unit Agree	ement Name
		DLUC			•
b. Type of Well	DEEPEN L_	PLUG	BACK	B. Farm or Le	ease Name
OIL GAS WELL X OTH	ĒR	SINGLE X	ZONE	T. Le	e
2. Name of Operator			1	9. Well No.	_
Union Oil Company of Cali	ifornia				1
3. Address of Operator					d Pool, or Wildcat
P.O. Box 671 - Midland, 1	rexas 79701		Undes. (	arlsbad	Morrow So. Gas
4. Location of Well UNIT LETTER	C LOCATED 1230	FEET FROM THE NO	orth LINE		
AND 1980 FEET FROM THE WES	st LINE OF SEC. 29	TWP. 22-S RGE.	27-E NMPM		
				12. County	
				Eddy	
				<u>IIIII</u>	
		19. Proposed Depth	19A. Formation		20. Rotary or C.T.
		11800'	Morro	w	Rotary
21. Elevations (Show whether DF, RT, etc.)	21A. Kind & Status Plug. Bond	21B. Drilling Contractor		22. Approx.	, Date Work will start
Unknown	Blanket	Unknown at pre	sent	On	approval
23.				·	

PROPOSED CASING AND CEMENT PROGRAM

SIZE OF HOLE	SIZE OF CASING	WEIGHT PER FOOT	SETTING DEPTH	SACKS OF CEMENT	EST. TOP
175"	13-3/8"	48#	350'	Amt. necessary	to circ. to sur.
12날"	9-5/8"	36 & 40#	5300'	2000	Circ. to sur.
8-3/4"	42"	11.6 & 13.5#	11800'	Determine from	n logs

5000# Hyd. B.O.P.

IN ABOVE SPACE DESCRIBE PROPOSED PROGRAM: IF PROPOSAL IS TO DEEPEN OR PLUG BACK, GIVE DATA ON PRESENT PRODUCTIVE ZONE AND PROPOSED NEW PRODUC-TIVE ZONE, GIVE BLOWOUT PREVENTER PROGRAM, IF ANY.

I hereby certify that the information above is true and complete to the best of my knowledge and belief.  $f_{i}$   $f_{i}$   $f_{i}$ 

Signed	Gregory BWyont	Tule_Drilling Superintendent	DateApril 3, 1972
<u> </u>	(This space for State Use)		

DATE

APPROVED BY

CONDITIONS OF APPROVAL, IF ANY:

\_\_\_\_\_\_ TITLE\_\_\_\_

		. ·		AM	IENDED LOGATION
a y Lington <b>e</b>		NEW MEXICO OIL	CONSERVATI		
		WELL LOCATION A	ND ACREAGE	DEDICATION	PLATADR 4 1972 Supersedes C-12 Effective 1-1-65
  		All distances must be			
Operator		All distances must be	Lease	Juries of the Bect	Well No:
	OIL CO. OF	CALIF.	T. LE	E	1
Unit Letter	Section	Township	Range	County	
C Actual Footage Loca	29	22 SOUTH	27 E/	<u>.st</u>	EDDY
1230	×**	RTH line and	1980	feet from th	
Ground Level Elev:	Producing Form		Pool Undesi		Dedicated Acreage:
	Morrow		Carlsbad M	prrow South	n Gas 320 Acres
1. Outline the	e acreage dedicat	ted to the subject w	ell by colored j	encil or hach	ure marks on the plat below.
2. If more the interest an		dedicated to the wel	l, outline each	and identify th	he ownership thereof (both as to working
		fferent ownership is nitization, force-pool		e well, have th	he interests of all owners been consoli-
X Yes		-		Lease agr	reements provide pooling
	s "no," list the c necessary.)	owners and tract desc	criptions which	have actually	been consolidated. (Use reverse side of
No allowab	le will be assigne				dated (by communitization, unitization, ests, has been approved by the Commis-
W.I Unic	on 100%		1		CERTIFICATION
R.I					
John Genti	ry_100% 🔄		1	•	I hereby certify that the information con- tained herein is true and complete to the
- T.			 I		best of my knowledge and belief.
	1	W.I	Union 100%	· · ·	
198	0'		Tom Lee	50%	Nome
			Griffith Tri Griffith et	1st, 25%	- Aregory Blugunt
W.I Unio			1		Drilling Superintendent
R.I Tom	1	0%	STAINEER 2		Company.
Chas	s. Eskridge 40	0%	TATE		Union Oil Co. of Californi
			0.0	150	April 3, 1972
		ci	A 77.6		
	l	F		131	
	1		The i.co	15/	I hereby certify that the well location
	1		OMA W WEST		shown on this plat was plotted from field
	1	· · · · · · · · · · · · · · · · · · ·	W.WES	<b>~</b>	notes of actual surveys made by me or under my supervision, and that the same
					is true and correct to the best of "my
	1		· · · ·		knowledge and belief.
	· +			<u> </u>	
	•		1 -		
					Date Surveyed
	, 1			ita. T	MARCH 2, 1972 Registered Professional Engineer
	۰ ۱		t i i i i i i i i i i i i i i i i i i i		and/or Land Surveyor
			!		John W. West
0 330 660 's	00 1320 1650 1980	2310 2840 2000	1 500 100	0 <b>5</b> 00	Certificate No. 676

 $\left\{\cdot\right\}$ 

MARZS 1972 MARZS 1972 MARZS 1972 OF THE STATE OF NEW MEXTON MARZS 1972

IN RE APPLICATION OF UNION OIL COMPANY OF CALIFORNIA FOR AN UNORTHODOX LOCATION IN THE NORTH 1/2 OF SECTION 29, TOWNSHIP 22 SOUTH, RANGE 27 EAST, EDDY COUNTY, NEW MEXICO.

NO.

# APPLICATION

Comes now the Applicant, Union Oil Company of California, by its attorneys, and makes this its application for Commission approval of an unorthodox location and in support thereof states:

Applicant is the lessee and operator of the N. 1/2 of 1. Section 29, T. 22 S., R. 27 E. in Eddy County, New Mexico.

2. Applicant's lands are located within the boundaries of the South Carlsbad field.

3. Applicant proposes to drill its T. Lee Well No. 1 to a projected depth of approximately 11,800 feet, said well to be located 1,230 feet from the side line and 1,500 feet from the end line of the N. 1/2 of Section 29, T. 22 S., R. 27 E.

4. Topography prevents the drilling of the proposed well at an orthodox location and the granting of this unorthodox location will place the well in a better geological location.

5. The granting of this application will prevent waste and protect correlative rights.

> MONTGOMERY, FEDERICI, ANDREWS, HANNAHS & MORRIS

By<sup>(</sup> Ρ. A

Box Santa Fe, New Mexico 87501 Attorneys for Applicant Union Oil Company of California OIL CONSERVATION COMMISSION SANTA FE, NEW MEXICO 87501

Automation C( p. o. Box 2088 SANTA FE, NEW MEXICO March 23, J1972 
500 North Marienfeld Midland, Texas 79701

Re :

Attention: Mr. G. W. Coombes

Administrative approval for an unorthodox location for T. Lee Well No. 1 to be located 1230 feet from the North line and 1500 feet from the West line of Section 29, Township 22 South, Range 27 East, South Carlsbad Field, Eddy County, New Mexico

## Gentlemen:

GMH/dr

An inspection of the area by a member of the Commission staff reveals that topography is a valid reason for the location 1230 feet from the North line but that topography is not a valid reason for the location 1500 feet from the West line.

If you desire an unorthodox location 1230 feet from the North line and 1980 feet from the West line, it can be handled administratively. If you still desire the location 1230 feet from the North line and 1500 feet from the West line, the matter will have to be set for hearing. Please let me know which you wish.

Yours very truly,

GEORGE M. HATCH Attorney

Union Oil and Gas Division: Central Region P. 0. Box 671 Union Oil Company of California 500 North Marienfeld, Midland, Texas 79701

OU CONSERVATION COMM

MAR 20 1972

KEVENVED

### March 15, 1972

Telephone (915) 682-9731

OFFSET OPERATORS (Mailing List Attached)

Gentlemen:

As detailed in the attached letter Union Oil Company of California is requesting approval of an unorthodox location for its T. Lee No. 1, South Carlsbad Morrow Pool, Eddy County, New Mexico.

Please signify your waiver of objection to the granting of our application by signing below and forwarding one copy of this letter to the Oil Conservation Commission, Santa Fe, in the self-addressed, stamped envelope enclosed.

Very truly yours,

W. Coombes

District Operatons Manager

GWC:CHD:gl

The Superior Oil Co. COMPANY

D. H. Collins J. By March 17, 197.

Approved unorthook location: 1230' FNL + 1500' FWL, section 29, T-22-5, R-27-E, Eddy Co.

Union Oil and Gas Division: Central Region P. 0. Box 671 Union Oil Company of California 500 North Marienfeld, Midland, Texas 79701 Telephone (915) 682-9731

UMED

EVELVED MHK21 1972 ... CONSERVATION COMM.

March 15, 1972

OFFSET OPERATORS (Mailing List Attached)

Gentlemen:

As detailed in the attached letter Union Oil Company of California is requesting approval of an unorthodox location for its T. Lee No. 1, South Carlsbad Morrow Pool, Eddy County, New Mexico.

Please signify your waiver of objection to the granting of our application by signing below and forwarding one copy of this letter to the Oil Conservation Commission, Santa Fe, in the self-addressed, stamped envelope enclosed.

Very truly yours,

W. Coombes

District Operatons Manager

GWC:CHD:gl

Cities	Service	0i1	Company	
COMPANY				-
	1		$\mathcal{A}$	
H	an 1	ð,	/ finte	
BY	T			_
				·

3-20-72. DATE

Union Oil and Gas Division: Central Region P. 0. Box 671 Union Oil Company of California 500 North Marienfeld, Midland, Texas 79701 Telephone (915) 682-9731

UMGON

NEVENVED CONSERVATION COMM.

March 15, 1972

OFFSET OPERATORS (Mailing List Attached)

Gentlemen:

As detailed in the attached letter Union Oil Company of California is requesting approval of an unorthodox location for its T. Lee No. 1, South Carlsbad Morrow Pool, Eddy County, New Mexico.

Please signify your waiver of objection to the granting of our application by signing below and forwarding one copy of this letter to the Oil Conservation Commission, Santa Fe, in the self-addressed, stamped envelope enclosed.

Very truly yours,

W. Coombes

G. w. coombes District Operatons Manager

GWC:CHD:gl

Morris R. Antweil

mWil

72 Mar

Union Oil and Gas Division: Central Region P. O. Box 671 Union Oil Company of California 500 North Marienfeld, Midland, Texas 79701 Telephone (915) 682-9731 NAR 20 1972 SERVATION COMM?

CO! CIT

UMI®N

March 15, 1972

**Midland District** 

Oil Conservation Commission P. 0. Box 2088 Santa Fe, New Mexico 87501

#### Gentlemen:

Union Oil Company of California respectfully requests administrative approval of an unorthodox location for its T. Lee No. 1 located 1230' from the north line and 1500' from the west line of Section 29, T-22-S, R-27-E, Eddy County, on a 320 acre dedication for a development Morrow gas well. A standard location was precluded by the presence of a concrete irrigation ditch, forcing relocation to the south and west to maintain geologic position.

By a copy of this letter, registered mail, we are notifying the offset operators shown on the attached list.

Enclosed are copies of area map and Form C-102.

Very Truly yours,

W. Coombes G.

District Operations Manager

GWC:CHD:gl

Enclosures

MAR 2 U 1972 MAR 2 U 1972

Cities Service Oil Company 800 Vaughn Building Midland, Texas 79701

Superior Oil Company P. O. Box 1900 Midland, Texas 79701

, <sup>,</sup>

. Morris R. Antweil P. O. Box 2010 Hobbs, New Mexico 88240