N'SL-1425-14



SAN JUAN DIVISION	BEEIVE
Federal Express	MAR I 2 2001
	CONSERVATION DRVID
Mr. Michael Stogner New Mexico Oil Conservati 2040 South Pacheco Stree Santa Fe, New Mexico 875	t

Re: Reid A SRC #1M 1510'FSL, 2390'FEL Section 13, T-29-N, R-10-W, San Juan County API #30-045-24497

Dear Mr. Stogner:

This is a request for administrative approval for a non-standard gas well location in the Otero Chacra pool.

Burlington Resources intends to recomplete the Reid A SRC #1M (formerly the Reid A #1M), a Blanco Mesaverde-Basin Dakota well, add the Otero Chacra, and downhole commingle the three. Order NSL-1425 was issued for the Blanco Mesaverde and Basin Dakota.

Production from the Otero Chacra is included in a 155.50 acre gas spacing unit comprising of the southeast quarter (SE/4) of Section 13. Production from the Blanco Mesaverde is included in a 320 acre gas spacing unit comprising of the east half (E/2) of Section 13 and is to be dedicated to the Reid A SRC #1 (30-045-12043) located at 1120'FNL, 970'FEL in Section 13. Production from the Basin Dakota is included in a 320 acre gas spacing unit comprising of the east half (E/2) of Section 13 and is to be dedicated to the Basin Dakota is included in a 320 acre gas spacing unit comprising of the east half (E/2) of Section 13 and is to be dedicated to the Reid A SRC #1 (30-045-12043) located at 1120'FNL, 970'FEL in Section 13.

- 1. C-102 plat showing location of the well;
- 2. Plat showing offset owners/operators;
- 3. Copy of Well Completion Log for original completion;
- 4. Affidavit of notification of offset owners/operators.

A copy of this application is being submitted to all offset owners/operators by certified mail with a request that they furnish your Santa Fe office with a Waiver of Objection, and return one copy to this office.

Sincerely yours,

Peggy Cole Regulatory Supervisor

WAIVER

Tereby waives objection to Burlington Resource's application for standard location for the Reid A SRC #1M as proposed above By: Date:

Xc: NMOCD – Aztec District Office Bureau of Land Management - Farmington

District I FO Box 1980, Hobbs, NM 83241-1980 District II FO Drawer DD, Artesia, NM 88211-0719 District III 1000 Rio Brazos Rd., Aztec, NM 87410 District IV FO Box 2088, Santa Fe, NM 87504-2088 State of New Mexico Energy, Minerals & Natural Resources Department

OIL CONSERVATION DIVISION PO Box 2088 Santa Fe, NM 87504-2088 Form C-102 Revised February 21, 1994 —Instructions on back Submit to Appropriate District Office State Lease - 4 Copies Fee Lease - 3 Copies

\_\_\_\_ AMENDED REPORT

WELL LOCATION AND ACREAGE DEDICATION PLAT										
, <b>v</b>	Pi Numbe									
30-045-2	.4497	497 82329/72319/71599 Otero Chacra/BLanco Mesaverde/Basin Dakota								
* Property C	Code	* Property Name							•	Well Number
7417		Reid A							1M	
	No.				Operator-				56	-Elevation 68' GR
14538										
					<sup>10</sup> Surface					·····
UL or int no. J	Section 13	- Township 29N	Ramee 10W	Lot Ida	Feet from the 1510	- North/South-line South	Feet from U 2390	he East/We	t line	Coosty San Juan
		2.51								Jan Juan
		1 =				f Different Fre			A. M	
UL or iot no.	Section	Township	Range	Lot Ida	Feet from the	North/South line	Feet from (	ibe East/We	K 204	County
<sup>12</sup> Dedicated Act			Consolidatio	n Corte i <sup>19</sup>	Order No.	<u> </u>	<u> </u>	<u>I</u>		1
CH: SE/ 15	5.150	AL 1812			~** WEI 17W6					
MV/DK:E/2	WABLE	WILL BE	ASSIGNE	D TO T	HIS COMPLETI	ON UNTIL ALL	INTERES	TS HAVE BE	EN CO	NSOLIDATED
						EEN APPROVEL				
16				1				PERATOR	CER	TIFICATION
0-1-1				Į					-	n contained herein is
		at from r Jr. 4		li li		· · · · · · · ·	l Prine au	na complete to one	pen of mj	r knominige and belief
Incu	Di Ko	T	10 000					~		
				ļ				X	$\Lambda$	
					- <u></u>			Jegan (	al	L
							Stens	ture		
				R				eggy Col	<u>e</u> _	
				į			Re	gulatory	Superv	risor
				l			Title			
			13	3			Date			
<b> </b>						+		TIDVEVA	D CEI	TIFICATION
				li			1			tion shown on this plat
1				li			i was	ploued from field	notes of a	and surveys made by a
				n lu				nder my supervisie ect 10 the best of a		it the same is true and
				1		2390'	ii ii	•		
		}		i G				: of Survey		
								sature and Scal of	Profession	ai Surveyer.
							ii			
		1		5						
				IF.			ļi			
		}		ij_				ruficate Number		· · · · · · · · · · · · · · · · · · ·
M		1								

## 'submitted in lieu of Form 3160-5

. -

## UNITED STATES DEPARTMENT OF THE INTERIOR BUREAU OF LAND MANAGEMENT

Sundry Notices and Repo				
			5.	Lease Number NM-01772A
1. Type of Well			6.	
GAS				Tribe Name
			7.	Unit Agreement Name
2. Name of Operator				
BURLINGTON RESOURCES OIL & GAS COMPAN	Y			
			8.	Well Name & Number
3. Address & Phone No. of Operator				Reid A SRC #1M
PO Box 4289, Farmington, NM 87499 (505)	) 326-9700		9.	API Well No.
				30-045-24497
4. Location of Well, Footage, Sec., T, R, M			10.	Field and Pool
1510'FSL, 2390'FEL, Sec.13, T-29-N, R-10	-W, NMPM			Otero Chacra/
				Blanco MV/Basin DK
		*	11.	County and State San Juan Co, NM
12. CHECK APPROPRIATE BOX TO INDICATE NATUR	E OF NOTICE,	REPORT, C	THER	DATA
Type of Submission	Type of Acti			
X_ Notice of Intent Abando	nment	Change o	of Pla	ans
Recomp	letion	New Cons	truct	ion
Subsequent Report Pluggi	letion ng Back Repair ng Casing	Non-Rout	ine l	Fracturing
Casing	Repair	Water Sh	ut of	
Final AbandonmentAlteri	ng_Casing	Conversi	.onto	
13. Describe Proposed or Completed Operat	ions	<u> </u>		
The well name has been changed from R	eid A #1M to	Reid A SI	<b>C</b> #11	м.

14. I hereby certify that the f	oregoing is	true and correct.	
signed JAGA Cole	Title	Regulatory Supervisor_Date 1/1	2/01 LW
(This space for Federal or State	Office use)		
APPROVED BY	Title	Date	
CONDITION OF APPROVAL, if any:			

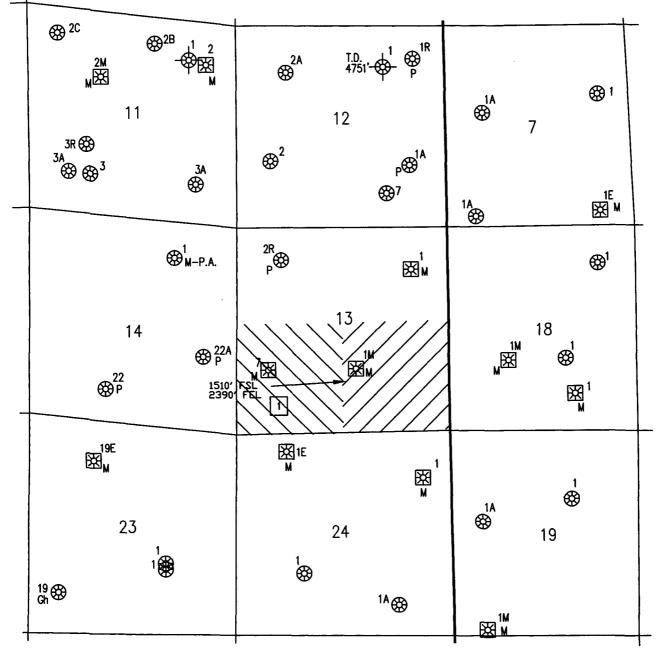
.

CONDITION OF APPROVAL, if any: Title 18 U.S.C. Section 1001, makes it a crime for any person knowingly and willfully to make to any department or agency of the United States any false, fictitious or fraudulent statements or representations as to any matter within its jurisdiction. BURLINGTON RESOURCES OIL AND GAS COMPANY

## Reid A SRC #1M Section 13, T-29-N, R-10-W OFFSET OPERATOR/OWNER PLAT

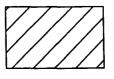
Nonstandard Location

Chacra Formation Well

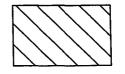


See attached list for working interest owners

1



Proposed Well



Offset Operator

Form 9-330 (Rev. 5-63)		<b>U</b> 1	ED ST	ATES	SUBMIT	ם או ה	UP	<b>1E</b> • 1	Fo	rm app	roved.	
	DEPAR				ERIOR		structio	nerin-	~		W AND BERIAL NO.	
				SURVEY			reverse	Bide)	NM-	.0145	IVEN	
WELL CON	MPLETION	OR REC	COMPL	ETION R	EPORT A	AND	LOG	* 6.	IF INDIAN,	High	EE OF TRIBE NAME	
Is. TYPE OF WELL: OIL GAS WELL WELL WELL DRY Other									FARMING 5 1981 7. UNIT ACREMENT DISTRICT			
b. TYPE OF COMP					•						· · · ·	
NEW WELL WORK OVER DEEP- EN PLUG BACK DIFF. RESVR. Other   2. NAME OF OPERATOR 0 </td <td colspan="4">8. FARM OR LEASE NAME Reid "A"</td>									8. FARM OR LEASE NAME Reid "A"			
	l Royalty	Company			-			- 9.	9. WELT, NO.			
3. ADDRESS OF OPER		company							#¢M - :			
P.O. Draw	ver 570, F	armingto	on, NM	87401		- : * !	ED		10. FIELD AND FOOL, OR WILDCAT XXBlanco Mesa Verde/			
4. LOCATION OF WELL (Report location clearly and in accordance with any State requirements)* At surface 1510' FSL & 2390' FEL							\	Basin Dakota				
At top prod. inte			<b>بار</b> ن		14 <u>1</u> 45	19	1001	1 ·	OR AREA			
At total depth	-			Ń		ാഹ്	NL SUR		Sec.	13, 1	29N, RIOW	
:			14	. PEBMIT NO.		ATE IS		12	12. COUNTY OR 13. STATE PARISH			
15. DATE SPUDDED	16. DATE T.D. 1	EACHED   17	DATE COM	PL. (Ready to	prod.)   19	PT PV 44		, REB, ET, Q	an Juar		EV. CASINGHEAD	
12-26-80		·· ·	2-14-8		10.		8' GR	, AND, A1, 4	· · · ·			
20. TOTAL DEPTH, MD		IG, BACK T.D.,			IPLE COMPL.,		23. INTER	AVALS E	TARY TOOL	.8	CABLE TOOLS	
6673'		<u>6650'</u>			2	· -		1	-66731		WAS DIRECTIONAL	
24, PRODUCING INTER		COMPLETION	-TOP, BOTT	FOM, NAME (M	D AND TVD)*		•				SUBVEY MAD	
	301'-4481'				s					· [	eviation	
26. TIPE ELECTRIC A	ND OTHER LOGS R-Density,								E I		N WELL CORED	
28.	C-Density,	GR-Indi		ECORD (Rep	ort all strings	set in	well)			1	<u>lo</u>	
CASING SIZE	WEIGHT, LB.	/FT. DEP	TH BET (M		E SIZE			ENTING RECO	BD		ANOUNT PULLED	
10-3/4"	32.75#	2:	32'	13-	3/4"		140	sx				
	26.40#	22	71'	9_	7/8"		374	sx		-	· · · · ·	
						- <u> </u>				—- -	<u> </u>	
29.		LINER RE	CORD				30.	TUB	ING RECO	RD		
81 <b>2 E</b>	TOP (MD)	BOTTOM ()	MD) SACI	K8 CEMENT*	SCREEN (M	<u>)</u>	SIZE	DEP	DEPTH SET (MD)		PACKER SET (MD)	
5-1/2"	2141'	6673'		<u>433 sx</u>			1-1/2	"43	95'	-	4607 '	
31. PERFORATION BEG	CORD (Interval, a	ize and num	ber)		82.	ACII	D, SHOT,	FRACTUR	CEMENT	I SQUE	EZE, ETC.	
Pt. Lookou	-	4345',	-	-	DEPTH INT	TERVAL	(MD)	AMOUN	T AND EIN	D OF M	ATERIAL USED	
		81'. (		•	4256'-4	481'			5,412 gals wtr & 19,000#			
25', 33',		•	-					20/40 sd 3,656 gals wtr & 69,000#				
2 <b>.</b> ,,	5504 , 10	(11 ho			3001 -3	990			0/40 sd			
33.•					DUCTION							
DATE FIRST PRODUCT	TION PRO	DUCTION MET		ng, gas lift, p	umping—size	and ty	pe of pun	<b>(p)</b>	shu	t-in)	(Producing or	
DATE OF TEST	HOURS TESTER	CHOKI	Flowi	LNG PROD'N. FOR	OIL-BBL.		GAS-M		Sh	ut-i	IL GAS-DIL RATIO	
3-4-81	3 hrs.	1		TEST PERIOD								
FLOW. TUBING PRESS.	CASING PRESS	URE   CALCU		OIL-BBL.	GAS-	MCF.	·	WATER-BB	L.	OIL GE	LAVITT-API (CORR.)	
129	700		→		31	25 M	CF				· .	
34. DISPOSITION OF GAS (Sold, used for fuel, vented, etc.) Sold												
35. LIST OF ATTACHMENTS ACCEPTED FOR RECORD												
$\int \Omega$												
36. I hereby certify that the foregoing and attached information is complete and correct as determined from all available AROr 24 1981												
SIGNED TITLEDistrict Production Manager DATE 3-11-81												
	*(5	ee Instructi	ons and S	Spaces for A	Additional	Data	on Rev	erse Side)		B		
	(0											

•••

**OPERATOR** 

Re: Reid A SRC #1M 1510'FSL, 2390'FEL Section 13, T-29-N, R-10-W, San Juan County API #30-045-24497

I hereby certify that the attached offset owners/operators have been notified by certified mail of our application for administrative approval for non-standard well location of the above well.

Deggy Cale

Burlington Resources Peggy Cole Regulatory Supervisor

SW/4 Section 13, T-29-N, R-10-W Working Interest Owners

Burlington Resources PO Box 4289 Farmington, New Mexico 87499

.

John Lee Turner HC 72 Box 122 PMB 277 Park Hill, Oklahoma 74415

William G. Webb % Questa Petroleum Inc. PO Box 451 Albuquerque, New Mexico 87103-0451

Mary F. Turner Trust % Texas Commerce Bank CC NO 1061 U/A 11-23-64 PO Box 660197 Dallas, Texas 75266-0197

Schultz Management 500 North Akard, Suite 2940 Dallas, Texas 75201

Frederick E. Turner One Energy Square, Suite 852 4925 Greenville Avenue Dallas, Texas 75206-4079

Glenn J. Turner Jr. Two Turtle Creek Village 3838 Oak Lawn, Suite 1600 Dallas, Texas 75219-4517

Elizabeth J. Calloway 4801 St. Johns Drive Dallas, Texas 75205