BURLINGTON RESOURCES

SAN JUAN DIVISION

Federal Express

SERVATION CAN

: Prail & NMOCD

Mr. Michael Stogner New Mexico Oil Conservation Division 2040 South Pacheco Street Santa Fe, New Mexico 87505

Re: Reid A SRC #1M 1510'FSL, 2390'FEL Section 13, T-29-N, R-10-W, San Juan County API #30-045-24497

Dear Mr. Stogner:

This is a request for administrative approval for a non-standard gas well location in the Otero Chacra pool.

Burlington Resources intends to recomplete the Reid A SRC #1M (formerly the Reid A #1M), a Blanco Mesaverde-Basin Dakota well, add the Otero Chacra, and downhole commingle the three. Order NSL-1425 was issued for the Blanco Mesaverde and Basin Dakota.

Production from the Otero Chacra is included in a 155.50 acre gas spacing unit comprising of the southeast quarter (SE/4) of Section 13. Production from the Blanco Mesaverde is included in a 320 acre gas spacing unit comprising of the east half (E/2) of Section 13 and is to be dedicated to the Reid A SRC #1 (30-045-12043) located at 1120'FNL, 970'FEL in Section 13. Production from the Basin Dakota is included in a 320 acre gas spacing unit comprising of the east half (E/2) of Section 13 and is to be dedicated to the Basin Dakota is included in a 320 acre gas spacing unit comprising of the east half (E/2) of Section 13 and is to be dedicated to the Reid A SRC #1 (30-045-12043) located at 1120'FNL, 970'FEL in Section 13.

- C-102 plat showing location of the well;
- 2. Plat showing offset owners/operators;
- 3. Copy of Well Completion Log for original completion;
- 4. Affidavit of notification of offset owners/operators.

A copy of this application is being submitted to all offset owners/operators by certified mail with a request that they furnish your Santa Fe office with a Waiver of Objection, and return one copy to this office.

Sincerely yours,

Peggy Cole Regulatory Supervisor

WAIVER

hereby waives objection to Burlington Resource's application for non-standard location for the Reid A SRC #1M as proposed above. By: Date:

Xc: NMOCD – Aztec District Office Bureau of Land Management - Farmington District I PO Box 1980, Hobbs, NM 83241-1980 District II PO Drawer DD, Artesia, NM 88211-0719 District III 1000 Rio Brazos Rd., Aztec, NM 87410 District IV PO Box 2083, Santa Fe, NM 87504-2088 State of New Mexico Energy, Minerals & Natural Resources Department

2

•

OIL CONSERVATION DIVISION PO Box 2088 Santa Fe, NM 87504-2088 Form C-102 Revised February 21, 1994 —Instructions on back Submit to Appropriate District Office State Lease - 4 Copies Fee Lease - 3 Copies

AMENDED REPORT

		WE	LL LOO	CATI	ON	I AND ACR	EAGE DEDIC	CAT	ION PL	AT		
, v		³ Pool Code ³ P					' Pool Na	Elit.				
30-045-2		823	29/7	7 <u>23</u>	<u>19/71599</u>	Otero Chac	<u>та/</u>]	BLanco	<u>anco Mesaverde/Basin</u> Dakota			
* Property (-	* Property :			* Well Number			Well Number		
7417			K	eid A					1M			
	No.			_	_						*-Elevation 5668 ' GR	
14538			Burlin	gto	n l	Resources	Oil & Gas	Co	mpany]
10 Surface Location												
UL er iet ze. J	J 13 29N		1 ~ 1	Range Lot ide 10W		Feet from the 1510	South	2390		East/West üse East		Ceessy San Juan
	2.74										Jan Juan	
¹¹ Bottom Hole Location If Different From Surface												
UL or lot no.	Section	Township	Kinge	LOUI	đạ	FOR FOR USE	North/South ane	} feet	irom the	East/Wes	l ude	County
12 Dedicated Act		or In [14]	Consolidatio	a Code	1 15	Drder No.	l			l		
CH: SE/ 15	5.50											
MV/DK:E/3	WABLE	WILL BE	ASSIGNE	D TO	TH	IS COMPLETI	ON UNTIL ALL	INT	RESTS H	LAVE BE	EN CO	NSOLIDATED
							EEN APPROVED					
16				1			میں بیدہ جس میں میں منظر میں جاتا ہے۔ اور اور اور اور اور اور اور اور اور اور		17-OPE	RATOR	CER	TIFICATION
		ht from		li				-il			-	n contained herein is
		at from r Jr. 4		fi			·	{	The and CON	nplete to the	best of m	y knowiadze and belief
	20 100	Τ		ŀ				1	\frown			
				Į				Ċ	$\int X$			
				_ _					Su	an (al	e
		ļ		li -					Signature			
[i	Printed No	<u>y Cole</u>	<u>}</u>	
				į			}			atory S	Superv	isor
				li					Title			
			13	; {				i	Dete			
		<u> </u>							11.00.000			
		l		li				11 				RTIFICATION
ł.								- 1j 11				tion shown on this plat mai surveys made by m
				li				ij	or under m		s, and the	t the same is true and
				- fii			0.700/	- ii		ne oesi iy mj	y occury.	
				li li	Q-		2390'	<u>-</u>	Date of Su			
ļ								į		and Scal of P	rofession	al Surveyer:
				li	Ì							
				11								
					2			1				
				į	-1			i				
				ij					Certificat	Number		
K		1			EE				й і			

submitted in lieu of Form 3160-5

٠.,

UNITED STATES DEPARTMENT OF THE INTERIOR BUREAU OF LAND MANAGEMENT

():

Sundry Notices and Reports on Well	.s	<u></u>		
	5.	Lease Number NM-01772A		
1. Type of Well GAS	6.	If Indian, All. or Tribe Name		
	7.	Unit Agreement Name		
2. Name of Operator				
BURLINGTON RESOURCES OIL & GAS COMPANY				
3. Address & Phone No. of Operator	8.	Well Name & Number Reid A SRC #1M		
PO Box 4289, Farmington, NM 87499 (505) 326-9700	9.	API Well No. 30-045-24497		
4. Location of Well, Footage, Sec., T, R, M 1510'FSL, 2390'FEL, Sec.13, T-29-N, R-10-W, NMPM	10.	Field and Pool Otero Chacra/ Blanco MV/Basin DK		
	11.	County and State San Juan Co, NM		
12. CHECK APPROPRIATE BOX TO INDICATE NATURE OF NOTICE	, REPORT, OTHER	DATA		
Type of Submission Type of Act	tion			
X Notice of Intent Abandonment	Change of Pla	ans		
Recompletion	New Construct	tion		
Subsequent Report Plugging Back	Non-Routine	Fracturing		
Casing Repair	Water Shut of	ff		
Final Abandonment Altering Casing	Conversion to	 Dividention		
Ther -				
13. Describe Proposed or Completed Operations	- <u></u>			
••••				
The well name has been changed from Reid A #1M t	o Reid A SRC #1	м.		
	-			

14. I hereby certify that the f	oregoing is	true and correct.
signed JAGAL ale	Title	Regulatory Supervisor Date 1/12/01 TLW
(This space for Federal or State	Office use)	
APPROVED BY	Títle	Date
CONDITION OF APPROVAL, if any:		

Title 18 U.S.C. Section 1001, makes it a crime for any person knowingly and willfully to make to any department or agency of the United States any false, fictitious or fraudulent statements or representations as to any matter within its jurisdiction.

BURLINGTON RESOURCES OIL AND GAS COMPANY

:

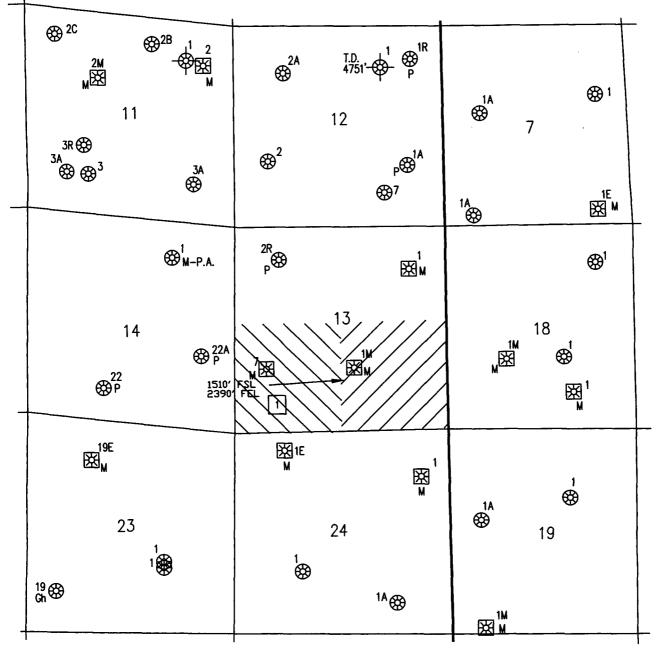
;

• .

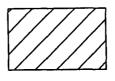
Reid A SRC #1M Section 13, T-29-N, R-10-W OFFSET OPERATOR/OWNER PLAT

Nonstandard Location

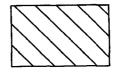
Chacra Formation Well



1 See attached list for working interest owners



Proposed Well



Offset Operator

				2	•							
Form 9-330 (Rev. 5-63)		• 1		~~~ ^ ~	~-~	SUBMIT	אז יד	י. קוזרד	¶2:+ 1	· For	m approved.	
	DEPAR			STAT THF				(& 7 struction	nerin-	Budg	get Bureau No. 42-	
			OGICA			ERICI		struction reverse		MM-0		
WELL CON					ON R'	EPORT /	ANC	ר LOG	,*	6. IF INDIAN, A	~ 0 1981	SE NAME
1. TYPE OF WELL	WE	in D	GAS WELL	DR1	. <u>т 🗌 с</u>	Other				7. UNIT AGREEN	SAF DISTRICT	· · · ·
b. TYPE OF COMP NEW WELL X	WORK DES		PLOG] DIFF.	· []	Other			ļ	S. FARM OR LEA	TT NAND	
WELL A	OVER L EN	<u>سا</u>	BACK	RESVI	<u>"Lu</u> -	ther			<u> </u>	Reid "A	N	
Southland Royalty Company 3. ADDRESS OF OPERATOR										9. ₩EI 1. NO. #¢M		
P.O. Drav	wer 570, F	<u>'armin</u>	gton, 1	<u>NM 8</u>	7401			<u>.1ED</u>	<u> </u>	XXBlanco	Pool, or wildcar Mesa Verde	
4. LOCATION OF WELL At surface 151	LL (Report locati	tion clearly	ly and in ac	cordance	with any	State require	mento	1021	_ \	Basin D 11. BEC., T., R., 2		• · · · · · · ·
At top prod. inte			۲ CL				<u>ð</u> ð	100.]	OR AREA		
At total depth	fvas	51 U				· · ·····	ოკერ	NOAL SURA	ا ^{۲۹}	Sec. 17	3, T29N, RÌ	10w
Δί τοτος				14. PEF	BMIT NO.	Epin T	DATE	ISSUED]	12. COUNTY OR	18. STATE	·
				<u> </u>	1				!	San Juan	NM	
15. DATE SPUDDED	16. DATE T.D. 1	··· ·	1		Ready to	prod.) 18.		1.1.1		RT, GR, ETC.)•	19. ELEV. CASINGE	ABAD
12-26-80 20. TOTAL DEPTH, MD 4	_ 1-3-81 a TVD 21. PLU		2-14 T.D., MD & T	<u>4-81</u> TVD 22.		TIPLE COMPL.,		68' GR	BVALS	ROTARY TOOLS	CABLE TO	OOLS
<u>6673'</u>		<u>6650'</u>			HOW MA	2	· -}		LED BY	0'-6673'		
24. PRODUCING INTER			FION-TOP,	BOTTOM,	NAME (M	D AND TVD)-		;			25. WAS DIRECT SURVEY MAN	ad e
MV: 38	801'-4481'					•		_	_	- 1 - 1	Deviation	
26. TIPE ELECTRIC A					<u></u>		· ·		<u> </u>	27	7. WAS WELL COR	ABD
IES, GR 28.	R-Density,	, GR-1			The Rep	ort all strings	- est i				No	<u> </u>
ZS. CASING SIZE	WEIGHT, LB.	i./FT.	CASI DEPTH SET			LE SIZE	8t+		ENTING	RECORD	ANOUNT PI	ULLED
10-3/4"	32.75#		232'	/		-3/4"		140 s		·····		
7-5/8"	26.40#		2271'	!		-7/8"	·	374 9	<u>sx</u>			
)]	L			······	-	
29 .			RECORD					30.		TUBING RECOR		
812E	TOP (MD)	-	א (MD) קו	SACKS CE		SCREEN (MD	<u>(4</u>	SIZE		DEPTH SET (MD)		
	2141'	6673		433	3_ <u>sx</u>	I		1-1/2'		4395'		
31. PERFORATION REC Pt. Lookout			•	951		82.	····			TURE, CEMENT &		
FL. LOUNCE.			• (6 ho			DEPTH INT 4256'-4	·,		·	412 gals wt		
Cliff Hous	se/Menefee	: 3801	1', 07'	', 13',		,			20/	/40 sd		
25', 33',)', 16'	', 32',	, 96'.		3801'-3	3996	<u>i'</u>	98,6	656 gals wi	tr & 69,00	0#
33.*		(11	holes)	·	PRO	DUCTION			/	/40 sd		
DATE FIRST PRODUCT	NON PRC	DUCTION	_			pumping—size	and t	type of pum	<i>np</i>)	shut-t		g or
	TEST			Lowing				M		Shu	L-in GAB-OIL BAT	
DATE OF TEST 3-4-81	HOURS TESTER	D	HOKE SIZE		'n. for Period	OIL-BBL.		GAS-MC		WATER-BBL.	GAR-UN	0
FLOW. TUBING PRESS.	CASING PRESS		J/4 ALCULATED 4-HOUE RAT		·BBL.	GA8			WATER-	BBL. C	DIL GRAVITY-API ((CORR.)
129	700		>			317	25 M	MCF	·		· · ·	
34. DISPOSITION OF G	GAB (Sold, used for 1d	or jues, v	ented, ero.,				-		_	TEST WITNESS		
35. LIBT OF ATTACH			<u></u>	·		<u></u>		·	<u> </u>	ACCEPTI	ETOR RECU	JRD
		4	2		··							
36. I hereby certify	that the forest	oing and	attached in	oformatior	i is comp	lete and corr	rect ar	s determine	ed from	all available Acc		
SIGNED	- El ûn	-lig	ân	TI	ITLED is	<u>strict P</u>	rod	<u>uction</u>	Mana	Iger DATE	3-11-81	
	*('	Inst		-J Cogr	for /	Additional	Dati	Rev	Si			-
	۰-	/CC 111	OCHONE -	NG PP	23 IVI -	tuumona.	Dui	A OIL ING	1196 v	361		

7.

. •

:

-

......

OPERATOR

Re: Reid A SRC #1M 1510'FSL, 2390'FEL Section 13, T-29-N, R-10-W, San Juan County API #30-045-24497

÷

٠

I hereby certify that the attached offset owners/operators have been notified by certified mail of our application for administrative approval for non-standard well location of the above well.

Deggy Cale

Burlington Resources Peggy Cole Regulatory Supervisor

SW/4 Section 13, T-29-N, R-10-W Working Interest Owners

.

•

Burlington Resources PO Box 4289 Farmington, New Mexico 87499

۰.

John Lee Turner HC 72 Box 122 PMB 277 Park Hill, Oklahoma 74415

William G. Webb % Questa Petroleum Inc. PO Box 451 Albuquerque, New Mexico 87103-0451

Mary F. Turner Trust % Texas Commerce Bank CC NO 1061 U/A 11-23-64 PO Box 660197 Dallas, Texas 75266-0197

Schultz Management 500 North Akard, Suite 2940 Dallas, Texas 75201

Frederick E. Turner One Energy Square, Suite 852 4925 Greenville Avenue Dallas, Texas 75206-4079

Glenn J. Turner Jr. Two Turtle Creek Village 3838 Oak Lawn, Suite 1600 Dallas, Texas 75219-4517

Elizabeth J. Calloway 4801 St. Johns Drive Dallas, Texas 75205