Petro-Lewis Tower 717 17th Street, P.O. Box 2250 Denver, Colorado 80201-2250 EWIS CORPORATION NS 10 H Ilan Du Kosta Pool

Rul to Gallar

Osi H. 78 8 Oil and Gas Producers April 6, 1982 SANTA FE State of New Mexico Oil Conservation Commission P. O. Box 2088 Santa Fe. N.M. 87501 ATTN: R. L. Stamets RE: Request for Spacing Exception Petro-Lewis Corporation Florance 9 SE SE Sec. 5, T25N, R3W 1000' FSL and 1000' FEL Rio Arriba County, N.M. Dear Mr. Stamets: Petro-Lewis Corporation hereby requests approval of an unorthodox location on our Florance 9 at a location 1000' FSL and 1000' FEL, Section 5, T25N R3W, Rio Arriba County, New Mexico. This well was originally approved as an orthodox location in the Basin Dakota Gas Pool. Following completion it was classified as an oil well in the Ojito Gallup Dakota Oil Pool. Due to different spacing requirements in the two fields, the location became unorthodox. The Florance 9 is located approximately 10' south and 10' west of a legal location in the Ojito Gallup Dakota Field. A copy of this application is being sent to the offset operators on the attached page with the request that they furnish you a waiver of objection and return one copy of the same to me. There are no direct offset operators of Dakota wells. Sincerely, Illiam 1. William D. Fulton WDF/amb hereby waves objection to Petro-Lewis Corporation's application of unorthodox location as proposed above. fles, 3,82 BY:

ADDRESS LIST

OFFSET OPERATORS*

El Paso Exploration 1800 Wilco Building Midland, Texas 79701 (915) 684-7575

W. M. Galloway Oil and Gas 101-2 Petroleum Plaza Building Farminton, New Mexico 87401 Attn: Mr. W. M. Galloway (505) 325-6771

Gulf Oil Company-US
P. O. Box 670
Hobbs, New Mexico 88240
Attn: Mr. R. C. Anderson (505) 393-4121

Minel Incorporated 27209 Cane Lane Conroe, Texas 77302 Attn: Mr. J. L. Cayais (713) 367-2852

Schalk Development Company P. O. Box 25825 Albuquerque, New Mexico 87125 Attn: Steve Schalk (505) 247-2294

Supron Energy Corporation Building 5, Fifth Floor 10300 North Central Expressway Dallas, Texas 75231 Attn: Haskell Fleetwood (214) 691-9141


*Offset operators to Petro-Lewis Corporation's Florance 9 located in Unit P, Section 5, T25N, R3W, Rio Arriba County, New Mexico

El Puso Expl.	33	Petro - Lewis Corp.	Supron Energy Corp.		Supron Energy Corp.
El Pas		Petro -	Supren	wm. Galloumy	Supri
Supron Encray Corp.	32	Petro - Lewis Corp.	Corp. PLC Florance	Gulf Oil Gorp. Schalk Dev (PC)	Schalk Cev.
Supron Energy Corp.	<u>e</u>	GulfOil Corp. Scholk Dev. (PC))	Gulf Minel Inc. Oil Corp.	

PETRO LEWIS CORPORATION

Oil and Gas Producers

April 6, 1982



State of New Mexico Oil Conservation Commission P. O. Box 2088 Santa Fe, N.M. 87501

ATTN: R. L. Stamets

RE: Request for Spacing Exception

Petro-Lewis Corporation

Florance 9

SE SE Sec. 5, T25N, R3W 1000' FSL and 1000' FEL Rio Arriba County, N.M.

Dear Mr. Stamets:

Petro-Lewis Corporation hereby requests approval of an unorthodox location on our Florance 9 at a location 1000' FSL and 1000' FEL, Section 5, T25N R3W, Rio Arriba County, New Mexico.

This well was originally approved as an orthodox location in the Basin Dakota Gas Pool. Following completion it was classified as an oil well in the Ojito Gallup Dakota Oil Pool. Due to different spacing requirements in the two fields, the location became unorthodox. The Florance 9 is located approximately 10' south and 10' west of a legal location in the Ojito Gallup Dakota Field.

A copy of this application is being sent to the offset operators on the attached page with the request that they furnish you a waiver of objection and return one copy of the same to me. There are no direct offset operators of Dakota wells.

Sincerely, William D. Fulton
William D. Fulton

WDF/amb

application of unorthodox location as proposed above.

BY: Carl Matthews

DATE: 4/23/82

PETRO LEWIS CORPORATION

APRPetro-Lewis Tower 714 A7th Stock, P.O. Box 2250 Denver, Colorado 80201-2250 OIL CO/Voc. 3037620-1000

APR 13'82

SAIVTA FF

Oil and Gas Producers

April 6, 1982

State of New Mexico Oil Conservation Commission P. O. Box 2088 Santa Fe, N.M. 87501

ATTN: R. L. Stamets

RE: Request for Spacing Exception Petro-Lewis Corporation Florance 9

SE SE Sec. 5, T25N, R3W 1000' FSL and 1000' FEL Rio Arriba County, N.M.

Dear Mr. Stamets:

Petro-Lewis Corporation hereby requests approval of an unorthodox location on our Florance 9 at a location 1000' FSL and 1000' FEL, Section 5, T25N R3W, Rio Arriba County, New Mexico.

This well was originally approved as an orthodox location in the Basin Dakota Gas Pool. Following completion it was classified as an oil well in the Ojito Gallup Dakota Oil Pool. Due to different spacing requirements in the two fields, the location became unorthodox. The Florance 9 is located approximately 10' south and 10' west of a legal location in the Ojito Gallup Dakota Field.

A copy of this application is being sent to the offset operators on the attached page with the request that they furnish you a waiver of objection and return one copy of the same to me. There are no direct offset operators of Dakota wells.

Sincerely,

William D. Fulton

WDF/amb

<u>Gulf Oil Corporation</u> hereby waves objection to Petro-Lewis Corporation's application of unorthodox location as proposed above.

BY:

Chief Proration Engineer

DATE:

April 22, 1982

APR 27 1982

PETRO LEWIS CORPORATION

Oil and Gas Producers

April 2, 1982

Petro-Lewis Tower 717 17th Street, P.O. Box 2250 Denver, Colorado 80201 303/620-1000

State of New Mexico Oil Conservation Commission P. O. Box 2088 Santa Fe, N.M. 87501

ATTN: R. L. Stamets

RE: Request for Spacing Exception Petro-Lewis Corporation Florance 8A SW NW Sec. 5, T25N, R3W 2036' FNL and 1000' FWL Rio Arriba County, N.M.

Dear Mr. Stamets:

Petro-Lewis Corporation hereby requests approval of an unorthodox location on our Florance 8A at a location 2036' FNL and 1000' FWL, Section 5, T25N R3W, Rio Arriba County, New Mexico.

This well was originally approved as an orthodox location in the Basin Dakota Gas Pool. Following completion it was classified as an oil well in the Ojito Gallup Dakota Oil Pool. Due to different spacing requirements in the two fields, the location became unorthodox. The Florance 8A is located approximately 198' north and 10' east of a legal location in the Ojito Gallup Dakota Field.

A copy of this application is being sent to the offset operators on the attached page with the request that they furnish you a waiver of objection and return one copy of the same to me. There are no direct offset operators of Dakota wells.

Sincerely,

William D. Fulton

WDF/amb

<u>Gulf Oil Corporation</u> hereby waves objection to Petro-Lewis Corporation's application of unorthodox location as proposed above.

BY:

C. F. Kalteyer

Chief Proration Engineer

DATE: _April 22, 1982

19



Petro-Lewis Edwer

Petro-Lewis Tedwer

717 17th Street, P.O. Box 2250

APR 26Denyers Colorado 80201

303/620-1000

OIL CONSERVATION DiviSiON

SANTA FE

April 21, 1982

State of New Mexico Oil Conservation Division P. O. Box 2088 Santa Fe, New Mexico 87501

ATTN: R. L. Stamets

Dear Mr. Stamets:

Petro-Lewis Corporation has notified all offset operators to the Florance 9 and the Florance 8A by certified mail of our applications for non-standard locations for these wells. The return receipts from all of the offset operators have been returned and copies are enclosed. If anything further is required, please notify me.

Sincerely,

William D. Fulton Petroleum Engineer

10 Villiam D. Fultar

WDF/amb





ENERGY AND MINERALS DEPARTMENT

OIL CONSERVATION DIVISION

April 12, 1982



LARRY KEHOE SECRETARY

Petro Lewis
Petro-Lewis Tower
P. O. Box 2250
Denver, Colorado 80201-2250

Re: Application for Non-Standard Location: Florance Well No. 9

Sec. 5, T-25-N, R-3-W, Ojito

Gallup-Dakota Pool

We may not process the subject application for non-standard location until the required information or plats checked below (is) (are) submitted.

	A plat must be the offsetting		clearly s	showing the	e ownership	of
	•	,				
/ <u>v /</u>	A Statement mus	et he submi	itted that	offset or	wners have h	166

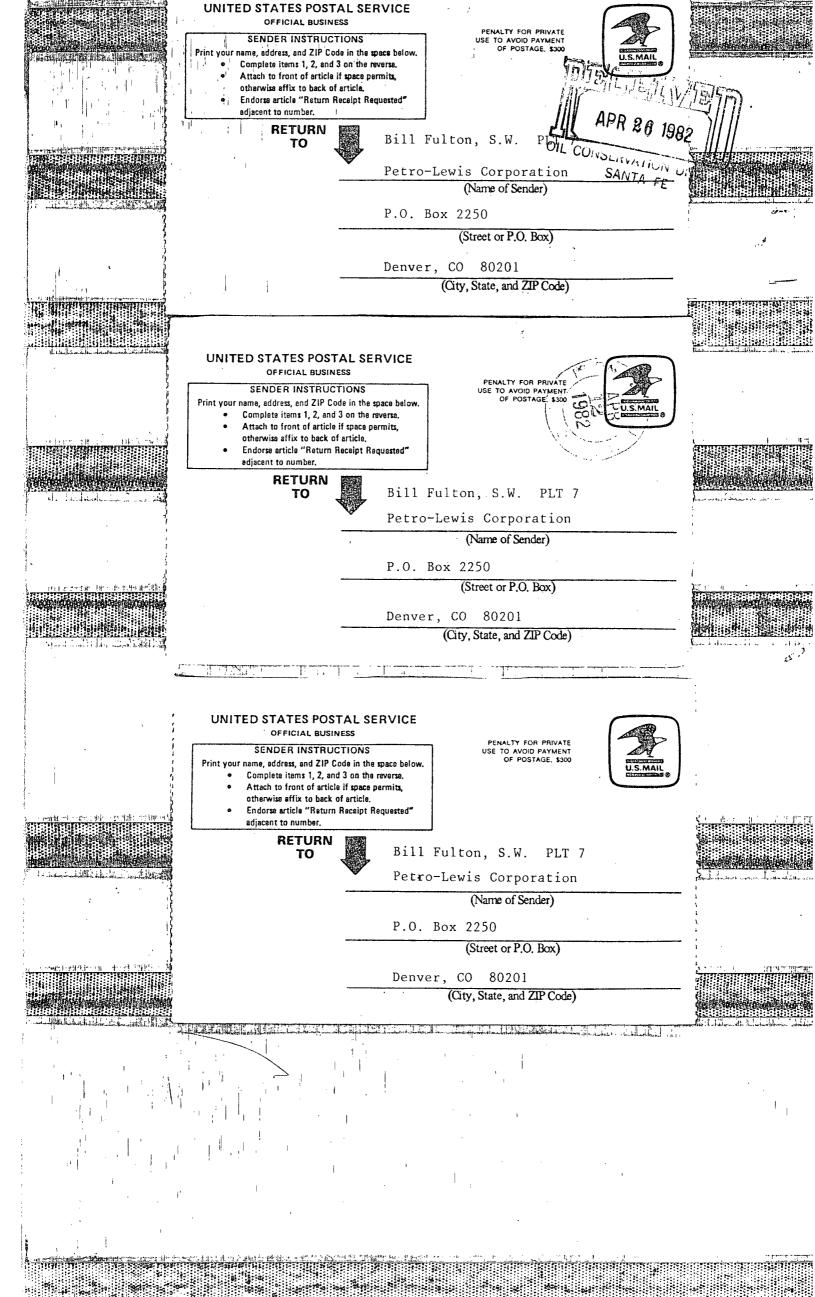
X / A statement must be submitted that offset owners have been notified of the application by <u>certified</u> mail. (Gulf, Galloway, and Supron)

A plat must be submitted fully identifying the topography necessitating the non-standard location.

/ Other:

R. L. STAMETS

Technical Support Chief



@ SENDER: 3. ARTICLE DESCRIPTION: SIGNATURE I have received the article described above REGISTERED NO. | CERTIFIED NO. The following service is requested (check one.)

Show to whom and date delivered...... ☐ RESTRICTED DELIVERY. UNABLE TO DELIVER BECAUSE ARTICLE ADDRESSED TO: ☐ RESTRICTED DELIVERY ADDRESS (Complete only If (Always obtain signature of addressee or agent) ☐ Show to whom, date and address of delivery...___ Show to whom and date delivered..... (CONSULT POSTMASTER FOR FEES) Show to whom, date, and address of delivery. Albuquerque, NM 87125 P.O. Box 25825 Schalk Development Co Complete items 1, 2, and 3.

Add your address in the "RETURN TO" space on ☐ Addressee ZAuthorized agent 17 GPO: 1979-238-848 INSURED NO. SENDER: SIGNATURE I have received the article described above REGISTERED NO. UNABLE TO DELIVER BECAUSE ARTICLE DESCRIPTION: ARTICLE ADDRESSED TO: ☐ RESTRICTED DELIVERY ADDRESS (Complete only if requested) DATEOF (Always obtain signature of addressee or agent) Show to whom, date, and address of delivery. Show to whom and date delivered...... Galloway Oil & Gas (CONSULT POSTMASTER FOR FEES) Farmington, NM 87401 101-2 Petrol. Plaza Bldg. Complete items 1, 2, and 3.

Add your address in the "RETURN TO" space on CERTIFIED NO. ☐Authorized agen: artn. 7.861 ZI ፕሬ GPO : 1979-288-648 INSURED NO. POSTMARK Gallow CLERK'S SENDER: REGISTERED NO. | CERTIFIED NO. Minel Inc. I have received the article described above Conroe, TX 27209 Cane Lane ARTICLE DESCRIPTION ARTICLE ADDRESSED TO: UNABLE TO DELIVER BECAUSE: ☐ RESTRICTED DELIVERY. (Always obtain signature of addressee or agent) ☐ RESTRICTED DELIVERY Show to whom, date and address of delivery...... The following service is requested (check one.) (CONSULT POSTMASTER FOR FEES) Show to whom, date, and address of delivery.\$____ Show to whom and date delivered..... Complete items 1, 2, and 3.

Add your address in the "RETURN TO" space on reverse. DAddressee 77302 Dauthorized agent attn. MR. J.L. 17 GPO: 19 79-288-848 Cayais

INSURED NO.

CLERK'S

UNITED STATES POSTAL SERVICE

OFFICIAL BUSINESS

SENDER INSTRUCTIONS

Print your name, address, and ZIP Code in the space belo

- Complete items 1, 2, and 3 on the reverse. Attach to front of article if space permits, otherwise affix to back of article
- Endorsa article "Return Receipt Requested" adjacent to number.



RETURN TO



SAINTA FE PLT 7 Bill Fulton, S.W.

Petro-Lewis Corporation (Name of Sender)

P.O. Box 2250 (Street or P.O. Box)

CO 80201 Denver, (City, State, and ZIP Code)



OFFICIAL BUSINESS

SENDER INSTRUCTIONS

Print your name, address, and ZIP Code in the space below.

- Complete items 1, 2, and 3 on the reverse.
- Attach to front of article if space permits, otherwise effix to back of article.
- Endorse article "Return Receipt Requested" adjacent to number.

TO AVOID PAYMENT OF POSTAGE, \$300



2 cu 12 di 14 1

RETURN TO



Bill Fulton, S.W. PLT 7

Petro-Lewis Corporation

(Name of Sender)

P.O. Box 2250

(Street or P.O. Box)

Denver, CO 80201

(City, State, and ZIP Code)

UNITED STATES POSTAL SERVICE

OFFICIAL BUSINESS

SENDER INSTRUCTIONS

Print your name, address, and ZIP Code in the space below

- Complete items 1, 2, and 3 on the reverse.
- Attach to front of article if space permits, otherwise affix to back of article.
- Endorse article "Return Receipt Requested"

adjacent to number.





Bill Fulton, S.W PLT 7

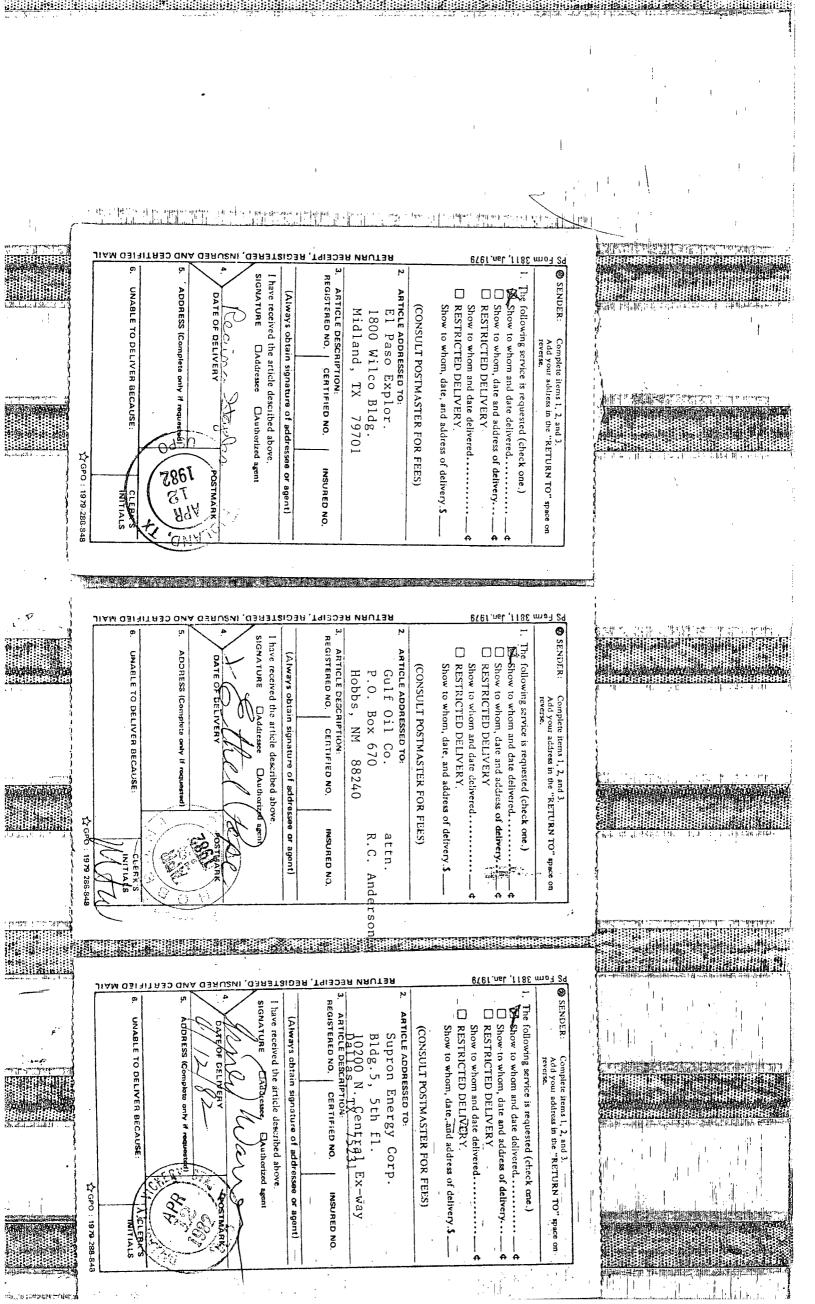
Petro-Lewis Corporation (Name of Sender)

P.O. Box 2250

(Street or P.O. Box)

Denver, CO 80201

(City, State, and ZIP Code





State of New Mexico Oil Conservation Commission P. O. Box 2088 Santa Fe, N.M. 87501

ATTN: R. L. Stamets

RE: Request for Spacing Exception

Petro-Lewis Corporation

Florance 9

SE SE Sec. 5, T25N, R3W 1000' FSL and 1000' FEL Rio Arriba County, N.M.

Dear Mr. Stamets:

Petro-Lewis Corporation hereby requests approval of an unorthodox location on our Florance 9 at a location 1000' FSL and 1000' FEL, Section 5, T25N R3W, Rio Arriba County, New Mexico.

This well was originally approved as an orthodox location in the Basin Dakota Gas Pool. Following completion it was classified as an oil well in the Ojito Gallup Dakota Oil Pool. Due to different spacing requirements in the two fields, the location became unorthodox. The Florance 9 is located approximately 10' south and 10' west of a legal location in the Ojito Gallup Dakota Field.

A copy of this application is being sent to the offset operators on the attached page with the request that they furnish you a waiver of objection and return one copy of the same to me. There are no direct offset operators of Dakota wells.

Sincerely, William D. Fulton

William D. Fulton

WDF/amb

Supron Energy Corp. hereby waves objection to Petro-Lewis Corporation's application of unorthodox location as proposed above.

BY: Jeny V. Lie

DATE: 4/12/82

ADDRESS LIST

OFFSET OPERATORS*

El Paso Exploration 1800 Wilco Building Midland, Texas 79701 (915) 684-7575

W. M. Galloway Oil and Gas 101-2 Petroleum Plaza Building Farminton, New Mexico 87401 Attn: Mr. W. M. Galloway (505) 325-6771

Gulf Oil Company-US
P. O. Box 670
Hobbs, New Mexico 88240
Attn: Mr. R. C. Anderson (505) 393-4121

Minel Incorporated 27209 Cane Lane Conroe, Texas 77302 Attn: Mr. J. L. Cayais (713) 367-2852

Schalk Development Company
P. O. Box 25825
Albuquerque, New Mexico 87125
Attn: Steve Schalk
(505) 247-2294

Supron Energy Corporation Building 5, Fifth Floor 10300 North Central Expressway Dallas, Texas 75231 Attn: Haskell Fleetwood (214) 691-9141

*Offset operators to Petro-Lewis Corporation's Florance 9 located in Unit P, Section 5, T25N, R3W, Rio Arriba County, New Mexico

STATE OF NEW MEXICO ENERGY AND MINERALS DEPARTMENT

P. O. BOX 2088 SANTA FE, NEW MEXICO 87501

Form C-102 Revised in-1

All distances must be from the outer houndaries of the Section Operator Lease Well No. 9 Petro-Lewis Corporation Florance Township Range Unit Letter County 25N 3₩ Rio Arriba Actual Pastage Location of Well: 1000 feet from the South line and 1000 East feet from the Ground Level Elev. Producing Formation Pool Dedicated Acreage: 7216' Ojito Gallup Dakota Dakota 1. Outline the acreage dedicated to the subject well by colored pencil or hachure marks on the plat below. 2. If more than one lease is dedicated to the well, outline each and identify the ownership thereof (both as to work is interest and royalty). 3. If more than one lease of different ownership is dedicated to the well, have the interests of all owners been consol duted by communitization, unitization, force-pooling, etc? If answer is "yes," type of consolidation. If answer is "no," list the owners and tract descriptions which have actually been consolidated. (Use reverse side c this form if necessary.)_ No allowable will be assigned to the well until all interests have been consolidated (by communitization, unitization forced-pooling, or otherwise) or until a non-standard unit, eliminating such interests, has been approved by the Divisio CERTIFICATION I hereby certily that the information contained herein is true and complete to the best of my knowledge and belief. Petroleum Engineer Company Petro-Lewis Corporation Date 3/24/82 I hereby certily that the well location shown on this plat was platted from field notes of actual surveys made by me or under my supervision, and that the same is true and correct to the best of my knowledge and belief. 1000 - 0 Date Surveyed Registered Professional Engineer and/or Land Surveyor Certificate No.

2310

1050

2000

1500