Ditempe December 5, 1984

BY DRC.

ANADARKO PRODUCTION COMPANY 900 BRIERCROFT SAVINGS BUILDING + P.O.BOX 2497 + MIDLAND, TEXAS 79702 + (915) 682-1666

NSC -1950 RULE- JUYF(I)

November 13,11

OIL CONSERVATION DIVISION

SANTA FE

State of New Mexico
Energy & Minerals Department
Oil Conservation Division
P. O. Box 2088
Santa Fe, New Mexico 87501
Attn: Mr. Richard L. Stamets
Division Director

Dear Mr. Stamets:

Anadarko Production Company requests administrative approval to drill two producing wells at unorthodox locations within an approved waterflood project. The locations of these wells are as follows:

Loco Hills Federal "A" No. 9-15, 1310' FNL & 1310' FWL (Unit D), Sec. 15, T17S, R30E

Loco Hills Federal "B" No. 9-9, 1460' FSL & 1310' FEL (Unit I), Sec.9, T17S, R30E, both in the Grayburg-Jackson Pool, Eddy County, New Mexico

Both of these locations are further than 330 feet from a lease boundary but within 330 feet of a quarter-quarter section line.

Anadarko has an active waterflood project covering these leases which was approved by Order No.R-4830 issued on July 30, 1974. Drilling of these wells at the locations requested will result in the recovery of commercial quantities of oil not recoverable with the present wells. Permits for these wells will be filed with the District Office.

Enclosed is a copy of the notification sent to offset operators, a list of offset operators; and copies of the return receipts. A revised notification showing a corrected location for the Loco Hills Federal B 9-9 wells has been sent and return receipts will be supplied when received.

Please contact me if you have any questions.

D. G. Kernaghan

DGK:gks

1	SenlAmer Mobil HBP HBP	нвр	и Морії, Нолдоє. белі Ameri НВР і безка! 12764 — НВВ 12764 — Карально Карала 12764 — Карала Карала 12764 — Карала Карала 12764 — Карала Карала 1000 — Карала	Shell 59 10 10 10 10 10 10 10 10 10 10	Shell 029424 EITI Henshow Shell Henshow Shell	CH Weich and Texas Cons Oll (Shellbased) H & P Weich-Fed 02421 Shellbased H & P
VS	HAW UNIT: + Carpenter		Lanti. Soborna HBP (c' Store TD2308 4 22 Sellery TB36	OFIGHTESCHITT 064637 022424 12 SHELL COPER. 23	HOHUAS 7 4 - HOSJ28.	io is 2 kennedy S/B 19 Mato Kenn Mato Kenn Mato Kenn Kanta (Cit
	2'0 TD \$520 D'A 6 30 44	21	(Shell) Sen Amer. HBP HBP - 12129 H.J.Ledbetter 12764 16A 16A	HENSHAW DEER	063925 JA 371	CitiesSen 063927 3 Etz . 103420 2. 2. R
1	U. S.	U. S.	- Fed. τοθέρο υ S. DAG 29 64	"Henshaw-Unit" Henshaw-Unit" U.S. Frostman Cill F392	Shell U.S I B Etz	
	Yates Pet Gee Fed. HBP 0 109000 055 9535	KH.Smith 0559535	Phillips Oil H J Ledbetteretal 12764 5:A 12129	HBP 19673 1 Tenneco 12 R Collier 2 1 (Texas (Cans.) Jomes Fed PS2 HBP H.J. 063926	Arwood Id 39/ TD 315 r.g. (Shell) wife: Henshaw Dat 166 Fexaco 2 ² Unit 074551 66 Fexaco 2 ² Unit 074551 70 800 Ferrer Etz Totes Patretai Arwood Id5/P Totes Patretai Arwood Id5/P	Arwood(thfpl) (Newment) Vatues 107781 2 000 2 11Exosit Yates Pet Grief 16721 02943 7 Grief 30.82 200004ard 3 Grief Grief
4 4	Donnelly 29	102953 D/All-26-64	"Nunlee" P27 Heard • **	Collection of the second secon	Texaco Stallworth	
11	Humble ²⁷ ed Read & Stevens) ^Y ates Pet eta: Mba Fred. 28009 10 9727) MTB 11260 (1) + 04 MTB 11260 (1) + 04	"Fed." "Yotes Pet. Hanson Oli Mark Prod 116 99 14900	TD 9000	· · · · · · · · · · · · · · · · · · ·	663925 ' 3 etal 3 Arwood,Ltd p5 029424	2 2 12 2 3 Å" (Grier) Anadorkovates Pet (Grier) 10 060911 3 7/14 (Forest) 10 06091 10 1 1
_	exas 150th (Texas Coot)	176 89 1 (Mark Prod) 1490 1 U.S. "Square Lake Fed" Texas Cons Newmont	(Texos Cons.)	P75TD 2665 A.N E+z (Snowden)	Newmont Anadorko	Loe Fed Parmer Fait Fidel Texas Tr 30.82 TO TS WI TO
**	HBP B-2175 B-2175 B-336 Newmont S/R Neathers I I-54	UC3225 HBD U2 UI J.C.Thompson J.C. 12425 Sanders Son	02427 E Newmont S/R	Newmont (Texas Cons.) Thompso 8043926 4 13 15	Desg (wetch)	10331 1 3 1748 20 Anadarko 0 ²¹ 7748 309/9 068064 7.1 6610 2 44 5 7.1 24
y -	Hum st'l Yates Pet Hum st'l Yates Pet 	·Leonard (w.o) Evans			State 36 + 7	REBOUND 102390 550
۱ ٤, ٤	-OT + Stevens D/R	Newmogr S/R 6 (Tex Cons) - pintais 19 (Tex Cons) - pintais 19 unor Lake Cees 4 (Late Let Let Let Let Let Let Let Let Let L	Jelas Cons.)	10 3565 (011) 3 6 5 000000		King Standarko Hendrich Albange letalos Hendrich Albange letalos He
_	• M° State 8 8559 Leonard-St. 9 1/ e (19 45 3) 39 45 2139 47	Evans U.S eonard 39.51 41 39.58 3 39.64 2139.71 7		Merrill-St. 120 A3 2 31 AA	1 39 81 4 39 86 3 39 92 2 39 97 1	1 1 1 1 1 1 1 1 1 1 1 1 1 1 1 1 1 1 1 1
7 11 11 d.	DeKalh Fed Wo) For TOESET	6 5 3 4 Newmpnt S/R 868325 02425	Anador Fo Murphy Oper 829020 Tambassadori 829020 193130 3 5 4	Store (Tex Cons) , Here Store	Burnett Oil Lucille F.	
ar-	$\begin{array}{cccccccccccccccccccccccccccccccccccc$	Thompson Newmont S/R 102428	Melatyre Parke-	Tr. 2 3 Tr. 6 2 Tr. 2 3 Tr. 6 2 Tr. 2 3 Tr. 6 2 Tr. 2 3 Tr. 6 2 Tr. 2 3 Tr. 6 3 Tr. 1 3 Tr. 2 3 Tr. 2	Vindfohr 'Artesia Pet' Jockson 15 23 432:WI 14	31:37 E 6 21 22
20'	Amoco Fed M.E. Ware, Jr. () M.E. Ware, Jr. () Charlot Te	Holly Ener JC Thompson	4 10 3166 1 10 3375 1 10 10 10 10 10 10 10 10 10 10 10 10 1	Tr. 5 10 4 B 02 -2 -2 -2 -1 1 -1	BURNHAM (GRBG-SA)	UNIT 31.47 71 "Keel" 26 U.S. 23 30 (DD)
tal	Rhodes 9mi	KGS Evans U.S Leonord	• 3 • 6 • 7.WI • 2	Burnett Oil	LAIlied 46 Chemeta WI 38	37 57 7 #14 13 12 • 18
-9	7752 Windfehr Gen Amer Sr. Allied Chem.etal HBP Illied Chem. 05067	060524 123342 9 Petro- Repolio Securiti McDrine Inc. 34,4 %	(lexoco) Anadarko 0467931 8	15 9 10 'B"	0229398 2748 055264	ARCO J: 63 2 ¹ (Sinclair) ¹⁵ 029433 ¹ "A" ¹⁷
i i i	8	"Porke" 'A.R. Co. Fed." P84 (Texaco) 8:8 Anadarko, S/R	(Texacde 4A) 2 Phillips 3	Allied Chem, etal) (Sissie	Nash, Windfohr Nash, Windfohr E. Brown Brown 36	31 78 3 ¹ 7 7 4 (50) 10 5
	GRAYBURG) Weich Windfoltr Fed Gulf 13-B US. Flynn, 3 Phillips (pesser 732er 4	056551 071342 O Sev. Rivs	014935 Anodarke S/R P33 (A) CR Linnon Linnon Loco Hills Fed US Porke	UACK SON (SA) UNIT	Nosh Windfohr & (Allied Chem.) Brown, etgl33 i 34 U.S.	ARCO IIIS IS
2	Construction of the owner of the	Tex. Amer Getty 01 2:86 Randel-St 3 Tidewater 77	(Texaco) So Roy	Allied Chem.eta HBP & Brown,et 2748 - A-	r TD3513 Nash, Windtohr & 30	37 5 A.R.Co 4 (Sinclair) 1 (wo) 65001 527456 (wo) 55001 Fon Oil Fon
аl) •эсс	Tex as Amer Phane works Guilt Firstown of the second Guilt Firstown of the second USESSI 02344 0 03 PAT2 Microsfee CB Loce Huls Pat2 Microsfee CB Loce Hul	B-C (Texaco) PB 12 C 6-8 [Rondal 5]	•8-A •7-A • Pizo •	014335 23 129336 Nosh, Windfohr E. Brown (OPE) 	4 25 26 27 27 28 27 28 27 28 27 28 27 28 27 28 27 28 27 28 27 28 27 28 27 28 27 28 27 28 27 28 28 27 28 27 28 28 27 28 28 28 27 28 28 28 28 27 28 28 28 28 28 28 28 28 28 28	5 Ju State Signal State Signal State Signal State Signal Signal Signal Signal Signal State Signal State Signal State Signal State Signal State Signal State
2.00	Philips 2 ARCO-Fed 2 ISO' 1 Processory of the second sec	€16·A 26 15·J	0384577. IT-B 28 1029020 11 "D"	• ²² • ³⁹ • ²¹	Nash, Windfohr & Wi 562 Smalair 42 Brown, etal 17 0 3 16 17 0 3 16	The start (Sincidir) V(Sass
7 AA	4 3 C74930 W U.S. Z 1	Laffue 2 23 122 24 27 B 3130 11 M ⁶ Culloyni Etr St	Contract Dester Parket So Roy I 30 Reg. IS So Roy I So Roy I (AR CO) 10 (AR C	PETCO Structure of Tex. For the structure of te	Stevens" U.S. Jackson	31 21 4 6 4 6 0 0.) 8 11 9 21 9 31 31 21 10 10 10 10 10 10 10 10 10 10 10 10 10
1001	5Dumion Oil 31 Phillips 7 6 1'E 1 A.R.C. 05/188 1029342 1029342	Meculougni Etr 34 AR Co. Damson Phillips S- isingter Oil of OSS8581 ARCo Me fure os4988 2 ² G	3	ARCO ROLLIAT	029339 1 974939 44 Nash, Windighr & Brown	26 21 Å 25 Atl. Rich. T03655 37 51 Z Tyrner "36 35-50 42
6 (00)	Jenkins Dexter Full U'y'	Kobi dirry Fed Kobi d	Ledberter I Phillips Bring to Hongprif E Porters Grenting Joint Fork 10-A (1) 2 22 Tamson (ARICs) Westan Tropo 1 Westan Tropo 1	Phillips Troses Nash, Windfahr Britis Stores Brown, et light Stores 2748 Madrea & store of (Allied Chem ARCo, hlidotter = (allied Chem ARCo, hlidotter = (allied Chem		18 27 21 20 23 37 21 JARCO 18 19 3 11 5 12
ы 	Holly A R Co. Holly Ener.etal A etal 3 Eer. 74 A B ^a Holly etal 1057634 1 4 Holly etal 1057634 1 5 B ^a Holly etal 1057634 1 6 B ^a Holly etal 1057634 1 1004 6 2 1004 6 2 1004 6 1 1004 6 1004 6 1004 6 1004 6 1004 6 1004 6 1004 6 1004 6 1004 6 10000000000	Halitetal dana Chambers Halitetal danko, 1000 046 a39 br 2003 12 (Sum) - 1000 046 a39 br 1003 12 (Sum) - 1000 046 a39 br 1000	(A.R.C.6.) 029020 Porke 029020 Porke 14 (1) (PRB) v3 Leiberter 1 Phillion Sine (r. Honogort F. 7:2 Porket 4 (rendes arts Fed 104:11) 2 (2) [Oursen 5 (A.R.C.) Vestou Preco 1 page Geni Op Hildon 1 Prof. Geni Op Hildon 1 Prof. Geni Op Hildon 1 2 (2) (2) (2) (2) (2) (2) (2) (2) (2) (2	A RC00 TELCOMMENT III 5 12 B 3 C 1 C 1 C 1 C 1 C 1 C 1 C 1 C 1 C 1 C	2747 · Penro (Samed	Signal Signal<
5	noillenet etdi	HB2 -	Phillips of	Printipo 22032 U.S Arnold Penasco 22032 G. a.	And a state of the second s	DUCTION COMPANY
116	19 etci 028936 (Franke Mar 28936 Моску 196900 (Бакана) Алодалко Социна Нера Голина (Низон 1900) 028936 (Бакана) Алодалко Нера Голина (Низон 1900) 028936 (Бакана) (Низон 1900)	928936 1 Phillips 95 2 Pict F92 Anadorko gray (PSA Phillips	TO 3171 1 AC 2	GEN'L OPER. CO. Arro	MIDLAND	DIVISION
Ame 900		"5" Woold 28 3-MA TD 3134	Arnold 27- Sargent	Arnold of 26 Frankline	1	e Waterflood Project
	Phillips U.S. 9.0 Wooley Phillips Anadorik	Dhilling IMA	PHILLIPS (OPER)	Al Prinham		D PLAT
1	Beesen a source fronte	Maddren 1	Dhillips Hep Toasa2	Amer , Petro-YiFipiss 2 HBF	SCALE: 1"= 4000"	DATE: 8 / 84
	Ledbetter Gen Amerikaansi HBP 1 p B-2130 ¹⁵ B 4A8-51" 3 B 4108 State	Wooley Anadarko 1 0467934	0384573 0467934	060525 Loss9579 Petro- Arnold TGen Aner Search		

Phillips Petroleum 4001 Penbrook Odessa, Texas 79762

Petro Search 1010 Lamar, Ste. 1700 Houston, Texas 77002

Southland Royalty Co. 21 Desta Drive Drive Midland, Texas 79705

Texas American Co. 300 W. Wall, Suite 400 Midland, Texas 79701

Getty Oil Co. P. O. Box 1231 Midland, Texas 79702

Gulf Oil Co. P. O. Box 1150 Midland, Texas 79702



November 5, 1984

Gentlemen:

Anadarko Production Company is requesting administrative approval to drill two producing wells at unorthadox locations as follows:

> Loco Hills Federal "A" #9-15, 1310' FN & WL, Sec.5 Loco Hills Federal "B" #9-9, 1180' FNL & 1310' FEL, Sec.9 Both T17S, R30E, Eddy County, New Mexico

A plat showing the proposed locations is attached. These locations are not within 330 feet of a lease boundary.

Should you have any questions please call me at 915/682-1666. Thank you for your time and consideration of this matter.

Sincerely,

D. G. Kernaghan

DGK:gks

.,



November 9, 1984

Gentlemen:

-

14

On November 5, 1984 you were sent a notification of Anadarko's request for administrative approval of unorthodox locations for two wells in Eddy County, New Mexico. The location shown for the Loco Hills Federal B 9-9 was incorrect. The correct location is:

1460' FSL & 1310' FEL, Sec. 9. T17S, R30E, Eddy County, New Mexico

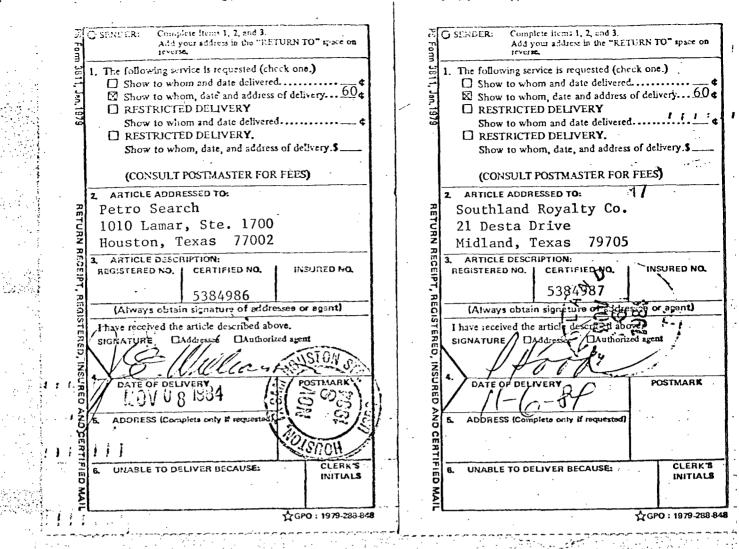
The plat attached to the original letter shows the correct location for this well.

Sincerely,

D. G. Kernaghan

DGK:gks

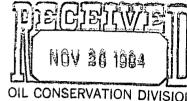
C SENDER: Complete items 1, 2, and 3, 🗘 MERDER: Complete iteras 1, 2, and 3. Add your address in the "RETURN TO" space on Add your address in the "RETURN TO" space on 1. The following service is requested (check one.) 1. The following service is requested (check one.) □ Show to whom and date delivered...... □ Show to whom and date delivered..... Show to whom, date and address of delivery ... 60¢ 60 B Show to whom, date and address of delivery C RESTRICTED DELIVERY C RESTRICTED DELIVERY Show to whom and date delivered. Show to whom and date delivered. □ RESTRICTED DELIVERY. □ RESTRICTED DELIVERY. Show to whom, date, and address of delivery.\$_ Show to whom, date, and address of delivery.\$ (CONSULT POSTMASTER FOR FEES) (CONSULT POSTMASTER FOR FEES) 2. ARTICLE ADDRESSED TO: 2 ARTICLE ADDRESSED TO: Gulf Oil Co. Phillips Petroleum P. O. Box 1150 4001 Penbrook MIdland, Texas Odessa, Texas 79762 79702 3. ARTICLE DESCRIPTION: 3. ARTICLE DESCRIPTION: REGISTERED NO. CERTIFIED NO. INSURED NO. REGISTERED NO. CERTIFIED NO. INSURED NO. 5384990 5384985 (Always obtain signature of addressee or agent) (Always obtain signature of addressee or agent) I have received the article described above. I have received the article described above. SIGNATURE DAddressce Anthonized agent SIGNATURE DAddresses DAuthorized agent E INSURED NUCRED YIND DATE OF, DELIVERY POSTMARI POSTMARK AND ADDRESS (Complete only if requested) ADDRESS (Complete only if request Б. ۶, CERTIFI 9 GECAUSE UNABLE TO DELIVER BECAUSE: CLERK'S 6 **ENI** CrGPO : 1979-288-84 1979-268-848 SENDER: Complete items 1, 2, and 3. SENDER: Complete items 1, 2, and 3. Add your address in the "RETURN TO" space on Add your address in the "RETURN TO" space on reverse. 1. The following service is requested (check one.) The following service is requested (check one.) □ Show to whom and date delivered...... □ Show to whom and date delivered...... Show to whom, date and address of delivery....60 ¢ ģ \boxtimes Show to whom, date and address of delivery... 60cC RESTRICTED DELIVERY C RESTRICTED DELIVERY _____ Show to whom and date delivered Show to whom and date delivered RESTRICTED DELIVERY. C RESTRICTED DELIVERY. Show to whom, date, and address of delivery.\$ Show to whom, date, and address of delivery.\$ (CONSULT POSTMASTER FOR FEES) (CONSULT POSTMASTER FOR FEES) ARTICLE ADDRESSED TO: 2 ARTICLE ADDRESSED TO: Texas American Co. Getty Oil Co. P. O. Box 1231 300 W. Wall, Suite 400 Midland, Texas 79701 Midland, Texas 79702 2 ARTICLE DESCRIPTION: 3. ARTICLE DESCRIPTION: REGISTERED NO. CERTIFIED NO. INSURED NO. REGISTERED NO. CERTIFIED NO. INSURED NO. 5384988 5384989 REQI (Always obtain signature of addressee or agent) (Always obtain signature of addressee or agent) 2 I have received the article described above. I have received the article described above. SIGNATURE []Addres Authorized arent SIGNATURE / DAddresses Authorized agent 5 2002700 NSURED DATE OF DELIVERY STMARK OF DELIVERY POSTMARK ND, PND PZO ADDRESS (Complete ADDRESS (Complete only if requests 101 CEP CER 6 CLERK'S 6 UNABLE TO DELIVER BECAUSE UNABLE TO DELIVER BECAUSE: 130 CLERK'S P ñ INITIALS DALÝL UΞ GPO : 1979-288-848 17 GPO : 1979-288-64



و وزر موجود الموجود المرجود



November 21, 1984



SANTA FE

State of New Mexico Energy & Minerals Department Oil Conservation Division P. O. Box 2088 Santa Fe, New Mexico 87501 Attn: Mr. David Catanach

Dear Mr. Catanach:

the product of

Attached is the following information pertaining to our application for unorthodox locations for our Loco Hills Federal A #9 & B #9 wells.

Form C-102 as filed with the District Office for each well.

Plat showing location of water injection and producing wells on our Loco Hills A & B leases.

Return receipts for the November 9th letter correcting the location of 1 well.

Please call me if you have any questions or would like addition information.

'nce D. G. Kernaghan

DGK:gks

NEW MEXICO OIL CONSERVATION COMMISSION WELL LOCATION AND ACREAGE DEDICATION PLAT

.

in ---- 3

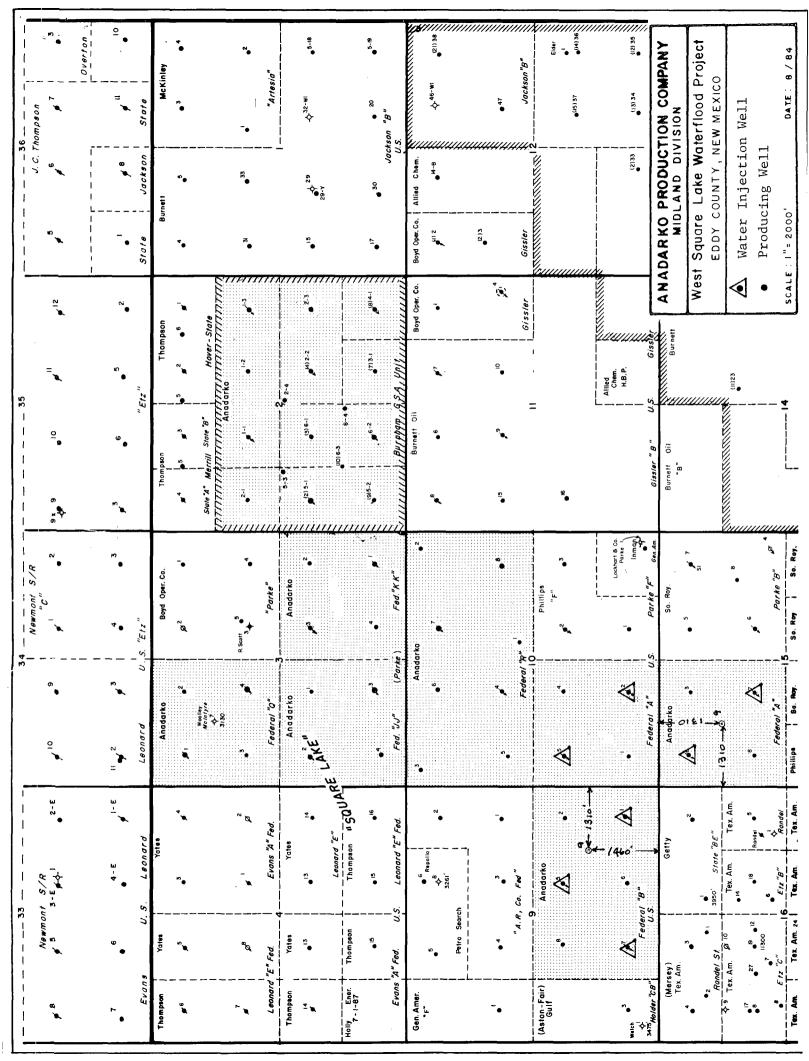
Form C - 102 Supersedes C+128 Effective 1-1-65

·		All distances must be fro	m the outer boundaries of	the Section.			
	PRODUCTION CO	MPANY	Lease FEDERAL "	A''	well No. 9		
Unit Letter	Section	Township	Range	County			
"D"	15	17 South	30 East	Eddy			
Actual Footage Loc 1310		rth line and	1310 fee	t from the West			
Ground Level Elev.			Pagl		line Dedicated Acreage:		
3701	Graybu	rq		dison-Queen-	40 Acres		
		ted to the subject we		r hachure marks on t	*****		
i outine a	ie zereuge dourou	ted to the bubyeet we	i b) consider periori (indendre marks on t	ne plat below.		
2. If more than one lease is dedicated to the well, outline each and identify the ownership thereof (both as to working interest and royalty).							
interest a	nd toyatty).						
3. If more that	an one lease of d	ifferent ownership is d	edicated to the well,	have the interests o	f all owners been consoli-		
dated by c	communitization, 1	initization, force-poolin	g. etc?				
Yes	No. If a	nswer is "yes," type of	consolidation	-			
-		13401 13 yes, type of		· · · · · · · · · · · · · · · · · · ·			
		owners and tract descr	iptions which have a	ctually been consolid	lated. (Use reverse side of		
	f necessary.)	·····					
No allowal	ble will be assign	ed to the well until all	interests have been	consolidated (by cor	nmunitization, unitization,		
forced-poo sion.	ling, or otherwise	or until a non-standard	unit, eliminating su	ch interests, has bee	n approved by the Commis-		
sion.		· · · · · · · · · · · · · · · · · · ·	· · · · · · · · · · · · · · · · · · ·	·····			
			1		CERTIFICATION		
			1	1.hereby	certify that the information con-		
	ш. Ю.		1		erein is true and complete to the		
			1	best of r	ny knowledge and belief.		
				Ken	et when		
	<u> </u>			Je	rry E. Buckles		
	1		and the second	Position			
				·	a Supervisor		
	i i		}	Anadar	ko Production Company		
	$\frac{1}{4}$			Date	- 1 - 4 1004		
		15	1		ember 6, 1984		
	<i>I</i>		+				
			N. B. B. C.	1 heroby	certify that the well location		
	i i i i i i i i i i i i i i i i i i i				this plat was plotted from field .		
					actual surveys made by me or		
1			8 HERSCHEL		supervision, and that the same		
			L JONES		and correct to the best of my e and belief.		
L			, 3,640 ÷.				
			She to the ort of the				
	ľ			Date Surve			
·	· · · · •		1	Nove	mber 5, 1984		
			e e transferencia 🦮		Professional Engineer d Surveyor		
	. <u>1</u>		1				
·	1			119/	oh Acres		
	et			Certificate	No.		
L ' T 0 330 660 '	90 1320 1650 198	0 2310 2640 2000	1 1000 1000 8		; 3 640		

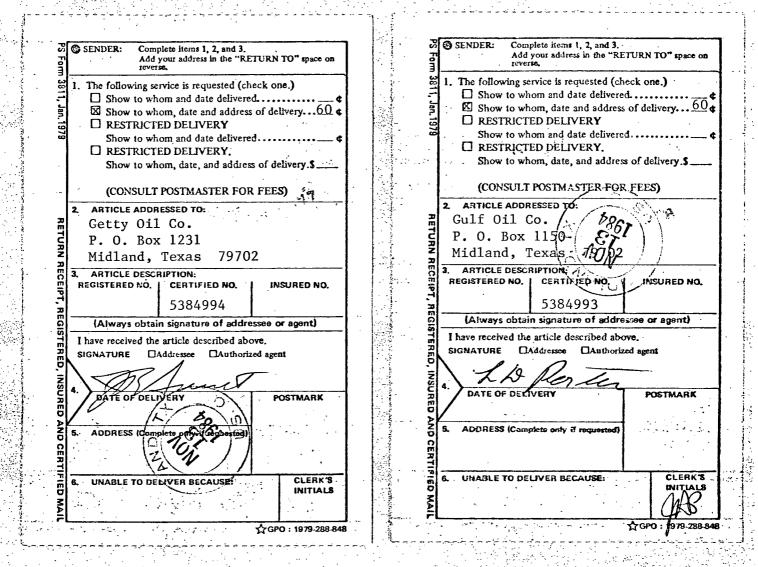
NEW MEXICO OIL CONSERVATION COMMISSION WELL LOCATION AND ACREAGE DEDICATION PLAT

Form C-102 Supersedes C-128 Effective 1-1-65

		All distances must be	from the out	er boundaries of	the Section.		
ANADARKO PI	RODUCTION COM	PANY	Lease	FEDERAL "	B".		Well No. 9
Unit Letter	Section	Township	Rang		County		
<u>"I"</u>	9	17 South	<u> </u>	30 East	. <u>.</u>	Eddy	······································
Actual Footage Loc	•		1310			Foot	· · ·
I460 Ground Level Elev:	feet from the SO Producing For		-	rayburg-Ja		East	line Dedicated Acreage:
369·1	Graybur		1	an Andres	CKSUN-Q		40 Acres
					r hachure	marks on the	
1. Outline the acreage dedicated to the subject well by colored pencil or hachure marks on the plat below.							
	nan one lease is nd royalty).	dedicated to the we	ll, outline	each and ide	ntify the o	wnership the	ereof (both as to working
3. If more than one lease of different ownership is dedicated to the well, have the interests of all owners been consoli- dated by communitization, unitization, force-pooling.etc?							
		· · · · · · ·					
Yes	No If a	nswer is "yes," type	ot consoli	dation	······································		
If answer	is "no;" list the	owners and tract des	criptions v	which have ac	tually bee	en consolidat	ed. (Use reverse side of
this form i	f necessary.)		·				·
							unitization, unitization,
	ling, or otherwise) or until a non-standa	ıçd unit, el	iminating suc	h interests	s, has been a	approved by the Commis-
sion.		· ·		·····		1	,
	İ		· · · ·	1 1			CERTIFICATION
				-			· .
						l hereby ce	rtify that the information con-
	1			Ł.	· · ·	1	in is true and complete to the
				1 -		best of my	knowledge and belief.
	i i			1		Ke	u El hubler
	· +			l. 		None	ry E. Buckles
	· •					Position	LY L. DUCKIES
1	· •		1		A	P	a Supervisor
			A DE DE	EW A	$\mathcal{U}_{\mathcal{A}}$	Compan y	
•	1		C ^V			Anadarko	Production Company
	1					Date Nove	mber 6, 1984
	4	9	HE HE	SCHEL			
		/	E P o	640			н. С
1	l i		E.C.S.			l hereby c	ertify that the well location
	1		E RE	LAND		shown on th	nis plat was plotted from field
	1			AREAD DESCRIPTION		notes of ac	tual surveys made by me or
	1		-				upervision, and that the same
1	. I	· · · ·	10	7		is true and knowledge d	l correct to the best of my . and belief.
	+	<u> </u>		Q ₁₄₀		nitowieuge (
1							· · · · · · · · · · · · · · · · · · ·
	1					Date Surveyed	ember 5, 1984
	i I		-	0		<u> </u>	ofessional Engineer
•	. 1			4		and/or Land S	- ,
	1					13/	2(1)
		<u> </u>		<u> </u>		Certificate No	will A Charles
0 330 660	90 1320 1650 391	0 2310 2640 200	0 1500	1000 80			3640
						<u>.</u>	



Complete items 1, 2, and 3. SUNDER: SENDER: Complete items 1, 2, and 3. Add your address in the "RETURN TO" space on reverse, Add your address in the "RETURN TO" space on reverse. 1. The following service is requested (check one.) 1. The following service is requested (check one.) □ Show to whom and date delivered...... l 1, Jan. □ Show to whom and date delivered...... Show to whom, date and address of delivery ... 60 ¢ Show to whom, date and address of delivery....60П RESTRICTED DELIVERY □ RESTRICTED DELIVERY Show to whom and date delivered..... RESTRICTEDDELIVERY. Show to whom, date, and address of delivery. Show to whom and date delivered ... □ RESTRICTED DELIVERY. Show to whom, date, and address of delivery.\$_ (CONSOLT POSEMASTER FOR FEES) (CONSULT POSTMASTER FOR FEES) ANTICLE ADDRESSED TO: ARTICLE ADDRESSED TO: 2 Rhollips Petroleum 4001 Penbrook Petro Search ETURN 1010 Lamar, Ste. 1700 79762 Odessa, Texas Houston, Texas 77002 RECEIPT ARTICLE DESCRIPTION: ARTICLE DESCRIPTION: 3 INSURED NO. REGISTERED NO. 1 CERTIFIED NO. CERTIFIED NO. INSURED NO. REGISTERED NO. | 5384992 5384991 REGISTERED (Always obtain signature of addressee or agent) (Always cistain signature of addressee or agent) I have received the article described above. I have received the article described above. DAddressee DAuthorized agen SIGNATURE | DAddressee DApthorized agent **STOA** INSURED ELIVERY POSTMAR POSTMARK Ē AND CEH ADDRESS (Complete only if requested) IS NO CLERK'S CLERK'S UNABLE TO DELIVER BECAUSE UNABLE TO DELIVER BECAUSE: 6 100 Ē INITIALS INITIALS MAIL € GPO : 1979-288-848 √7 GPO : 1979-288-648 SENDER: Complete items 1, 2, and 3. SENDER: Complete items 1, 2, and 3. Add your address in the "RETURN TO" space on Add your address in the "RETURN TO" space on reverse. IC COM 1. The following service is requested (check one.) 1. The following service is requested (check one.) □ Show to whom and date delivered...... □ Show to whom and date delivered..... Show to whom, date and address of delivery... $\underline{60}_{\mathbf{c}}$ Show to whom, date and address of delivery... $\underline{60}_{\mathbf{c}}$ C RESTRICTED DELIVERY - RESTRICTED DELIVERY Show to whom and date delivered Show to whom and date delivered..... C RESTRICTED DELIVERY. C RESTRICTED DELIVERY. Show to whom, date, and address of delivery.\$. Show to whom, date, and address of delivery.\$. (CONSULT POSTMASTER FOR FEES) (CONSULT POSTMASTER FOR FEES) ARTICLE ACORESSED TO: ARTICLE ADDRESSED TO: 44 Texas American Co. Southland Royalty Co. 300 W. Wall, Suite 400 21 Desta Drive Midland, Texas 79701 79705 📼 Midland, Texas 3. ARTICLE DESCRIPTION: 3. ARTICLE DESCRIPTION: REGISTERED NO. CERTIFIED NO. - INSURED NO. REGISTERED NO. | CERTIFIED NO. INSURED NO. 5384995 5384996 (Always obtain signature of addressee or agent) .-(Always obtain signature of addressee or agent) เรา I have received the article described above. I have received the article described above. SIGNATURE Addressee Authorized agent SIGNATURE/ /DAddressee DAuthorized agent La C. 6 siena 1 DATE OF DELIVERY DOSTMARK DATE OF DELIVERY POSTMARK <u>≥</u>ZD AND ADDRESS (Complete only i 5. ADDRESS (C 21 Aest 14 Mar 14 Midland Tx. 7970 UNABLE TO DELIVER BECAUSE: CLEAK'S UNABLE TO DELIVER BECAUSE: CLERK'S 50 INTIALS INITIALS



OIL CONSERVATION DIVISION SANTA FE

WAIVER

Mr. Joe D. Ramey New Mexico Oil Conservation Commission P. O. Box 2088 Santa Fe, New Mexico 87501


Re: Sage Energy Company Pennzoil State "8" No. 1, Unit M, Section 8, T-19S, R-24-E, Eddy County, New Mexico

Dear Sir:

We have been duly notified on the intent of Sage Energy Company to drill the captioned well. We have no objection to this well's location as set forth in the New Mexico Oil Conservation Commission Forms C-101 and C-102 dated November 19-1984.

How

WAIVER



Mr. Joe D. Ramey New Mexico Oil Conservation Commission P. O. Box 2088 Santa Fe, New Mexico 87501

Re: Sage Energy Company Pennzoil State "8" No. 1, Unit M, Section 8, T-19S, R-24-E, Eddy County, New Mexico

Dear Sir:

We have been duly notified on the intent of Sage Energy Company to drill the captioned well. We have no objection to this well's location as set forth in the New Mexico Oil Conservation Commission Forms C-101 and C-102 dated November 19-1984.

Paul & Bruce 11-27-84 Por PENNZOIL COMPANY