MERIDIAN OIL

OIL CONSERVATION DIVISION RECEIVED

'91 AUG 22 AUT 9 20

August 17, 1991

State of New Mexico Energy, Minerals and Natural Resource Dept. P. O. Box 2088 Santa Fe, New Mexico 87504

Attn: Mr. William J. Lemay

Director

RE: APPLICATION FOR AN UNORTHODOX LOCATION

C. W. Shepard Federal No. 8 C, 1100' FNL & 1980' FWL Sec. 5, T-26-S, R-37-E Rhodes Yates-Seven Rivers Pool

Lea County, New Mexico

LC-030177B

Dear Mr. Lemay:

Meridian is seeking administrative approval for an unorthodox location for the captioned well. Due to topography conditions, this location cannot be moved to any other direction as there are pipleines all around.

Doyle Hartman is the only offset operator to the north and northeast corner of the proration unit. Meridian offsets well all the way around. Mr Hartman has been notified by certified return receipt mail on 8-19-91.

Enclosed is plat showing location of this well. Should you require additional information, please contact me at A/C 915-686-5767.

Sincerely,

Maria L. Perez Production Asst.

CC: Well File
S. J. Van Howe
D. D. McBee
Land (2)
OCD-Hobbs
Hobbs Field Office
Jt. Interest
Resv. Engr.
Prod. Engr.
Reading File
BLM- Carlsbad

Submit to Appropriate District Office State Lease - 4 copies Fee Lease - 3 copies

State of New Mexico Energy, Minerals and Natural Resources Department

Perm C-102 Revised 1-1-29

<u>DISTRICT I</u> P.O. Box 1980, Hobbs, NM 88240

OIL CONSERVATION DIVISION P.O. Box 2088

Santa Fe, New Mexico 87504-2088

UNORTHOX LOCATION

DISTRICT III
1000 Rio Brazos Rd., Aziec, NM 87410

DISTRICT II
P.O. Drawer DD, Artesia, NM 88210

WELL LOCATION AND ACREAGE DEDICATION PLAT

	All Distances must be from the outer boundaries of the section														
Operator	Merio	lian	011	Inc.				Lease		Shèna	rd Fed	deral	,	Weil No.	8
Unit Letter	C	ection	5	To	wzabip	26	South	Rang					County	Lea	
			_	L_		20	South	<u> </u>		ast		NM	PM.		
Actual Footag	-			N 7			١		198	20			om the Wes		
I 100 Ground level 1		eet from	1 the Produ	No cing For	rth		line and	Pool	190	<u> </u>		leet IT	om the Wes	Dedicated A	creege:
2972	2.6			Yate					Rhode	s Yate	es-Sev	en R	ivers	160	Acres
2.1 Up in u	if more the initization in the i	nam one nam one na, force- l'es "no" lis neccessi	lease is described in the country.	dedicated different etc.? No ners and	l to the owner tract de	well, ship is If an escript	swer is "yes" ty ions which have	identif well, l pe of co	y the own nave the in machidation y been con	terest of a	reof (both all owners	as to we been con	nsolidated by co	ad royalty). ommunitization,	
							est, has been ap					i, unitza	пов, тогово-рос	ornst win	E)
	ovle		man_ 2974	1.5	- 29	978.3	D.		Hartı				I here contained he best of my low Signature Printed Name	trein in true and owledge and beli	the information complete to the
Werigia			2917	, Ca	ત્યું	, , , , , , , , , , , , , , , , , , ,							Produc Company Meridia Date 8-17-9	tion Asst an Oil In	с.
Me	eridia	an					Мє	erid	ian			·	on this plot actual surve supervison, correct to belief. Date Survey	was platted from the said that the said that the said the bast of my	til location shown om field notes of ne or under my ame is true and p knowledge and
Wer1dlan						,							Signature & Professional	Seal of	A PAGE
0 330 66	69 99	132	165	1900	2310	26	46 200	0	1500	1000	500	•		WAN WEY	

MERIDIAN OIL INC. C. W. SHEPARD FEDERAL NO. 8 C, Sec. 5, T-26-S, R-37-E Lea County, New Mexico

OFFSET OPERATOR

Doyle Hartman Attn: Patrick Worrell P. O. Box 10426 Midland, Texas 79702 All Scoun- 662



STATE OF NEW MEXICO

ENERGY. MINERALS AND NATURAL RESOURCES DEPARTMENT

OIL CONSERVATION DIVISION HOBBS DISTRICT OFFICE

BRUCE KING GOVERNOR

August 2, 1991

POST OFFICE BOX 1980 HOBBS, NEW MEXICO 88241-1980 (505) 393-6161

Meridian Oil Inc. P.O. Box 51810 Midland, TX 79710-1810

Attn: Connie L. Malik

Re:

C. W. Shepard Federal #8 (1100/N & 1980/W)

Unit C, Sec. 5, T26S, R37E

Gentlemen:

This will confirm your conversation with Evelyn Downs of this office regarding the above-referenced well. As she indicated the <u>location is</u> unorthodox for a 160-ac Rhodes Yates-SR Gas Pool location due to the fact that it is too close to the quarter/quarter section line. Our general gas spacing rules for 160 acre pools require that the well be no nearer than 330 feet to a quarter quarter line.

You may make application for approval of a non-standard location or you may move the well to a standard location for this pool. The well cannot be produced if drilled at the 110/N & 1980/W location until an order has been issued authorizing this location.

Also, you have a Shepherd "B" #4 in the Rhodes Yates-SR Gas pool in this same section and with the same lease number. You have permitted this well as the C.W. Shepard Federal #8. If this is the same lease could we get you to change the name of one so they will both be the same.

Very truly yours,

OIL CONSERVATION DIVISION

Jerry Sexton

Supervisor, District I

MERIDIAN OIL

AUG 7 1991

MIDLAND, TEXAS ENVIRONMENTAL/REGULATORY

ed

-MLP - Will trile

ORIGINAL TO OCC SANTA FE F..FLOWING
ONE COPY TO OCC DIST. OFFICE P..PUMPING
ONE COPY TO TRANSPORTER(S) G..GAS LIFT
S..SHUT IN
S..SHUT IN
T..TEMP ABAND.
I..INECTION
D..DISCONTINUED MERIDIAN OIL INC DISTRIBUTION سر سر 4 M 23 26S 30E F LEASE TOTAL J 5 26S 37E F LEASE TOTAL ೧≍ H 16 17 28 STATE A / B-1498-4 16 26S 37E P LEASE TOTAL SHUGART MORROW NORTH ROSS DRAW WOLFCAMP (GAS) RHODES YATES SEVEN RIVERS (GAS NORTH SHUGART FEDERAL / NMLC029393C 185 31E F 185 33E S STATUS CODE 801 CHERRY STREET X. USED OFF LEASE
D. USED FOR DRILLING
G.GAS LIFT
L. LOST (MCF ESTIMATED)
E. EXPLANATION ATTACHED
R. REPRESSURING OR
PRESSURE MAINTENANCE 34 V..VENTED U..USED ON LEASE "OTHER" GAS DISPOSITION |-----|DISPOSITION OF GAS||----DISPOSITION OF OIL--GAS ||----|DISPOSITION OF OIL--GAS ||----|DISPOSITION OF OIL--PROD ||DAYS|| PORTER GAS D||HAND TRANS- PORT-OIL D
MCF ||PROD ||SOLD PORTER E|| BEG PORTER ER GIHER E $\frac{1836}{1836}$ 3799 3799 1487 1487 8224 FORT WORTH, TEXAS 76102 444 30 30 30 30 30 1487 1836 EPG 3799 371 C...CIRCULATING DIL
L..LOST
S...SEDIMENTATION (BS&W)
E...EXPLANATION ATTACHED "OTHER" OIL DISPOSITION EPG EPG E₽G 73 U 105 38 38 FOR MONTH JUN, 1991 I HEREBY CERTIFY THAT THE INFORMATION GIVEN IS TRUE AND COMPLETE TO THE BEST OF MY KNOWLEDGE. SIGNATURE_ EXTERNAL REPORTING NAME CAROLYN TAYLOR $\begin{array}{c} 139 \\ 139 \end{array}$ 38 38

C

PHONE (817) 347-2206

7// =

OIL CONSERVATION DIVISION OF NEW MEXICO, DEPARTMENT OF ENERGY AND MINERALS ** GAS SECTION **

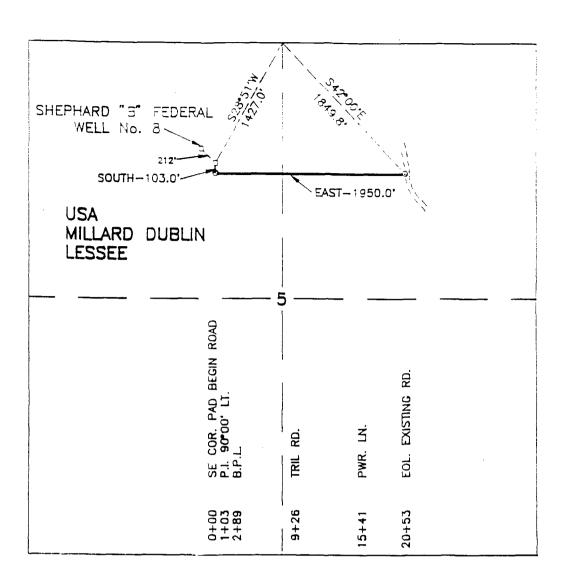
OPERATORS MONTHLY REPORT

RUN DATE: 07/24/91

FORM C-115-EMP REVISED 1-1-89

PAGE 23 SECTION 5, TOWNSHIP 26 SOUTH, RANGE 37 EAST, N.M.P.M.,
LEA COUNTY

NEW MEXICO



LEGAL DESCRIPTION

A STRIP OF LAND 50.0 FEET WIDE, AND 2053.0 FEET OR 0.39 MILES IN LENGTH, BEING 25.0 FEET RIGHT AND 25.0 FEET LEFT OF THE ABOVE PLATTED SURVEY OF CENTERLINE.

NOTE: THIS ROAD CONNECTS AN EXISTING ROAD TO THE MERIDIAN OIL, SHEPHARD "B" FED., WELL No. 8.



BASIS OF BEARING
USGLO SURVEY PLAT:
NORTH LN.
SEC. 5, T265, R37E

I HEREBY CERTIFY THAT THIS PLAT WAS PREPARED FROM FIELD NOTES OF AN ACTUAL SURVEY AND MEETS OR EXCEEDS ALL REQUIREMENTS FOR LAND SURVEYS AS SPECIFIED BY THIS STATE.

SHEPHARD "B" FEDERAL #8 ROAD

MERIDIAN OIL

A PROPOSED ROAD CROSSING FEDERAL LAND IN SECTION 5, TOWNSHIP 26 SOUTH, RANGE 37 EAST, N.M.P.M., LEA COUNTY, NEW MEXICO.

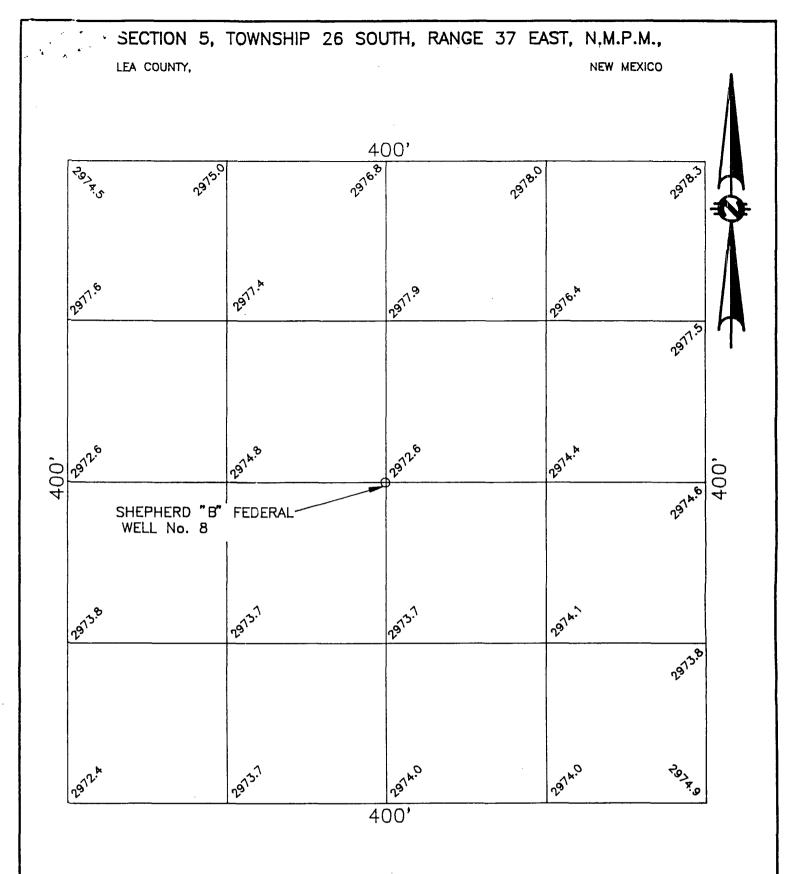
JOHN W. WEST ENGINEERING COMPANY
CONSULTING ENGINEERS & SURVEYORS - HOBBS, NEW MEXICO

Survey Date: 5\17\91	Drawn By: PRESLEY
Approved By:	Sheet 1 of 1 Sheets
Project Number: 95-05-031	File Name: MORDSBF8
Date: 5/21/91 Diek: III	-14 Scale: 1"=1000"


JOHN W. WEST, N.M. P.E. & P.S. No. 676
TEXAS P.L.S. No. 1138
GARY L. JONES N.M. P.S. No. 7977

GARY G. EIDSON TEXAS P.L.S.

No. 4735



I HEREBY CERTIFY THAT THIS PLAT WAS PREPARED FROM FIELD NOTES OF AN ACTUAL SURVEY AND MEETS OR EXCEEDS ALL REQUIREMENTS FOR LAND SURVEYS AS SPECIFIED BY THIS STATE.



SHEPHERD "B" FEDERAL # 8 GRID

MERIDIAN OIL

100' GRID AROUND SHEPHERD "B" FEREDAL,#8
LOCATED 1100 FEET FROM NORTH LINE AND
1980 FEET FROM WEST LINE, SECTION 5,
TOWNSHIP 26 SOUTH, RANGE 37 EAST,
N.M.P.M., LEA COUNTY, NEW MEXICO.

JOHN W. WEST ENGINEERING COMPANY
CONSULTING ENGINEERS & SURVEYORS — HORRS NEW MEXICO

CONSULTING ENGIN	EERS & SUF	WEIGHS -	HORRS'	NEW	MEXICO		
Survey Date: 7/3/	91	Drawn By:	PRESL	ΕY			
Approved By: GE		Sheet 1	of	1	Sheets		
Project Number: 91-07-044 File Name: MOGRSBF8							
Date: 7/24/91	Disk: JLP-	-24 S	cale: 1	-60'			



BRUCE KING

GOVERNOR

STATE OF NEW MEXICO

OIL CONSERVATION DIVISION

ENERGY, MINERALS AND NATURAL RESOURCES DEPARTMENT

OIL CONSERVATION DIVISION HOBBS DISTRICT OFFICE

'91 AUG 23 AM 9 07


8-21-91

POST OFFICE BOX 1980 HOBBS, NEW MEXICO 88241-1980 (505) 393-6161

ΩTI	CONSERVATION DIVISION				•
	. BOX 2088			•	
	A FE, NEW MEXICO 87501				·
RE:	Proposed: MC DHC NSL NSP SWD WFX PMX				
I ha	lemen: ve examined the applications of the production of the produ			#8-C 5	5-265-376
Oper		Lease & Well No.	Unit S-T-F	8-6,5	, <u>- 1</u> 65~ 378
and i	my recommendations are a	is follows:			
	OK.	· · · · · · · · · · · · · · · · · · ·			
			· · · · · · · · · · · · · · · · · · ·		
					_
Your	s very truly				

Jerry Sexton

Supervisor, District 1



(

Description: All Secs. 2 thru 33; 1/2 Sec. 34, (R-520,8-12-54).
- NE/4 Sec. 34, (R-1525,11-1-58).

Extension: Vertical Limits comprise the Tansible and States formations in Lots 2,344, and S/2 NW, SW/NEX 1/2 Sec 4. all Sec 5 \$6; \(\frac{7}{2} \tau \frac{NW}{4} \) Sec 17 \(\frac{8}{2} \) Sec 17 \(\frac{1}{2} \) (R-4929, 12-3-74)