



## OIL CONSERVATION DIVISION RECEIVED

191 00で 3 A内 8 53 Amoco Production Company

Amoco Building 1670 Broadway

Post Office Box 800 Denver, Colorado 80201 303-830-4040

Southern Rockies U.S. Business Unit

October 1, 1991

Mr. William J. LeMay New Mexico Oil Conservation Division P. O. Box 2088 Santa Fe, New Mexico 87504

File: CAW-308-986.511

Application for Unorthodox Location
Omler Well No. 7
1650' FSL, 1650' FEL, Section 26-T28N-R10W
Basin Fruitland Coal Pool
San Juan County, New Mexico

Amoco Production Company hereby requests administrative approval for an unorthodox well location in the Basin Fruitland Coal Pool. Amoco plans to recomplete the existing Omler Well No. 7 from the Pictured Cliffs formation to the Fruitland Coal formation. This well is currently uneconomic and would be abandoned if not utilized for recompletion. The location of the well is 1650' FSL and 1650' FEL of Section 26-T28N-R10W. Although this location is orthodox for the Fulcher Kutz Pictured Cliffs pool, it is unorthodox in the Basin Fruitland Coal Pool due to the required NE-SW pattern. All existing wells in the orthodox location are currently economic producers and are not candidates for recompletion.

A copy of this application will be submitted to the offset operators by certified mail with a request that they furnish your Santa Fe office with a Waiver of Objection, and return one copy to this office. Attached is a plat showing the location of the well and offset operators and a copy of the Well Completion Report for the original completion.

Sincerely,

Whawleus

J. W. Hawkins

Attachment

## Waiver

						Amoco's
application for an unorth 7 as proposed above.	odox well	l locatio	n for	the	Omler	Well No.
By:			Date:			

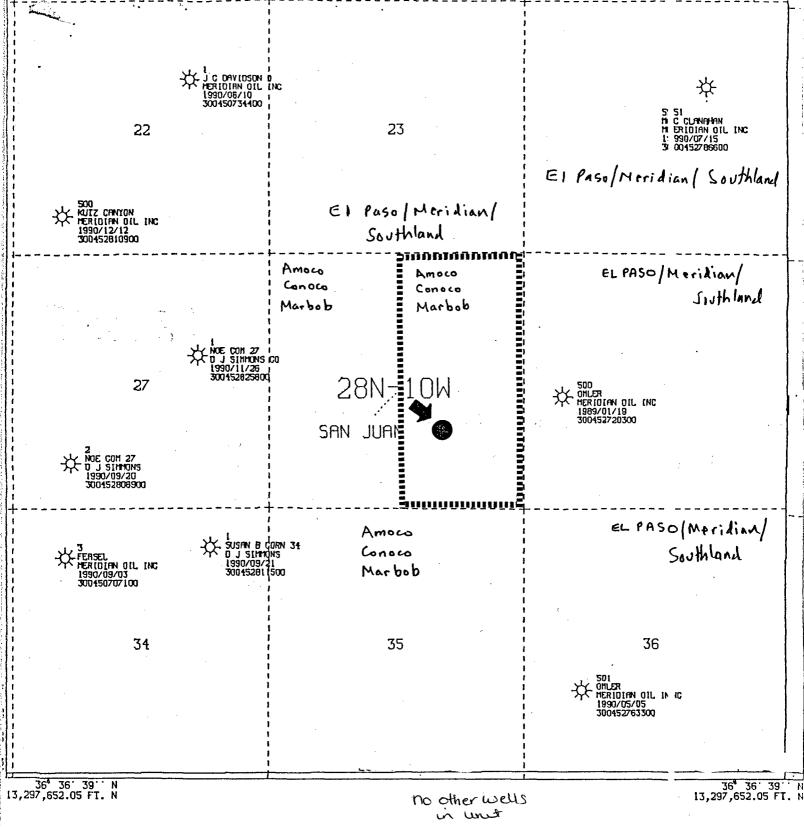
William J. LeMay October 1, 1991 Page 2

cc: Tom Lapinski
Greg Grotske
Mike Cuba
Cindy Burton
Offset Operators:

Conoco Inc. 3817 Northwest Expressway Oklahoma City, OK 73112-1400 Attn: Jerry Hardin

El Paso Natural Gas, Southland Royalty Company and Meridian Oil Inc. c/o Meridian Oil Inc. P. O. Box 4289 Farmington, NM 87499-4289 Attn: Kent Beers

Marbob Energy Corporation P. O. Drawer 217 Artesia, NM 88210 Attn: Raye Miller

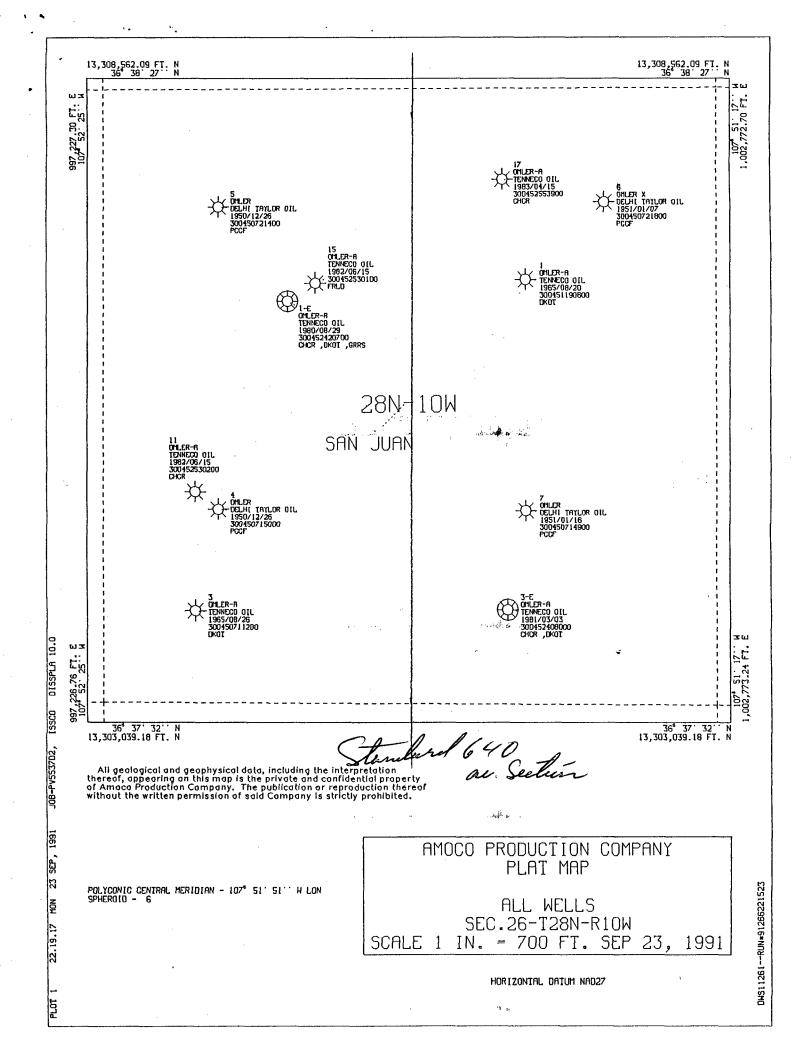


All geological and geophysical data, including the interpretation thereof, appearing on this map is the private and confidential property of Amaca Production Campany. The publication or reproduction thereof without the written permission of said Campany is strictly prohibited.

AMOCO PRODUCTION COMPANY
PLAT MAP

OMLER 7 1650 FSL 1650 FEL SEC.26- T28N-R10W

POLYCONIC CENTRAL MERIDIAN - 107° 51' 50' H LON SPHERQID - 6



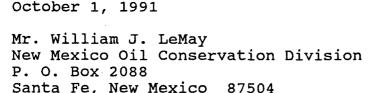


OIL CONSERVATION DIVISION RECEIVED

'91 NOW 12 AM 9 03

## **Amoco Production Company**

Southern Rockies U.S. Business Unit Amoco Building 1670 Broadway Post Office Box 800 Denver, Colorado 80201 303-830-4040



File: CAW-308-986.511

Application for Unorthodox Location Omler Well No. 7 1650' FSL, 1650' FEL, Section 26-T28N-R10W Basin Fruitland Coal Pool San Juan County, New Mexico



Amoco Production Company hereby requests administrative approval for an unorthodox well location in the Basin Fruitland Coal Pool. Amoco plans to recomplete the existing Omler Well No. 7 from the Pictured Cliffs formation to the Fruitland Coal formation. This well is currently uneconomic and would be abandoned if not utilized for recompletion. The location of the well is 1650' FSL and 1650' FEL of Section 26-T28N-R10W. Although this location is orthodox for the Fulcher Kutz Pictured Cliffs pool, it is unorthodox in the Basin Fruitland Coal Pool due to the required NE-SW pattern. All existing wells in the orthodox location are currently economic producers and are not candidates for recompletion.

A copy of this application will be submitted to the offset operators by certified mail with a request that they furnish your Santa Fe office with a Waiver of Objection, and return one copy to this office. Attached is a plat showing the location of the well and offset operators and a copy of the Well Completion Report for the original completion.

Sincerely,

AU Hawkins

J. W. Hawkins

Attachment

Waiver										
Meridian Oil Inc	hereby	waives	objection	to	Amoco's					
application for an unorth	odox well	locatio	n for the	Omler	Well No.					
7 as proposed above		•			and the second					
By: My & Seeles		•	Date: The	5.1	1991					

OCT 07 1991

Amoco Building 1670 Broadway

Post Office Box 800 Denver, Colorado 80201 303-830-4040

Amoco Production Company
Southern Rockies U.S. Business Unit



October 1, 1991

Mr. William J. LeMay New Mexico Oil Conservation Division P. O. Box 2088 Santa Fe, New Mexico 87504

File: CAW-308-986.511

Application for Unorthodox Location
Omler Well No. 7
1650' FSL, 1650' FEL, Section 26-T28N-R10W
Basin Fruitland Coal Pool
San Juan County, New Mexico

Amoco Production Company hereby requests administrative approval for an unorthodox well location in the Basin Fruitland Coal Pool. Amoco plans to recomplete the existing Omler Well No. 7 from the Pictured Cliffs formation to the Fruitland Coal formation. This well is currently uneconomic and would be abandoned if not utilized for recompletion. The location of the well is 1650' FSL and 1650' FEL of Section 26-T28N-R10W. Although this location is orthodox for the Fulcher Kutz Pictured Cliffs pool, it is unorthodox in the Basin Fruitland Coal Pool due to the required NE-SW pattern. All existing wells in the orthodox location are currently economic producers and are not candidates for recompletion.

A copy of this application will be submitted to the offset operators by certified mail with a request that they furnish your Santa Fe office with a Waiver of Objection, and return one copy to this office. Attached is a plat showing the location of the Well and offset operators and a copy of the Well Completion Report for the original completion.

Sincerely,

Whawkins

J. W. Hawkins

Attachment

Waiver

Marbob Energy Corporation hereby waives objection to Amoco's application for an unorthodox well location for the Omler Well No. 7 as proposed above.

By: Ray Milles Attorney.in.fact Date: 11/14/91