Unocal North American
Oil & Gas Division
Unocal Corporation
3300 North Butler Averide. CONSERV - MN DIVISION
Suite 200
Farmington, New Mexico 87401
Telephone (505) 326-7600
Fax: (505) 326-6145
92 SEP 30 PM 8 49



September 29, 1992

Farmington District

New Mexico Oil Conservation Division P.O. Box 2088 Santa Fe, New Mexico 87504-2088

Attn: Mr. Michael Stogner

Dear Mr. Stogner:

Union Oil Company of California (UNOCAL) requests permission for a nonstandard location for our Rincon Unit No. 130E well, located 2040' FSL, 2060' FEL, Section 32, T27N, R6W, Rio Arriba County, New Mexico.

This well is a proposed dual South Blanco Tocito Extension/Basin Dakota well. In order to place this well within the narrow South Blanco Tocito drilling window (shown on Attachment A), this well was staked 210' west of the orthodox Basin Dakota window. This places the well deeper within the Rincon Unit and further from offset leases.

The dedicated spacing unit is shown on Attachment B. The offset lease owner, Caulkins Oil Company, has waived any objection to this nonstandard location. This letter of waiver is also attached.

If you have any questions, please contact Dana Delventhal at (505)326-7600. Thank you for your help in this matter.

Sincerely,

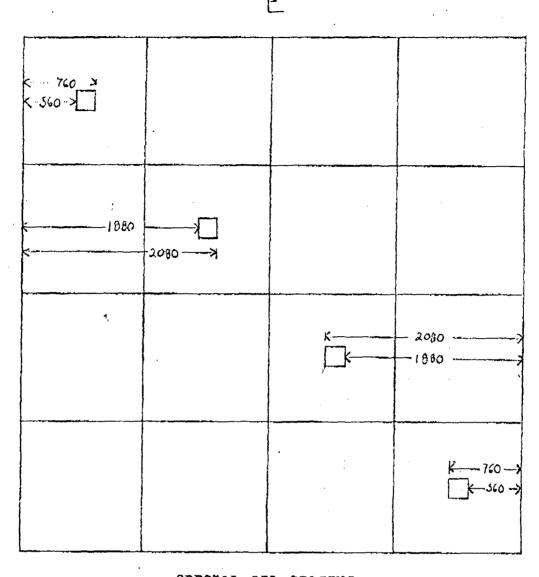
Union Oil Company of California dba UNOCAL

William L. Irwin

District Petroleum Engineer

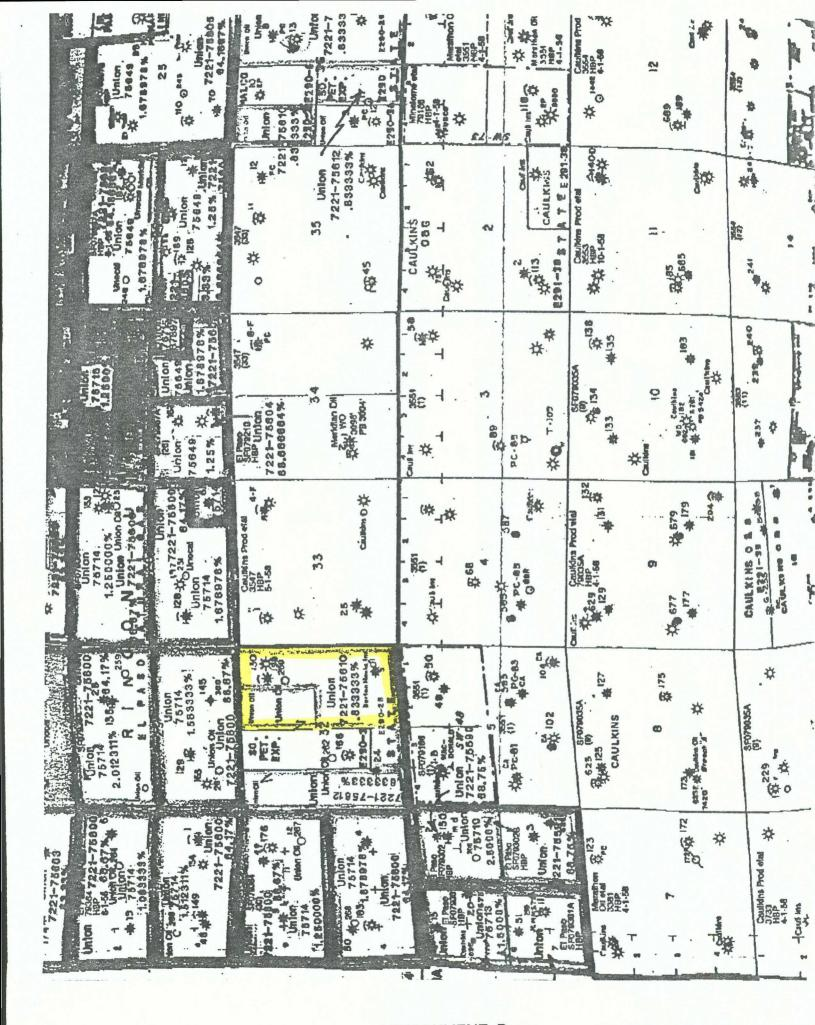
Attachments

WLI/DLD/df



SPECIAL OIL SPACING

Each well drilled into the South Blanco Tocito pool shall be located in the center of the NW/4 or SE/4 of a governmental 1/4 section, with a tolerance of 100' in any direction to avoid surface obstructions.



Unocal North American
Oil & Gas Division
Unocal Corporation
3300 North Butler Avenue
Suite 200
Farmington, New Mexico 87401
Telephone (505) 326-7600
Fax: (505) 326-6145



CERTIFIED - RETURN RECEIPT REQUESTED P 671-272 458

Farmington District

September 14, 1992

Caulkins Oil Company 310 North First Bloomfield, NM 87413

Attn: Mr. Charles Verquer

Dear Mr. Verquer:

Union Oil Company of California (UNOCAL) has staked the Rincon Unit No. 130E, a dual Basin Dakota and South Blanco Tocito well in the SE/4 of Section 32, T27N, R6W, Rio Arriba County, New Mexico. In order to place this well within the narrow South Blanco Tocito drilling window, this well will be at an unorthodox location for the Basin Dakota pool. The location will be 210 feet west of the Dakota drilling window, which places it further from your leases.

I have included a copy of the C-102 for your review. If you have no objection to this unorthodox location, please sign and return the enclosed copy of this letter at your earliest convenience. We appreciate your help in this matter.

Sincerely,

Union Oil Company of California dba UNOCAL

Dana Delventhal Petroleum Engineer

bjt1

Waive Objection:

Caulkins Oil Company

Form C-103 Revised 1-1-89

to Appropriate District Office

DISTRICT I P.O. Box 1980, Hobbs, NM 88240

State of New Mexico Energy, Minerals and Natural Resources	Department
OIL CONSERVATION DI	VISION WELL API NO.

DISTRICT II Come To Nov. Mo.					
DISTRICT II P.O. Drawer DD, Artesia, NM 88210 Santa Fe, New Mes	aco 87304-2088	5. Indicate Type of Lease STATE FEE FEE			
DISTRICT III 1000 Rio Brazos Rd., Aztec, NM 87410		6. State Oil & Gas Lease No.			
		E 290-2B			
SUNDRY NOTICES AND REPORTS ON COMMENTS OF THE PORTS OF THE POPULATION OF THE POPULATION OF THE PROPOSALS TO BE SUCH PROPOSALS. (FORM C-101) FOR SUCH PROPOSALS.	EPÊN OH PLUG BACK TO A). Lease Name or Unit Agreement Name			
1. Type of Well:					
WELL X OTHER	DIL CON. DIV.	Rincon Unit			
2. Name of Operator Union Oil Company of California	DIST. 3	8. Well No. 130 E			
3. Address of Operator		9. Pool name or Wildcat			
3300 N. Butler Ste 200, Farming	ton, NM 87401	Rasin Dakota/ S. Rlanco Tocito			
4. Well Location Unit Letter J: 2040 Feet From The South	Line and2060	Feet From The East Line			
Section 32 Township 27N	Pance 6W	MPM Rio Arriba County			
Section 10 Section (Show w/	sether DF, RKB, RT, GR, etc.)				
//////////////////////////////////////	Typo corr. duis 66	27'			
11. Check Appropriate Box to Indic	ate Nature of Notice, Re	port, or Other Data			
NOTICE OF INTENTION TO:	SUBS	SEQUENT REPORT OF:			
PERFORM REMEDIAL WORK PLUG AND ABANDON	REMEDIAL WORK	ALTERING CASING			
TEMPORARILY ABANDON CHANGE PLANS	COMMENCE DRILLING	OPNS. PLUG AND ABANDONMENT			
PULL OR ALTER CASING	CASING TEST AND CE	MENT JOB			
OTHER: Add a zone, move location	X OTHER:				
12. Describe Proposed or Completed Operations (Clearly state all pertinent dete	nils, and give pertinent dates, includ	ing estimated date of starting any proposed			
work) SEE RULE 1103.					
Union Oil Company of California Pool to the proposed completion					
pool rules for the South Blanco					
the above referenced location.		·			
depth has been changed as follow					
Size Depth set	Cement volumes	Estimated top			
beptil set	dement volumes	istimated top			
8 5/8 450'					
	Class B				
		•			
I hereby certify that the information above is true and complete to the best of my knowled					
SIGNATURE Hold - Gant	_ mueAgent	DATE 9/4/92			
TYPE OR PRINT NAME Robert C. Frank		TELEPHONE NO. 326—7600			
(This apace for State Use)					
C-120		SEP 08 1992			
APPROVED BY CIMIN DISSEL	TREPUTY OIL & GAS INSP	ECTUR, DIST. #3 DATE			

CONDITIONS OF APPROVAL, IF ANY:

Hold C-104 for Asketa NSC

Submit to Appropriate District Office Sule Lesse - 4 copies For Lasse - 3 copies

State of New Mexico Energy, Minerals and Natural Resources Department

Form C-102 Revised 1-1-89

OIL CONSERVATION DIVISION

P.O. Box 2088 Santa Fe. New Mexico 87504-2088

DISTRICT II P.O. Drawer DD, Arlesia, NM \$8210

0 330 660 990

1320

1650

1980 2310

2000

1500

1000

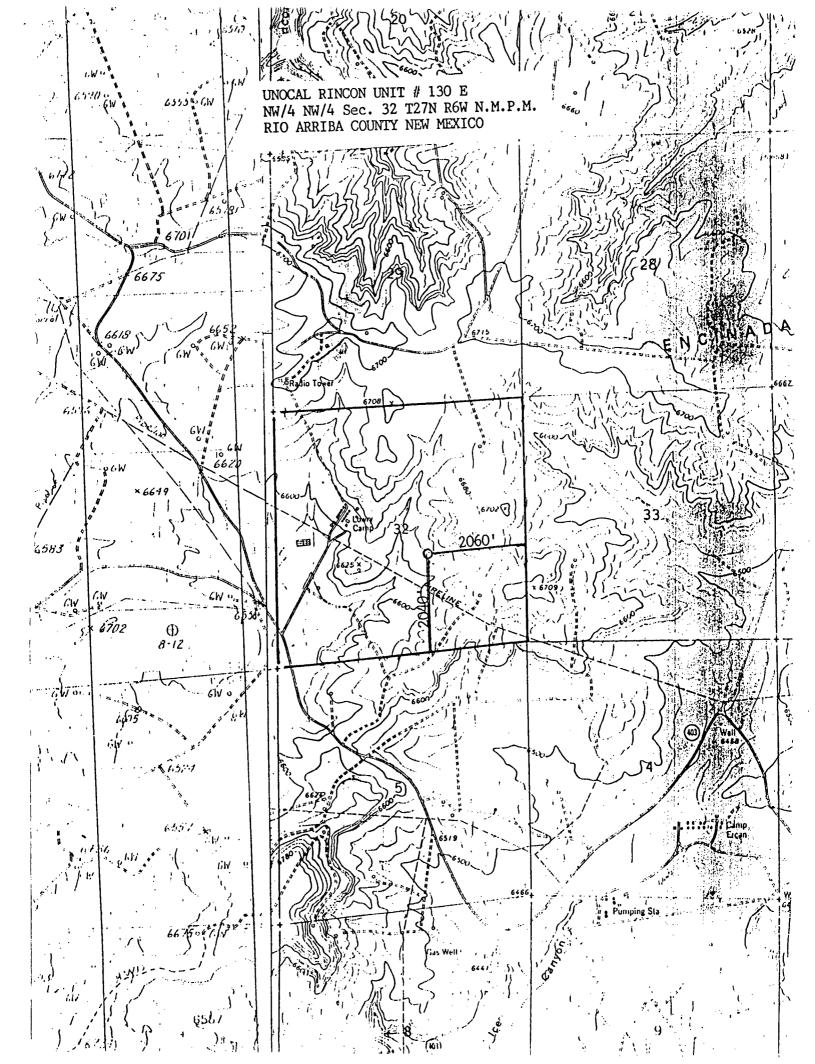
500

DISTRICT I P.O. Box 1980, Hobbs, NM 88240

WELL LOCATION AND ACREAGE DEDICATION PLAT

1000 Rio Brazos Rd., Aziec, NM 87410 All Distances must be from the outer boundaries of the section Lease Well No. Operator 130 E RINCON UNIT Township Range County Unit Letter RIO ARRIBA TALL! 27N 6W Actual Footage Location of Well: 2040 feet from the SOUTH und level Elev. Producing Formation 2060 feet from the EAST Dedicated Acreage: W/2SE/4 F/2 312.55 Acres /8.14 line Ground level Elev. Dakota/Tocito Basin/South Blanco 5627 6427 1. Outline the acreage dedicated to the subject well by colored peocil or hachure marks on the plat below. 2. If more than one lease is dedicated to the well, outline each and identify the ownership thereof (both as to working interest and royalty). 3. If more than one lease of different ownership is dedicated to the well, have the interest of all owners been consolidated by communitization, unitization, force-pooling, etc.? Unitization X Yos □ № If answer is "yes" type of consolidation If saswer is "80" list the owners and tract descriptions which have actually been consolidated. (Use reverse side of this form if necessary. No allowable will be assigned to the well until all interests have been consolidated (by communitization, unitization, forced-pooling, or otherwise) or until a non-standard unit, eliminating such interest, has been approved by the Division. 5 80 5 59 W **OPERATOR CERTIFICATION** 26 HI. 65 I hereby certify that the information contained herein in true and complete to the Dakota best of my knowledge and belief. UNCEL Runconno#130 Basin Dalista Printed Name 159. Robert C. Frank Position Agent Company Union Oil Company of California September 4, 1992 SURVEYOR CERTIFICATION CON. D Tocito I hereby certify that the well location shown on this plat was plotted from field notes of actual surveys made by me or under my 2060. supervison, and that the same is true and correct to the best of my knowledge and Date Surveyed .: Certificate No. OFESSIONAL LAS

9672



RECLIVED

STATE OF NEW MEXICO

ENERGY MINERALS and NATURAL RESOURCES DEPARTMENT

OIL CONSERVATION DIVISION AZTEC DISTRICT OFFICE

'92 OCT 28 AM 9 16

1000 RIO BRAZOS ROAD AZTEC, NEW MEXICO 87410 (505) 334-6178

Date: 10-23-	92	att	n: M.	Ttogner
Oil Conservation D P.O. Box 2088 Santa Fe, NM 8750				
RE: Proposed MC		Propos Propos	ed DHC ed SWD ed PMX ed DD	
Gentlemen:				
I have examined th	ne application	received on	9-20-	-52
for the MACO	PERATOR	Mus con LEAS	E & WELL	#130E
UL-S-T-R Approux	-6cv and	my recommenda	tions are	as follows:
1//				
		N-90-1-1-1-1-1-1-1-1-1-1-1-1-1-1-1-1-1-1-		
Yours truly,				
Sui A) Josef			