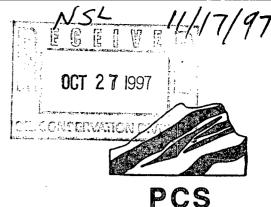
# PEAK

#### **CONSULTING SERVICES**

P.O. BOX 636 HOBBS, NEW MEXICO 88240 OFFICE (505) 392-1915 ENVIRONMENTAL, GEOLOGICAL & REGULATORY SPECIALISTS



October 23, 1997

William J. LeMay, Director
Oil Conservation Division
New Mexico Department of Energy
Minerals and Resources
2040 South Pacheco
Santa Fe, New Mexico 87504

Re: Application of Me-Tex Oil & Gas, Inc. for Non Standard location, Lea County, New Mexico

Dear Mr. LeMay:

Me-Tex Oil & Gas, Inc. respectfully requests administrative approval for a non standard location for the J. Cooper No. 2 well, a 7200 Approval for a located 1450 FNL & 1867 FEL in Section 3, Township 20 South, Range 37 East, NMPM, Lea County, New Mexico.

Surface developments in unit G are such that locating the well at a standard location is not possible. Please see detail on survey plat. The location was chosen to minimize contact with C & C Landfarm operations. The Landfarm covers almost all the surface in unit G. The Landfarm operator, Mr. Jimmie Cooper, has been contacted, and does not oppose the location of the well.

Me-Tex Oil & Gas, Inc. is the operator of the W/2 NE/4 of section 3. The ownership in the W/2 NE/4 is common. Approval of this non standard location will prevent waste by allowing the opportunity to produce hydrocarbons from this location that otherwise may not be produced if the well is not drilled.

hungs lath,

11-5-97

Incation, for the

11872

4D-ave P.U.

80-are

/ease

Enclosed in triplicate is Form C-102, plus a detail survey plat. If you have any questions concerning this application, please do not hesitate to contact me.

Very truly yours,

Michael L. Pierce

Peak Consulting Services

Enc.

cc: NMOCD Hobbs

FISTRICT I P.O. Box 1980, Hobbs, NM 88241-1980 State of New Mexico

Energy, Minerals and Natural Resources Department

Form C-102 Revised February 10, 1994 Submit to Appropriate District Office State Lease - 4 Copies Fee Lease - 3 Copies

Certification JOHN W 855 ROSON ROVALON EDSON

676 3239 12641

DISTRICT II P.O. Drawer DD, Artesia, NM 88211-0719

DISTRICT III 1000 Rio Brazos Rd., Aztec, NM 87410

### OIL CONSERVATION DIVISION

P.O. Box 2088
Santa Fe New Mexico 87

DISTRICT IV .o. box 2068, SANT	a FR. N.M. 67	504-2088		Santa F	e, New Mexic	o 87504-2088		□ AMENDED	REPORT		
			WELL LO	CATION	AND ACREA	GE DEDICATI	ON PLAT				
API	Number		-	Pool Code							
Property	Code		<u> </u>			Well Number					
OGRID N	o.	***		ME-TE		Elevation 3561					
	•				Surface Loca	ation					
UL or lot No.	Section 3	Township 20 S	Range 37 E	Lot Idn	Feet from the 1450	North/South line NORTH	Feet from the 1867	East/West line EAST	County LEA		
			Bottom	Hole Loc	eation If Diffe	rent From Sur	face				
UL or lot No.	Section	Township	Range	Lot Idn	Feet from the	North/South line	Feet from the	East/West line	County		
Dedicated Acres   Joint or Infill   Consolidation Code   Order No.											
NO ALLO	WABLE W					NTIL ALL INTER APPROVED BY		EEN CONSOLIDA	TED		
					1450'	1867'	Signature  Mic HAE Printed Nam Ac 2 m- Title  SURVEYO		Tormation the to the		
					Stools4	Driveard	on this plat we actual surveys	as plotted from field made by me or d that the same is e best of my belief DBER 8, 1997  diminishing Starter of Manager of Mexicon Mexicon from field manager of field	notes of under my true and		

DIST VICT I ... P.O. Box 1980, Hobbs, NM 88241-1980

State of New Mexico

Energy, Minerals and Natural Resources Department

Form C-102
Revised February 10, 1994
Submit to Appropriate District Office
State Lease - 4 Copies
Fee Lease - 3 Copies

DISTRICT II P.O. Drawer DD. Artesia, NM 88211-0719

DISTRICT III 1000 Rio Brazos Rd., Aztec, NM 87410

DISTRICT IV
P.O. BOX 2088, SANTA FE, N.M. 87504-2088

### OIL CONSERVATION DIVISION

P.O. Box 2088

Santa Fe, New Mexico 87504-2088

☐ AMENDED REPORT

### WELL LOCATION AND ACREAGE DEDICATION PLAT

API Number	Pool Code	Pool Name
Property Code	Property Name  J. COOPER	Well Number 2
OGRID No.	Operator Name ME-TEX OIL & GAS	, INC. Elevation 3561

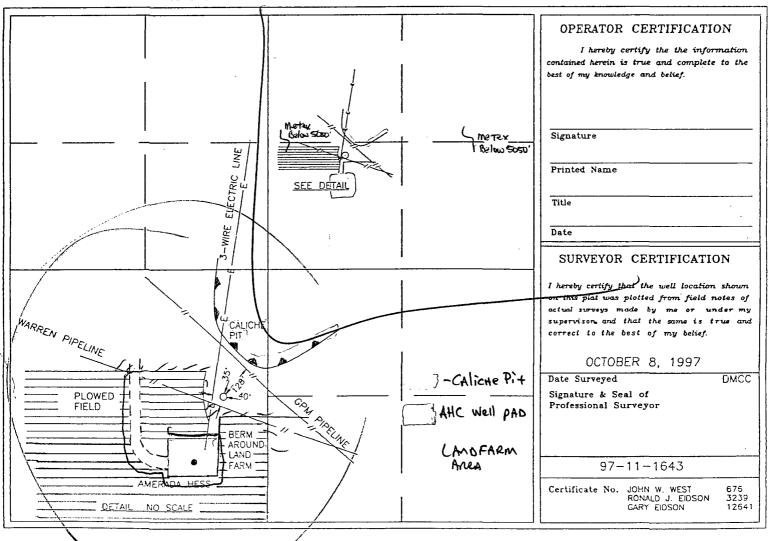
#### Surface Location

UL or lot No.	Section	Township	Range	Lot Idn	Feet from the	North/South line	Feet from the	East/West line	County
G	3	20 S	37 E		1450	NORTH	1867	EAST	LEA

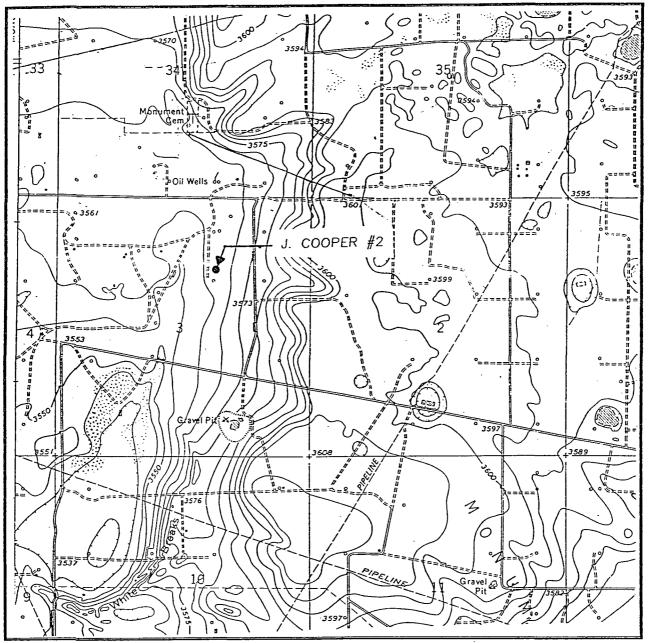
#### Bottom Hole Location If Different From Surface

UL or lot No.	Section	Township	Range	Lot Idn	Feet from the	North/South line	Feet from the	East/West line	County
Dedicated Acres	Joint o	r Infill Co	nsolidation (	Code Ore	der No.				

NO ALLOWABLE WILL BE ASSIGNED TO THIS COMPLETION UNTIL ALL INTERESTS HAVE BEEN CONSOLIDATED OR A NON-STANDARD UNIT HAS BEEN APPROVED BY THE DIVISION



## LOCATION VERIFICATION MAP



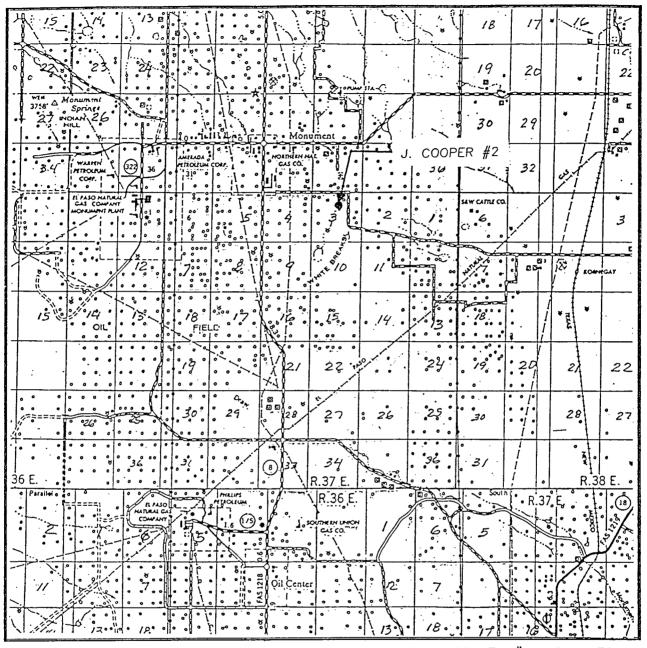
SCALE: 1" = 2000'

CONTOUR INTERVAL: HOBBS SW - 5'

SEC. 3 TWP. 20-S RGE. 37-E	
SURVEY N.M.P.M.	
COUNTYLEA	
DESCRIPTION 1450' FNL & 1867' FE	Ļ
ELEVATION 3561	
OPERATOR ME-TEX OIL & GAS, INC.	
LEASEJ. COOPER	
U.S.G.S. TOPOGRAPHIC MAP HOBBS SW, N.M.	

JOHN WEST ENGINEERING HOBBS, NEW MEXICO (505) 393-3117

## VICINITY MAP



SCALE: 1" = 2 MILES

SEC. 3 T	WP. <u>20-S</u> RGE. <u>37-E</u>
SURVEY	N.M.P.M.
COUNTY	LEA
DESCRIPTION	1450' FNL & 1867' FEL
ELEVATION	3561
OPERATOR ME	T-TEX OIL & GAS, INC.
LEASE	J. COOPER

## JOHN WEST ENGINEERING HOBBS, NEW MEXICO (505) 393-3117

	TC	WNS	HI	و 2	0-	So	ut	h	RAN	IGE	37		a	5 £		N.	IP <b>M</b>				etroje Patie			
	la .	1	歷.				軅		驗		壁		15. 1	三三三	1	7	4.49				*		***	. A.
		1445 1446 1446 1446 1446 1446 1446 1446										# ·	<b>E</b>			/						iga.	<b>建</b>	源
	(A .)	博	5   W		蘇								1			15 15 15 15 15 15 15 15 15 15 15 15 15 1				數				
	Ğ	W.															<b>1</b>				<b>新</b>			
33.5	2	100	遊戲		285	體						難	ᇓ	瓣			**			<b>*</b>		<b>**</b>		藩
			7 _											機	X	秦				<b>题</b>		1889		
	-	15 MOTO 1500		骸			言語					(A.)	, A.	1	***		<b>福州</b>			· ·	瓣			墓
														變			施	遊				椰	主機	羅
	in .	(4)										攤;								<b>新教</b>			数	营
	ir ir	-1	<b>8</b> –							_ ;	6			<b>-1</b>	5_			1	を変	*				Ť.
																	**		蒸					<b>*</b> .
	業が	, z										<b>第</b>			<b>3</b>									當
(A)												<b>2</b>		and the second								遞	<b>®</b> :	<b>W</b>
	1	1	9 <b>–</b>			_2						離		2	21	<b>10</b>		2	3			- 2		
																								整
										43														
												蘸				<b>.</b>								
		3	0 -			2	9_			_2	8-			- 2	7-			- 2	6-			- 2	5_	響
X																								
		<u> </u>	i_			3	2			_ 3	3 –			3	4—			- 3	5 –			3	6-	
													5 12											
						E E																		

Description 1/2 Sec. 11 - 1/2 Sec. 12 (R-4071-20:54):

Ext. NEW Sec. 10 New Sec. 12 (R-3781 11-64) = 4 Sec. 10 (4 Sec. 12 (2-1-65)) Ext. 5/2 Sec. 14 (R-4937) 2-1-75) EXT. SE/4 Sec. 2 (R-8901, 4-1-89)

Ext. 5/2 Sec. 14 (R-4937) 2-1-75) EXT. SE/4 Sec. 2 (R-8901, 4-1-89)