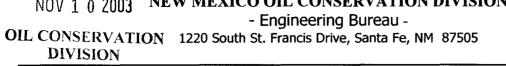
ENGINEER DRC

ABOVE THIS LINE FOR DIVISION USE ONLY

NEW MEXICO OIL CONSERVATION DIVISION NOV 1 0 2003







	71 131014				
	A STATE OF STATE	ADMINISTRATIVE	APPLICA	ATION CHECKLIST	
TI	HIS CHECKLIST IS M			FOR EXCEPTIONS TO DIVISION RULES	AND REGULATIONS
Applic	[DHC-Down	s: ndard Location] [NSP-Non-S nhole Commingling] [CTB- pol Commingling] [OLS - Of [WFX-Waterflood Expansion] [SWD-Salt Water Dispos	tandard Prorat Lease Commir f-Lease Storag j [PMX-Press sal] [IPI-Injec	tion Unit] [SD-Simultaneous De lgling] [PLC-Pool/Lease Com	mingling] nent]
[1]	TYPE OF AP	PPLICATION - Check Those Location - Spacing Unit - Si NSL NSP			
	Check [B]	One Only for [B] or [C] Commingling - Storage - M DHC CTB		C OLS OLM	
	[C]	Injection - Disposal - Pressu WFX PMX		nhanced Oil Recovery IPI	
	[D]	Other: Specify			
[2]	NOTIFICAT: [A]	ION REQUIRED TO: - Che Working, Royalty or Ov			
	[B]	Offset Operators, Lease	eholders or Sur	face Owner	
	[C]	Application is One Wh	ich Requires P	ublished Legal Notice	
	[D]	Notification and/or Con U.S. Bureau of Land Management			
	[E]	For all of the above, Pr	oof of Notifica	tion or Publication is Attached, a	nd/or,
	[F]	☐ Waivers are Attached			
[3]		CURATE AND COMPLET ATION INDICATED ABOV		FION REQUIRED TO PROC	ESS THE TYPE
	val is accurate a		knowledge. I	submitted with this application for also understand that no action wantted to the Division.	
	Note:	Statement must be completed by	an individual with	n managerial and/or supervisory capac	ity.
	Corley r Type Name	Signature	rley	Sr. Regulatory Analyst Title corleyml@bp.com	11/03/2003 Date

e-mail Address

District I 1625 N. French Drive, Hobbs, NM 88240 District II 1301 W. Grand Ave, Artesia, NM 88210 District III 1000 Rio Brazos Road, Aztec, NM 87410 District IV 1220 S. St Francis Dr, Santa Fe, NM 87505

E-MAIL ADDRESS: corleyml@bp.com

State of New Mexico Energy, Minerals and Natural Resources Department

Form C-107-B Revised June 10, 2003

OIL CONSERVATION DIVISION

1220 S. St Francis Drive Santa Fe, New Mexico 87505

Submit the original application to the Santa Fe office with one copy to the appropriate District Office.

APPLICATION FOR SURFACE COMMINGLING (DIVERSE OWNERSHIP)							
OPERATOR NAME: BP America Production Company							
OPERATOR ADDRESS: P O Box 3092 Houston, TX 77253							
	APPLICATION TYPE:						
Pool Commingling Lease Commin	- ·		torage and Measure	ement (Only if not Surface	Commingled)		
LEASE TYPE: Fee	State X Feder						
Is this an Amendment to existing C Have the Bureau of Land Managen					ingling		
XYes □No	ieni (BLW) and State Land	Torrice (SLO) been no	uned in writing	of the proposed comm	mgmig		
(A) POOL COMMINGLING Please attach sheets with the following information							
	Gravities / BTU of	Calculated Gravities /		Calculated Value of			
(1) Pool Names and Codes	Non-Commingled Production	BTU of Commingled Production		Commingled Production	Volumes		
Basin Dakota	1026 BTU	1026 BTU		954	954		
Blanco Mesaverde	1208 BTU	1208 BTU		9603	9603		
Blanco Pictured Cliffs	0 BTU	0 BTU		0	0		
(5) Will commingling decrease the value of production?							
(C) POOL and LEASE COMMINGLING Please attach sheets with the following information							
(1) Complete Sections A and E.							
	(D) OFF-LEASE ST	ORAGE and MEA	SURFMENT				
	` ,	ets with the following					
(1) Is all production from same source of supply?							
(E) ADDITIONAL INFORMATION (for all application types) Please attach sheets with the following information							
(1) A schematic diagram of facility, including legal location.							
(2) A plat with lease boundaries showing all well and facility locations. Include lease numbers if Federal or State lands are involved. (3) Lease Names, Lease and Well Numbers, and API Numbers.							
I hereby certify that the information above is true and complete to the best of my knowledge and belief. SIGNATURE: TITLE: Sr. Regulatory Analyst DATE: 11/06/2003							
TYPE OR PRINT NAME	ary Corley		TELEPHONE N	NO.: 281-391-89	12		

Submit 3 Copies To Appropriate District Office	State of	New Me		Form C-1		
District I	Energy, Minerals	and Natu		Revised March 25, 1	999	
1625 N. French Dr., Hobbs, NM 88240				WELL API NO.	E) & 30-045-22400 (4A	۸.
811 South First, Artesia, NM 88210	District II 811 South First, Artesia, NM 88210 OIL CONSERVATION DIVISION					
District III	District III 1220 South St. Francis Dr.					
1000 Rio Brazos Rd., Aztec, NM 87410 District IV	Santa F	e, NM 87	505	STATE 6. State Oil & G	FEE as Lease No.	
1220 S. St. Francis Dr., Santa Fe, NM						
87505 SLINDRY NO	TICES AND REPORTS O	NWELLS		7 Lease Name or	Unit Agreement Nan	me:
(DO NOT USE THIS FORM FOR PROF				7. Lease Hame of	Omt Agreement Nan	IIC.
DIFFERENT RESERVOIR. USE "APPI	LICATION FOR PERMIT" (FOR	M C-101) FC	OR SUCH	Barnes	& Barnes LS	
PROPOSALS.) 1. Type of Well:					F-078039 BLM Notified	no b
Oil Well Gas Well	X Other			For	rm 3160-5)	
2. Name of Operator				8. Well No.		
BP America Production Company	Attn: Mary Corley			6. Well No.	& 4A	
3. Address of Operator				9. Pool name or V		
P.O. Box 3092 Houston, TX 7725	3			Basin Dakota & Bla	anco MV & PC	
4. Well Location						
******	(mm 0 400) C + C + 11 +	Manala	1' 1 6		1'	
Unit Letter C&D	(see C-102) feet from the	North_	_ line andf	eet from theWe	est line	
Section 26	Township 32N	Range 1	1W NM	PM San Juan	County	
	10. Elevation (Show)					
11. Check	Appropriate Box to In	dicate Na	ature of Notice, I	Report or Other	Data	
	NTENTION TO:		SUBS	SEQUENT REI	PORT OF:	
PERFORM REMEDIAL WORK	☐ PLUG AND ABANDON	1 🗆	REMEDIAL WORK		ALTERING CASING	3 L
TEMPORARILY ABANDON [☐ CHANGE PLANS		COMMENCE DRII	LING ODNS	PLUG AND	
TEMPORARIET ABANDON L	_ CHANGE PLANS	لسحا	COMMENCE DRIE	LING OPINS.	ABANDONMENT	
PULL OR ALTER CASING [☐ MULTIPLE		CASING TEST AN	D 🗆		
	COMPLETION		CEMENT JOB			
OTHER: Surface Commingle	X		OTHER:			
12. Describe proposed or compl		state all ner		ve pertinent dates.	including estimated d	late
of starting any proposed wor						
or recompilation.			_	•		
BP America Production Compa						de
and Blanco Pictured Cliffs Poo						
production will consist of the B Pictured Cliffs production will						псо
commingling (please note: pro-						n
however, the PC has been off p						
MV 93% & PC 7%) then the co	ommingled production wi	ill flow into	o through the separ	rator where the liq	juids will be removed	d.
The commingled gas will then b						
schematics reflecting the Curre reference.	nt Facilities Layout and t	the Propos	ed Surface Commi	ngling Layout pro	vided for your	
All interest owners are being i	notified by being furnish	ed a conv	of this application	on November 6	2003 via certified n	nail
return receipt requested. A Lis						
production is to reduce operation						5
BLM has also been notified of t						
I hereby certify that the informati	on above is true and comp	lete to the l	est of my knowledg	re and helief		
1/1//		. Jee to the t	or my knowledg	o and belief.		
SIGNATURE///W	y lorly T	TITLE Sr	. Regulatory Analyst	DATE	11/06/2003	
Type or print name Mary Cor	lev /		Tele	phone No. 281-36 6		
(This space for State use)	<u> </u>		1 310			
APPPROVED BY		_TITLE	The second of th		DATE	
Conditions of approval, if any:						

<u>District I</u>

1625 N. French Dr., Hobbs, NM 88240

District II

811 South First, Artesia, NM 88210

District III

1000 Rio Brazos Rd., Aztec, NM 87410

District IV

2040 South Pacheco, Santa Fe, NM 87505

State of New Mexico Energy, Minerals & Natural Resources Department

Santa Fe, NM 87505

Submit to Appropriate District Office

OIL CONSERVATION DIVISION 2040 South Pacheco

State Lease - 4 Copies Fee Lease - 3 Copies

Revised August 15, 2000

Form C-102

AMENDED REPORT

WELL LOCATION AND ACREAGE DEDICATION PLAT

¹ API Number	² Pool Code	³ Pool Name				
see below		Basin Dakota, Blanco Mesaverde & Pictured Cliffs				
⁴ Property Code 000292 & 00300	Bar	Serve				
⁷ OGRID No. BP Ameri		*Operator Name				

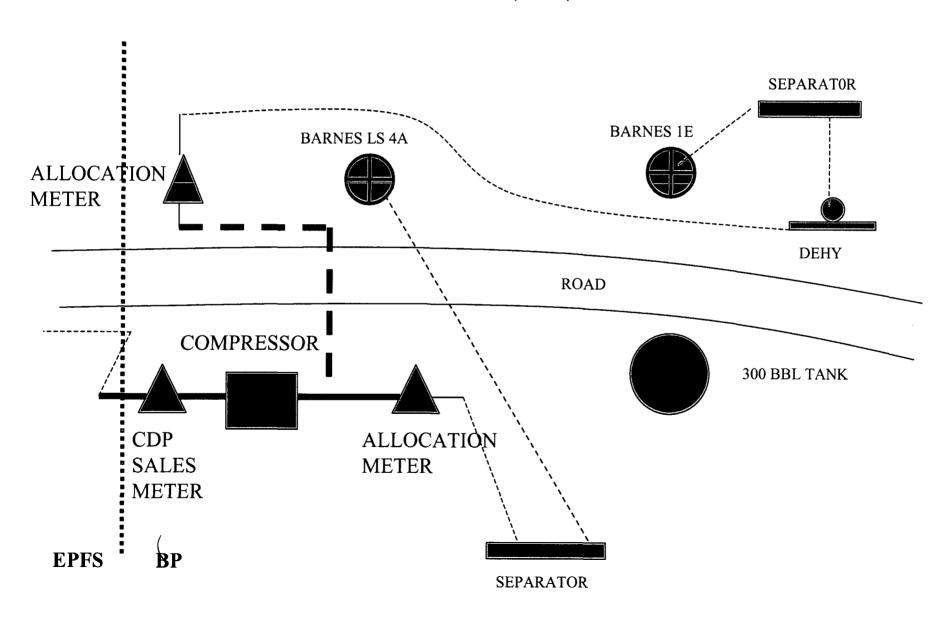
Surface Location

UL or lot no.	Section	Township	Range	Lot Idn	Feet from	North/South	Feet from	East/West	County
Unit C & F	26	32N	11W			North		West	San Juan
	Bottom Hole Location If Different From Surface								
UL or lot no.	Section	Township	Range	Lot Idn	Feet from	North/South	Feet	East/West	County
12 Dedicated Acres		¹³ Joint o	r Infill	¹⁴ Consolidation Code		¹⁵ Order No.			
320									

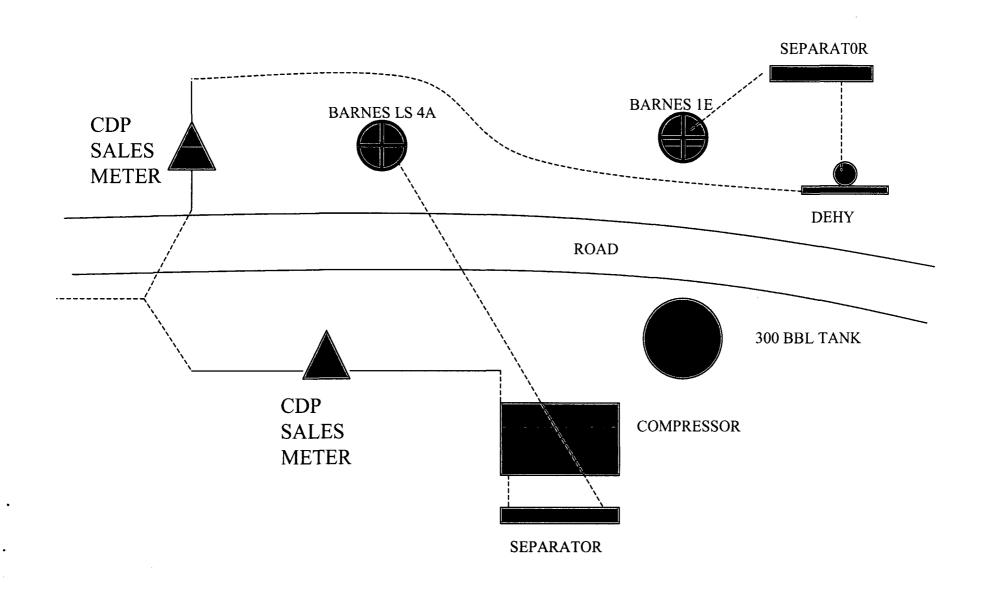
NO ALLOWABLE WILL BE ASSIGNED TO THIS COMPLETION UNTIL ALL INTERESTS HAVE BEEN CONSOLIDATED OR A

NON-STANDARD UNIT HAS	S BEEN APPROVED BY THE DIVISION
Barnes LS 4A API # 30-045-22400 1018' FNL & 1720' FWL Mesaverde & Pictured Cliffs	17 OPERATOR CERTIFICATION I hereby certify that the information contained herein is true and complete to the best of my knowledge and belief
Barnes 1E API # 30-045-25973 1520' FNL & 1490' FWL Dakota	Mary Corley Printed Name Sr. Regulatory Analyst Title 11/03/2003
	18 SURVEYOR CERTIFICATION I hereby certify that the well location shown on this plat was plotted from field notes of actual surveys made by me or under my supervision, and that the same is true and correct to the best of my belief. On File
	Date of Survey Signature and Seal of Professional Surveyor: Certificate Number

SHARED COMPRESSION SCHEMATIC FOR BARNES 1E / BARNES LS 4A SECTION 26, T32, R11



EXISTING SITE LAYOUT FOR BARNES 1E / BARNES LS 4A SECTION 26, T32, R11



LINDA BROWN MCGIMSEY 32 RANCH ROAD BAYFIELD COLORADO 81122

. . .

BEAMON, R E, III 2603 AUGUSTA STE 1050 HOUSTON, TX, 77057-5640 BRYANT, BETSY 2201 BROOKHOLLOW ABILENE, TX, 79605-5507

BUCHENAU, HARRIET M, LIVING TRUST U/A/DATED 8-30-1994 HARRIET M BUCHENAU TRUSTEE PO BOX 867585 PLANO, TX, 75086-7585

CONOCOPHILLIPS COMPANY PO BOX 201940 HOUSTON TEXAS 77216-1940 EASLEY, MITZI 1203 ARRONIMIMK CIRCLE AUSTIN, TX, 78746

GILMER, CLAUDIA MARCIA LUNDELL 101 OAK MEADOWS DR GEORGETOWN, TX, 78628 HORTON, PAUL B AND SUSAN D, ESTATE SUSAN D HORTON EXECUTOR 5039 SENECA DR DALLAS, TX, 75209

LANKFORD, GLORIA WYNNE 3501 ELM CREEK CT FORT WORTH, TX, 76109-3110

LINDSEY, LINDA JEANNE LUNDELL 413 OLD UNION RD NACOGDOCHES, TX, 75964 LUNDELL, ROBERT WALTER 2450 FONDREN #304 HOUSTON, TX, 77063-2306 MIMS, SARAH S, TRUST WILLIAM L MADSEN AND SARAH S MIMS COTRUSTEES PO BOX 111846 CARROLLTON, TX, 75011-1846

MARTHA M AND CHESTER M TOW , LIV TR PO BOX 87 THOREAU NEW MEXICO 87323-0087 PURE RESOURCES LP ATTN OBO JOUNT VENTURE ACCTG 500 W ILLINOIS ST MIDLAND, TX, 79701

RITTER, SUSAN PO BOX 162606 AUSTIN, TX, 78716

SCHULTZ, HENRIETTA E, TRUSTEE LINCOLN PLAZA SUITE 2940 LB-1 500 NORTH AKARD DALLAS, TX, 75201-3320

WARREN AMERICAN OIL COMPANY PO BOX 470372 TULSA, OK, 74147-0372 XTO ENERGY INC 135 S LASALLE ST DEPT 4849 CHICAGO, IL, 60674-4849

MOORE LOYAL TRUST 403 N MARIENFIELD MIDLAND TEXAS 79701-4323