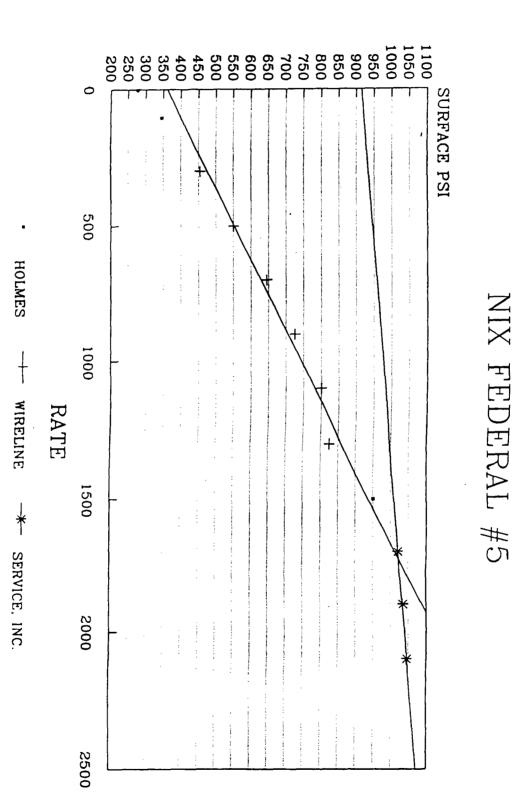
÷				191-	124	N//	R
Submit 3 Copies To Appropriate District Office District I 1625 N. French Dr., Hobbs, NM 872404 District II 811 South First, Artesia, NM 87210 District II 1000 Rio Brazos Rd., Aztec, NM 87410. NOV 1 6 South Fresh NM 87505 NOV 1 6 South Fresh NM 87505		5. Indica	PI NO. -29196 te Type of I	Revised M	orm C- larch 25,		
District IV 2040 South Pacheco, Santa Fe, NM 87505	5, INIVI 8 .	/303	6. State Oil & Gas Lease No. Order # SWD-752				
SUNDRY, NOTICES AMARGNORTS: OD (DO NOT USE THIS FORM FOR PROPOSALS TO DRILL'OR TO DEER DIFFERENT RESERVOIR. USE "APPLICATION FOR PERMIT" (FORM PROPOSALS.) 1. Type of Well:	EN OR PL	UG BACK TO A		Name or U		ment Na	me:
Oil Well Gas Well Other Salt W	ater D:	isposal Well	Nix	Federal	SWD		
<ol> <li>Name of Operator Read &amp; Stevens, Inc.</li> </ol>			8. Well N #5	No.			
3 Address of Operator P. O. Box 1518 Roswell, New Mexico	88202			ame or Wil on Delaw			
4 Well Location Unit Letter <u>M</u> : <u>990</u> feet from the	South	line and	330	_feet from t	he <u>We</u> s	st	line
Section 27 Township 21	IS Ra	nge 28E	NMPM	C	County E	ddy	
10. Elevation (Show w							
11. Check Appropriate Box to Ind NOTICE OF INTENTION TO: PERFORM REMEDIAL WORK D PLUG AND ABANDON			SÉQUEN	NT REPC			G 🗆
TEMPORARILY ABANDON 🛛 CHANGE PLANS		COMMENCE DRIL	LING OPN		LUG AND		
PULL OR ALTER CASING DULL OR ALTER CASING COMPLETION		CASING TEST AN CEMENT JOB	D		BANDONI	MENT	
OTHER:		OTHER: Ste	p rate	test			XX

12 Describe proposed or completed operations. (Clearly state all pertinent details, and give pertinent dates, including estimated date of starting any proposed work). SEE RULE 1103. For Multiple Completions: Attach wellbore diagram of proposed completion or recompilation.

I hereby certify that the information above is true and com	nplete to the	best of my knowledge and belie	ef.	
SIGNATURE Make	TITLE_	Operations Manager	DATE	11-2-99
Type or print name John C. Maxey, Jr.			Telephone No.50	5/622-3770
(This space for State use)				
APPPROVED BY Conditions of approval, if any:	TITLE		DATE	······

FRAC @ 1010 SF PSI 9-10-99



RECEIVED OCT 1 8 1999,

READ

& STEVENS

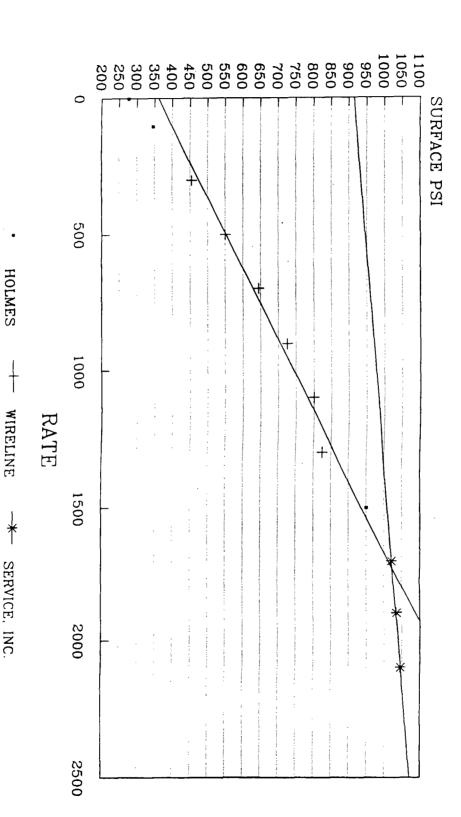
Submit 3 Copies To Appropriate District	State of New Mexico	Form C-103
Office Energ	, Minerals and Natural Resources	Revised March 25, 1999
1625 N. French Dr., Hobbs, NM 87240		WELL API NO.
District II 811 South First, Artesia, NM 87210 OIL	CONSERVATION DIVISION	<u>30-015-29196</u>
District III	2040 South Pacheco	5. Indicate Type of Lease
1000 Rio Brazos Rd., Aztec, NM 87410 District IV	Santa Fe, NM 87505	STATE FEE
2040 South Pacheco, Santa Fe, NM 87505		<ol> <li>State Oil &amp; Gas Lease No.</li> <li>Order # SWD-752</li> </ol>
SUNDRY NOTICES AND R	EPOPTS ON WELLS	7. Lease Name or Unit Agreement Name:
(DO NOT USE THIS FORM FOR PROPOSALS TO DRIL		7. Lease Maine of Ohnt Agreement Maine.
DIFFERENT RESERVOIR. USE "APPLICATION FOR P		
PROPOSALS.)		
1. Type of Well:	Colt Hater Discord Hall	Nix Federal SWD
	r Salt Water Disposal Well	8. Well No.
2. Name of Operator Read & Stevens, Inc.		8. Well NO. #5
3. Address of Operator		9. Pool name or Wildcat
	ew Mexico 88202	Fenton Delaware
4. Well Location		
Unit Letter <u>M</u> : <u>990</u> fe	et from the <u>South</u> line and	330 feet from the West line
	01.7	
	ownship 21S Range 28E	NMPM County Eddy
10. Eleva	tion (Show whether DR, RKB, RT, GR, etc. 3175' GR	c.)
11. Check Appropriate	Box to Indicate Nature of Notice,	Report or Other Data
NOTICE OF INTENTION		SEQUENT REPORT OF:
PERFORM REMEDIAL WORK 🔲 PLUG AND		
TEMPORARILY ABANDON 🔲 CHANGE F		LLING OPNS. D PLUG AND ABANDONMENT
COMPLET	ON CEMENT JOB	
OTHER:	OTHER: Sto	ep rate test 🔛

ĩ

12. Describe proposed or completed operations. (Clearly state all pertinent details, and give pertinent dates, including estimated date of starting any proposed work). SEE RULE 1103. For Multiple Completions: Attach wellbore diagram of proposed completion or recompilation.

I hereby certify that the information above is true and comp	olete to the best of my knowledge and belie	f.
SIGNATURE Mick 2	TITLE Operations Manager	DATE11-2-99
Type or print name John C. Maxey, Jr.		Telephone No.505/622-3770
(This space for State use)		
APPPROVED BY Conditions of approval, if any:	_TITLE	DATE

READ & STEVENS NIX FEDERAL #5



FRAC @ 1010 SF PSI 9-10-99

HOLMES

SERVICE, INC.

....

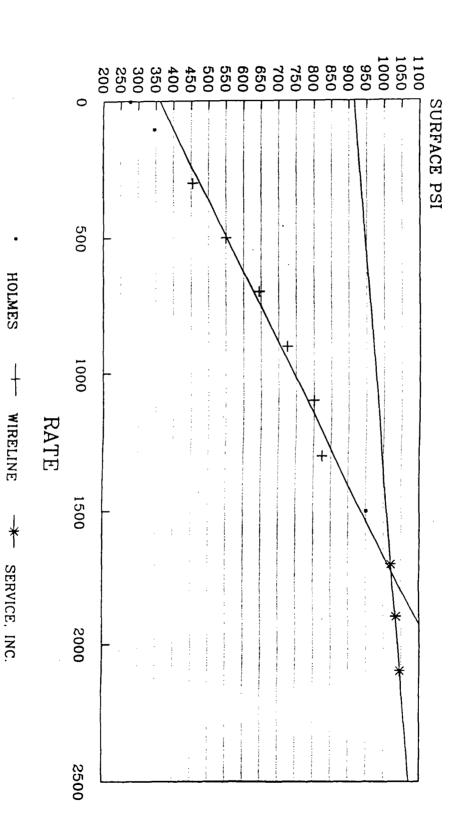
RECEIVED OCT 1 8 1999,

. Sumit 3 Copies To Appropriate District Office	State	of New M			Form C-103 Revised March 25, 1999
<u>District I</u> 1625 N. French Dr., Hobbs, NM 87240	Energy, Minera	lis and Mar	ural Resources	WELL API	
District II 811 South First, Artesia, NM 87210	OIL CONSEI	RVATION	1 DIVISION	30-015-2	
District III		South Pac			Type of Lease
1000 Rio Brazos Rd., Aztec, NM 87410 District IV	Santa	Fe, NM 8	7505	6 State O	TE FEE Dil & Gas Lease No.
2040 South Pacheco, Santa Fe, NM 8750	5			Order	# SWD-752
(DO NOT USE THIS FORM FOR PROF DIFFERENT RESERVOIR. USE "APPI PROPOSALS.)		EEPEN OR PL	UG BACK TO A	7. Lease Na	ame or Unit Agreement Name:
1. Type of Well: Oil Well Gas Well	Other Salt	Water D	isposal Well	Nix Fe	ederal SWD
2. Name of Operator Read & Stevens, Inc		i	<b>_</b>	8. Well No. #5	•
3 Address of Operator	······································				ne or Wildcat
	Roswell, New Mexi	Lco 8820:	2	Fenton	n Delaware
4 Well Location					
Unit Letter <u>M</u>	<u>990</u> feet from th	e <u>Sout</u> l	n line and	<u>330</u> fe	et from the <u>West</u> line
Section 27	Township		ange 28E	NMPM	County Eddy
	10. Elevation (Show 3.	wwhether D 175' GR	R, RKB, RT, GR, ei	tc.)	
	Appropriate Box to I	ndicate N	ature of Notice,	Report or O	ther Data
	VTENTION TO:		1		REPORT OF:
PERFORM REMEDIAL WORK	] PLUG AND ABANDC	N 🗌	REMEDIAL WOP	RK	
	CHANGE PLANS		COMMENCE DR	ILLING OPNS.	PLUG AND
PULL OR ALTER CASING	MULTIPLE COMPLETION		CASING TEST A CEMENT JOB	ND	
OTHER:			OTHER: St	ep rate te	est 🐹

12 Describe proposed or completed operations. (Clearly state all pertinent details, and give pertinent dates, including estimated date of starting any proposed work). SEE RULE 1103. For Multiple Completions: Attach wellbore diagram of proposed completion or recompilation.

I hereby certify that the information above is true and cor	nplete to the best of my knowledge and bel	ief.
SIGNATURE Marks		DATE 11-2-99
Type or print name John C. Maxey, Jr.		Telephone No.505/622-3770
(This space for State use)		
APPPROVED BY	TITLE	DATE
Conditions of approval, if any:		

READ & STEVENS NIX FEDERAL #5



FRAC @ 1010 SF PSI 9-10-99

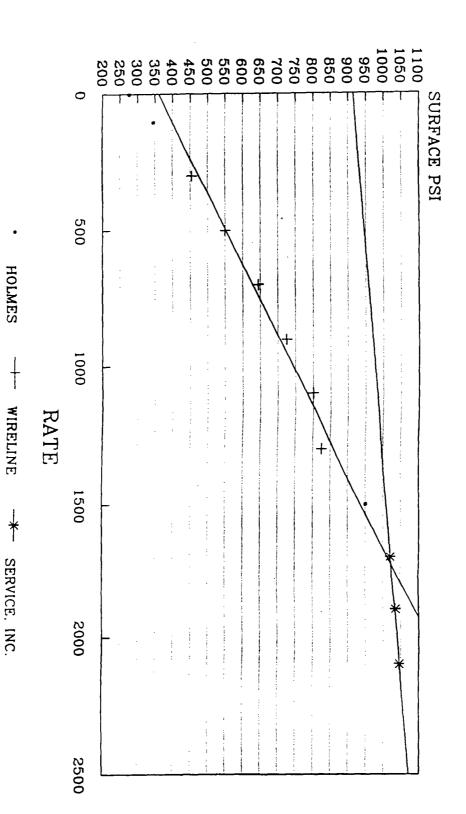
RECEIVED OCT 1 8 1999,

Submit 3 Copies To Appropriate District	State of New Mexico	Form C-103 Revised March 25, 1999
District I Energy 1625 N. French Dr., Hobbs, NM 87240	, Minerals and Natural Resources	WELL API NO.
District II 811 South First, Artesia, NM 87210 OIL C	CONSERVATION DIVISION	30-015-29196 5. Indicate Type of Lease
District III 1000 Rio Brazos Rd., Aztec, NM 87410	2040 South Pacheco	STATE STATE
District IV 2040 South Pacheco, Santa Fe, NM 87505	Santa Fe, NM 87505	6. State Oil & Gas Lease No.
SUNDRY NOTICES AND RE	EPORTS ON WELLS	Order # SWD-752 7. Lease Name or Unit Agreement Name:
(DO NOT USE THIS FORM FOR PROPOSALS TO DRILL DIFFERENT RESERVOIR. USE "APPLICATION FOR PE	OR TO DEEPEN OR PLUG BACK TO A	
PROPOSALS.)	ENMIT (FORM C-101) FOR SUCH	
1. Type of Well: Oil Well Gas Well D Other	Salt Water Disposal Well	Nix Federal SWD
2. Name of Operator		8. Well No.
Read & Stevens, Inc.		#5
3. Address of Operator P. O. Box 1518 Roswell, Ne	ew Mexico 88202	9. Pool name or Wildcat Fenton Delaware
4 Well Location		
Unit Letter <u>M</u> : <u>990</u> fee	et from the <u>South</u> line and	<u>330</u> feet from the <u>West</u> line
	ownship 21S Range 28E	NMPM County Eddy
10. Elevati	ion (Show whether DR, RKB, RT, GR, et 3175' GR	c.)
11. Check Appropriate I	Box to Indicate Nature of Notice,	Report or Other Data
NOTICE OF INTENTION	•	SEQUENT REPORT OF:
PERFORM REMEDIAL WORK 🔲 PLUG AND .	ABANDON 🔲 REMEDIAL WOR	
TEMPORARILY ABANDON 🔲 CHANGE PL	ANS  COMMENCE DR	
PULL OR ALTER CASING DULL OR ALTER CASING COMPLETIC	DN CASING TEST A	
OTHER:	OTHER: St	ep rate test 🛛 🕅

12 Describe proposed or completed operations. (Clearly state all pertinent details, and give pertinent dates, including estimated date of starting any proposed work). SEE RULE 1103. For Multiple Completions: Attach wellbore diagram of proposed completion or recompilation.

I hereby certify that the information above is true and con	mplete to the best of my knowledge and bel	ief.
SIGNATURE Marks	TITLE Operations Manager	DATE11-2-99
Type or print name John C. Maxey, Jr.		Telephone No.505/622-3770
(This space for State use)		
APPPROVED BY	TITLE	DATE
Conditions of approval, if any:		

READ & STEVENS NIX FEDERAL #5



FRAC @ 1010 SF PSI 9-10-99

RECEIVED OCT 1 8 1999,