HUMBLE OIL & REFINING COMPANY

MIDLAND, TEXAS 79701

April 2, 1970

File No. 22-3

Request for Reallocation of Acreage to New Mexico "V" State Well No. 5

Tubb Gas Well

New Mexico Oil Conservation Commission P. O. Box 2088 Santa Fe, New Mexico

Attention: Mr. A. L. Porter, Secretary Director

Gentlemen:

Humble Oil & Refining Company respectfully requests reallocation of acreage dedicated to its New Mexico "V" State Well No. 5, Tubb Gas Well, located in Unit "M", Section 10, T-21-S, R-37-E, Lea County, New Mexico, to include the W/2 and SE/4 of SW/4 of Section 10, a total of 120 acres.

NMOCC Order No. R-3742 authorized Humble to form a standard 160-acre gas proration unit from two nonstandard units comprising the N/2 SW/4, SW/4 SW/4 and SE/4 SW/4 Section 10, to comprise the SW/4 of the Section, T-21-S, R-37-E, Lea County and dedicate the acreage to Humble's Nos. 5 and 11 New Mexico "V" State wells located in Units M and K, respectively.

Reallocation is necessary due to New Mexico "V" State Well No. 11, Unit K, Section 10, T-21-S, R-37-E, being reclassified from a Tubb Gas Well to a Tubb Oil Well effective December 1, 1969.

Very truly yours,

DFL/hnf

cc: NMOCC, Hobbs, New Mexico

cc: Getty Oil Co., Box 249, Hobbs, New Mexico 88240

cc: Continental Oil Co., Box 460, Hobbs, New Mexico 88240

cc: Southland Royalty Co., 1405 Wilco Bldg., Midland, Texas 79701

cc: Aztec Oil & Gas Co., Box 847, Hobbs, New Mexico 88240

cc: Gulf Oil Co., Box 670, Hobbs, New Mexico 88240

tate Lse. Ho.	B-9		WELL LOCA	TION AN	ID ACRE	AGE DED	COMMISSION	LAT 8	H 8 13	Form C-102 Supersedes C-128 Effective 1-1-85
Operator		THE RESIDENCE OF THE PARTY OF T	All distance	must be if	L,ease			7 (1)		No.
Numble Oil & Refining Co. Unit Letter Section Township							xico "V"	State	~ .	5
Unit Letter M	Secti	10	Township 21-	S	Range	37-E	County	Lea	APR	
Actual Footage Loca	ation c		-					12	2	
Ground Leve! Elev: Producing Formation					810 Pool		feet from the	West	line	
3458		_	Tubb			Tubb Gas			Dedicated Acreage:	
1. Outline the	e acr	eage dedica	ted to the su	bject we	ll by cole			e marks on th		
2. If more th			dedicated to	the well	, outline	each and	identify the	ownership th	nereof (bot	h as to working
	ommu	nitization, u	ifferent owne mitization, for nswer is "yes	cce-poolir	ng. etc?			interests of	all owner	s been consoli-
this form if No allowab	l neco le wi	essary.) ll be assigne	ed to the well	until all	interests	have bee	n consolida	ted (by com	munitizatio	on, unitization, by the Commis-
	D	1	C		ВІ		A	- [CERTIFIC	ATION
		1			1					
and the same of th		1			ļ			1		e information con-
		i			1		,		knowledge o	nd complete to the and belief.
		1			i			1	4 10.	
		1			-1			Name	x, Cle	mmlv
	E	+	F		G		Н Н		Agent	
		1	* *		1			Position		
		1			1			Company H	umble Oil	& Refining Co.
		İ			1			Box 1600	Midland,	
		1			1			Date	12-1-6	Q
		1							12-1-0	<u></u>
	L		K		3		1			
CAN COMPANY OF THE CAN COMPANY O					1					the well location
					1					plotted from field s made by me or
					1			1		and that the same
					1					the best of my
								knowledge	and belief.	
,	К	1	N		0 1		Р			
		1						Date Survey	ed	
810'05		1			1					
000		1			1			Registered F and/or Land	Professional Surveyor	Engineer
	and the state of t	Contraction of the Contraction o	CONTRACTOR PROF	FS43t	MONTH TO THE PARTY OF THE PARTY	Y18/250/56		Certificate I	lo.	
	90 1	320 1650 198	0 2310 2640	2000	1500	1000	500 0			
Miles		of			. н	ew Mexico		C.F. Sec	File Mo.	

OIL CONSERVATION COMMISSION

P. O. BOX 2088

SANTA FE. NEW MEXICO 87501

June 1, 1970

Humble Oil & Refining Company Post Office Box 1600 Midland, Texas 79701

Attention: Mr. E. C. Barfield

Administrative Order NSP-829-A

Gentlemen:

Due to clerical error, Administrative Order NSP-829 incorrectly described the acreage comprising the 120-acre non-standard gas proration unit approved therein. Accordingly, the acreage description in the first paragraph of Administrative Order NSP-829 is hereby amended to read as follows:

LEA COUNTY, NEW MEXICO

TOWNSHIP 21 SOUTH, RANGE 37 EAST, NMPM

Section 10: W/2 SW/4 and SE/4 SW/4

This administrative order shall be effective May 7, 1970, nunc pro tunc.

Very truly yours,

A. L. PORTER, Jr. Secretary-Director


ALP/GMH/esr

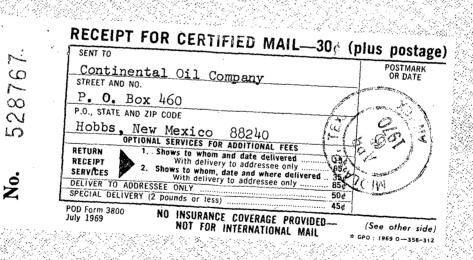
cc: Oil Conservation Commission - Hobbs
Oil & Gas Engineering Committee - Hobbs
State Land Office - Santa Fe
Proration Department, OCC - Santa Fe

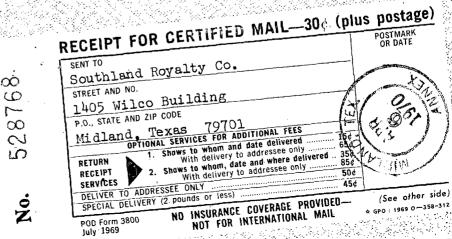
RECEIPT FOR CERTIFIED MAIL—30¢ (plus postage) SENT TO POSTMARK OR DATE Ó Aztec Oil & Gas Company 9 STREET AND NO. P. O. Box 847 ∞ P.O., STATE AND ZIP CODE S Hobbs, New Mexico 88240 (2) OPTIONAL SERVICES FOR ADDITIONAL FEES 15¢ 65 35¢ 85¢ RETURN RECEIPT SERVICES DELIVER TO ADDRESSEE ONLY 50¢ SPECIAL DELIVERY (2 pounds or less) POD Form 3800 July 1969 NO INSURANCE COVERAGE PROVIDED (See other side) NOT FOR INTERNATIONAL MAIL

RECEIPT FOR CERTIFIED MAIL—30¢ (plus postage) POSTMARK OR DATE Gulf Oil Company STREET AND NO. P. O. Box 670 ∞ P.O., STATE AND ZIP CODE Hobbs New Mexico 88240
OPTIONAL SERVICES FOR ADDITIONAL FEES \sim Shows to whom and date delivered
 With delivery to addressee only
 With delivery to addressee only
 With delivery to addressee only RETURN RECEIPT SERVICES 50¢ DELIVER TO ADDRESSEE ONLY ... SPECIAL DELIVERY (2 pounds or less) .. NO INSURANCE COVERAGE PROVIDED-(See other side) POD Form 3800 GPO: 1969 0-358-312 NOT FOR INTERNATIONAL MAIL

 Ω 9 $\dot{\infty}$ S 15 No.







ġ

NOT FOR INTERNATIONAL MAIL