Way CarNORTHWEST PIPELINE CORPORATION

PRODUCTION & DRILLING P.O. BOX 90 FARMINGTON, NEW MEXICO 87499 L, 327-5351

4320-PD-124-88

November 11, 1988

NMOCC

Attn: Bill LeMay 310 Old Santa Fe Trail Room #206 Santa Fe, NM 87503

Re: Unorthodox Location - Rosa Unit #219

Dear Mr. LeMay:

Northwest Pipeline requests permission to drill a Fruitland well on an unorthodox location due to the original survey of Sec. 19, T31N, R5W. The W/2 of Sec. 19 is only  $\pm$  1200' wide making it impossible to maintain the 790' offsets required in the new Fruitland Pool Rules.

Northwest Pipeline is the only operator in the Rosa Unit thus no notification of offset operators is being done.

Attached is a plat and topo map.

Sincerely,

Mike J. Turnbaugh

Sr. Engineer

MJT/ch attch

- Af this well were moved 5 feet to the north it would be standard

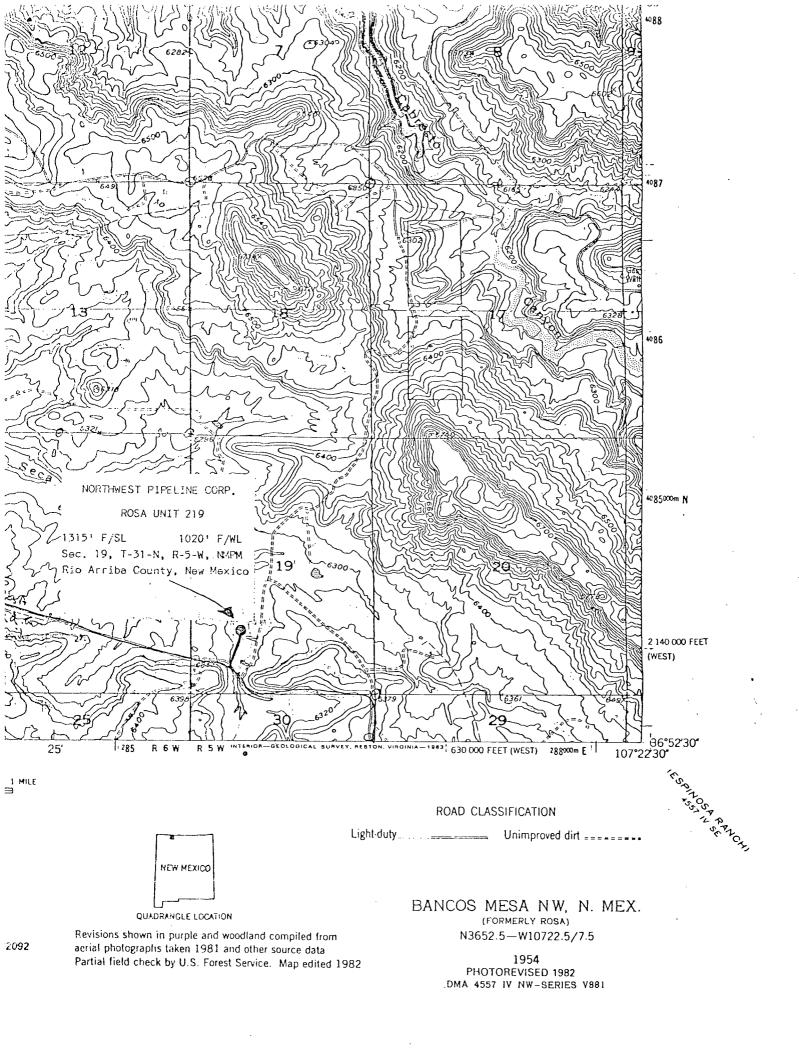
north it would be standard

- appeare if they don't want to

- Veeda NSP appl. personant Rule 6

All distances must be from the outer boundaries of the Section. Well No. 219 Northwest Pipeline Corporation Rosa Unit Section linit Letter Range County 31 North 5 West Rio Arriba Actual Footage Location of Weil: 1020 1315 South West feet from the line and leet from the Dedicated Acreage: Ground Level Elev. Producing Formation Pool 6290 Basin Fruitland Pool 232.43 Fruitland 1. Quiling the acreage dedicated to the subject well by colored pencil or hachure marks on the plat below. 2. If more than one lease is dedicated to the well, outline each and identify the ownership thereof (both as to working interest and royalty). 3. If more than one lease of different ownership is dedicated to the well, have the interests of all owners been consolidated by communitization, unitization, force-pooling. etc? . XX Yes If answer is "yes," type of consolidation \_ unitization If answer is "no," list the owners and tract descriptions which have actually been consolidated. (Use reverse side of this form if necessary.)\_ No allowable will be assigned to the well until all interests have been consolidated (by communitization, unitization, forced-pooling, or otherwise) or until a non-standard unit, eliminating such interests, has been approved by the Commis-57.95 Ch CERTIFICATION Infact I hereby certify that the information con-35.95 tained herein is true and complete to the best of my knowledge and belief. 40,09 Ch Mike Turnbaugh ₹6.06 <u>Senior Engineer</u> Northwest Pipeline Corp. +1200 10-21-88 SECTION 19 36.16 1198.56 178.56 - No well file on record 1020 September 14, 1988 74.77 1315 Registered Professional Engineer and/or Land Surveyor 1320 1650 1980 2310 2640 2000 1500 1000 500 Edgar L. Risenhoover, L.

58.16 64





## STATE OF NEW MEXICO

# ENERGY AND MINERALS DEPARTMENT

OIL CONSERVATION DIVISION AZTEC DISTRICT OFFICE

1000 BIO BRAZOS FIDAD AZTEC, NEW MEXICO 87410 (505) 334-6178

OIL CONSERVATION DIVISION BOX 2088 SANTA FE, NEW MEXICO 87501	NOV 3 0 1980	•
DATE 11-23-88	CIL CONSERVATION DIVISION  SALITATIE	
RE: Proposed MC Proposed DHC Proposed NSL Proposed SWD Proposed WFX Proposed PMX		
NSP-X		·
Gentlemen:		
I have examined the applicati	on dated /1-/7-88	
for the father free	Lease and Well No.	N-19-3/N-Su Unit, S-T-R
Operator	Lease and Well No.	Unit, S-T-R
and my recommendations are as	follows:	
Morrows		
	يدين ويدام المرابعة والمتاوض ويرون ويون ويام المالون والمتابعة المتابعة ويرون والمتابعة والمتابعة والمتابعة	
Annual Control of the		
Yours truly,		
En Busch		

#### ROSA UNIT

San Juan and Rio Arriba Counties, New Mexico

Order No. 759. Approving Rosa Unit, San Juan and Rio Arriba Counties, New Mexico, Dated April 22, 1948.

Note: Present Operator of Unit: Pacific Northwest Pipeline (August, 1959.)

The Application of Stanolind Oil and Gas Fompany, Petitioner, for an Order of Approval of proposed Rosa Area Unit Agreement, the Unit Area of which embraces 54,209.49 acres, more or less, in Township 31 North, Ranges 4, and 6 West and Township 32 North, Range West, in the Counties of San Juan and Rio Armba, New Mexico.

CASE NO. 133 Order No. 759

## ORDER OF THE COMMISSION

BY THE COMMISSION: This cause came on for hearing at 10:00 o'clock a.m. April 22, 1948, at Santa Fe, New Mexico, before the Oil Conservation Commission of New Mexico, hereinafter referred to as the "Commission".

NOW, on this the 22nd day of April, 1948, the Commission having before it for consideration the testimony and other evidence adduced at the hearing of said case and the application of petitioner and being fully advised in the premises:

FINDS that the proposed unit plan will in principle tend to promote the conservation of oil and gas and the prevention of waste, and that such plan is fair to the royalty owners and other interest owners;

IT IS THEREFORE ORDERED:

That hie order harein shall be known as the:

"ROSA WILL AGREEMENT ORDER"

That the argiect herein shall be known to from this specifical and that hereinafter be seferred as the groups.

The That the place to minist the Project protect of secretical that are explored to the Form of sulf articles. For the the Form of sulf articles. For the temperature and the Rose Plant Area received for the control of the control o

Fig. : The hittle Ross Agreement Plan shall be and a property of the property

or may hereafter be vested in the New Mexico Oil Conservation Commission by law relative to the supervision and control of operations for exploration and development of any lands committed to said Rosa Unit Agreement or relative to the production of oil and gas therefrom.

SECTION 3. (a) That the Unit area shall consist of: NEW MEXICO PRINCIPAL MERIDIAN, NEW MEXICO, (San Juan and Rio Arriba Counties)

TOWNSHIP 31 NORTH, RANGE 4 WEST

Sections 1, 2, 3, 4, 5, 6, 7, 8, 9, 10, 11, 12, 13, 14, 15, 16, 17, 18, 19, 20, 21, 22, 23, 24, 25, 26, 27, 28, 29, 30, 31: All

TOWNSHIP 31 NORTH, RANGE 5 WEST

Sections 3. 6, 9, 10, 12, 18, 14, 15, 16, 19, 20, 21, 23. 24, 25, 26, 27, 28, 29, 30, 31, 32, 35, 36:

TOWNSHIP 31 NORTH, RANGE 6 WEST

Sections 1, 2, 3, 4, 5, 8, 9, 10, 11, 12, 13, 14, 15, 16, 17, 21, 22, 23, 24, 25, 26:

TOWNSHIP 32 NORTH, RANGE 6 WEST

Sections 32, 33, 34, 35, 36: All total unit area 54,209.49 acres more or less.

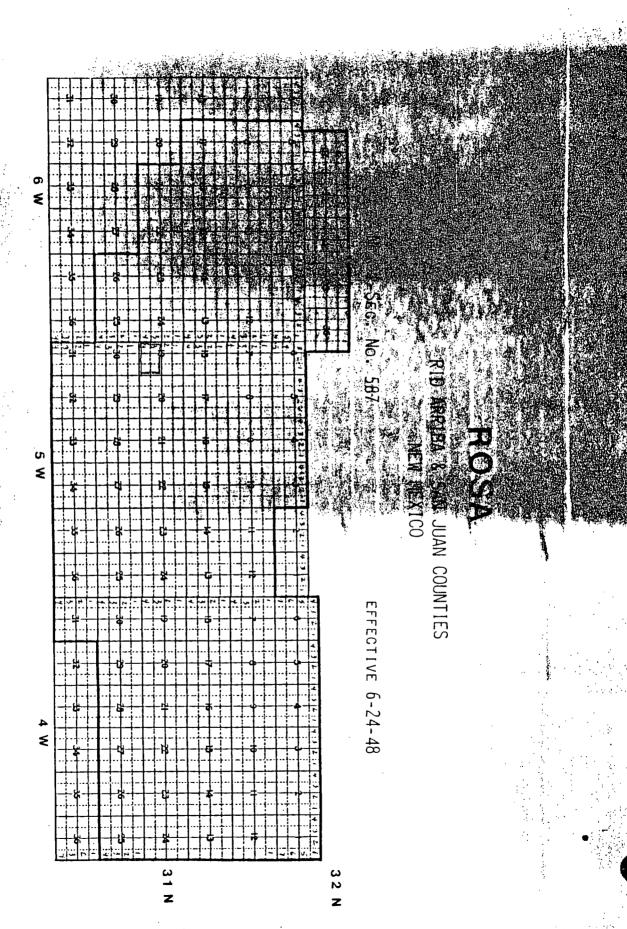
(b) That the Unit area may be enlarged or diminished as provided in said plan.

SECTION 4. That the unit operator shall file with the Commission an executed original, or executed counterparts thereof, of the Rosa Unit Agreement not later than 30 days after the effective date thereof.

FCTION 5. That any party owning rights in the unitized state of the does not commit such rights to said Unit Agree-tient before the effective date thereof may thereafter become a party therete by subscribing to such Agreement or a counterpart diereof in the manner and with the effect therein expressly provided. The unit operator shall file with the Commission within 30 days thereafter an original of any such counterpart.

SECTION 6: That the order herein shall become effective as of the first day of the calendar month next following the sepreval of said Unit Agreement by the Commissioner of Public Hards and the Secretary of the Interior of the United States, and it shall terminate ipso facto upon the termination of said that Agreement. The last unit operator shall immediately notify the Commission in writing of any such termination.

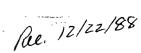
Burney Burney





## NORTHWEST PIPELINE CORPORATION

PRODUCTION & DRILLING
PO BOX 90
FARMINGTON NEW MEXICO 87499
14320 - PD - 127 - 88



December 6, 1988

NMOCD Attn: Mike Stogner 310 Old Santa Fe Trail Room #206 Santa Fe, NM 87503

Dear Mr. Stogner:

In reference to the Rosa Unit #231 unorthodox location (SW/4 Sec. 31, T31N, R5W). Northwest Pipeline is the operator of both the San Juan 30-5 and San Juan 31-6 Units, thus no notification of offset operators is needed.

Also enclosed for your review are the "Applications for Non-Standard Proration Units" of the Rosa wells: 209, 210, 218, 219, 220, 221, 223, 225, 226, 227, 228, 230, 231, 233, 236, 237, 238, 239, 240 & 241.

All the offset operators outside the Rosa Unit have been notified where necessary, via certified mail and those letters are also attached.

Sincerely,

Mike Turnbaugh Senior Engineer

MJT/ch

Scc. to E. Busch 1/10/89

### NORTHWEST PIPELINE CORPORATION

PRODUCTION & DRILLING
P.O. BOX 90
FARMINGTON, NEW MEXICO 87499
4320 - PD - 131 - 88

December 7, 1988

NMOCD

Attn: Bill Lemay

310 Old Santa Fe Trail

Room #206

Santa Fe, NM 87503

Re: Application for Non-Standard

Gas Proration Unit

Rosa Unit #219 SW/4 Sec. 19, T31N, R5W

Dedicated Acreage: 232.43 (S/2)

72.63%

Dear Mr. Lemay:

Northwest Pipeline Corporation requests permission to produce the above captioned well as a Non-Standard Gas Unit. The unorthodox size of this unit is necessitated by a variation in the legal subdivision of the U.S. Public Land Survey. The offset operators have been notified where applicable of our intentions by certified mail and they will forward any objections directly to your office. Copies of these letters along with the receipts for certified mail are enclosed.

Sincerely,

Mike Turnbaugh Senior Engineer

MJT/ch

#### ROSA UNIT

San Juan and Rio Arriba Counties, New Mexico

Order No. 759, Approving Rosa Unit, San Juan and Rio Arriba Counties, New Mexico, Dated April 22, 1948.

Note: Present Operator of Unit: Pacific Northwest Pipeline (August, 1959.)

The Application of Stanolind Oil and Gas Company, Petitioner, for an Order of Approval of proposed Rosa Area Unit Agreement, the Unit Area of which embraces 54,209.49 acres, more or less, in Township 31 North, Ranges 4, 5, and 6 West and Township 32 North, Range 6 West, in the Counties of San Juan and Rio Arriba, New Mexico.

**CASE NO. 133** Order No. 759

## ORDER OF THE COMMISSION

BY THE COMMISSION: This cause came on for hearing at 10:00 o'clock a.m. April 22, 1948, at Santa Fe, New Mexico, before the Oil Conservation Commission of New Mexico, hereinafter referred to as the "Commission"

NOW, on this the 22nd day of April, 1948, the Commission having before it for consideration the testimony and other evidence adduced at the hearing of said case and the application of petitioner and being fully advised in the premises:

FINDS that the proposed unit plan will in principle tend to promote the conservation of oil and gas and the prevention of waste, and that such plan is fair to the royalty owners and other interest owners;

IT IS THEREFORE ORDERED:

That the order herein shall be known as the: "ROSA UNIT AGREEMENT ORDER"

SECTION 1. (a) That the project herein shall be known as the Rosa Unit Agreement and shall hereinafter be referred to as the Project.

(b) That the plan by which the Project shall be operated shall be embraced in the form of unit agreement for the development and operation of the Rosa Unit Area referred to in the petitioner's application and as finally submitted to the Commission in definitive revised form as a part of the testimony adduced at said hearing of April 22, 1948; and such plan shall be known as the Rosa Unit Agreement Plan.

SECTION 2. That the Rosa Agreement Plan shall be and is hereby approved in principle as a proper conservation measure; provided, however, that notwithstanding any of the provisions contained in said Unit Agreement, this approval of said agreement shall not be considered as waiving or relinquishing in any manner any rights, duties or obligations which are now

or may hereafter be vested in the New Mexico Oil Conservation Commission by law relative to the supervision and control of operations for exploration and development of any lands committed to said Rosa Unit Agreement or relative to the production of oil and gas therefrom.

SECTION 3. (a) That the Unit area shall consist of: NEW MEXICO PRINCIPAL MERIDIAN, NEW MEXICO, (San Juan and Rio Arriba Counties)

#### TOWNSHIP 31 NORTH, RANGE 4 WEST

Sections	1,	2,	3,	4.	5.	6,	7.	8,
	9,	10,	11,	12,	13,	14,	•	•
	15,	16,	17,	18,	19,	20,		
	21,	22,	23,	24,	25,	26,		
	97	90	20	20	91.	Ail		

#### TOWNSHIP 31 NORTH, RANGE 5 WEST

Sections	3,	4,	5,	6,	7,	8,	9,	10,
	11,	12,	13,	14,	15,	16,	•	
	17,	18,	19,	20,	21,	22,		
	23,	24,	25,	26,	27,	28,		
	29,		31,	32,	33,	34		
	35.	36:				A 11		

#### TOWNSHIP 31 NORTH, RANGE 6 WEST

Sections 1, 2, 3, 4, 5, 8, 11, 12, 13, 14, 15, 16, 17, 21, 22, 23, 24, 25, 26:	9,	10,
--	----	-----

TOWNSHIP 32 NORTH, RANGE 6 WEST

Sections 32, 33, 34, 35, 36: All

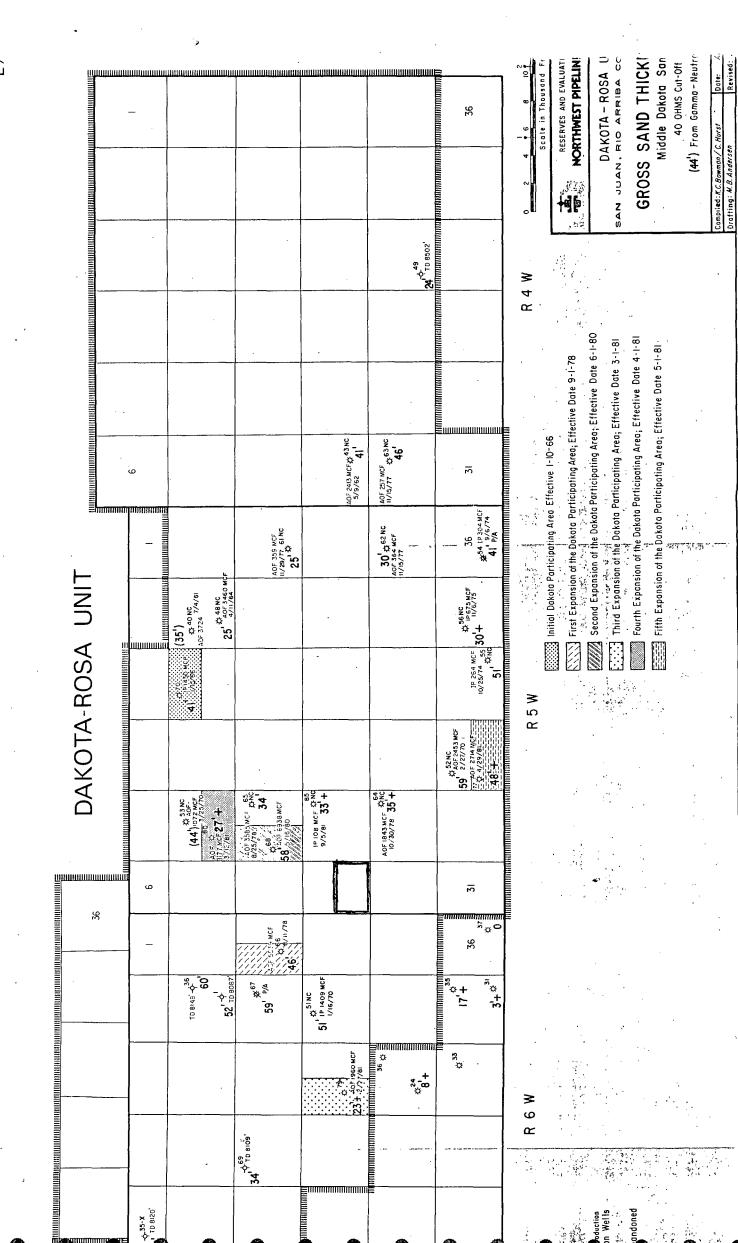
total unit area 54,209.49 acres more or less.

(b) That the Unit area may be enlarged or diminished as provided in said plan.

SECTION 4. That the unit operator shall file with the Commission an executed original, or executed counterparts thereof, of the Rosa Unit Agreement not later than 30 days after the effective date thereof.

SECTION 5. That any party owning rights in the unitized substances who does not commit such rights to said Unit Agreement before the effective date thereof may thereafter become a party thereto by subscribing to such Agreement or a counterpart thereof in the manner and with the effect therein expressly provided. The unit operator shall file with the Commission within 30 days thereafter an original of any such counterpart.

SECTION 6. That the order herein shall become effective as of the first day of the calendar month next following the approval of said Unit Agreement by the Commissioner of Public Lands and the Secretary of the Interior of the United States, and it shall terminate ipso facto upon the termination of said Unit Agreement. The last unit operator shall immediately notify the Commission in writing of any such termination.



 $\hat{\omega}$ 

Case File #133

->-

54.25 5 00.001

M 9

791

		15 7 8 6,91	
	35	9×76 0×191	35
		14.78 81.31	
17 07	52	85.15 01.31 25.35	97
		££.48 £0.41 10.41	
N C C C C C C C C C C C C C C C C C C C	0.2	10.15 PP. 29	C7
		56'58 Eb'51 16:58 Ob'51	
		HE'SE OB'SI	
		56:5£ 4L'51	
		hb:5E 59:51  hb:5E 17:51	
		2658 95'51	
Z E h 1 Z £	h / 7 6 n	95'55 D: 45'5'  95'55 D: 68'6 Q 25'6 Q 25'6 Q 25'6 Q	1 Z f + 1 -