	Order Number	API Number Operator	<227588	88>	County	
	D46 H08-0577	30-025-39023 Range Operating	U		es/Fed	
	Order Date	Well Name	Number		Location	
	5/20/0	Elliot BFederal	30	0	225 2	326
				UL Sec	T (+Dir) R (+Dir)	(iio
			Oil %	Gas %	* XTA	
Pool 1	Deveo	Blinebry 846 LOiD	205	959	656	
Pool 2	60240	Tube Bac (Bil)	251	201	122	
Pool 3	19,90	Drinkard	15%	158	20	
) (
Pool 4	62700	Wantz Abo	20%	201	90	
	Comments:	Posted RBDMS am &	S/27 (10			
					an in standing to the first the firs	

DOWNHOLE COMMINGLE CALCULATIONS:			
OPERATOR: Range Sperating NMI	re		
PROPERTY NAME: Ellott B Fed	·		
WNULSTR: #20-8, 6-225-370			
SECTION I: POOL NO. 1 Brinebry Da-G (DiT)	ALLOWAB	BLE AMOUNT <u>424</u> MCF	4000
POOL NO. 2 Trebb DaG (O.1)	142	2 84 MCF	2000
POOL NO. 3 Drinkard	142	<u>\$52</u> MCF	6000
POOL NO. 4 Wanta Abo POOL TO	1 <u>87</u> otals <u>578</u>	<u> </u>	6000
	Pil		GAS
SECTION II: POOL NO. 1 Bracky DaG (Di)	50%		636
	15%		10%
POOL NO. 3 Drinkard	15%		15%
POOL NO. 4 Wantz Albo	20% × 579	8 = 115,6	(nb) 10%
OIL	GAS		
SECTION III: 20% + 187= 935	<u> </u>		
SECTION IV: 60% × 935 - 467,5 < 468> 15% × 935 = 140.25 15% × 935 = 140.25 20% × 935 = 187		,	· · ·



Form 3160-5 (April 2004)

UNITED STATES DEPARTMENT OF THE INTERIOR BUREAU OF LAND MANAGEMENT

FORM APPROVED OM B No. 1004-0137 Expires: March 31, 2007

5. Lease Serial No. LC032573B

SUNDRY NOTICES AND REPORTS ON WELL

Do not use th abandoned we	is form for proposals to drill or ell. Use Form 3160-3 (APD) for s	to re-enter an such proposals.	6. If Indian, Allottee or Tribe Name
SUBMIT IN TRI	IPLICATE- Other instructions o	n reverse side.	7. If Unit or CA/Agreement, Name and/or No.
1. Type of Well Oil Well□ □	Gas Well Other		8. Well Name and No.
2. Name of Operator Range Opera	ting New Mexico, Inc.	I	Elliott B Federal #20 9. API Well No.
3a. Address 100 Throckmorton St., Stc. 120	3b. Phone N	No. (include area code)	30-025-39023
4. Location of Well (Footage, Sec.,		-4210	10. Field and Pool, or Exploratory Area Blinebry, Tubb, Drinkard, Wantz; Abo
Unit O, Sec. 6, T22S, R37E 930' FSL & 2310' FEL			11. County or Parish, State IEA
12. CHECK AI	PPROPRIATE BOX(ES) TO INDICATE	NATURE OF NOT	ICE, REPORT, OR OTHER DATA
TYPE OF SUBMISSION		TYPE OF ACT	ION
Notice of Intent	Acidize Deepen Alter Casing Fracture 7	Treat Reclar	
Subsequent Report	Casing Repair New Cor Change Plans Plug and		prarily Abandon
Final Abandonment Notice	Convert to Injection Plug Back	Water	Disposal
testing has been completed. Findetermined that the site is ready Application for Downho (i) According to R-1136 (ii) Pool Name: Blinebi (iii) Perfs: 5511 – (iv) Prod % Oil, Gas, W (v) The downhole comm (vi) Ownership between (vii) This is a Federal p	nal Abandonment Notices shall be filed only after final inspection.) Die Commingle: 3 established pre-approved pool & arry Oil & Gas (06660) Tubb Oil & Gas 5763 6254 – 6295 Vtr 50,65,65 15,1 ningling of oil & gas from the above property.	ea (60240) Drinkard 6657 0,15 ools will not reduce	mpletion in a new interval, a Form 3160-4 shall be filed once ng reclamation, have been completed, and the operator has (19190) Wantz; Abo (62700) - 6663 6808 - 6884 15,15,10 20,10,10 the value of the total remaining production.
14. I hereby certify that the fore Name (Printed/Typed)	egoing is true and correct	mil o -	
Paula-Hale		Title Sr. Reg. Sp.	
Signature	The	Date	05/20/2010
	THIS SPACE FOR FEDERA		
Approved by			IM ENAMPLER: Date Dat
	attached. Approval of this notice does not warn all or equitable title to those rights in the subject o conduct operations thereon.		KZ

Title 18 U.S.C. Section 1001 and Title 43 U.S.C. Section 1212, make it a crime for any person knowingly and willfully to make to any department or agency of the United States any false, fictitious or fraudulent statements or representations as to any matter within its jurisdiction.

Form C-102 Revised October 12, 2005

DISTRICT II
1301 W. Groud Avenue, Artesio, NH 00210

1301 W. Orent Stande, Metall, Ma Coole

RECEIVE CONSERVATION DIVISION

Submit to Appropriate District Office
State Lease - 4 Copies

DISTRICT III
1000 Rio Brozos Rd., Aztec, NH 87410

1220 South St. Francis Dr. Santa Fe, New Mexico 87505

DISTRICT IV 1220 S. St. Francis Dr., Santa Fe, IGL 67605

UL or lot No.

Section

Township

JUL 2 4 2009

☐ AMENDED REPORT

County

Fee Lease - 3 Copies

HOBBSOCD


WELL LOCATION AND ACREAGE DEDICATION PLAT

API	Number			Paol Code		Pool Name				
30-0	025-3902	3		62700			Wantz; Abo			
Property	Code	1			Property Nam	10		Well No	ımber	
30154	45			ELI	LIOTT "B" FE	DERAL		20		
OGRID N	a.			Elevation						
22758	38		RANGE OPERATING					344	3447'	
				-	Surface Loca	ation				
UL or lot No.	Section	Township	Range	Lot Idn	Feet from the	North/South line	Feet from the	East/West line	County	
0 6 22 S			S 37 E 930 SOUTH 2310				EAST	LEA		
	<u> </u>		Bottom	Hole Loc	cation If Diffe	rent From Sur	face			

Range Lot Idn Feet from the North/South line Feet from the East/West line

Dedicated Acres | Joint or Infill | Consolidation Code | Order No.

NO ALLOWABLE WILL BE ASSIGNED TO THIS COMPLETION UNTIL ALL INTERESTS HAVE BEEN CONSOLIDATED OR A NON-STANDARD UNIT HAS BEEN APPROVED BY THE DIVISION



State of New Mexico Energy, Minerals and Natural Resources Department

Form C-102 Revised October 12, 2005

Fee Lease - 3 Copies

Submit to Appropriate District Office State Lease - 4 Copies

1301 W. Grand Avenue, Artesis, NH 08210

DISTRICT III CONSERVATION DIVISION 1000 RIO Brozos Rd., Aztec, NM 877. ECENED 1220 South St. Francis Dr.

Santa Fe, New Mexico 87505 DISTRICT IV DISTRICT 1V 1220 S. St. Francis Dr., Santa Fo, INI 87603 UL 2 4 2009

☐ AMENDED REPORT

HOBBSOCD

WELL LOCATION AND ACREAGE DEDICATION PLAT

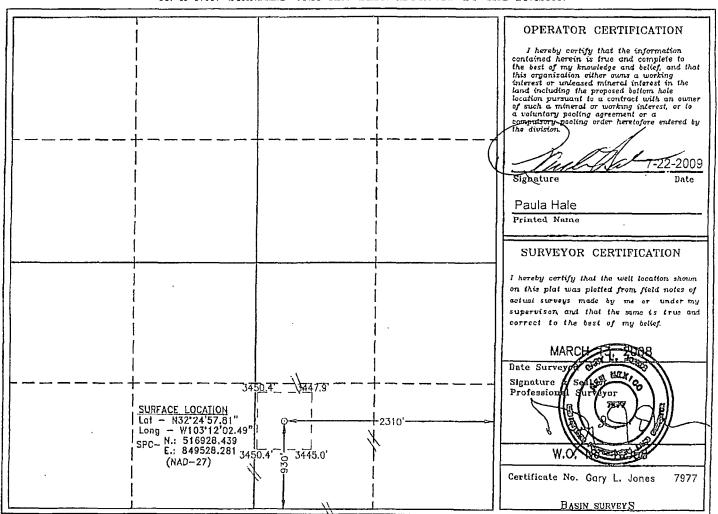
API Number	Pool Code	Pool Name
30-025-39023	19190	Drinkard
Property Code	Property Na	ne Vell Numb
301545	ELLIOTT "B" FI	EDERAL 20
OGRID No.	Operator Na	
227588	RANGE OPER	ATING 3447'
	Surface Loc	ation

T	JL or lot No.	Section	Township	Range	Lot Idn	Feet from the	North/South line	Feet from the	East/West line	County
	0	6	22 S	37 E		930	SOUTH	2310	EAST	LEA

Bottom Hole Location If Different From Surface

UL or lot No.	Section	Township	Range	fot Idn	Feet from the	North/South line	Feet from the	Esst/West line	County
Dedicated Acres	Joint o	r Infill Co	nsolidation (Code Or	der No.				
40									!

NO ALLOWABLE WILL BE ASSIGNED TO THIS COMPLETION UNTIL ALL INTERESTS HAVE BEEN CONSOLIDATED OR A NON-STANDARD UNIT HAS BEEN APPROVED BY THE DIVISION



State of New Mexico Energy, Minerals and Natural Resources Department

Form C-102 Revised October 12, 2005

DISTRICT II 1301 W. Grand Ayonue, Artemia, NH 88210

CONSERVATION DIVISION

Submit to Appropriate District Office State Lease - 4 Copies Fee Lease - 3 Copies

DISTRICT III 1000 Rio Brazos Rd., Aztec, NM 67410 DISTRICT IV

JUL 2 4 2009

1220 South St. Francis Dr. Santa Fe, New Mexico 87505

☐ AMENDED REPORT

DISTRICI IV 1220 S. St. Francis Dr., Santa Fe, NA 67505 HOBBSOCD

WELL LOCATION AND ACREAGE DEDICATION PLAT

API Number	Paol Code	Pool Name
30-025-39023	60240	Tubb Oil & Gas
Property Code 301545	Property Nam ELLIOTT "B" FE	•
ogrid no. 227588	Operator Nam RANGE OPERA	


Surface Location

UL or lot No.	Section	Township	Range	Lot Idn	Feet from the	North/South line	Feet from the	East/West line	County
0	6	22 S	37 E		930	SOUTH	2310	EAST	LEA

Bottom Hole Location If Different From Surface

								· · · · · · · · · · · · · · · · · · ·	
UL or lot No.	Section	Township	Range	Lot Idn	Feet from the	North/South line	Feet from the	East/West line	County
]	-	l		1		1	Ì
İ		1	ł	1		1		[
		1	·		L	<u> </u>		<u> </u>	L
Dedicated Acres	Joint o	r Infill Co	nsolidation (Code Or	der No.				
1 40	İ	1							
40	ţ								
<u>L</u>									

NO ALLOWABLE WILL BE ASSIGNED TO THIS COMPLETION UNTIL ALL INTERESTS HAVE BEEN CONSOLIDATED OR A NON-STANDARD UNIT HAS BEEN APPROVED BY THE DIVISION



DISTRICT I 1625 N. French Dr., Hobbs, NM 88240 DISTRICT II 1331 W. Grand Avenue, Artesia, NM 88210

1000 Rio Brazos Rd., Aztec, NM 67410

1220 S. St. Francis Dr., Santa Fe, NM 87505

DISTRICT III

DISTRICT IV

State of New Mexico Energy, Minerals and Natural Resources Department

Form C-102 Revised October 12, 2005

Submit to Appropriate District Office

State Lease - 4 Copies Fee Lease - 3 Copies

OIL CONSERVATION DIVISION

1220 South St. Francis Dr. Santa Fe, New Mexico 87505

☐ AMENDED REPORT

WELL LOCATION AND ACREAGE DEDICATION PLAT

30-025-39	1023 Obbbb/ Pool Code Bline Dy D&G COil Pool Name	-
Property Code 301545	Property Name ELLIOTT "B" FEDERAL	Well Number 20
OGRID No. 227588	Operator Name RANGE OPERATING	Elevation 3447'

Surface Location

UL or lot No.	Section	Township	Range	Lot Idn	Feet from the	North/South line	Feet from the	East/West line	County
0	6	22 S	37 E		930	SOUTH	2310	EAST	LEA

Bottom Hole Location If Different From Surface

Bottom Hote Location is birtered from Surface									
UL or lot No.	Section	Township	Range	Lot Idn	Feet from the	North/South line	Feet from the	East/West line	County
				l					
1			1					<u> </u>	
Dedicated Acres Joint or Infill Consolidation Code Order No.									
WD				İ					
10	1	Į		ĺ					

NO ALLOWABLE WILL BE ASSIGNED TO THIS COMPLETION UNTIL ALL INTERESTS HAVE BEEN CONSOLIDATED

OR A NON-STANDARD UNIT HAS BEEN APPROVED BY THE DIVISION

_	ON A NON DIMEDIAL ONLY INDUCTION							
		OPERATOR CERTIFICATION I hereby certify that the information contained herein is true and complete to the bast of my knowledge and belief, and that this organization either owns a working interest or unleased mineral interest in the land including the proposed bottom hole location pursuant to a contract with an owner of such a mineral or working interest, or to a voluntary pooling agreement or a compulsory pooling arrier heretofore entered by the division. Linda Brown Printed Name SURVEYOR CERTIFICATION I hereby certify that the well location shown on this plat was plotted from field notes of actual surveys made by me or under my supervison, and that the same is true and correct to the best of my belief						
	SURFACE LOCATION Lat - N32*24*57.81" Long - W103*12*02.49" SPC- N.: 516928.439 E.: 849528.281 3450.4*	MARCH BOSS Date Surveyor Signature Scale Control Surveyor W.O. Certificate No. Gary L. Jones 7977 HASIN SURVEYS						