					PTEW
1-28-11 DATE IN	SUSPENSE	ENGINEER DAB	LOGGED IN 1/28, 11	TYPE N.SP	APP NO. 1107856929

ABOVE THIS LINE FOR DIVISION USE ONLY

NEW MEXICO OIL CONSERVATION DIVISION



		- Engineering Bureau -	WD D v 1900
		1220 South St. Francis Drive, Santa Fe, NM 87505	30-021-204
		ADMINISTRATIVE APPLICATION CHECK	LIST 30 10 14
-	THIS CHECKLIST IS M	MANDATORY FOR ALL ADMINISTRATIVE APPLICATIONS FOR EXCEPTIONS TO DIVISI WHICH REQUIRE PROCESSING AT THE DIVISION LEVEL IN SANTA FE	ON RULES AND REGULATIONS
Appli	[DHC-Dowi	ns: Indard Location] [NSP-Non-Standard Proration Unit] [SD-Simultary Inhole Commingling] [CTB-Lease Commingling] [PLC-Pool/Lease Commingling] [OLM-Off-Lease North Commingling] [OLS - Off-Lease Storage] [OLM-Off-Lease North Commingling] [WFX-Waterflood Expansion] [PMX-Pressure Maintenance Expansion] [SWD-Salt Water Disposal] [IPI-Injection Pressure Increases [PPR-Positive Production] [PPR-Positive Production] [PPR-Positive Production] [PPR-Positive Production]	ase Commingling] Measurement] ansion] e]
[1]	TYPE OF AP [A]	PPLICATION - Check Those Which Apply for [A] Location - Spacing Unit - Simultaneous Dedication NSL NSP SD	
	Check [B]	k One Only for [B] or [C] Commingling - Storage - Measurement DHC CTB PLC PC OLS O	LM 2 PC
	[C]	Injection - Disposal - Pressure Increase - Enhanced Oil Recovery WFX PMX SWD IPI EOR P	PECEIVED OCD
	[D]	Other: Specify	
[2]	NOTIFICATI [A]	TION REQUIRED TO: - Check Those Which Apply, or Does Not Working, Royalty or Overriding Royalty Interest Owners	Apply 2:
	[B]	Offset Operators, Leaseholders or Surface Owner	
	[C]	Application is One Which Requires Published Legal Notice	
	[D]	Notification and/or Concurrent Approval by BLM or SLO U.S. Bureau of Land Management - Commissioner of Public Lands, State Land Office	
	[E]	For all of the above, Proof of Notification or Publication is At	tached, and/or,
	[F]	☐ Waivers are Attached	
[3]		CURATE AND COMPLETE INFORMATION REQUIRED TO ATION INDICATED ABOVE.	PROCESS THE TYPE
	val is accurate are cation until the rec	TION: I hereby certify that the information submitted with this applied complete to the best of my knowledge. I also understand that no equired information and notifications are submitted to the Division.	action will be taken on this
1	Note:	: Statement must be completed by an individual with managerial and/or supervis	ory capacity.
Mu. Print	or Type Name	Signature Title	Date
		warr @ h	olandhart, com

e-mail Address



Houston, TX 77002



James S. Hughart Land Manager PHONE: (713) 609-5517 FAX: (713) 609-5670

January 27, 2011

ihughart@hess.com

HAND-DELIVERED

Mark E. Fesmire, PE, JD
Director
Oil Conservation Division
New Mexico Department of Energy
Minerals and Natural Resources
1220 South Saint Francis Drive
Santa Fe, New Mexico 87505

Application of Hess Corporation for Administrative Approval of a Non-Standard Gas Spacing Unit for its WBDGU 1830 101K Well, comprised of 160 acres in the Southwest quarter of Section 10, Township 18 North, Range 30 East, N.M.P.M., Harding County, New Mexico.

Dear Mr. Fesmire:

Re:

Hess Corporation, operator of the WBDGU (formerly Mitchell) 1830 101K carbon dioxide gas well, located in the NE/4SW/4 of Section 10, T18N, R30E, West Bravo Dome Field, hereby seeks administrative approval pursuant to the provisions of Division Rule 19.15.15.11.B(2), of a non-standard gas spacing and proration unit in the Tubb formation, Bravo Dome Carbon Dioxide Gas Pool for its WBDGU 1830 101K Well to be comprised of 160 acres in the Southwest quarter of Section 10, Township 18 North, Range 30 East, N.M.P.M., Harding County, New Mexico.

The creation of this non-standard gas spacing unit will enable Hess to produce the well from its lease from T. E. Mitchell & Son, Inc., which is committed to the West Bravo Dome Carbon Dioxide Gas Unit (WBDGU). Hess would not include Federal Lease # NM 66803, comprising E/2NE/4 of Section 10, in a 640 acre spacing unit, which acreage is owned by Hess Corporation and was long ago committed to the Bravo Dome Carbon Dioxide Gas Unit operated by Oxy USA, Inc. Also excluded from this non-standard unit will be the NW/4, SE/4 and the W/2NE/4 which is owned by Hess Corporation and is also committed to the WBDGU. The creation of this non-standard spacing unit will facilitate efficient WBDGU operations and avoid the cumbersome operational, accounting and division of interest issues that would result from merging Bravo Dome and West Bravo Dome units for a single well due to State spacing rules.

1830 FSL & 2100 Full

As you will note from the attached plat, this non-standard spacing and proration unit is comprised of contiguous quarter-quarter sections and lots and lies wholly within a single governmental half section. Attached is a plat which shows the subject spacing unit for this well and all adjoining spacing units or leases. Also attached is a list of all parties affected by this application.

On or before the date on which this application was filed with the Division, a copy of this application with all attachments thereto was mailed to each of the affected parties by Certified Mail - Return Receipt Requested. Each of the affected parties was advised that if they have an objection to the proposed non-standard spacing or proration unit it must be filed in writing with the Division's Santa Fe office within twenty days from the date notice was sent. They were also advised that if no objections were received by the Division within twenty days, the Division Director could approve the application.

Yours truly,

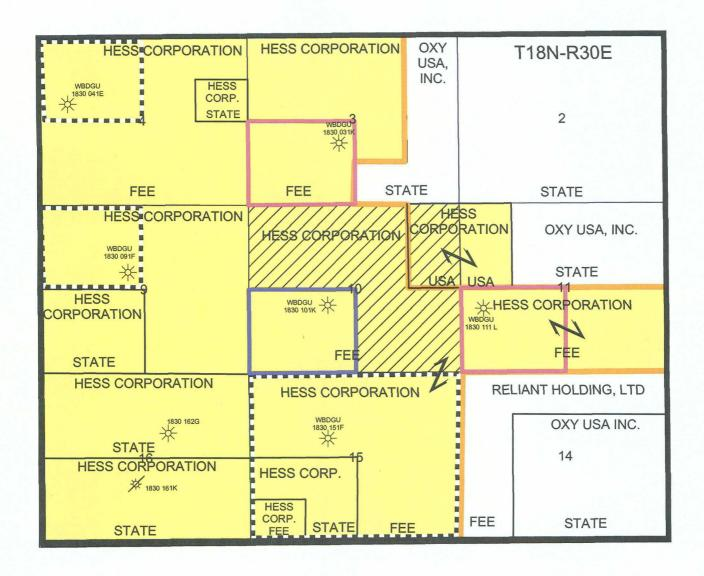
James S. Hughart,


Land Manager


Encl.

cc: Mr. William F. Carr

Holland & Hart







HESS CORPORATION

LEASE MAP
WBDGU 1830 101 K WELL
NINE SECTION AREA
AROUND DRILLSITE LOCATION

Harding_Co_NM_5m.MXD

AFFECTED PARTIES

Application of Hess Corporation
Administrative approval of a non-standard spacing unit
WBDGU 1830 101K Well
160 acres (Southwest Quarter)
Section 10, Township 18 North, Range 30 East, NMPM
Harding, New Mexico.

Oxy USA, Inc. Attn: Mark Hodge 110 Five Greenway Plaza Houston, TX. 77046

New Mexico State Land Board Attn: Jeff Albers 310 Old Santa Fe Trail Santa Fe, NM. 87504

United States Department of the Interior Bureau of Land Management Attn: Wayne Townsend 1235 La Plata Highway, Suite A Farmington, NM 87401