ENGINEER

LOGGED IN WS

TYPE 150

e-mail Address

PMESO APP NO. 407850/1/

ABOVE THIS LINE FOR DIVISION USE ONLY

NEW MEXICO OIL CONSERVATION DIVISION

- Engineering Bureau -

1220 South St. Francis Drive, Santa Fe, NM 87505



ADMINISTRATIVE APPLICATION CHECKLIST

THI	S CHECKLIST IS M.		PLICATIONS FOR EXCEPTIONS TO DIVISION RULE G AT THE DIVISION LEVEL IN SANTA FE	S AND REGULATIONS
Applica	tion Acronym		O AT THE DIVISION EEVEE IN SANTATE	
ppo-	_		ard Proration Unit] [SD-Simultaneous D	edication
	_		se Commingling] [PLC-Pool/Lease Con	_
	_		ase Storage] [OLM-Off-Lease Measure	
	_		PMX-Pressure Maintenance Expansion]	
		- - - -	[IPI-Injection Pressure Increase]	
	IEOP-Ous	lified Enhanced Oil Recovery Cer		loenoneo]
	LEON-Qua	illed Ellianced On Recovery Cer	tilication] [PPK-Positive Poduction K	reshousel
[1]	TVPF OF AP	PLICATION - Check Those Wh	ich Apply for [A]	
[*]	[A]	Location - Spacing Unit - Simul	taneous Dedication	. .
	[A]		taileous Dedication	
		⊠ NSL □ NSP □ SI		
			Er.	EIVED
	Check	One Only for [B] or [C]	~ ~ ~ ~ ~ ~ ~ ~ ~ ~ ~ ~ ~ ~ ~ ~ ~ ~ ~	
	[B]	Commingling - Storage - Measu	rement On	'3 ½ 💙 🕽
		☐ DHC ☐ CTB ☐ PI	LC PC OLS LANGE OF M	<004
			C PC OLS COMM Some Serverion of the concrease - Enhanced Oil Recovery France WD IPI EOR PPRV	Olly In Division Technology
	[C]	Injection - Disposal - Pressure I	ncrease - Enhanced Oil Recover	Dh.
	[-]	☐ WFX ☐ PMX ☐ S	WD IPI FOR PPRV)	Te NISION
			" Don't I I I I'm	750 Tive
	m	Other: Specify		005
	[D]	Other. Specify		
[2]		~	hose Which Apply, or \square Does Not Apply	
	[A]	Working, Royalty or Overr	iding Royalty Interest Owners	
	[B]	Offset Operators, Leasehol	ders or Surface Owner	
	[C]	Application is One Which	Requires Published Legal Notice	
	[D]	Notification and/or Concur	rent Approval by BLM or SLO	
	[1		missioner of Public Lands, State Land Office	
	5773		637 46 4 5 14 4 1 4 4 4 4 4	1.4
	[E]	For all of the above, Proof	of Notification or Publication is Attached,	and/or,
	[F]	Waivers are Attached		
[3]	SUBMIT AC	CURATE AND COMPLETE II	NFORMATION REQUIRED TO PRO	CESS THE TYPE
	OF APPLICA	ATION INDICATED ABOVE.	- ·	
[4]	CERTIFICA'	TION: I hereby certify that the in	formation submitted with this application	for administrative
			owledge. I also understand that no action	
		quired information and notification		will be taken on this
аррпса	non until the re	quired information and notificatio	is are submitted to the Division.	
	Note	: Statement must be completed by an ir	ndividual with managerial and/or supervisory cap	acity.
		m 1 Da	1 ~	
Alan W	Bohling	Olarle Bole	Ma Regulatory Analyst	02/19/2004
	Type Name	Signature	Title	Date
	V			24.0
			abohling@PureResources.c	om _



February 19, 2004

State of New Mexico
Energy, Minerals & Natural Resources Department
Oil Conservation Division
1220 South St. Francis Drive
Santa Fe, New Mexico 87505

ATTN: Mr. Michael Stogner, Examiner

Administrative Application for an Unorthodox Well Location-West Indian 11 Federal Well No. 1, 2,134' FSL & 990' FEL, UL I, Section 11, T-21-S, R-22-E, Eddy County, New Mexico

Dear Mr. Stogner,

Pure Resources, L.P. respectfully requests your approval of this administrative application for the subject Unorthodox Gas Well Location. This well will have the S ½ or 320 acres of Section 11, T-21-S, R-22-E dedicated as it's standard spacing unit.

We are currently planning to drill and complete the subject West Indian 11 Federal Well No. 1 in the Indian Basin Morrow-West Pool at a location 2,134' FSL and 990' FEL, Unit Letter I of Section 11, T-21-S, R-22-E, Eddy County, New Mexico. This well's location is Unorthodox in that it is less than the required distance from the outer boundary of the proration unit.

As indicated by the attached Plats, Commercial and Vicinity Maps, this well's location was moved 154' further North from the originally proposed standard location upon request by the BLM. This was done to reduce the amount of cut and fill necessary for construction of this wellsite, drilling pad and its access and thus alleviate the potential of changing the drainage and runoff patterns in the area and causing further erosion of the topography. The resulting Unorthodox Location is only encroaching upon ourselves or the inner spacing unit's boundary line, and thus should not violate anyone's correlative rights.

A copy of this letter and attachments are being furnished by Certified Mail to offset operators and applicable Working Interest Owners as their notice of this application and to inform them that they have 20 days from receipt of this application by the OCD in which to submit, in writing, any objections to this application to the OCD in Santa Fe, New Mexico. A copy is also being furnished to the New Mexico State Land Office and the BLM for their records.



Pure Resources, L. P. requests your consideration and approval of this administrative Unorthodox Gas well location to comply with BLM's request and reduce any adverse impact to the surface topography while still protecting correlative rights. Attached is an Offset Operators List, C-102 Plat, Commercial, Vicinity and other maps. If you have any questions or require any further information concerning this application, please contact me at (432) 498-8662 or e-mail me at abohling@PureResources.com

Sincerely yours,

Alan W. Bohling Regulatory Agent

PURE RESOURCES, L. P. West Indian 11 Federal Well No. 1

Non-Standard Location Application Indian Basin Morrow-West Pool 2,134' FSL & 990' FEL UL I, Section 11, T-21-S, R-22-E Eddy County, New Mexico

OFFSET OPERATORS

ARCO Permian 200 Westlake Park Blvd., Rm 266 Houston, Texas 77079

The Allar Company P. O. Box 1567 Graham, Texas 76450

BHP Petroleum (Americas), Inc. 1360 Post Oak Blvd., Ste. 500 Houston, Texas 77056

David H. Arrington Oil & Gas, Inc. P. O. Box 2071 Midland, Texas 79702

Maralo, LLC P. O. Box 832 Midland, Texas 79702

Yates Petroleum Corporation 105 S. 4th Street Artesia, New Mexico 88210

State of New Mexico

DISTRICT I P.O. Box 1980, Hobbs, NM 88241-1980

Energy, Minerals and Natural Resources Department

Form C-102 Revised February 10, 1994

DISTRICT II P.O. Drawer DD, Artesia, NM 86211-0719

DISTRICT IV

OIL CONSERVATION DIVISION P.O. Box 2088

Submit to Appropriate District Office State Lease - 4 Copies
Fee Lease - 3 Copies

DISTRICT III 1000 Rio Brazos Rd., Aztec, NM 87410 Santa Fe, New Mexico 87504-2088

P.O. BOX 2066, SANTA FE, N.M. 67504-208	WELL LOCATION AND	ACREAGE DEDICATION PLAT	☐ AMENDED REPORT
API Number	Pool Code 79020	Pool Name INDIAN BASIN MORROW-WEST	
Property Code	Pro	Well Number	
	WEST INDIA	N 11 FEDERAL	1
OGRID No.	•	rator Name	Elevation
150628	PURE RES	SOURCES, L.P.	4196'

Surface Location

UL or lot No.	Section	Township	Range	Lot Idn	Feet from the	North/South line	Feet from the	East/West line	County
·. I	11	21-S	22-E		2134'	SOUTH	990'	EAST	EDDY

Bottom Hole Location If Different From Surface

UL or lot No.	Section	Township	Range	Lot Idn	Feet from the	North/South line	Feet from the	East/West line	County
Dedicated Acres	Joint o	r Infill Co	nsolidation	Code Or	der No.		<u> </u>	L	L
320					·				

NO ALLOWABLE WILL BE ASSIGNED TO THIS COMPLETION UNTIL ALL INTERESTS HAVE BEEN CONSOLIDATED OR A NON-STANDARD UNIT HAS BEEN APPROVED BY THE DIVISION

 NDARD CHIT HAS BEEN ATTROVED BY TH	
GEODETIC COORDINATE NAD 27 NME Y = 542573.5 N X = 396759.3 E LAT.= 32'29'28.32'N LONG.= 104'40'05.41'W	OPERATOR CERTIFICATION I hereby certify the the information contained herein is true and complete to the best of my knowledge and belief. Signature Joe T. Janica Printed Name Agent Title 11/10/03 Date
4201.5' 600' 4167.4'	SURVEYOR CERTIFICATION I hereby certify that the well location shown on this plat was plotted from field notes of actual surveys made by me or under my supervison and that the same is true and correct to the best of my belief. October 15, 2003 Date Surveyed

PURE RESOURCES, L. P. West Indian 11 Federal Well No. 1

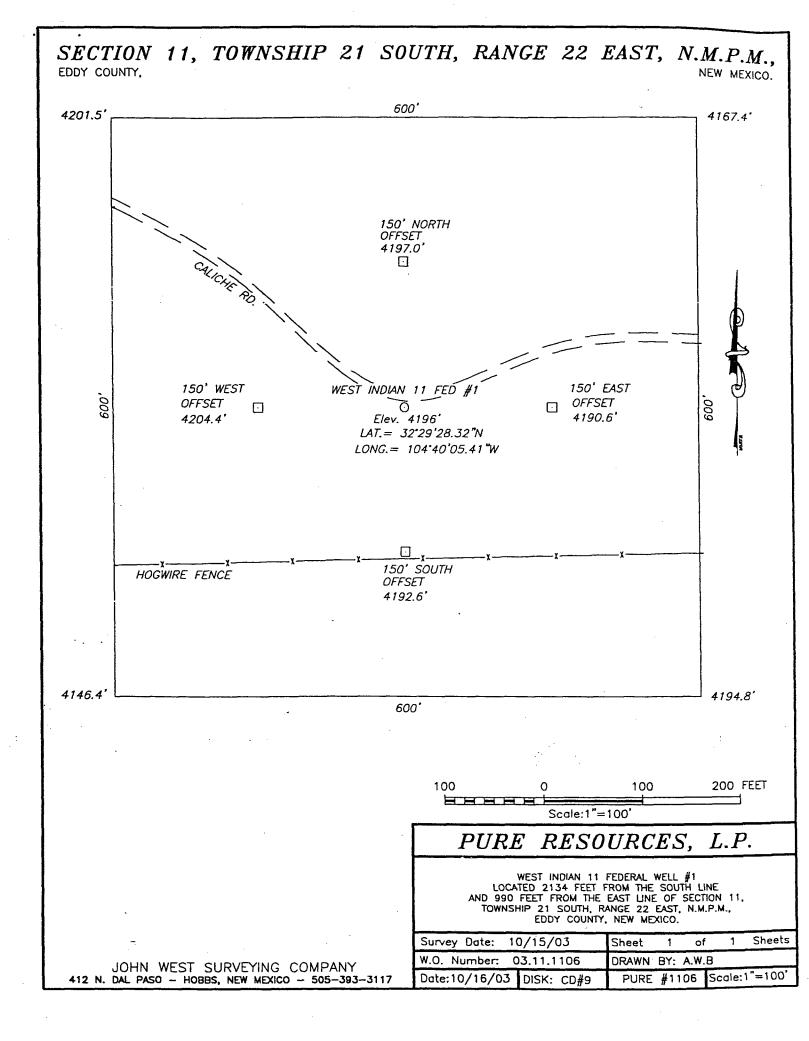
Non-Standard Location Application Indian Basin Morrow-West Pool 2,134' FSL & 990 FEL UL I, Section 11, T-21-S, R-22-E Eddy County, New Mexico

COMMERCIAL MAP

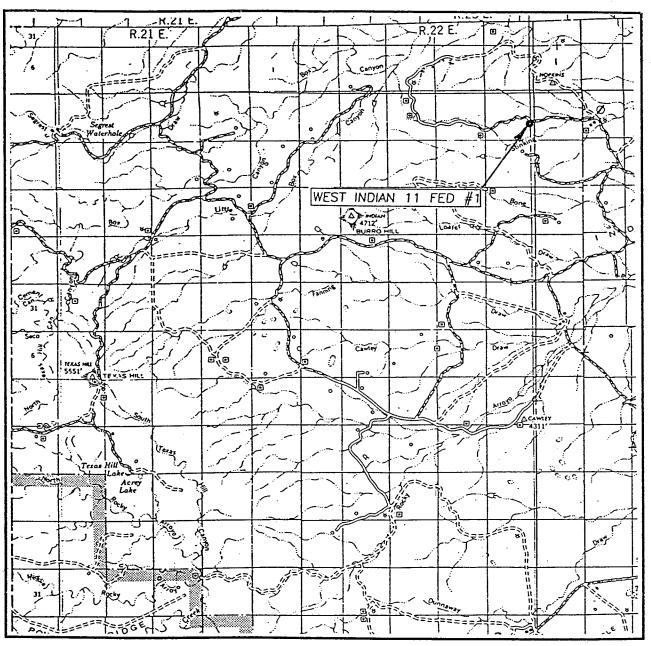
	Yotes Pet, etcl Yotes Pet Typtes Pet, etcl Luxe Fed. ** ** ** ** ** ** ** ** ** ** ** ** **	forth 4 Moralo Moralo 1 2 NW. Indian Bosin-	Yales Pet, etal Atl. Richfield Kerr-HcGer Fed. 10514
	Şī	Allar Co. (Morrow Disc) Fill 20 131 (Abo Disc PA'd 10-62-82	- Î
	u S	State	U.S .
Yai	les Pel, elol : Yates Pet, etal	Pure Resources, L.P.	Ællar Coʻʻ
		30 0 3 33 V	Yates Pet. N.W. Indian Bosin 10 9353 \ 12 J/Acrsg
	Yales Pet, etal () () () () () () () () () (edynakaiy maa	12-31-76 12 Jun 2 11
E	BHP Pet. (Americas) Inc.	Yates PAU 8-1-93 Hilliard-Fed. PAU 8-1-93 Arrington OEG	Pure Resources, L.P.
		Youe, lack Hilliand red (2001) KIRFOOD (2001) KUNTE (21) LANGE (2015) Bull Pagna be feefed	\$tinking 13 prometo. 1310 10910 0/A 3-11-80
Proposed Well - D&A'd Othe	r Well	Arrington DIAGILES REST OF THE PROPERTY OF TH	ON STATE
⊕ D&A'd Morr	,	•	

Shut-in Marrow Producer

O Bone Tank Draw; Wolfcamp Prodi



VICINITY MAP



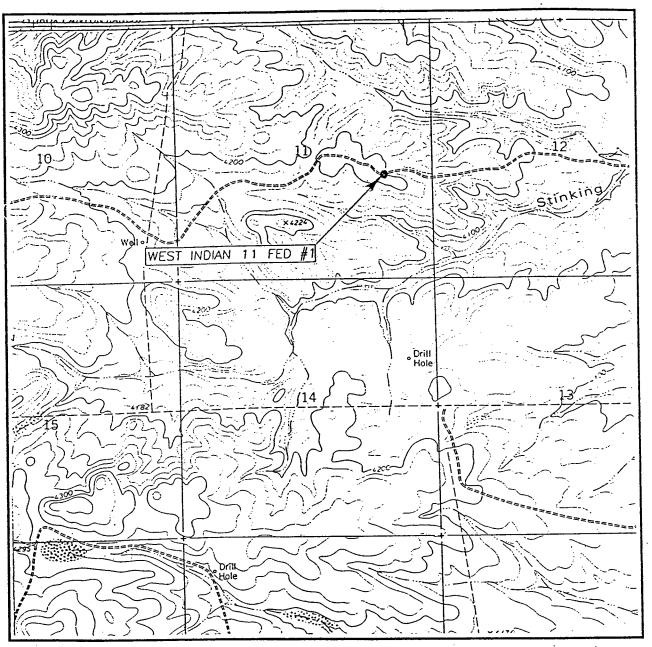
SCALE: 1" = 2 MILES

SEC. <u>11</u>	TWP. <u>21-S</u>	RGE. <u>22-E</u>				
SURVEY	N.M.P.M.					
COUNTY	EDDY					
DESCRIPTION 2134' FSL & 990' FEL						
ELEVATION4196'						
OPERATOR <u>PURE RESOURCES, L.P.</u>						
LEASE WE	ST INDIAN 11	FEDERAL				

JOHN WEST SURVEYING HOBBS, NEW MEXICO (505) 393-3117



LOCATION VERIFICATION MAP



SCALE: 1" = 2000'

CONTOUR INTERVAL: 20' CAWLEY DRAW, N.M.

SEC TW	P. <u>21-S</u>	RGE. <u>22-E</u>			
SURVEY	N.M.P.M.				
COUNTY	EUUT				
DESCRIPTION 21.	34' FSL &	c 990' FEL			
ELEVATION	4196)			
•					
OPERATOR P	URE RESC	OURCES, L.P.			
LEASE WEST	INDIAN 1	1 FEDERAL			
U.Ś.G.S. TOPOGRAPHIC MAP					
CAWLEY DRAI		VI			

JOHN WEST SURVEYING HOBBS, NEW MEXICO (505) 393-3117

Stogner, Michael

From:

Bohling, Alan [ABohling@PureResources.com]

Sent:

Wednesday, March 17, 2004 7:46 AM

To:

mstogner@state.nm.us

Subject: Inquiry on Status of NSL Applications

Dear Mr. Stogner,

I am sending you this e-mail to check up on status of three NSL applications I've sent to you. They are:

Well Name

OCD Delivery Date

Approx. End of 20 Day

Notification Period

Catclaw Draw Unit No. 18

02/13//04

03/04/04

West Indian-11 Federal No. 1 02/23/04

Stinking Draw Federal No. 1

02/27/04

03/18/04

I can presently only see the Catclaw Draw Unit No. 18 as very near approval now and have thus informed my anxious engineer accordingly. Apparantly they have a rig scheduled to move onto these wells on or about the last week of this month or first week of April, 2004. My apologies for pestering you on this, but also wanted to be sure that these applications are complete and with no problems as per your initial reviews. The Catclaw Draw No. 18's NSL is due to geology; the West Indian 11 Federal No. 1 was moved to satisfy a BLM request and the Stinking Draw Federal No. 1 is a re-entry into an existing wellbore, but whose actual location changed due to re-survey. Hopefully these are routine and don't present any problems.

Thank you for your time, patience and consideration of this e-mail request.

Sincerely,

Alan

Alan W. Bohling

Pure Resources, L.P. (915) 498-8662 phone (915) 686-7962 fax abohling@pureresources.com

This email has been scanned by the MessageLabs Email Security System. For more information please visit http://www.messagelabs.com/email