CTB 9.4.95

Midland Division
Exploration Production

Conoco Inc. 10 Desta Drive, Suite 100W Midland, TX 79705-4500 (915) 686-5400

August 10, 1995

Mr. William J. LeMay State of New Mexico Oil Conservation Division 2040 S. Pacheco Santa Fe, NM 87504

Request for Surface Commingling and Off-Lease Storage of Production from the Langlie Mattix 7 Rivers Oil and Gas Pool for the Stevens A-35 #3 and Stevens B-35 #1 Wells at the Stevens B-35 Tank Battery located in Unit P, Sec. 35, T-23S, R-36E, Lea County, New Mexico

Dear Mr. LeMay:

Conoco Inc. requests approval for surface commingling and off-lease storage of production from the Langlie Mattix 7 Rivers Oil and Gas Pool for its Stevens A-35 #3 and Stevens #1 wells located in Section 35, %-23S, R-36E as shown on the map in EXHIBIT A. The two separate leases are also identified by outline and legend.

EXHIBIT B is a list of the working and royalty interest owners in these two leases and wells. It shows that although the leases are separate, these interest owners are exactly the same as is the percentages of their participation in each lease. Therefore, there are no correlative rights issues associated with combining production from these leases and allocating them by well tests.

The following legal and production data is submitted for these wells:

Lease No.	Well Name		Location	
LC 030556A LC 030556B	Stevens A-35 Stevens B-35		•	35, T-23S, R-36E 35, T-23S, R-36E
Well Name		BOPD	<u>°API</u>	MCFGPD
Stevens A-35 #3 Stevens B-35 #1		2.5 2.4	34.0 34.5	1254 835

Since oil gravities are essentially the same, there will be no devaluation as a result of commingling these fluids.

The attached battery diagram, EXHIBIT C, is an accurate schematic of the proposed commingled facility.

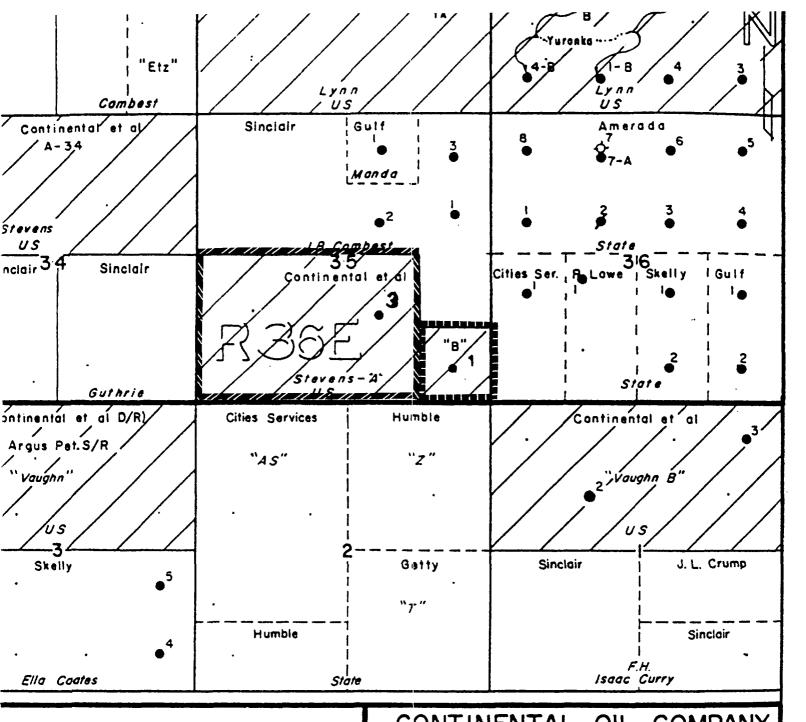
The working and royalty interest owners as shown in EXHIBIT B have been notified of this application by certified mail. Copies of the certified mail receipts are attached as EXHIBIT D. An application has also been filed with the Bureau of Land Management.


This proposed commingling of production is in the interest of conservation and will not result in reduced royalty or improper measurement of production. If there are further questions concerning this application contact Jerry W. Hoover at (915) 686-6548.

Very truly yours,

∕Jerry W. Hoover

Sr. Conservation Coordinator





APPLICATION TO SURFACE COMMINGLE STEVENS A-35 & B-35

LIST OF WORKING INTEREST OWNERS

STEVENS A-35 NO.3	WI (%)	
Conoco Inc.	25.00000	10 Desta Drive, Suite 100W Midland, TX 79705-4500
MWJR Petroleum	25.00000	2000 Post Oak Blvd., Suite 100 Houston, TX 77056-4403
Chevron USA Inc.	25.00000	P.O. Box 1635 Houston, TX 77251
James A Davidson	3.12500	P.O. Box 1932 Midland, TX 79702-1932
Doyle Hartman	21.87500	P.O. Box 10426 Midland, TX 79702-7426
STEVENS B-35 NO.1	WI (%)	
STEVENS B-35 NO.1 Conoco Inc.	WI (%) 25.00000	10 Desta Drive, Suite 100W Midland, TX 79705-4500
		Midland, TX 79705-4500
Conoco Inc.	25.00000	Midland, TX 79705-4500 2000 Post Oak Blvd., Suite 100 Houston, TX 77056-4403
Conoco Inc.	25.00000 25.00000 25.00000	Midland, TX 79705-4500 2000 Post Oak Blvd., Suite 100 Houston, TX 77056-4403 P.O. Box 1635 Houston, TX 77251

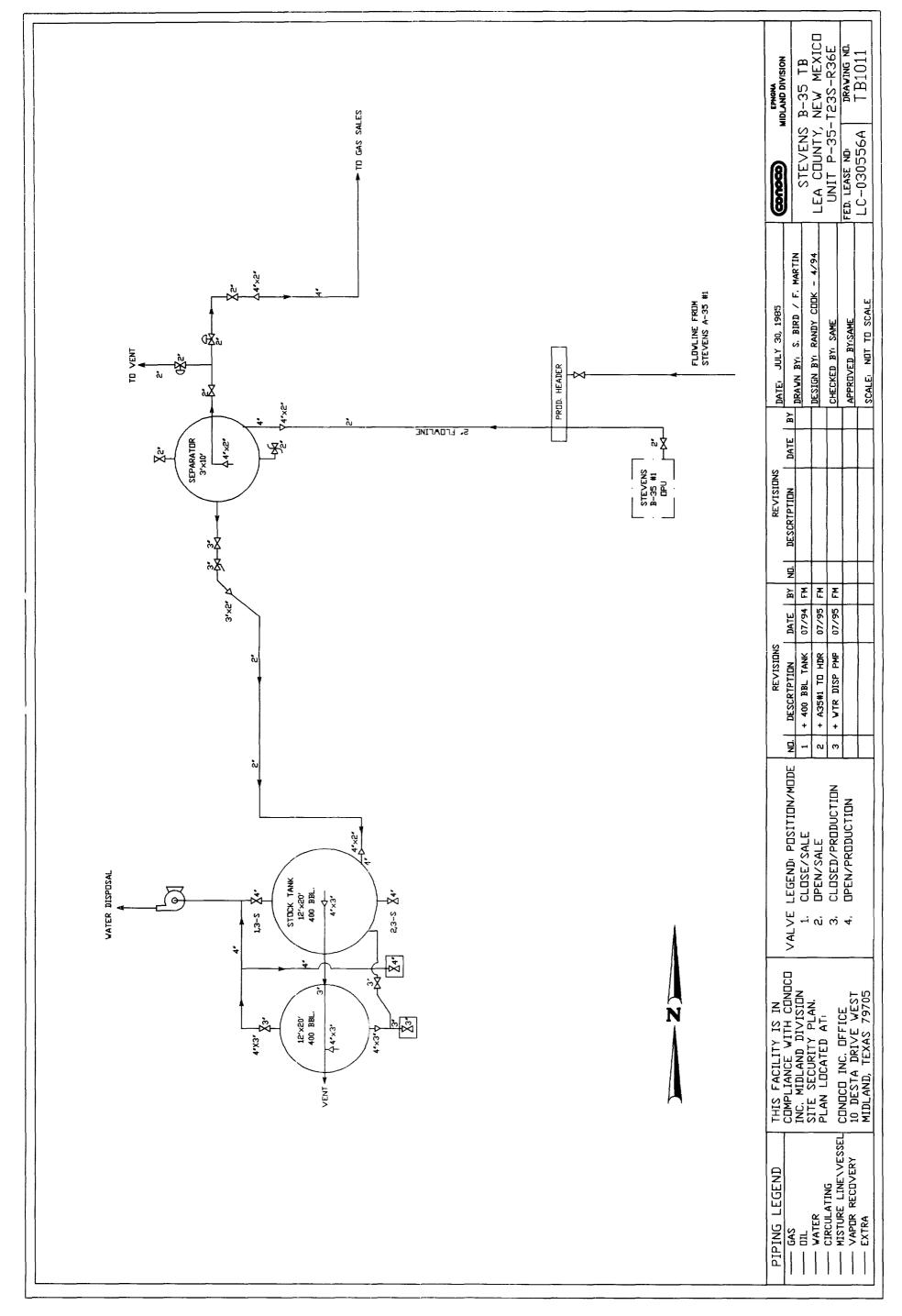
ROYALTY INTEREST OWNER

STEVENS A-35 NO.3:

Bureau of Land Management

STEVENS B-35 NO.1:

Bureau of Land Management



Z 111 000 209

Receipt for **Certified Mail**

No Insurance Coverage Provided Do not use for International Mail (See Reverse)

MWJR Petroleum 2000 Post Oak Blvd. Ste. 100 Houston, TX 77056-4403

	1			
	Certified Fee			
	Special Delivery Fee			
	Restricted Delivery Fee			
993	Return Receipt Showing to Whom & Date Delivered			
rch 1	Return Receipt Showing to Whom, Date, and Addressee's Address			
Ž,	TOTAL Postage & Fees	\$		
PS Form 3800, March 1993	Postmark or Date			
Form	8/10/32			
S				

Z 111 000 20A



Receipt for Certified Mail

No Insurance Coverage Provided MITED STATES Do not use for International Mail

Mr. Doyle Hartman 500 N. Main Midland, Texas 79701

		7
	Certified Fee	
	Special Delivery Fee	
	Restricted Delivery Fee	
1993	Return Receipt Showing to Whom & Date Delivered	
arch	Return Receipt Showing to Whom, Date, and Addressee's Address	
Š O	TOTAL Postage & Fees	\$
380	Postmark or Date	
PS Form 3800, March 1993	8 1017	5

Z 111 000 207



Receipt for **Certified Mail**

No Insurance Coverage Provided Do not use for International Mai (See Reverse)

Chevron USA Inc. P.O. Box 1150 Midland, TX 79702

	Certified Fee		
	Special Delivery Fee		_
	Restricted Delivery Fee		
993	Return Receipt Showing to Whom & Date Delivered		_
rich 1	Return Receipt Showing to Whom, Date, and Addressee's Address		
), Me	TOTAL Postage & Fees	\$	
380	Postmark or Date		
PS Form 3800, March 1993	8/10/9	5	
PS			

Z TYY DBD SYY



Receipt for Certified Mail

No Insurance Coverage Provided Do not use for International Mail (See Reverse)

Bureau of Land Management P.O. Box 1778 Carlsbad, NM 88220

	Certified Fee	
İ	Special Delivery Fee	
	Restricted Delivery Fee	
1993	Return Receipt Showing to Whom & Date Delivered	
rch '	Return Receipt Showing to Whom, Date, and Addressee's Address	
, M.	TOTAL Postage & Fees	\$
PS Form 3800, March 1993	Postmark or Date	

Z 111 000 210



Receipt for **Certified Mail**

No Insurance Coverage Provided Do not use for International Mail (See Reverse)

James A. Davidson P.O. Box 1932 Midland, Texas 79702

	Certified Fee	
	Special Delivery Fee	
	Restricted Delivery Fee	
993	Return Receipt Snowing to Whom & Date Delivered	
rch 1	Return Receipt Snowing to Whom, Date, and Addressee's Address	
,ĭ ≅	TOTAL Postage & Fees	\$
PS Form 3800, March 1993	Postmark or Date	5