	11/99 SUSPER		ENGINEER	BS	LOGGED		TYPE AMEND	PC
(	. /		ABOVE THIS I	INE FOR DIVISION USE			<u>,,_</u> ,_,	
		NEV	V MEXICO OIL - Engi	CONVERVA neering Bureau		SION		
			STRATIVE A	-	····	RSHEE	Γ	
Applicat	THIS COVERS	HEET IS MANDATO	RY FOR ALL ADMINISTRATIV	E APPLICATIONS FOR	EXCEPTIONS TO DIV	ISION RULES AND	REGULATIONS	
Дриса	[DHC-Dow [PC-F	[DD vnhole Com vool Commin WFX-Wate [SWD-	n-Standard Proratio -Directional Drilling mingling] [CTB-Le Igling] [OLS-Off-Lu rflood Expansion] Salt Water Disposa Inced Oil Recovery	j] [SD-Simulta ase Commingli ease Storage] [PMX-Pressure al] [IPI-Injectio	neous Dedica ing] [PLC-Po [OLM-Off-Lea e Maintenance n Pressure Inc	ition] ol/Lease Co ase Measur e Expansion crease]	ement] ]	
[1]	TYPE OF A [A]		<b>ION - Check Th</b> - Spacing Unit - Dir	ectional Drilling		-	Y 2 1 1299	
	Chec [B]		for [B] or [C] Jling - Storage - Ме Пств Пг				··· • • • • • • • • • • • • • • • • • •	•
	[C]		- Disposal - Pressu	Ire Increase - E SWD IPI				
[2]	NOTIFICAT [A]	_	UIRED TO: - C orking, Royalty or C				Does Not App	oly
	[B]	☐ Off	set Operators, Lea	seholders or Si	urface Owner			
	[C]	🗌 Apı	plication if One Wh	ich Requires Pi	ublished Lega	I Notice		
	[D]		tification and/or Co Bureau of Land Management -					
	[E]		all of the above, P				ched, and/or,	
	[F]	🗌 Wa	ivers are Attached					
[3] Lee R. <sup>1</sup>	I hereby certif Rules and Re for administra verify that all i included. I ur application pa	y that I, or p gulations of tive approva interest (WI, inderstand th	TA SUBMITTEE ersonnel under my the Oil Conservation al is accurate and c RI, ORRI) is comm at any omission of med with no action to Note: State	supervision, ha on Division. Fu omplete to the non. I further ve data, informatio taken. ment must be completed	ave read and orther, I assert best of my kno erify that all ap on or notificatio	complied wi that the atta owledge and oplicable AF on is cause	ith all applicable ached application d where applicable PI Numbers are to have the	
	Type Name		nature	Title	ing manager		<u></u>	

## 2000 POST OAK BOULEVARD / SUITE 100 / HOUSTON, TEXAS 77056-4400

CORPORATION

(713) 296-6000

May 18, 1999

State of New Mexico Oil Conservation Division 2040 S. Pacheco Santa Fe, New Mexico 87505

Re: Administrative Order PC-981 Owen 'B' Lease Sec. 34, T21S-R37E Lea County, New Mexico

Apache Corporation proposes to amend the referenced Surface Commingling Permit to include additional pools.

To support this request we have attached the following:

- 1) Tabulation of wells indicating the current producing pool, average daily production rates and API gravity of each pool.
- 2) The expected gravity is 38.2 and value of commingled production is 48 BOPD. The actual value of commingled production will not be less than the sum of production from each source. Allocation of production from each pool will be based on monthly well tests.
- 3) Production Facilities diagram
- 4) Plat of Owen 'B' lease
- 5) Copy of letter sent to Royalty Interest Owners and list of same.

If you have any questions regarding this application, please contact me at 713-296-6338. Thank you.

Sincerely,

**APACHE CORPORATION** 

Do ratest

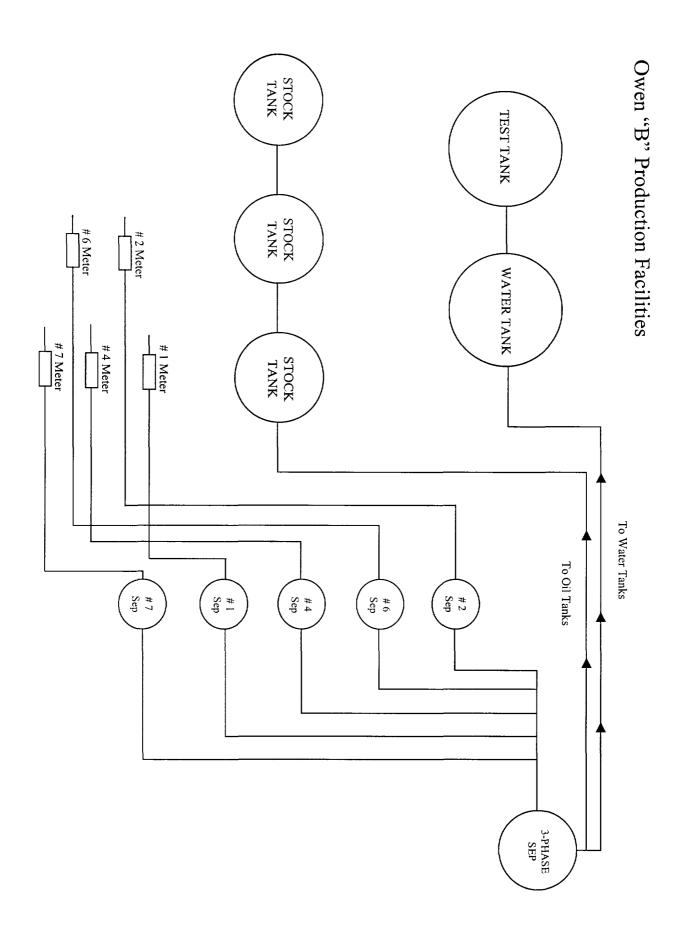
Debra J. Anderson Engineering Technician

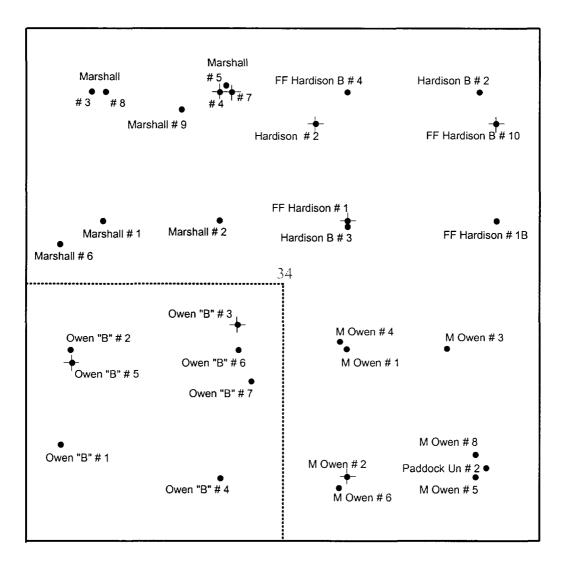
Attachments


cc: State of New Mexico Oil Conservation Division District I 1625 N. French Drive Hobbs, New Mexico 88240

## OWEN 'B' LEASE BLINEBRY OIL & GAS / TUBB OIL & GAS / DRINKARD WANTZ ABO / PENROSE; SKELLY-GRAYBURG POOLS

Well No.	Pool	<u>Status</u>	Avg. <u>BOPD</u>	API <u>Gravity</u>
1	Blinebry O&G	Active	0	
2	<ul> <li>Drinkard</li> <li>Tubb O&amp;G</li> </ul>	Active Active	3 0	38.2
3	Drinkard	P&A		
4	Blinebry O&G Drinkard	Active Active	1 3	38.2 38.2
5	Eunice	P&A		
6	Tubb Drinkard Wantz ABO	Active Active Active	0 1 3	38.2 38.2
7	Penrose; Skelly-Grayburg	Active	37	38.7







2000 POST OAK BOULEVARD / SUITE 100 / HOUSTON, TEXAS 77056-4400

(713) 296-6000

May 18, 1999

Royalty Interest Owners

Re: Administrative Order PC-981 Owen 'B' Lease Sec. 34, T21S-R37E Lea County, New Mexico

Attached please find an application to amend the referenced Surface Commingling Permit to add additional pools that Apache Corporation has filed with the New Mexico Oil Conservation Division. If you have an objection to this application, you must notify the OCD in writing within 20 days from the date of this letter.

Sincerely,

**APACHE CORPORATION** 

Debra J. Anderson Engineering Technician

Attachment

cc: New Mexico Oil Conservation Division 2040 S. Pacheco Santa Fe, New Mexico 87505

## OWEN 'B' LEASE ROYALTY INTEREST OWNERS

James A Bryant 8204 Indigo Ct NE Albuquerque, New Mexico 87122 Certified Rcpt # 116 148 759

Geraldine Osborn P O Box 1285 Jal, New Mexico 88252 Certified Rcpt # 116 148 760

Johnny Mack Owens P O Box 1013 Jal, New Mexico 88252-1013 Certified Rcpt # 116 148 761

Delrose Scott 2000 N Fowler Hobbs, New Mexico 88240-2803 Certified Rcpt # 116 148 762 Stephens Family Trust Rt 1, Box 56A Paden, Oklahoma 74860-9746 Certified Rcpt # 116 148 763

Wayne Collier Stephens 910 Fountain Dr Carlsbad, New Mexico 88220-3086 Certified Rcpt # 116 148 764

William Owen Stephens P O Box 115 Eunice, New Mexico 88231-0115 Certified Rcpt # 116 148 765

Toussaint Family 1989 Trust 1525 Star Way Reno, Nevada 89511-8691 Certified Rcpt # 116 148 766