AMEND PLC 7/14/98

Mid-Continent Region Production United States




P.O. Box 552 Midland, TX 79702-0552 Telephone 915/682-1626

June 22, 1998

New Mexico Oil Conservation Division Attn: Mr. Ben Stone 2040 South Pacheco Santa Fe, NM 87505

RE: Amend PLC-124

Dear Mr. Stone:



Marathon Oil Company requests that Commingling Order PLC-124 be amended to allow the liquid hydrocarbon production from the Indian Hills State Com Lease in Section 36, T-20-S, R-24-E, to be stored in the tanks at the MOC Central Battery located in Unit Letter D of Section 1, T-21-S, R-23-E. The Indian Hills State Com, Lease No. E-10083, has a separator located at each well so the production will be measured on lease and then transported via pipeline to the central facility for storage and sales. This lease produces from the South Dagger Draw Upper Penn Pool. PLC-124 authorizes the surface commingling of production from the Indian Basin Upper Penn (Associated-33685) Pool and the South Dagger Draw Upper Penn (Associated-15475) Pool. A copy of this order is attached.

Attached is a more detailed description of the proposed operation and allocation of production, a map of the area, and flow diagrams of the facilities and equipment involved. All interest owners have been notified of Marathon's intentions by certified mail. A copy of the letter and a list of the interest owners are attached.

Sincerely,

A. B. Schoffmann

Indian Basin Asset Manager

3 Schol

ABS/vll\m:\wperfect\ihscnibu11\ocdltr.wpd

Attachments

REQUEST FOR AMENDMENT TO PLC-124 ADDING INDIAN HILLS STATE COM LEASE SOUTH DAGGER DRAW FIELD EDDY COUNTY, NEW MEXICO

Production Allocation - Well

OIL AND WATER

Daily gross production for the consolidated facility will be based on daily oil sales and daily tank gauges.

Production=Oil sales + Tank Gauge Change

Daily oil and water production will be allocated back to each well based on its daily oil meter readings.

Production Facilities

There is a three-phase separator at each wellsite. Oil production will be metered through a turbine meter. Taps will be installed to accommodate meter proving.

Water production will be metered utilizing turbine meters. Taps will be installed on the water meters to accommodate meter proving.

After separation the oil from these wells will be transported to the MOC central tank battery, located in Unit letter D of Section 1, T-21-S, R-23-E. The water will be sent directly to the Indian Hills State Com #7 SWD well for disposal.

Production Facilities - Consolidated Battery

Oil production delivered to the consolidated battery will be further processed through the heater treater prior to storage at the tank battery. Sales will be accomplished through a LACT meter per prior approval.

Gas production delivered to the consolidated facility will be compressed, further processed through a dehydrator, and transported through a common trunkline to the Indian Basin Gas Plant. After processing, the gas and NGLs will be measured and sold at the tailgate of the plant.

The production from each pool will continue to be separately metered prior to commingling. Production from all the other leases will continue to be allocated to each well and lease by well tests.

FORM APPROVED Form 3160-5 **UNITED STATES** Budget Bureau No. 1004-0135 DEPARTMENT OF THE INTERIOR (June 1990) Expires: March 31, 1993 **BUREAU OF LAND MANAGEMENT** 5. Lease Designation and Serial No. <u>SEE ATTACHMENTS</u> SUNDRY NOTICES AND REPORTS ON WELLS 6. If Indian, Allottee or Tribe Name Do not use this form for proposals to drill or to deepen or reentry to a different reservoir. Use "APPLICATION FOR PERMIT - " for such proposals 7. If Unit or CA, Agreement Designation SUBMIT IN TRIPLICATE INDIAN HILLS STATE COM 1. Type of Well 8. Well Name and No. Oil Well SEE ATTACHMENT 2. Name of Operator Marathon 0il Company 9. API Well No. 3. Address and Telephone No P.O. Box 552 Midland, TX 79702 915/682-1626 10. Field and Pool, or exploratory Area 4. Location of Well (Footage, Sec., T., R., M., or Survey Description) South dagger draw upper penn <u>& INDIAN BASIN UPPER PENN</u> Sections 1, 2, 3, 10, 11, 12 of T-21-S, R-23-E and 11. County or Parish, State Section 36 of T-20 1/2-S, R-23-E and Section 36 of T-20-S, R-24-E **EDDY** CHECK APPROPRIATE BOX(s) TO INDICATE NATURE OF NOTICE, REPORT, OR OTHER DATA 12. TYPE OF ACTION TYPE OF SUBMISSION Notice of Intent Abandonment Change of Plans Recompletion New Construction Subsequent Report Non-Routine Fracturing Plugging Back Casing Repair Water Shut-Off Final Abandonment Notice Conversion to Injection Altering Casing SURFACE COMMINGLE Dispose Water (Note: Report results of multiple completion on Well Completion or Recompletion Report and Log form.) 13. Describe Proposed or Completed Operations (Clearly state all pertinent details, and give pertinent dates, including estimated date of starting any proposed work. If well is directionally drilled give subsurface locations and measured and true vertical depths for all markers and zones pertinent to this work.)*

As required by 43 CFR 3162.7-2 and Onshore Oil and Gas Order No. 4, Marathon Oil Company is requesting approval of off-lease storage and sales and surface commingling of liquid hydrocarbon production.

Surface commingling, off-lease measurement & storage, and use of a LACT unit were originally approved for the MOC Central tank battery 10/5/94.

A form along with maps and schematics are attached showing the leases and wells addressed by this request, and the equipment which will be utilized. Also, a copy of the NMOCD's PLC-124 is attached for your convenience.

14. I hereby certify the the foregoing is true to corre Signed	Title Engineer Technician	Date 6/22/98
(This space for Federal or State office use)		
Approved by	Title	Date

Title 18 U.S.C. Section 1001, makes it a crime for any person knowingly and willfully to make to any department or agency of the United States any false, fictitious or fraudulent statements or representations as to any matter within its jurisdiction

CRA BLM FORMAT

APPLICATION FOR SURFACE COMMINGLING OFF LEASE MEASUREMENT, STORAGE AND ALTERNATIVE MEASUREMENT APPROVAL

To: Bureau of Land Management

P.O. Box 1778

Carlsbad, New Mexico 88220-1778

<u>Marathon Oil Company</u> is requesting approval for Surface Commingling and Off Lease Storage of hydrocarbon production from the following formation and well(s) on State and Federal Lease(s) listed below:

INDIAN HILLS STATE COM LEASE: E-10083 SECTION 36, T20S, R24E SOUTH DAGGER DRAW UPPER PENN POOL

				API		
Well		LEASE		Grav		API NO.
No.	$\mathbf{U}\mathbf{L}$	NUMBER	BOPD	<u>60°F</u>	MCFD	<u>30-015</u>
1	\mathbf{G}	E-10083	S.I.			
3	D	E-10083	26	46.5	327	27168
4	E	E-10083	25	46.5	317	27235
5	L	E-10083	31	42.3	603	27433
6	K	E-10083	48	42.8	480	27456
8	M	E-10083	34	42.2	708	27486

Marathon would like to commingle this production with the commingled production at the MOC Central Tank Battery located in Unit Letter D of Section 1, T-21-S, R-23-E. The following leases currently produce into this central facility:

Lease	API			
<u>Name</u>	BOPD	<u>Grav.</u>	MCFD	
MOC Federal	297	42	12,916	
North Indian Basin Unit	1,496	43	22,130	
Bone Flats Federal	732	42.3	1,926	
Comanche Federal "3"	17	47	8,876	
Stinking Draw	157	42.2	2,498	

Lease numbers and locations of these leases are as follows:

North Indian Basin Unit (Including Com #NM-SW 242)

Lease Numbers: N

NM-0487-B, NM-05608, NM-05551, NM-05551-B, NM-SW242, and State

Leases E-7906 and E-10170

Description:

Section 2, S/2 Section 3, Section 10 and Section 11, T-21-S, R-23-E

Comanche Federal Lease (Including Com # NM-SW 242)

Lease Numbers:

NM-04827-B, NM-34623, and NM-0384623

Description:

N/2 of Section 3, T-21-S, R-23-E

Bone Flats Federal "12" Lease

Lease Numbers:

NM-05608, NM-81677, and NM-05551-A

Description:

Section 2, T-21-S, R-23-E

MOC Federal Lease

Lease Numbers:

NM-04827-B

Description:

Section 1, T-21-S, R-23-E

Stinking Draw Lease

Lease Numbers:

State Leases K-1877 and E-10169-1

Description:

Section 36 T-201/2-S, R-23-E

The proposed operation is shown in detail on the attached diagrams. A map is enclosed showing the lease numbers and location of all leases and wells that will contribute production to the commingling/common storage facility. All unitized/communitized areas and producing zones/pools are also clearly illustrated. Schematic diagrams are also attached which clearly identify all equipment that will be utilized.

The production from the Indian Hills State Com Lease is measured at each well site using a 3-phase separator. After separation, it is proposed to transport the oil production, via pipeline, to the Storage and Measurement facility (MOC Central tank battery). The oil will be further processed through the heater treater prior to storage at the tank battery. The gas is compressed and transported to the MOC Central tank battery. The water production will be sent directly to the Indian Hills State Com #7 SWD well for disposal.

The Storage and Measurement facility is located at UNIT Letter "D", Section 1, T-21-S, R-23-E, Eddy County, New Mexico. A satellite separation and measurement facility is located at UL "O", Sec. 2, T21S, R23E. The BLM will be notified of any change in facility location. Gas is measured using allocation meters. It is then transported to the Indian Basin Gas Plant (SW/NE, Section 23, T21S, R23E) by pipeline. After processing, the gas and NGLs are metered at the tail-gate of the plant and sold. Liquid hydrocarbon production and water will be measured using turbine meters per prior approvals. These meters are proved on a regular schedule. Oil is then sold through a LACT unit. All production will be allocated to wells based on monthly well tests and the previously approved methods of lease allocation. The working interest owners have been notified of this commingling proposal.

The proposed commingling of production is in the interest of conservation and will not result in reduced royalty or improper measurement of production. The proposed commingling is necessary for continued operation of the above referenced State Lease.

We understand that the requested approval will not constitute the granting of any right-of-way or construction rights not granted by lease instrument and, we will submit within 30 days an application for right-of-way to the BLM's Realty Section in your office if we have not already done so.

Additional wells require additional commingling approvals.

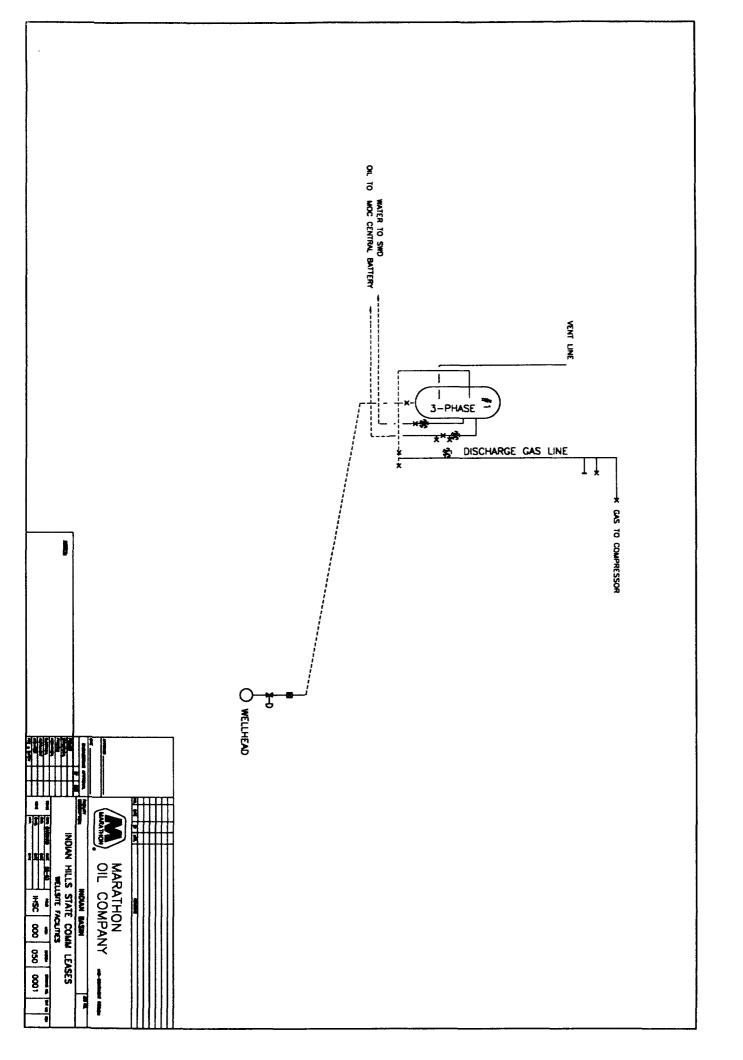
Signature

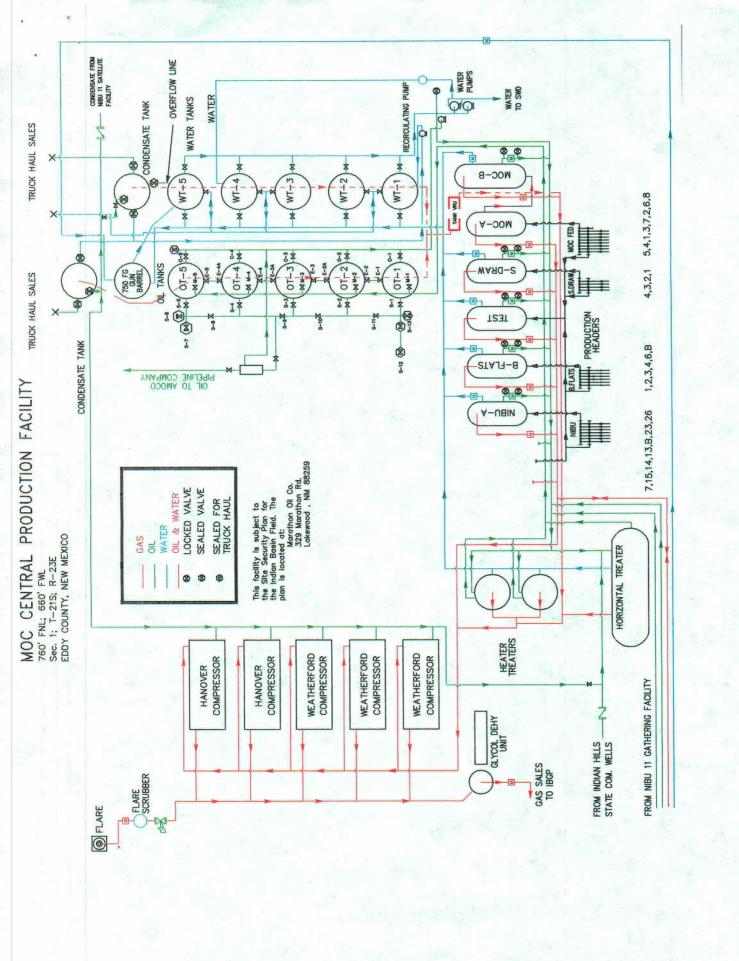
Name: A. B. Schoffmann

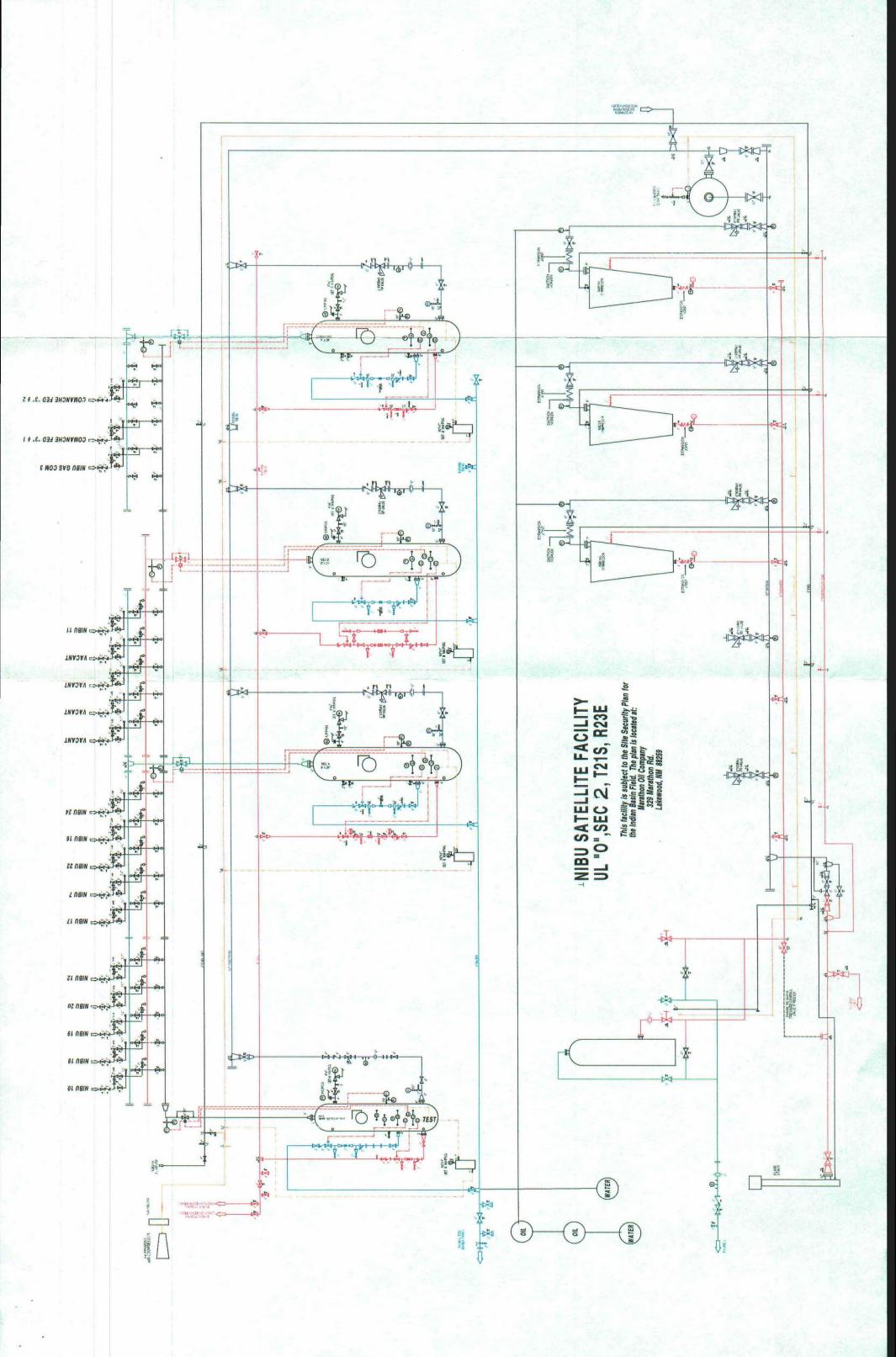
a.s. Solut

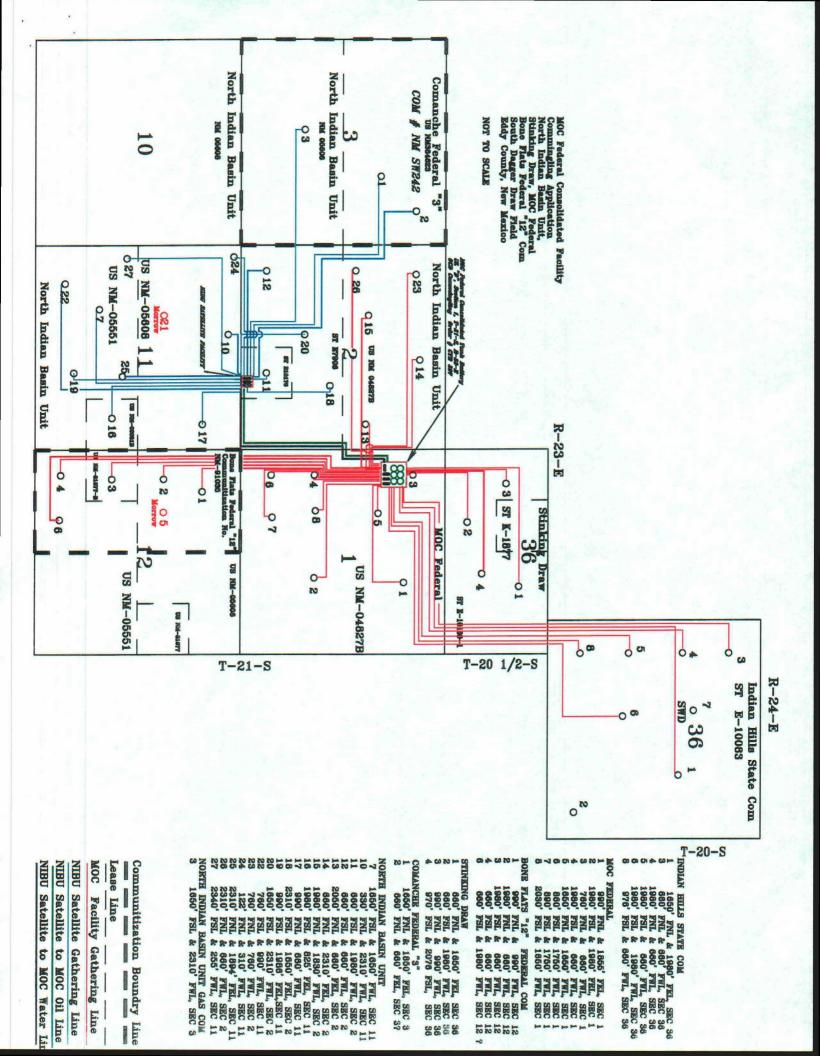
Title: Indian Basin Asset Team Manager

Date: June 22, 1998









Babarwell Bizle	29	tates M	Pet, etal	32Mi+ 045275 Vares	24
	Tesoro	Ener. V24 141025	45 775	3 AGN Vogel	7 Yates (Sund) 3536 1 30 (Sund) 191 (Sund) 1
Yat's Pet Yaj 76933 5 16 92	U 5.	Yares Peri eral 6 1 - 94 81893 7.22 (5	J S CC Foster 4	20.93 °Stor	horn-Fed." U.S. U.S.
Yates Pet etal 11.1.93 76939 16.00	Yates Pet., etal 2 · 1 · 95 V · 3223 112 50 Yates etal	Yates Pet, etal Yates	Pet etal Conoco Pet et de MBP 14.20.	701 Conoco 93 93 345276	HBC N2 A 5098 HBC N48813
	32	33	34 Conoco Preston- Fed T09750	35	HBC N.2 0488813 1 1 1 1 1 1 1 1 1 1 1 1 1 1 1 1 1 1
Pogo 7 · 1 · 96 66 2 63 Ma	-C Atlantic (Bell Pet.) State TD 9253 DA 5-9-64		Std.of Tex (R.C.)	Hanks)	4919 Comeron 2 F
5. ,	State State	u S.	Smith-Fed Pres TOT846 C sco	On Fed.	to 35 Course & V
et., etal	Mega + 31 71 71 71 71 71 71 71 71 71 71 71 71 71	Conodo 2' 045276	Conoco Conoco Para Santa	Marathan Mensante	34.42 22/33.68 21/33.47 20/33.30 19 31.63 4 31.1
State	us. 20 ½	23 0.5	Coneco Frestyn-Fred. Superior M.I. Fred 73 (1973)	1879 State	Central Res.incl Graham Rc
Yates Pet. etal	Marathor Dulco Delta Pet HBP 0384625	Phillips 3 · 26 · 65(3)	Phillips 4 (65(3) 04827	Phillips 4. 1.65(9)	"Fed." cm. 2207950
5 1 · 92 51060	1839 57	23 CA 1930	H H BU	5722 to 76	5 19.80 13443.09 31 42 63 32t 13 1641 6 1641 6 1641 6 1641 6 1641 6 1641 6 1641 6 1641 6 1641 6 1641 6 1641 6 1641 6 1641 6 1641 6 1641 6 1641 6 1641 6 1641 6 1641 6 1641 6 1641 6 1641 6 1641 6 1641 6 1641 6 1641 6 1641 6 1641 6 1641 6 1641 6 1641 6 1641 6 1641 6 1641 6 1641 6 1641 6 1641 6 1641 6 1641 6 1641 6 1641 6 1641 6 1641 6 1641 6 1641 6 1641 6 1641 6 1641 6 1641 6 1641 6 1641 6 1641 6 1641 6 1641 6 1641 6 1641 6 1641 6 1641 6 1641 6 1641 6 1641 6 1641 6 1641 6 1641 6 1641 6 1641 6 1641 6 1641 6 1641 6 1641 6 1641 6 1641 6 1641 6 1641 6 1641 6 1641 6 1641 6 1641 6 1641 6 1641 6 1641 6 1641 6 1641 6 1641 6 1641 6 1641 6 1641 6 1641 6 1641 6 1641 6 1641 6 1641 6 1641 6 1641 6 1641 6 1641 6 1641 6 1641 6 1641 6 1641 6 1641 6 1641 6 1641 6 1641 6 1641 6 1641 6 1641 6 1641 6 1641 6 1641 6 1641 6 1641 6 1641 6 1641 6 1641 6 1641 6 1641 6 1641 6 1641 6 1641 6 1641 6 1641 6 1641 6 1641 6 1641 6 1641 6 1641 6 1641 6 1641 6 1641 6 1641 6 1641 6 1641 6 1641 6 1641 6 1641 6 1641 6 1641 6 1641 6 1641 6 1641 6 1641 6 1641 6 1641 6 1641 6 1641 6 1641 6 1641 6 1641 6 1641 6 1641 6 1641 6 1641 6 1641 6 1641 6 1641 6 1641 6 1641 6 1641 6 1641 6 1641 6 1641 6 1641 6 1641 6 1641 6 1641 6 1641 6 1641 6 1641 6 1641 6 1641 6 1641 6 1641 6 1641 6 1641 6 1641 6 1641 6 1641 6 1641 6 1641 6 1641 6 1641 6 1641 6 1641 6 1641 6 1641 6 1641 6 1641 6 1641 6 1641 6 1641 6 1641 6 1641 6 1641 6 1641 6 1641 6 1641 6 1641 6 1641 6 1641 6 1641 6 1641 6 1641 6 1641 6 1641 6 1641 6 1641 6 1641 6 1641 6 1641 6 1641 6 1641 6 1641 6 1641 6 1641 6 1641 6 1641 6 1641 6 1641 6 1641 6 1641 6 1641 6 1641 6 1641 6 1641 6 1641 6 1641 6 1641 6 1641 6 1641 6 1641 6 1641 6 1641 6 1641 6 1641 6 1641 6 1641 6 1641 6 1641 6 1641 6 1641 6 1641 6 1641 6 1641 6 1641 6 1641 6 1641 6 1641 6 1641 6 1641 6 1641 6 1641 6 1641 6 1641 6 1641 6 1641 6 1641 6 1641 6 1641 6 1641 6 1641 6 1641 6 1641 6 1641 6 1641 6 1641 6 1641 6 1641 6 1641 6 1641 6 1641 6 1641 6 1641 6 1641 6 1641 6 1641 6 1641 6 1641 6 1641 6 1641 6 1641 6 1641 6 1641 6 1641 6 1641 6 1641 6 1641 6 1641
5	Marathon HBP 05607 #6	Marathon Kau 3 to 5608	Marathan	Phillips 4 - 1 · 65 (3)	(Citation OE, O+86493 D. Fasken3.)
u s	1/02 's.s. No Indian Bosin Unit"	"No.Indian Basin Unit"	1680 Mensenie	04827 нви 59.92 5377	
	Marathon HBP 03607	Marathon . Hau	Stere 1 1 Bu Marathon	Marathon HBU	19-90 / Mansanto Phillips 4-22-2-5 15-19-56 12-1915 Yates 15-19-56 12-1915 Yates 15-19-19 15-4 Total Tot
Sendero Pet.	1102 NO.	INDIAN BASIN UNIT	1/0 / 2 3 8Mil	05608 1/0 / Yates Pet,et, 31677	39.8. 2 42.28 642.31 7 5 million 9 12.30.377 9 15 15 15 15 15 15 15 15 15 15 15 15 15
Chevron	Marathan Marathan Marathan (1987) 1989 1989 1989 1989 1989 1989 1989 198	18,32 MARATHON (OPER.		or Pet,eral Mora non March	Tis az 3 Marathan HBU 141
Sendero Pet. IR NE Sendero 066037 1-3-0 Sendero 020 30 Sendero 020 1-3-0 Sendero 020 1-3-0 Sendero 020 1-3-0 Sendero	4763 887VIII 4762 (Senta Fe Exel) 165°038 IMproviden indian 165°038 IMproviden 888°14 166°038 IMproviden 1887°14 8 U.S. Indian 158°6 1887°16 887VIII 4762 1887°16 1687°16 1687°16 1687°16 1687°16 1687°16 1687°16 1687°16 1687°16 1687°16 1687°16 1687°16 1687°16 1687°16 1687°16 1687°16 1687°16 1687°16 1687°16 1687°16 1687°16 1687°16 1687°16 1687°16 1687°16 1687°16 1687°16 1687°16 1687°16 1687°16 1687°16 1687°16 1687°16 1687°16 1687°16 1687°16 1687°16 1687°16 1687°16 1687°16 1687°16 1687°16 1687°16 1687°16 1687°16 1687°16 1687°16 1687°16 1687°16 1687°16 1687°16 1687°16 1687°16 1687°16 1687°16 1687°16 1687°16 1687°16 1687°16 1687°16 1687°16 1687°16 1687°16 1687°16 1687°16 1687°16 1687°16 1687°16 1687°16 1687°16 1687°16 1687°16 1687°16 1687°16 1687°16 1687°16 1687°16 1687°16 1687°16 1687°16 1687°16 1687°16 1687°16 1687°16 1687°16 1687°16 1687°16 1687°16 1687°16 1687°16 1687°16 1687°16 1687°16 1687°16 1687°16 1687°16 1687°16 1687°16 1687°16 1687°16 1687°16 1687°16 1687°16 1687°16 1687°16 1687°16 1687°16 1687°16 1687°16 1687°16 1687°16 1687°16 1687°16 1687°16 1687°16 1687°16 1687°16 1687°16 1687°16 1687°16 1687°16 1687°16 1687°16 1687°16 1687°16 1687°16 1687°16 1687°16 1687°16 1687°16 1687°16 1687°16 1687°16 1687°16 1687°16 1687°16 1687°16 1687°16 1687°16 1687°16 1687°16 1687°16 1687°16 1687°16 1687°16 1687°16 1687°16 1687°16 1687°16 1687°16 1687°16 1687°16 1687°16 1687°16 1687°16 1687°16 1687°16 1687°16 1687°16 1687°16 1687°16 1687°16 1687°16 1687°16 1687°16 1687°16 1687°16 1687°16 1687°16 1687°16 1687°16 1687°16 1687°16 1687°16 1687°16 1687°16 1687°16 1687°16 1687°16 1687°16 1687°16 1687°16 1687°16 1687°16 1687°16 1687°16 1687°16 1687°16 1687°16 1687°16 1687°16 1687°16 1687°16 1687°16 1687°16 1687°16 1687°16 1687°16 1687°16 1687°16 1687°16 1687°16 1687°16 1687°16 1687°16 1687°16 1687°16 1687°16 1687°16 1687°16 1687°16 1687°16 1687°16 1687°16 1687°16 1687°16 1687°16 1687°16 1687°16 1687°16 1687°16 1687°16 1687°16 1687°16 1687°16 1687°16 1687°16 1687°16 1687°16 1687°16 1687°16 1687°16 1687°16 1687°16 1687°16 1687°16 1687	aend 68 Mil Section 18 No Indian Basin Unit "	Marathon 7 HBP 169	1	U.S. 012534 18:105 18:205 15:205 15:205 15:205 15:205 15:205 15:205 15:205 15:205 15:205 15:205 15:205 15:205 15:205 15:205 15:205 15:205 15:205 15:205 15:205 15:205 15:205 15:205 15:205 15:205 15:205 15:205 15:205 15:205 15:205 15:205 15:205 15:205 15:205 15:205 15:205 15:205 15:205 15:205 15:205 15:205 15:205 15:205 15:205 15:205 15:205 15:205 15:205 15:205 15:205 15:205 15:205 15:205 15:205 15:205 15:205 15:205 15:205 15:205 15:205 15:205 15:205 15:205 15:205 15:205 15:205 15:205 15:205 15:205 15:205 15:205 15:205 15:205 15:205 15:205 15:205 15:205 15:205 15:205 15:205 15:205 15:205 15:205 15:205 15:205 15:205 15:205 15:205 15:205 15:205 15:205 15:205 15:205 15:205 15:205 15:205 15:205 15:205 15:205 15:205 15:205 15:205 15:205 15:205 15:205 15:205 15:205 15:205 15:205 15:205 15:205 15:205 15:205 15:205 15:205 15:205 15:205 15:205 15:205 15:205 15:205 15:205 15:205 15:205 15:205 15:205 15:205 15:205 15:205 15:205 15:205 15:205 15:205 15:205 15:205 15:205 15:205 15:205 15:205 15:205 15:205 15:205 15:205 15:205 15:205 15:205 15:205 15:205 15:205 15:205 15:205 15:205 15:205 15:205 15:205 15:205 15:205 15:205 15:205 15:205 15:205 15:205 15:205 15:205 15:205 15:205 15:205 15:205 15:205 15:205 15:205 15:205 15:205 15:205 15:205 15:205 15:205 15:205 15:205 15:205 15:205 15:205 15:205 15:205 15:205 15:205 15:205 15:205 15:205 15:205 15:205 15:205 15:205 15:205 15:205 15:205 15:205 15:205 15:205 15:205 15:205 15:205 15:205 15:205 15:205 15:205 15:205 15:205 15:205 15:205 15:205 15:205 15:205 15:205 15:205 15:205 15:205 15:205 15:205 15:205 15:205 15:205 15:205 15:205 15:205 15:205 15:205 15:205 15:205 15:205 15:205 15:205 15:205 15:205 15:205 15:205 15:205 15:205 15:205 15:205 15:205 15:205 15:205 15:205 15:205 15:205 15:205 15:205 15:205 15:205 15:205 15:205 15:205 1
atCalifornia Oil 36 TABP 36 Secost Odessa Nat'l WEST etal S/A	Combon Dou	Morathon Marathon	80628 Santo Fe Ener	Santa Fe Ener. HBP 76919	12.39 5 Morsanto Marathen Mara
AN BASIN UT.		1101 1681 CA 1941	100 Ouel 5259	5889	41.92 61 Boul
Odessa Cities Odessa Nati	Granam Roy. 16 More + hon	Marathon Marathon	U.Penn Disc Lomp 6-6-89	5893	No North Jos 12/6 HB 1/28 1/28 1/28 1/28 1/28 1/28 1/28 1/28 1/28 1/28 1/28 1/28 1/28 1/28 1/28 1/28 1/28 1/28 1/28 1/28 1/28 1/28 1/28 1/28 1/28 1/28 1/28 1/28 1/28 1/28 1/28 1/28 1/28 1/28 1/28 1/28 1/28 1/28 1/28 1/28 1/28 1/28 1/28 1/28 1/28 1/28 1/28 1/28 1/28 1/28 1/28 1/28 1/28 1/28 1/28 1/28 1/28 1/28 1/28 1/28 1/28 1/28 1/28 1/28 1/28 1/28 1/28 1/28 1/28 1/28 1/28 1/28 1/28 1/28 1/28 1/28 1/28 1/28 1/28 1/28 1/28 1/28 1/28 1/28 1/28 1/28 1/28 1/28 1/28 1/28 1/28 1/28 1/28 1/28 1/28 1/28 1/28 1/28 1/28 1/28 1/28 1/28 1/28 1/28 1/28 1/28 1/28 1/28 1/28 1/28 1/28 1/28 1/28 1/28 1/28 1/28 1/28 1/28 1/28 1/28 1/28 1/28 1/28 1/28 1/28 1/28 1/28 1/28 1/28 1/28 1/28 1/28 1/28 1/28 1/28 1/28 1/28 1/28 1/28 1/28 1/28 1/28 1/28 1/28 1/28 1/28 1/28 1/28 1/28 1/28 1/28 1/28 1/28 1/28 1/28 1/28 1/28 1/28 1/28 1/28 1/28 1/28 1/28 1/28 1/28 1/28 1/28 1/28 1/28 1/28 1/28 1/28 1/28 1/28 1/28 1/28 1/28 1/28 1/28 1/28 1/28 1/28 1/28 1/28 1/28 1/28 1/28 1/28 1/28 1/28 1/28 1/28 1/28 1/28 1/28 1/28 1/28 1/28 1/28 1/28 1/28 1/28 1/28 1/28 1/28 1/28 1/28 1/28 1/28 1/28 1/28 1/28 1/28 1/28 1/28 1/28 1/28 1/28 1/28 1/28 1/28 1/28 1/28 1/28 1/28 1/28 1/28 1/28 1/28 1/28 1/28 1/28 1/28 1/28 1/28 1/28 1/28 1/28 1/28 1/28 1/28 1/28 1/28 1/28 1/28 1/28 1/28 1/28 1/28 1/28 1/28 1/28 1/28 1/28 1/28 1/28 1/28 1/28 1/28 1/28 1/28 1/28 1/28 1/28 1/28 1/28 1/28 1/28 1/28 1/28 1/28 1/28 1/28 1/28 1/28 1/28 1/28 1/28 1/28 1/28 1/28 1/28 1/28 1/28 1/28 1/28 1/28 1/28 1
Odesso Nati Nati Nati Serv Nati Nati Nati Nati Nati Nati Nati Nati	Merathan No. Indian	23 462 1 4761	Sua - Marathan - Indian Basin -e	Solar Fed	0793 MWPH, 40 064243 3943 Moration Tog 4182 54204 No. Nat 3gs HR Redfert David Fast 16 2596 7593 3-1-73 10,800
on Odessalchevron		(Mw Pet, 1/2)	Marathon MW Pet, eta	U S. Marathan HBP 0281628	
Official 2 Sun Nari, Servi	Sun HBP Orus HBP 24696 7507 HBP 25612 2085 CAV902 (Sun) (TISMII) "Bright" 21 Fed."	05612 Potash Co.	(MW Pet) 1 0364-24	0281628	693245 069245 69245 69245 HE 3954 7 1 1 1 1 1 1 1 1 1
Narietal 2 Sun Narietal 2 Sun Cires Serv 18 SMIII 20 HBP West Tear	j 1 M	22 "***	MW Pet.	Secrate Marathon Energy Marython , H B P /3 4 5 17819 52 29 124 4 5 17819	1 1 1 1 1 1 1 1 1 1 1 1 1 1 1 1 1 1 1
(OPER.) So Petr	Yafes 1 15+6	"Indien Bosin Fed."		Marala, Marathan & A.A. Co.	MBP McGee addards
U.S. 0431003	Oryx Ener.	Marathan /7		/802 HAP Coffon d	Devel p Wo
(2) 10398921	027535	(MW Pet.) 3-352: 4774	MW Pet. C:5512 O:C 67 Mil	4774 MAP	129 atazen 1742 1744-1 1742-1 44203
A /983 - 29 - J Marathor	* c €MII	Marathon 27 merian Basin E (Lowe)	26	MOLAINT 4 25	103500 STAZES STOTES STATES STAZES 1042223
1839 1. IBC Gas Com"	Fed	Indian Basin	'hada gai' e	4 25 4 (Marathan)	1304 141174 1813216 1814253 28 4905 114269
GrahamRoy.1	U.5.	(Ker- Mejes etal)	Indian Basin * U S (John H Trigg)	u.s.	U.S. Greek "Indian"
[HBU]	PX 0 C 0 HBP 0706 2 Z	(MW Pet.) Q34446 Marathan	06353	Mansanto) Lowe-St	763246 N Herbern 1363246
32 Graham Ross		/806 34,	35 35	6 (0 uol) - A 4797 	0/4/2-17-62 (Maralo, 1/4) Citation 066
0475 3 5MH -131	ossés so	⇔ ^{1.0}		Marathon K-7806 Cryx 1 7752	Delta Pet 999 18" 18" 18" 18" 18" 18" 18" 18" 18" 18" 18" 18" 18" 18" 18" 18" 18" 18" 18" 18" 18" 18" 18" 18" 18" 18" 18" 18" 18" 18" 18" 18" 18" 18" 18" 18" 18" 18" 18" 18" 18" 18" 18" 18" 18" 18" 18" 18" 18" 18" 18" 18" 18" 18" 18" 18" 18" 18" 18" 18" 18" 18" 18" 18" 18" 18" 18" 18" 18" 18" 18" 18" 18" 18" 18" 18" 18" 18" 18" 18" 18" 18" 18" 18" 18" 18" 18" 18" 18" 18" 18" 18" 18" 18" 18" 18" 18" 18" 18" 18" 18" 18" 18" 18" 18" 18" 18" 18" 18" 18" 18" 18" 18" 18" 18" 18" 18" 18" 18" 18" 18" 18" 18" 18" 18" 18" 18" 18" 18" 18" 18" 18" 18" 18" 18" 18" 18" 18" 18" 18" 18" 18" 18" 18" 18" 18" 18" 18" 18" 18" 18" 18" 18" 18" 18" 18" 18" 18" 18" 18" 18" 18" 18" 18" 18" 18" 18" 18" 18" 18" 18" 18" 18" 18" 18" 18" 18" 18" 18" 18" 18" 18" 18" 18" 18" 18" 18" 18" 18" 18" 18" 18" 18" 18" 18" 18" 18" 18" 18" 18" 18" 18" 18" 18" 18" 18" 18" 18" 18" 18" 18" 18" 18" 18" 18" 18" 18" 18" 18" 18" 18" 18" 18" 18" 18" 18" 18" 18" 18" 18" 18" 18" 18" 18" 18" 18" 18" 18" 18" 18" 18" 18" 18" 18" 18" 18" 18" 18" 18" 18" 18" 18" 18" 18" 18" 18" 18" 18" 18" 18" 18" 18" 18" 18" 18" 18" 18" 18" 18" 18" 18" 18" 18" 18" 18" 18" 18" 18" 18" 18" 18" 18" 18" 18" 18" 18" 18" 18" 18" 18" 18" 18" 18" 18" 18" 18" 18" 18" 18" 18" 18" 18" 18" 18" 18" 18" 18" 18" 18" 18" 18" 18" 18" 18" 18" 18" 18" 18" 18" 18" 18" 18" 18" 18" 18" 18" 18" 18" 18" 18" 18" 18" 18" 18" 18" 18" 18" 18"