PAN AMERICAN PETROLEUM CORPORATION

Post Office Box 68 Hobbs, New Mexico

09

June 17, 1963

File: VES-176-541.112

Subject: Commingling Oil Production State "A" Tract 8, Leech R/A "A" & Leech R/A "B" Leases, Lea County, N. M.

Mr. A. L. Porter Secretary-Director New Mexico Oil Conservation Commission Post Office Box 871 Santa Fe, New Mexico

Dear Sir:

Reference is made to our letter of June 7, 1963, concerning the application to commingle oil production on State "A" Tract 8, Leech R/A "A" and Leech R/A "B" Leases in Lea County, New Mexico.


Please find attached the letter of approval of the Commissioner of Public Lands, State of New Mexico, concerning the subject application.

Yours very truly,

V. E. Staley Area Superintendent

DET:sln

Attachment (1)



E. S. JOHNNY WALKER COMMISSIONER

Pan American Petroleum Corporation
P. O. Box 68
Hobbs, New Mexico

Re: Application to commingle oil production State "A" Tract 8, Leech R/A "A", and Leech R/A "B", Lea County, New Mexico. S'3SW'3 Sec. 10, Twp. 19S, Rge. 38E, and E'3W'5, Sec. 15, Twp. 19S, Rge. 38E.

Gentlemen:

This office can find no reason to object to the above, provided that state wells are separately metered. The acreage that you request permission on is not Common ownership, and that is the reason for separate metering and sampling. We therefore approve your request, subject to approval by the Oil Conservation Commission.

Thank you for your plats and schematic diagrams.

Very truly yours,

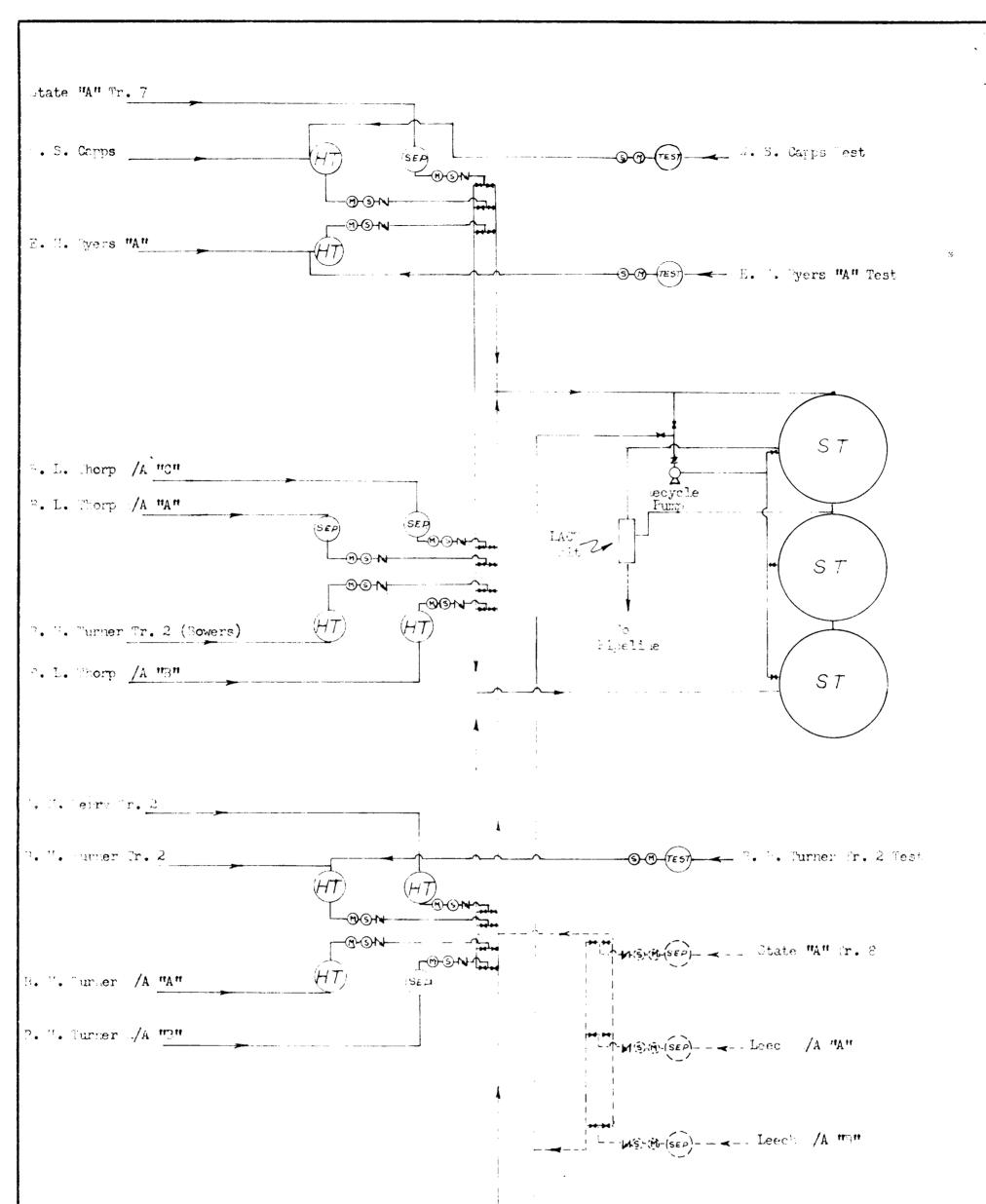
E. S. JOHNNY WALKER COMMISSIONER OF PUBLIC LANDS


Bv:

ROMULO MARTINEZ Oil and Gas Department

EW/RM/pr

LARGE FORMAT EXHIBIT HAS BEEN REMOVED AND IS LOCATED IN THE NEXT FILE





ILLEGIBLE

PAN AMERICAN PETROLEUM CORPORATION

Schematic Diagram of Proposed Additions to Hobbs Consolidated Battery No. 1, Nu/4 of Nu/4, Section 10, T-19-S, x-38-E.

SCALE

DATE

AND AND AN ENTRY OF THE MELON

Post Office Box 68 Hobbs. New Mexico

June 7, 1963

File:

Subject: Application to Commingle Oil Production - State "A" Tract 8. Leech R/A "A", and Leech R/A "B", Los County, New Mexico

VES-165-4C0 x 986.510.1

Mr. A. L. Porter, Jr. (3) Secretary-Director New Mexico Oil Conservation Commission Post Office Box 871 Santa Fe, New Mexico

Dear Sir:

Pan American Petroleum Corporation hereby respectfully submits application for the commingling of Hobbs Pool production from the State "A" Tract 8, Leech R/A "A" and Leech R/A "B" Leases with commingled Hobbs and Bowers Pool production at the Hobbs Consolidated Battery No. 1.

In support of our request for exception without notice and hearing to Rules 303-A and 309-B, the following is submitted:

- 1. Oil production from various leases with wells completed in the Hobbs and Bowers Pools is presently commingled at the Hobbs Consolidated Battery No. 1, located in NW/4 of NW/4 of Section 10, T-19-S, R-38-E. Permission for off-lease storage of commingled production from several lesses was obtained July 26, 1961, Order R-2041. Production from each lease and each pool is metered and sampled separately prior to commingling utilizing A. O. Smith T-6 temperature compensated meters equipped with samplers. Production from the Leech R/A "A" and the Leech R/A "B" is presently commingled at the Leech Commingled Battery located NE/4 of SE/4 of NM/4, Section 15, T-19-S, R-36-E. Administrative approval for the commingling of production from separate leases was granted December 26, 1961, Administrative Order CTB-74. Production from the State "A" Tract 8, Leech E/A "A" and Leech R/A "E" will be matered and sampled separately prior to commingling at the Hobbs Consolidated Battery I, utilizing A. O. Smith temperature compensated meters equipped with samplers.
- 2. The A. O. Smith T-6 meters will be proved monthly with a master meter.

Pres 2 Mr. A. L. Perser, et, June 7, 1963

3. Detailed data of liquid hydrocarbons:

	Source	Cravity Ogpi	Value-\$/BBIS	Estimated Annual Production <u>(Bbls)</u>
Α.	Hobbs Consolidated Battery I-Commingled Hobbs & Bowers Pools	35.5	2.85	303,600
в.	State "An Tract S Lease - Hobbs Pool	35.1	2.85	12,800
С.	Leech Commingled Bat- tery-Commingled Hobbs Pool	35.7	2,35	6,400
D.	Total Commingled Production	35.5	2.85	322,000

The connercial value of the commingled production will be the same as the sum of the production from each source of supply.

- 4. All parties owning an interest in the Leech R/A "A" and Leech R/A. "B" and the purchaser of the commingled production have been notified by certified mail of our intention to commingle production from these leases.
- 5. Plats of the leases, showing the location of wells and the formation in which they are completed are attached.
- 6. A schematic diagram of the proposed installation is attached.

Yours very truly,

V. E. Staley Area Superintendent

DET:sln

Attachments

1. ROVARD LEECH R/A MAS

MAILING LEST

Susan E. Braymer 2035 S. Dewey Avenue Bartlesville, Oklahoma

Aberdeen Petroleun Corporation P. O. Box 2708 Tulea, Oklahoma

Investors Royalty Co., Inc. 414 Thompson Building Tulsa 3, Oklahoma

Leonard Leech c/o Mrs. Ned Dunbar P. O. Box 465 Rocksprings, Texas

J. B. Umpleby 6214 Park Lane Dallas 5, Texas

Joe P. Crawford and Mla L. Crawford P. O. Box 1 GFM Oklahoma City 1, Oklahoma

Mabel Schwerneyer P. C. Ecx 389 Okrulgee, Oklahcas

A. Schrader P. O. Box 392 Lander, Wyoming Joanne Grieb P. O. Ecx 516 Evena Vista, Colorado

Sabine Royalty Corporation 1210 Morcantile Bank Hidg. Dallas 1, Texas

Luceille A. Schrader Box 163 Yukon, Oklahema

Robert X. Black and Lorraine S. Elack 2517 Pombroke Terrace Oklahoma City, Okla.

George Rogers 114 West Sth Topeka, Kensas

Nargaret Harris Long 1300 Colcord Bldg. Oklahoma City 2, Okla.

William J. Harris 1011 Colcord Eldg. Oklahoma City 2, Okla.

V. V. Harris, Jr. Box 3957, University Station Tuscon, Arizona

LEONAED LEECH E/A "E"

MAILING LIST

Aberdeen Petroleum Corporation P. O. Box 2703 Tulsa, Oklahoma

Robert K. Black and Lorraine S. Black 2517 Pembroke Terrace Oklahoma City, Oklahoma

Susan E. Braymer 2035 S. Deway Avenue Bartlesville, Oklahome

Fred H. Campbell 1022 Franklin Street Whittier, California

Joe P. Crawford and Ila L. Crawford P. C. Box 1 GPO Oklahoma City 1, Oklahoma

Joanne Grieb P. O. Box 516 Euena Vista, Colorado

V. V. Harris, Jr. 921 Cravens Building Oklahoma City 2, Oklahoma

Investors Royalty Company, Inc. 1309 Thompson Building Tulsa 3, Oklahoma

Leonard Leech c/o Mrs. Ned Dunbar P. C. Box 465 Rocksprings, Texas Marshall and Winston, Inc. 1054 Erecton Avenue Los Angeles 24, California

J. Hiram Moore P. O. Box 1537 Hobbs, New Mexico

George Rogers 114 West Sth Topeka, Kaneas

Luceille A. Schrader P. O. Box 163 Yukon, Oklahoma

S. A. Schrader P. O. Box 392 Lander, Wyoming

Mabel Schuermeyer P. O. Box 389 Okmulgee, Oklahoma

J. B. Umpleby 6214 Park Lane Dallas 5, Texas

Margaret Harris Long 1300 Colcord Building Oklahoma City 2, Okla.

William J. Harris 1011 Colcord Building Oklahera City 2, Okla.

122 C 21 : 2 : 2 : 22 : 22 : 22

June 11, 1963

Pan American Petroleum Corporation P. O. Box 68 Hobbs, New Mexico

> Re: Application to commingle oil production State "A" Tract 8, Leech R/A "A", and Leech R/A "B", Lea County, New Mexico. S¹JSW¹z Sec. 10, Twp. 198, Rge. 38E, and B¹JW¹z, Sec. 15, Twp. 198, Rge. 38E.

Gentlemen:

This office can find no reason to object to the above, provided that state wells are separately metered. The acreage that you request permission on is not Common ownership, and that is the reason for separate metering and sampling. We therefore approve your request, subject to approval by the Oil Conservation Commission.

Thank you for your plats and schematic diagrams.

Very truly yours,

E. S. JOHNNY WALKER COMMISSIONER OF PUBLIC LANDS

By :

ROMULO MARTINEZ 011 and Gas Department

EW/RM/pr