

EXPLORATION AND PRODUCTION GROUP Permian Basin Region

September 27, 1988

Surface Commingling Leamex and Philmex Leases Vacuum (Grayburg-San Andres) and Maljamar (Grayburg-San Andres) Pools Lea County, New Mexico

State of New Mexico Energy, Minerals Natural Resources Dept. Oil Conservation Division P. O. Box 2088 Santa Fe, New Mexico 87504-2088

Attn: William J. LeMay

Director

Gentlemen:

Phillips Petroleum Company respectfully requests an amendment to Commingling Order No. PLC - No. 76 to surface commingle the production from our Leamex Well No. 47 and Leamex Well No. 48 with the production from the previously approved wells on the Leamex and Philmex leases. The Leamex, Well No. 47, was spudded on August 26, 1988 and the Leamex, Well No. 48, was spudded on September 2, 1988. Both wells located in Section 25, T-17-S, R-33-E, Lea County, are to be completed in the Maljamar (Grayburg-San Andres) Pool within the next few weeks. The wells presently being commingled and the newly completed wells are shown on the attached lease plat and tank battery schematic. In accordance with the provisions of Statewide Rule 303-B and Statewide Rule 309-B, pertinent information and supporting data is included herein.

- 1. Production from the leases will be from the Maljamar (Grayburg-San Andres) and the Vacuum (Grayburg-San Andres) Pools. Philmex Well No.'s 18 and 20 are completed in the Vacuum (Grayburg-San Andres) Pool. Philmex Well No.'s 19, 21, 23, 24, 25, 28, 30 and 31 have been redesignated from Vacuum (Grayburg-San Andres) Pool and are now in the Maljamar (Grayburg-San Andres) Pool. Leamex Well No.'s 43, 44, 47 and 48 are also completed in the Maljamar (Grayburg-San Andres).
- 2. Adequate test facilities will be provided as shown on the tank battery schematic.
- 3. Phillips owns 100% interest in the leases and is the purchaser of the commingled production. Phillips has 100% working interest and 87.5% royalty interest in the leases. The State of New Mexico Common School Land has 12.5% interest in the leases. There is no overriding royalty interest or diversity of ownership. The Commissioner of Public Lands has been notified by certified mail of the subject application.

Surface Commingling Leamex and Philmex Leases September 27, 1988 Page 2

Your expeditious consideration and administrative approval would be appreciated.

Very truly yours,

Larry M. Sanders, Supervisor Regulation and Proration

LMS/AP/sdb REG/PRO11/leamex

Attachments

cc:

Commissioner of Public Lands P. O. Box 1148 Santa Fe, New Mexico 87504-1148

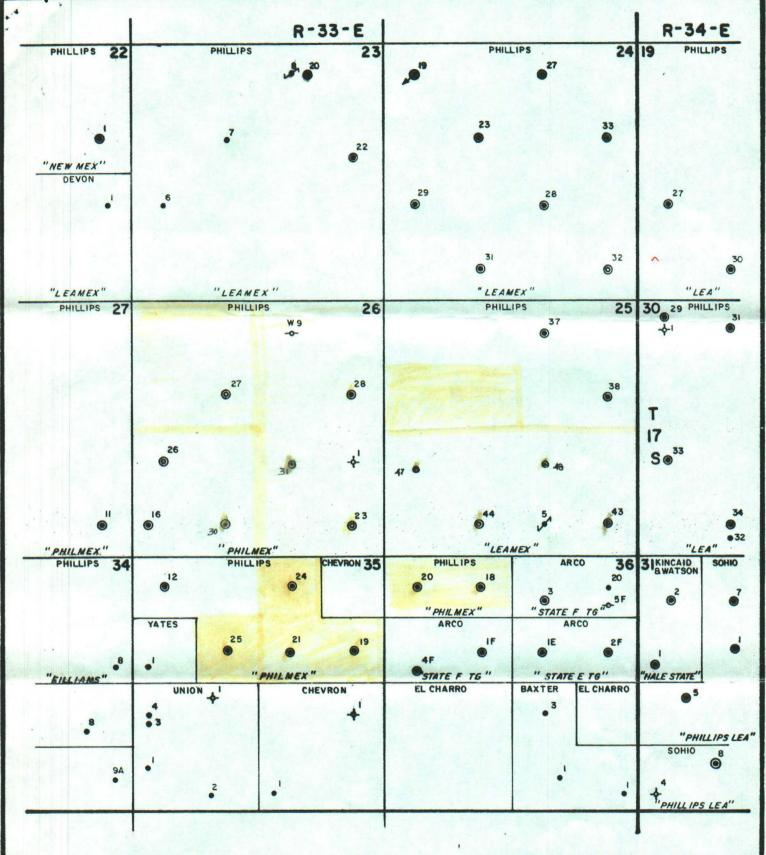
New Mexico Department of Energy and Minerals Oil Conservation Division P. O. Box 1980 Hobbs, New Mexico 88240

GRAVITY AND VALUE OF COMMINGLED LIQUID HYDROCARBONS

	Philmex Lease (Maljamar Gb/SA)	Philmex Lease (Vacuum Gb/SA)	Leamex Lease (Maljamar Gb/SA)	Total Commingled Production
Oil Gravity	37	37	37	
Value	\$15/bb1	\$15/bb1	\$15/bb1	
Oil Volume	695 BOPD (8 wells)	85 BOPD (2 wells)	320 BOPD (4 wells)	
Gravity of Commingled Oil	37	37	37	37
Value	\$15/bb1	\$15/bbl	\$15/bb1	\$15/bb1
Volume	695 BOPD (8 wells)	85 BOPD (2 wells)	320 BOPD (4 wells)	1100 BOPD

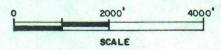
There will be no loss of actual commercial value of the commingled production (value of commingled production will equal the sum of the value of the production from each common source of supply).

REG/PRO7.1/leamex1

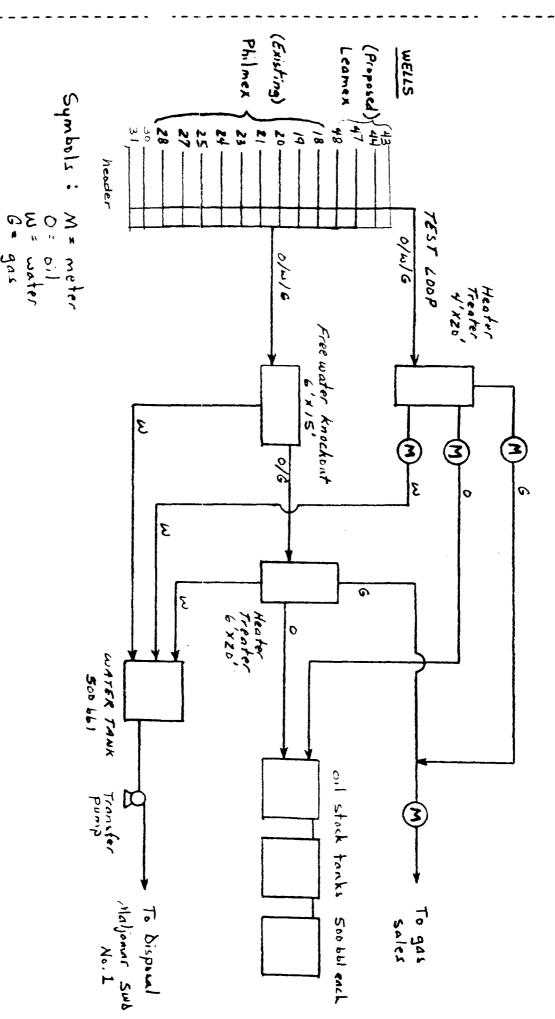


Completed in Grayburg/San Andres

PHILLIPS PETROLEUM COMPANY
LEAMEX & PHILMEX LEASES
T-17-S, R-33-E
Lea County, New Mexico



202



9St Inn. 18, 1988

FA0071