HUMBLE OIL & REFINING COMPANY OFFICE 000

MIDLAND, TEXAS

1000 MAY 13 MI 0:20

Midland, Texas May 1, 1958

Re: Amended Application Non-Standard Gas Proration Unit Humble's J. L. Greenwood Well 5 Lea County, New Mexico

NSP 432 while (on waiting pourd)

New Mexico Oil Conservation Commission P. O. Box 871 Santa Fe, New Mexico

Gentlemen:

Humble Oil & Refining Company respectfully requests administrative approval of a non-standard gas proration unit of 160 acres in the Eumont Gas Pool, being the N/2 of the S/2 of Section 9, Township 22 South, Range 37 East, Lea County, New Mexico. This unit is to be assigned to Humble's J. L. Greenwood Well No. 5, located 1980 feet from the South line and 660 feet from the East line of Section 9, Range 37 East. In support of this request, we submit the following information:

- 1. J. L. Greenwood Well No. 5 was a water injection well in the Penrose Skelly water flood area until the project was discontinued on August 31, 1956. The water injection zone was plugged off and the well recompleted in the Eumont Gas Zone.
- 2. The proposed non-standard gas proration unit consists of contiguous quarter-quarter sections.
- 3. The non-standard gas proration unit lies wholly within a single governmental section.
- 4. The entire proposed non-standard gas proration unit may reasonably be presumed to be productive of gas.
- 5. The length or width of the non-standard gas proration unit does not exceed 5280 feet.
- 6. All operators owning interests in this section and offset operators have been furnished copies of this application by Certified Mail.
- 7. Copies of Form C-128, Gas Well Plats and Lease Plats showing pertinent lease information are attached.

HUMBLE OIL & REFINING COMPANY

MIDLAND, TEXAS

New Mexico Oil Conservation Commission May 1, 1958 Page 2

This amended application is being filed to correct the dedicated acreage from the SW/4 of Section 9 to the N/2 of the S/2 of Section 9, Township 22 South, Range 37 East, Lea County, New Mexico.

I hereby certify that the information given above is true and complete to the best of my knowledge.

Yours very truly,

Humble Oil & Refining Company

AV & Alexoler

R. R. McCarty

WHN:pw Attachments

Sworn to and subscribed before me on this 1st day of May, 1958.

Lincecum - Frances Vick ullu

Notary Public in and for Midland County, Texas


NEW MEXICO

Gas Well Plat

OIL CONSERVATION COMMISSION

			Date	4-21-58
HUMBLE OIL & REFINING CO.	JESSIE	L. GREENWOO	D	5
Operator	Lease			Well No.
Name of Producing Formation	EUMONT	GAS P	ool_	EUMONT

No. Acres Dedicated to the Well 160



I hereby certify that the information given above is true and complete to the best of my knowledge. 1. Is this gas well a dual Name A Covensite.

1.Is this gas well a dual completion ? ¥es No

2. Are there any other dually completed wells within the dedicated acreage ? Yes No Position ASSISTANT DIVISION SUPERENTENDENT Representing HUMBLE OIL & REFINING CO Address BOX 1600 MIDLAND, TEXAS NEW MEXICO OIL CONSERVATION COMMISSION

Well Location and Acreage Dedication Plat

perstor HUMBLE OIL & REFG CO Lease JESSIE L.GREENWOOD Will No. 5 Unit Letter []' Section 9 Township 222-5 Rang 37-E NMM costed 1980 Feet From SQUIH Line, 660 Feet From Rang 37-E NMM me of Producing Formation EUMONT GAS Pool EUMOUT Is the Certator the only owner* in the dedicated acreage outlined on the plat below? Yes	Section A.		I	Date 4-21-58	
<pre>vell No. 5 Unit Letter "1" Section 9 Township -22-5 Mange 37-E MMPM Conty, LEA C. L. Elevation, Bed Town EAST Line Conty, LEA C. L. Elevation, Dedicated Acreage 160 Acress ane of Producing Formation EUMONT GAS Pool EUMOUT . Is the Cperator the only owner* in the dedicated acreage outlined on the plat below? YesNo If answer is "yes," Type of Consolidation If answer is "yes," Type of Consolidation If the answer to guestion two is "no," list all the owners and their respective interests below: </pre>		CO 1		EENWOOD	
Control 1980 Feet From SOUTH Line, 660 Feet From EAST Line County FEA C. L. Elevation Obtacted Acreage 160 Acress me of Producing Formation EUMONT GAS Pool EUMOUT 1 is the Operator the only owner* in the dedicated acreage outlined on the plat below? Yes Not the answer to question one is "no," have the interests of all the owners been consolidated by communitization agreement or otherwise? Yes Not. If answer is "yes," Type of Consolidation If the answer to question two is "no," list all the owners and their respective interests below: Demore Land Description This is to certify that the information in Section A HumBLE OIL & REFG CO (Operator) Acress Address This is to certify that the information is Section A Section B This is to certify that the information is Section A We Alveole. (Representative) Acress Address This is to certify that the saistont Division Supt Box 1600 Midland, Texos Address This is to certify that the same is true and correct to the best of my knowledge and belief. HumBLE OIL & REFG CO Midland, Texos Address This is to certify that the same is true and correct to the best of my knowledge and belief. Box 1600 Midland, Texos Address This is to certify that the same is true and correct to the best of my knowledge and belief. Box 1600 Midland, Texos Address This is to certify that the same is true and correct to the best of my knowledge and belief. Box 1600 Midland, Texos Address This is to certify that the same is true and correct to the best of my knowledge and belief. Box 1600 Midland, Texos Address This is to certify that the same is true and correct to the best of my knowledge and belief. Box 1600 Midland, Texos Address Box 1600 Midland Address Box 1600 Midland Address	operator HUMBLE OIL & REFG	Lease	JESSIE L. GRI	22-C Banga 7	ZE NMEM
Is the Cperator the only owner* in the dedicated acreage outlined on the plat below? YesNoNO_NO	Well No. 5 Unit Letter 1	OUTH Line 66	Township_	Erom FAST	DI-C NMPM
Is the Cperator the only owner* in the dedicated acreage outlined on the plat below? YesNoNO_NO	Located 1980 reet riom 5	OUTH LINE, OC	Dedicate	d Acrona 160	Acros
Is the Cperator the only owner* in the dedicated acreage outlined on the plat below? YesNoNO_NO	Sounty LEA G. L. E.	NT GAS	Pool Fl	IMOUT	Acies
Yes No	To the Guerator the only owner	rt in the dedicat	red acreade out	tlined on the plat	below?
If the answer to question one is "no," have the interests of all the owners been consolidated by communitization agreement or otherwise? YesNo If answer is "yes," Type of Consolidation	Voc No	. In the dedicat	ted acreage ou	crimed on the prot	DC LOW.
consolidated by communitization agreement or otherwise? YesNo If answer is ""yees," Type of Consolidation		is "no." have th	a interests o	fall the owners be	>en
"Yes," Type of Consolidation If the answer to question two is "no," list all the owners and their respective interests below: Owner Land Description Bectime B This is to certify that the information in Section A above is true and complete to the best of my knowledge and belief. HUMBLE OIL & REFG CO (Operator) M & dMessel Address This is to certify that the well location shown on the plat in Section B was plotted from field notes of actual surveys made of actual surveys and that the same is true and conduct to the best of my knowledge and belief. Date for the best of my knowledge and belief. Date for the best of my knowledge and belief. Date for the best of actual surveys and that the same is true and correct to the best of my knowledge and belief. Date for the best of my knowledge and belief. Date for the best of my knowledge and belief. Date for the best of my knowledge and belief. Date for the best of my knowledge and belief. Date for the best of my knowledge and belief. Date for the best of my knowledge and belief. Date for the best of my knowledge and belief. Date for the best of my knowledge and belief. Date for the best of my knowledge and belief. Date for the best of my knowledge and belief. Date for the best of my knowledge					
If the answer to guestion two is "no," list all the owners and their respective interests below: Owner Land Description Better His is to certify that the information in Section A above is strue and complete to the best of my knowledge and belief. HUMBLE OIL & REFG CO (Operator) Representative) Assistant Division Supt. Box 1600 Midland. Texos Address This is to certify that the well location shown on the plat in Section B was plotted from field notes of actual surveys made by me or under my supervision and that the set of my knowledge and belief. Box 1600 Midland. Texos Address This is to certify that the well location shown on the plat in Section B was plotted from field notes of actual surveys made by me or under my supervision and that the set of my knowledge and belief. Box 1600 Midland. Texos Address This is to certify that the well location shown on the plat in Section B was plotted from field notes of actual surveys me is true and correct to the best of my knowledge and belief. Box 1600 Midland. Texos Address This is Surveyed 2-22-40 Midland. Texos Address			Sender Mider Te.	······	anonar ra
Dwner Land Description Becties B This is to certify that the information in Section A above is true and complete to the best of my knowledge and belief. HUMBLE OIL & REFC CO (Operator) M C dtemole. Assistant Division Supt. Box 1600 Midland. Texas Address This is to certify that the well location shown on the plat in Section B was plotted from field notes of actual surveys made by me or under my supervision and that the same store and concert to the best of my knowledge and belief. This is to certify that the certify that the well location shown on the plat in Section B was plotted from field notes of actual surveys made by me or under my supervision and that the same is for the best of my knowledge and belief. This is to certify that the concert for the best of my knowledge and belief. Box 1600 Midland. Texas Address This is to certify that the concert for the best of actual surveys made by me or under my supervision and that the same and/or Land Surveyor This is to certify that the concert for the best of my knowledge and belief. Date Surveys and that the same and/or Land Surveyor	3. If the answer to question two	is "no." list a	11 the owners	and their respectiv	ve interests
Dwner Land Description Actient B This is to certify that the information in Section A above is true and complete to the best of my knowledge and belief. HUMBLE OIL & REFG CO (Operator) M 2 Mean Actient Actient Actient Action A above is true and complete to the best of my knowledge and belief. HUMBLE OIL & REFG CO (Operator) M 2 Mean Actient Action Actient Action A above is true and complete to the best of my knowledge and belief. HUMBLE OIL & REFG CO (Operator) M 2 Mean Actient Action Action Actient Action Actient Action Action Actient Action Action Actient Action Action Actient Action Action Action Action Actient Action Actient Action Actient Action Actient Action Action Actient Action Actient Action Actient Action Actient Action Action Actient Actient Actient Actient Actient Actient Actient Actient Ac	below:	10 110, 1100 01		and chose cooperate	
This is to certify that the information in Section A above is true and complete to the best of my knowledge and belief. HUMBLE OIL & REFC CO (Operator) M & Herewelle (Representative) Assistant Division Supt. Box 1600 Midland, Texas Address This is to certify that the well location shown on the plat in Section B was plotted from field notes of actual surveys made by me or under my knowledge and belief. Date Surveyed 2-22-40 <u>Address</u>		*			
This is to certify that the information in Section A above is true and complete to the best of my knowledge and belief. HUMBLE OIL & REFC CO (Operator) M & Herewelle (Representative) Assistant Division Supt. Box 1600 Midland, Texas Address This is to certify that the well location shown on the plat in Section B was plotted from field notes of actual surveys made by me or under my knowledge and belief. Date Surveyed 2-22-40 <u>Address</u>	Owner		Land Desc:	ription	
This is to certify that the information in Section A above is true and complete to the best of my knowledge and belief. HUMBLE OIL & REFC CO (Operator) M & drewelee (Representative) Assistant Division Supt. Box 1600 Midland, Texos Address This is to certify that the well location shown on the plat in Section B was plotted from field notes of actual surveys made by me or under my supervision and that the same is true and correct to the best of my knowledge and belief. Date Surveyed 2-22-40 <u>M & Methode</u> Registered Professional Engineer and/or Land Surveyor			ar a data ta	ingenie and an and a	
This is to certify that the information in Section A above is true and complete to the best of my knowledge and belief. HUMBLE OIL & REFC CO (Operator) M & drewelee (Representative) Assistant Division Supt. Box 1600 Midland, Texos Address This is to certify that the well location shown on the plat in Section B was plotted from field notes of actual surveys made by me or under my supervision and that the same is true and correct to the best of my knowledge and belief. Date Surveyed 2-22-40 <u>M & Methode</u> Registered Professional Engineer and/or Land Surveyor					
This is to certify that the information in Section A above is true and complete to the best of my knowledge and belief. HUMBLE OIL & REFC CO (Operator) M & drewelee (Representative) Assistant Division Supt. Box 1600 Midland, Texos Address This is to certify that the well location shown on the plat in Section B was plotted from field notes of actual surveys made by me or under my supervision and that the same is true and correct to the best of my knowledge and belief. Date Surveyed 2-22-40 <u>M & Methode</u> Registered Professional Engineer and/or Land Surveyor					
This is to certify that the information in Section A above is true and complete to the best of my knowledge and belief. HUMBLE OIL & REFC CO (Operator) M & drewelee (Representative) Assistant Division Supt. Box 1600 Midland, Texos Address This is to certify that the well location shown on the plat in Section B was plotted from field notes of actual surveys made by me or under my supervision and that the same is true and correct to the best of my knowledge and belief. Date Surveyed 2-22-40 <u>M & Methode</u> Registered Professional Engineer and/or Land Surveyor					
This is to certify that the information in Section A above is true and complete to the best of my knowledge and belief. HUMBLE OIL & REFC CO (Operator) M & drewelee (Representative) Assistant Division Supt. Box 1600 Midland, Texos Address This is to certify that the well location shown on the plat in Section B was plotted from field notes of actual surveys made by me or under my supervision and that the same is true and correct to the best of my knowledge and belief. Date Surveyed 2-22-40 <u>M & Methode</u> Registered Professional Engineer and/or Land Surveyor					
This is to certify that the information in Section A above is true and complete to the best of my knowledge and belief. HUMBLE OIL & REFC CO (Operator) M & drewelee (Representative) Assistant Division Supt. Box 1600 Midland, Texos Address This is to certify that the well location shown on the plat in Section B was plotted from field notes of actual surveys made by me or under my supervision and that the same is true and correct to the best of my knowledge and belief. Date Surveyed 2-22-40 <u>M & Methode</u> Registered Professional Engineer and/or Land Surveyor		2.92	a)		
This is to certify that the information in Section A above is true and complete to the best of my knowledge and belief. HUMBLE OIL & REFC CO (Operator) M & drewelee (Representative) Assistant Division Supt. Box 1600 Midland, Texos Address This is to certify that the well location shown on the plat in Section B was plotted from field notes of actual surveys made by me or under my supervision and that the same is true and correct to the best of my knowledge and belief. Date Surveyed 2-22-40 <u>M & Methode</u> Registered Professional Engineer and/or Land Surveyor	Section B		x		
information in Section A above is true and complete to the best of my knowledge and belief. HUMBLE_OIL_8_REFG_CO (Operator) <i>AV_C_APEmolec</i> (Representative) Assistant Division Supt Box 1600 Midland, Texos Address This is to certify that the well location shown on the plat in Section B was plotted from field notes of actual surveys made by me or under my supervision and that the same is true and correct to the best of my knowledge and belief. Date Surveyed_2-222-40 <u>Address</u> 320 440 360 1900 AD10 1900 100 100 100 100 100 100 100 100	11111111	77777	11/1		
information in Section A above is true and complete to the best of my knowledge and belief. HUMBLE_OIL_8_REFG_CO (Operator) <i>AV_C_APEmolec</i> (Representative) Assistant Division Supt Box 1600 Midland, Texos Address This is to certify that the well location shown on the plat in Section B was plotted from field notes of actual surveys made by me or under my supervision and that the same is true and correct to the best of my knowledge and belief. Date Surveyed_2-222-40 <u>Address</u> 320 440 360 1900 AD10 1900 100 100 100 100 100 100 100 100		111/1			
above is true and complete to the best of my knowledge and belief. HUMBLE OIL & REFG CO (Operator) MY & Hemolee (Representative) Assistant Division Supt. Box 1600 Midland, Texos Address This is to certify that the well location shown on the plat in Section B was plotted from field notes of actual surveys made by me or under my supervision and that the same is true and correct to the best of my knowledge and belief. Date Surveyed 2-22-40 <u>Address</u> 320 460 960 1900 AD10 2000 1000 000 000 000 000 000 000 000		11111	1111	This is to certi-	fy that the
to the best of my knowledge and belief. HUMBLE OIL & REFG CO (Operator) M & Stender (Representative) Assistant Division Supt. Box 1600 Midland, Texos Address This is to certify that the well location shown on the plat in Section B was plotted from field notes of actual surveys made by me or under my supervision and that the same is true and correct to the best of my knowledge and belief. Date Surveyed 2-22-40 M.S. Mattender Registered Professional Engineer and/or Land Surveyor	////////////////////////////////////	/ / / / / /		information in Se	ection A
and belief. HUMBLE OIL & REFG CO (Operator) M & Herrole (Representative) Assistant Division Supt. Box IGOO Midland, Texos Address This is to certify that the well location shown on the plat in Section B was plotted from field notes of actual surveys made by me or under my supervision and that the same is true and correct to the best of my knowledge and belief. Date Surveyd 2-22-40 M.M.M.C.C.L.C.L. Registered Professional Engineer and/or Land Surveyor	///////////////////////////////////////	///X	$I I I \Lambda$	above is true and	d complete
and belief. HUMBLE OIL & REFG CO (Operator) M & Herrole (Representative) Assistant Division Supt. Box IGOO Midland, Texos Address This is to certify that the well location shown on the plat in Section B was plotted from field notes of actual surveys made by me or under my supervision and that the same is true and correct to the best of my knowledge and belief. Date Surveyd 2-22-40 M.M.M.C.C.L.C.L. Registered Professional Engineer and/or Land Surveyor		11/1/1			
HUMBLE OIL & REFG CO (Operator) M 2 Hendle (Representative) Assistant Division Supt. Box 1600 Midland, Texas Address This is to certify that the well location shown on the plat in Section B was plotted from field notes of actual surveys made by me or under my supervision and that the same is true and correct to the best of my knowledge and belief. Date Surveyed 2-22-40 M.M.M.C.C.C.C. Registered Prof/ssional Engineer and/or Land Surveyor		////Y	1111		Contraction and the second
(Operator)	//////////	/////	11/1		
(Operator)	- + + - + + + +		+++	HUMBLE OIL &	REFG CO
Representative) Assistant Division Supt. Box 1600 Midland, Texas Address This is to certify that the well location shown on the plat in Section B was plotted from field notes of actual surveys made by me or under my supervision and that the same is true and correct to the best of my knowledge and belief. Date Surveyed 2-22-40 <u>M.J. Matchild</u> Registered Professional Engineer and/or Land Surveyor		11/11	1111	(Operator)	
Representative) Assistant Division Supt. Box 1600 Midland, Texas Address This is to certify that the well location shown on the plat in Section B was plotted from field notes of actual surveys made by me or under my supervision and that the same is true and correct to the best of my knowledge and belief. Date Surveyed 2-22-40 <u>M.J. Matchild</u> Registered Professional Engineer and/or Land Surveyor		1111			1
Assistant Division Supt. Box 1600 Midland, Texos Address This is to certify that the well location shown on the plat in Section B was plotted from field notes of actual surveys made by me or under my supervision and that the same is true and correct to the best of my knowledge and belief. Date Surveyed 2-22-40 <u>M.J. Methodular</u> Registered Professional Engineer and/or Land Surveyor		1111	1111		
Box 1600 Midland, Texas Address This is to certify that the well location shown on the plat in Section B was plotted from field notes of actual surveys made by me or under my supervision and that the same is true and correct to the best of my knowledge and belief. Date Surveyed 2-22-40 <u>M.S. Meeterfuld</u> Registered Professional Engineer and/or Land Surveyor	///////X	11111		(Representati	ive)
Address This is to certify that the well location shown on the plat in Section B was plotted from field notes of actual surveys made by me or under my supervision and that the same is true and correct to the best of my knowledge and belief. Date Surveyed 2-22-40 <u>Address</u> This is to certify that the well location B was plotted from field notes of actual surveys made by me or under my supervision and that the same is true and correct to the best of my knowledge and belief. Date Surveyed 2-22-40 <u>Address</u> This is to certify that the same is true and correct to the best of my knowledge and belief. Date Surveyed 2-22-40 <u>Address</u>		///X	////	Assistant Divisio	on Supt.
This is to certify that the well location shown on the plat in Section B was plotted from field notes of actual surveys made by me or under my supervision and that the same is true and correct to the best of my knowledge and belief. Date Surveyed 2-22-40 <u>M.S. Methodik</u> Registered Professional Engineer and/or Land Surveyor	///////X	11111	1111	Box 1600 Midle	and, <u>Texas</u>
well location shown on the plat in Section B was plotted from field notes of actual surveys made by me or under my supervision and that the same is true and correct to the best of my knowledge and belief. Date Surveyed 2-22-40 <u>M.S. Material</u> Registered Professional Engineer and/or Land Surveyor	///////////////////////////////////////	1///	////	Address	
well location shown on the plat in Section B was plotted from field notes of actual surveys made by me or under my supervision and that the same is true and correct to the best of my knowledge and belief. Date Surveyed 2-22-40 <u>M.S. Material</u> Registered Professional Engineer and/or Land Surveyor					
well location shown on the plat in Section B was plotted from field notes of actual surveys made by me or under my supervision and that the same is true and correct to the best of my knowledge and belief. Date Surveyed 2-22-40 <u>M.S. Material</u> Registered Professional Engineer and/or Land Surveyor		그는 것 같은 집을 들었다.			
plat in Section B was plotted from field notes of actual surveys made by me or under my supervision and that the same is true and correct to the best of my knowledge and belief. Date Surveyed 2-22-40 <u>M.S. Metherfull</u> Registered Professional Engineer and/or Land Surveyor		이 가슴 옷 문화가 좋다.			
plat in Section B was plotted from field notes of actual surveys made by me or under my supervision and that the same is true and correct to the best of my knowledge and belief. Date Surveyed 2-22-40 <u>M.S. Methefuld</u> Registered Professional Engineer and/or Land Surveyor			5 660	well location sho	own on the
surveys made by me or under my supervision and that the same is true and correct to the best of my knowledge and belief. Date Surveyed 2-22-40 <u>M.S. Metheology</u> Registered Professional Engineer and/or Land Surveyor		그는 말을 알고 있다.	1-000-		
my supervision and that the same is true and correct to the best of my knowledge and belief. Date Surveyed 2-22-40 <u>M.S. Metherfuld</u> Registered Professional Engineer and/or Land Surveyor				from field notes	of actual
same is true and correct to the best of my knowledge and belief. Date Surveyed 2-22-40 <u>M.S. Meterfuld</u> Registered Professional Engineer and/or Land Surveyor				surveys made by m	ne or under
the best of my knowledge and belief. Date Surveyed 2-22-40 <u>JA.S. Actorfold</u> Registered Professional Engineer and/or Land Surveyor				my supervision an	nd that the
Defield Date Surveyed 2-22-40 <u>JA.S. Actorfuld</u> Registered Professional Engineer and/or Land Surveyor				same is true and	correct to
Defield Date Surveyed 2-22-40 <u>JA.S. Actorfuld</u> Registered Professional Engineer and/or Land Surveyor			80	the best of my kn	nowledge and
330 560 390 1320 1650 1980 2310 2640 2000 1500 1000 900 0			6		
330 560 3900 1320 1650 1980 2310 2610 2000 1500 1000 900				Date Surveyed 2	-22-40
330 560 3900 1320 1650 1980 2310 2610 2000 1500 1000 900				1110	011
330 560 3900 1320 1650 1980 2310 2610 2000 1500 1000 900				It.S. Hatter	fild
330 660 990 1320 1650 1980 2310 2610 2000 1500 1000 900					
330 660 990 1320 1650 1980 2310 2610 2000 1500 1000 900			· 1943年,1943年4月	Engineer and/or 1	Land Surveyor
330 660 990 1320 1660 1980 2310 2640 2000 1500 1008 500 0		Propriet and and			
	330 660 990 1820 1650 1980 2310 2640	2000 1500	1000 500 0	Certificate No	1382

LEASE NO. 19551 W-A -1684

Form C-128 Revised 5/1/57

HUMBLE OIL & REFINING COMPANY

MIDLAND, TEXAS

Midland, Texas May 1, 1958

Rowan Oil Company P. O. Box 1873 Midland, Texas

Neville G. Penrose, Inc. 1813 Fair Building Fort Worth, Texas

Two States Oil Company 1303 16th Street Eunice, New Mexico

Skelly Oil Company P. O. Box 993 Midland, Texas

Gulf Oil Corporation P. O. Box 1150 Midland, Texas

Magnolia Petroleum Company P. O. Box 633 Midland, Texas

Gentlemen:

This is to advise of Humble Oil & Refining Company's amended application for administrative approval of a 160 acre non-standard gas proration unit in the Eumont Gas Pool, being the N/2 of the S/2 of Section 9, Township 22 South, Range 37 East, Lea County, New Mexico.

This notice is given in accordance with Order R-520, Rule 5, of the New Mexico Oil Conservation Commission.

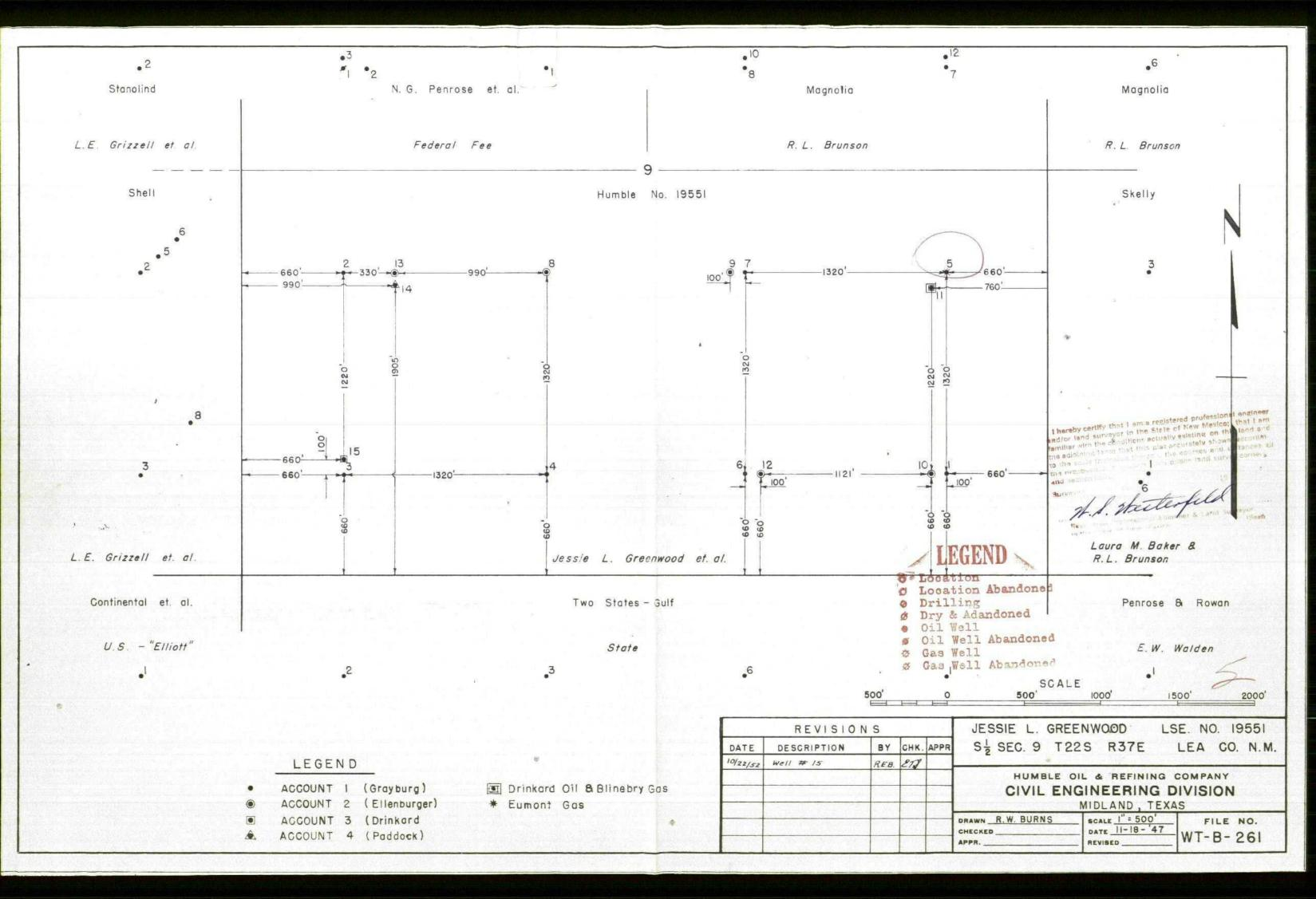
Yours very truly,


Humble Oil & Refining Company

At & Hensley

R. R. McCarty

WHN:pw Attachment





OIL CONSERVATION COMMISSION

BOX 2045

HOBBS, NEW MEXICO

DATE April 30, 1958 Re: Proposed NSP_432 OIL CONSERVATION COMMISSION BOX 871 Proposed NSL_____ SANTA FE, NEW MEXICO Proposed NFC Proposed DC _____ Gentlemen: I have examined the application dated 4/24/58 for the Humble Oil & Rfg. Co. J. L. Greenwood #5 9-22-37 Operator Lease and Well No. S--T-R and my recommendations are as follows: 0.K.---E.J.F. 0.K.___J.W.R.

Yours very truly,

OIL CONSERVATION COMMISSION

Fischik

Engineer

$\langle \zeta \rangle$					
Whit CATICE DOC					
-112 La MI 6:44	OIL CONSERVATION COMMISS	LON			
	BOX 2045				
	HOBBS, NEW MEXICO				
		DATE	May 7, 1958		
OIL CONSERVATION COMM	ISSION	Re:	Proposed NSP <u>432</u>		
BOX 871 Santa Fe, New Mexico			Proposed NSL		
			Proposed NFC		
			Proposed DC		
Gentlemen:					
I have examined the application dated5/5/58					
for the <u>Humble Oil</u>	& Rfg. Co. J. L. Greenwoo	od #5	9-22-37		
	Lease and Well No.		S-T-R		
and my recommendation:	s are as follows:				
0.KE.J.F.			 		
O.KJ.W.R.					

Yours very truly,

OIL CONSERVATION COMMISSION

Ficher

Engineer