


June 15, 1983





Mr. Joe D. Ramey New Mexico Department of Energy and Minerals Oil and Gas Division P. O. Box 2088 Santa Fe, New Mexico 87501

Dear Mr. Ramey:

Southland Royalty Company hereby requests approval of an non-standard proration unit for the State Line #3. The location is 940' FSL & 820' FEL, Section 11, T32N, R13W, San Juan County, New Mexico.

A copy of this application is being submitted to all offset operators by certified mail with a request that they furnish the Santa Fe Office with a waiver of objection.

Pursuant to authority of Rule 104-D, we respectfully request your approval of this exception to the standard spacing requirement.

Sincerely,

SOUTHLAND ROYALTY COMPANY

R. E. Fielder District Engineer

REF/eq

Enclosures

XC: Mr. Frank Chavez-NMOCD-Aztec, NM

WAIVER

UNION TEXAS PETROLEUM CORPORATION hereby waives objection to Southland Royalty Company's application for non-standard pro-ration unit for their State Line #3 as proposed above.

7-15-83

Lerald My Walston

June 15, 1983

Mr. Joe D. Ramev New Mexico Department of Energy and Minerals Oil and Gas Division P. O. Box 2088 Santa Fe, New Mexico 87501

Dear Mr. Ramey:

Southland Royalty Company hereby requests approval of an non-standard proration unit for the State Line #3. The location is 940' FSL & 820' FEL, Section 11, T32N, R13W, San Juan County, New Mexico.

A copy of this application is being submitted to all offset operators by certified mail with a request that they furnish the Santa Fe Office with a waiver of objection.

Pursuant to authority of Rule 104-D, we respectfully request your approval of this exception to the standard spacing requirement.

Sincerely,

SOUTHLAND ROYALTY COMPANY

R. E. Fielder

District Engineer

REF/eg

Enclosures

XC: Mr. Frank Chavez-NMOCD-Aztec, NM

OIL CONSERVATION DIVISION

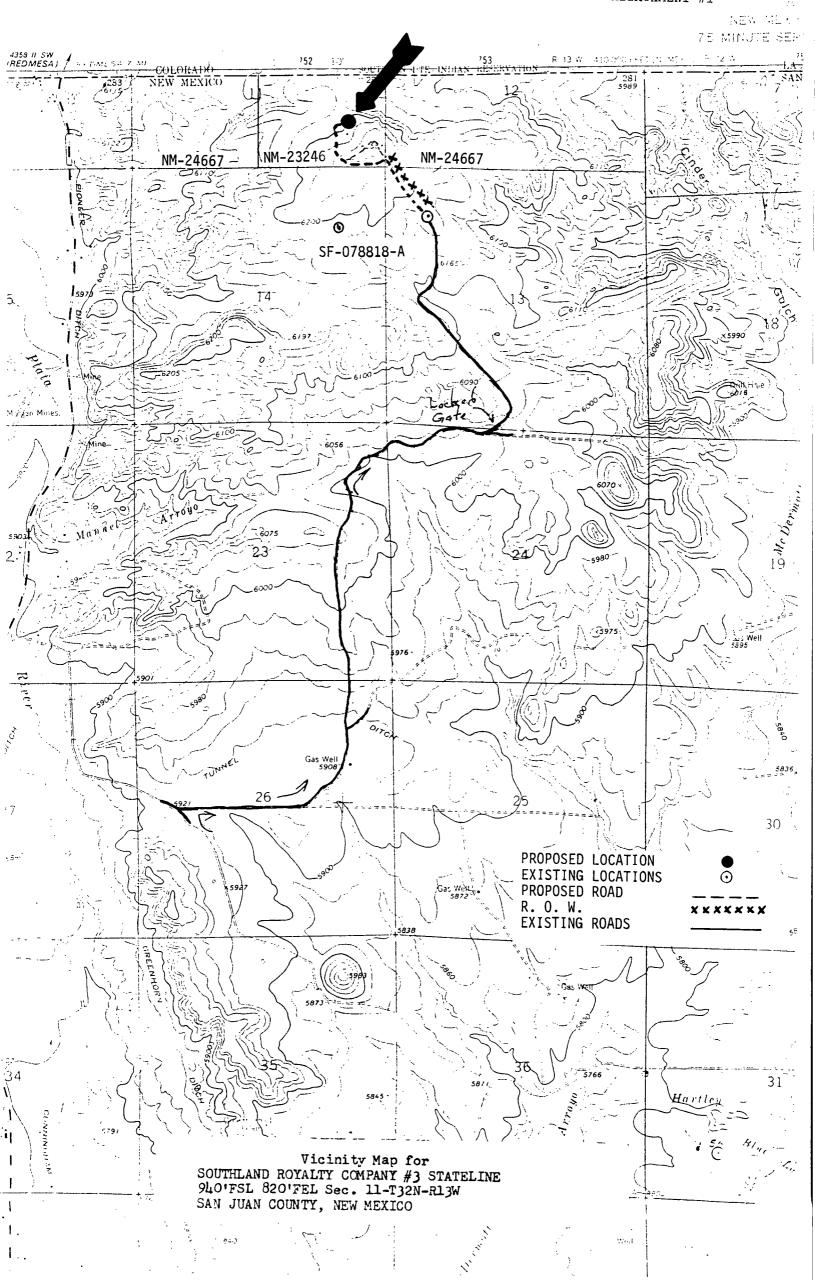
STATE OF NEW MEXICO ENERGY AND MINERALS DEPARTMENT

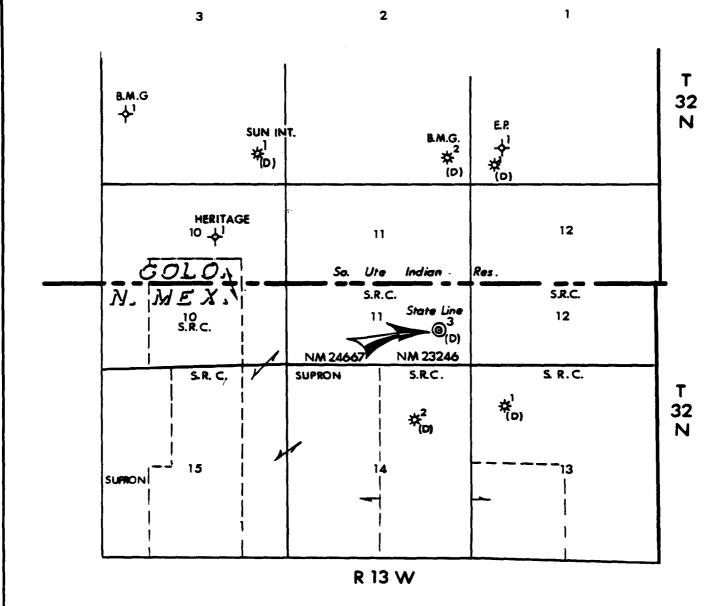
P. O. UOX 2088 SANTA FE, NEW MEXICO 87501

form C-107 Revised 10-1-78

All distances must be from the cuter boundaries of the Section.

	· · · · · · · · · · · · · · · · · · ·	,,,,,					
Control AND POYALTY COMPANY SCHOOL AND POYALTY COMPANY STATE LINE					Well No.		
SOUTHLAND ROYALTY COMPANY Unit Letter Section Township			STATE LINE County		3		
P	11	32N	13W	San Juan			
Actual Footage Location of Well:							
940	_	outh line and	820	t from the East	line		
Ground Level Elev:	Producing For		100	. Hom the	Dedicated Acreage:		
6196	Dakot	a	Basin		239.32 Acres		
 Outline the acreage dedicated to the subject well by colored pencil or hachure marks on the plat below. If more than one lease is dedicated to the well, outline each and identify the ownership thereof (both as to working interest and royalty). 							
3. If more than one lease of different ownership is dedicated to the well, have the interests of all owners been consolidated by communitization, unitization, force-pooling.etc? Yes No If answer is "yes," type of consolidation If answer is "no," list the owners and tract descriptions which have actually been consolidated. (Use reverse side of							
this form if necessary.)							
forced-pooling, or otherwise) or until a non-standard unit, eliminating such interests, has been approved by the Commission.							
				``	CERTIFICATION		
OIL CONSERVATION DIVISION R. E.					by certify that the information con- I herein is true and complete to the if my knowledge and belief. Trul		
					Fielder		
Distr					ct Engineer		
Compare South					and Royalty Company		
Date June 1					15, 1983		
10, 1300							
I hereby certify that the w shown on this plat was plotte notes of actual surveys made State Line Colorado under my supervision, and the							
Lot 8	Lot 7	New Mexic Lot ection 11			is true and correct to the best of my knowledge and belief.		
	NM-23246 <u>820'</u>				Veyed 4, 1983		
	!		101/6	and free	Fred 3. Kerr Jr.		
Scale: 1"=1000' Certificate No							







Southland Royalty Company FARMINGTON DISTRICT FARMINGTON, NEW MEXICO

UNORTHODOX LOCATION MAP

SRC *State Line*3

940' FSL, - 820 FEL Sec. 11 T.32N-R.13 W.

SAN JUAN COUNTY, NEW MEXICO

2"= 1 mile Bob Fielder

June 15, 1983

D-159