Post Office Box 68

Hobbs, New Mexico 88240

ú.

OIL CONSERVATION DIVISION

S. J. Okerson District Superintendent

August 25, 1983

File: SJ0-1625-WF

Re:

Application for Non-Standard

Proration Unit

State "C" Tract 12 Well No. 6-Y

Tubb Oil and Gas Pool

Lea County, New Mexico

OIL CONSERVATION SANTA

SANTA

RESCIN D

Rescin d

Rescin d

State of New Mexico Energy and Minerals Department Oil Conservation Division P. O. Box 2088 Santa Fe, NM 87501

Attention: Mr. Joe D. Ramey

Gentlemen:

Administrative Approval is requested for a 120 acre non-standard proration unit for our State "C" Tract 12 Well No. 6-Y. This well is located: Unit C, 720' FNL x 1980' FWL, Sec. 16, T-21-S, R-37-E, Lea County, New Mexico.

On January 13, 1983, we received Administrative Order NSP-1346 (copy attached) approving a 120 acre non-standard proration unit consisting of the W/2 NW/4 and SE/4 NW/4, Sec. 16, T-21-S, R-37-E, Lea County, for our State "C" Tract 12 Well No. 4. This non-standard proration unit was requested based on our plans to recomplete Well No. 4 to the Tubb formation as a gas well. The well was completed August 10, 1983, as an oil well, thus requiring only 40 acres dedication.

Effective January 1, 1983, Amoco's State "C" Tract 12 Well No. 6-Y was reclassified a gas well in the Tubb Formation. Amoco hereby requests the establishment of a non-standard proration unit for the subject well consisting of the N/2 of the NW/4 and the SW/4 of the NW/4. Further, we request Administrative Order NSP-1346 be rescinded.

August 25, 1983 File: SJO-1625-WF

Page 2

Attached are copies of the C-102 showing the well location and acreage dedication of the State "C" Tract 12 No. 6-Y. Also, included is a map showing the offset operators and a list of their addresses. All offset operators have been notified by certified mail; copy of certified mail receipts are included.

If any other information is required, contact Charles Herring at (505) 393-1781.

Yours very truly,

SA Okerson or

Attachments

cc: State of New Mexico
Energy and Minerals Department
Oil Conservation Division

P. 0. Box 1980 Hobbs, NM 88240

NEW MEXICO OIL CONSERVATION COMMISSION

Supersedes C-128

WELL LOCATION AND ACREAGE DEDICATION PLAT Effective 1-1-65 All distances must be from the outer boundaries of the Section. Operator Well No. 6-Y Amoco Production Company State C Tract 12 Section Township County Lea 21-S 37-E Actual Footage Location of Well: West 720 North 1980 feet from the feet from the line and Dedicated Acreage: 120 Ground Level Elev. Producing Formation 3499' DF Tubb Tubb Oil and Gas 1. Outline the acreage dedicated to the subject well by colored pencil or hachure marks on the plat below. 2. If more than one lease is dedicated to the well, outline each and identify the ownership thereof (both as to working interest and royalty). 3. If more than one lease of different ownership is dedicated to the well, have the interests of all owners been consolidated by communitization, unitization, force-pooling. etc? If answer is "yes," type of consolidation ____ If answer is "no," list the owners and tract descriptions which have actually been consolidated. (Use reverse side of this form if necessary.). No allowable will be assigned to the well until all interests have been consolidated (by communitization, unitization, forced-pooling, or otherwise) or until a non-standard unit, eliminating such interests, has been approved by the Commis-CERTIFICATION **720** I hereby certify that the information con-1980' tained herein is true and complete to the best of my knowledge and belief. Administrative Analy Well No. 4 Amoco Production Company 8-23-83 I hereby certify that the well location shown on this plat was platted from field notes of actual surveys made by me or under my supervision, and that the same is true and correct to the best of my knowledge and belief. Date Surveyed OIL CONSERVATION Begistered Professional Engineer and/or Land Surveyor

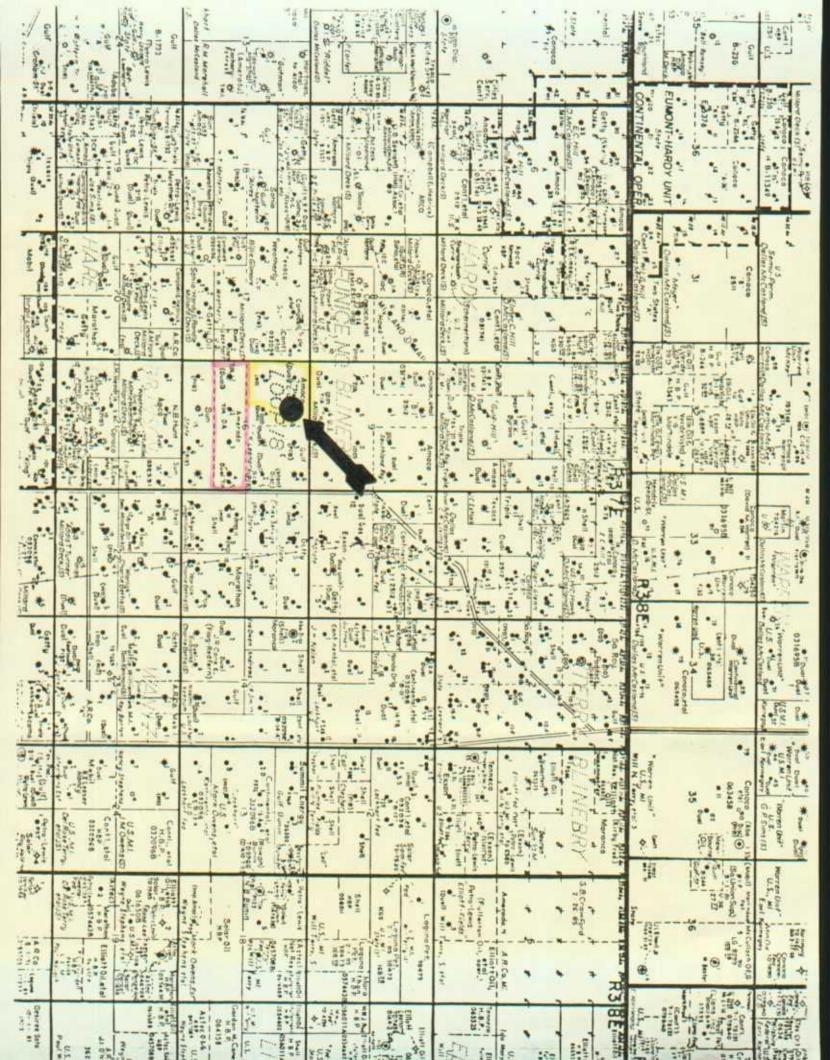
1500

1000

500

1320 1680 1980 2310

Certificate No.



OFFSET OPERATORS

Conoco, Inc. P. O. Box 460 Hobbs, NM 88240

Gulf Oil Exploration and Production Company P. O. Box 670 Hobbs, NM 88240

Amerada Hess Corporation Drawer D Monument, NM 88265



GOVERNOR

STATE OF NEW MEXICO

ENERGY AND MINERALS DEPARTMENT

OIL CONSERVATION DIVISION

January 10, 198

STATE LAND OFFICE BUILDING BANTA FE, NEW MEXICO 87501 OIL CONSERVATION DIVISION SANTA FF

Amoco Production Company P. O. Box 68 Hobbs, New Mexico 88240

Attention: S. J. Okerson

Administrative Order NSP-1346

Gentlemen:

Reference is made to your application for a 120-acre non-standard proration unit consisting of the following acreage in the Tubb Oil and Gas Pool:

> LEA COUNTY, NEW MEXICO TOWNSHIP 21 SOUTH, RANGE 37 EAST, NMPM Section 16: W/2 NW/4 and SE/4 NW/4

It is my understanding that this unit is to be dedicated to your State "C" Tract 12 Well No. 4 located 1980 feet from the North line and 3300 feet from the East line of said Section 16.

By authority granted me under the provisions of Rule 5(c)(3) of Order No. R-6012, the above non-standard proration unit is hereby approved.

Sincerely,

JOE D. RAMEX

Director

JDR/RLS/dr

Oil Conservation Division - Hobbs

Oil & Gas Engineering Committee - Hobbs

Oil & Gas Division - State Land Office - Santa Fe

RECEIVED HOBBS DISTRICT JAN 13 1983 ひりさ DAS DF-1 DF 2 DF-PLT PBMIFFIN IRDL

POST OFFICE BOX 2088

(505) 827-2434

Prophion

P 267 164 391 RECEIPT FOR CERTIFIED MAIL

NO INSURANCE COVERAGE PROVIDED— NOT FOR INTERNATIONAL MAIL

	(See Reverse)							
	SENTIO Caroco, Janc.							
	STREET AND NOT HOW 460							
	P.O. STATE AND ZIP CODE PORTUNING							
	PO:	STA	\$ 54					
		CE	RTIF	IED FEE	75	e		
١	CONSULT POSTMASTER FOR FEES		SP	ECIAL DELIVERY		¢		
١		OPTIONAL SERVICES	RE	STRICTED DELIVERY		¢		
			OPTIONAL SERVICES RETURN RECEIPT SERVICE	SHOW TO WHOM AND DATE DELIVERED	60	¢		
	POSTMA			SHOW TO WHOM, DATE. AND ADDRESS OF DELIVERY		¢		
	NSULT			SHOW TO WHOM AND DATE DELIVERED WITH RESTRICTED DELIVERY		¢		
2	ຮ			SHOW TO WHOM, DATE AND ADDRESS OF DELIVERY WITH RESTRICTED DELIVERY		¢		
	TOTAL POSTAGE AND FEES				\$1,80	1		
ċ	PO:	STM	ARK					
TOTAL POSTAGE AND FEES POSTMARK OR DATE ALIG 1983								
5			12	NIG 1983	5			

P 267 164 392 RECEIPT FOR CERTIFIED MAIL

NO INSURANCE COVERAGE PROVIDED— NOT FOR INTERNATIONAL MAIL (See Reverse)

	SEN	7 2/	1/	OilExp. EHra.	C.			
1	STREET AND NO.							
F	P.O., STATE AND ZIP CODE							
Ī	POS	STA	3E	s 54				
		CE	RTIF	IED FEE	<i>15</i> °			
1	CONSULT POSTMASTER FOR FEES		SP	ECIAL DELIVERY	¢			
			RE	STRICTED DELIVERY	¢			
	STER F	VICES	OPTIONAL SERVICES RETURN RECEIPT SERVICE	SHOW TO WHOM AND DATE DELIVERED	60°			
	POSTMA	IAL SER		SHOW TO WHOM, DATE, AND ADDRESS OF DELIVERY	¢			
	NSULT	OPTION		SHOW TO WHOM AND DATE DELIVERED WITH RESTRICTED DELIVERY	e			
	כנ			SHOW TO WHOM, DATE AND ADDRESS OF DELIVERY WITH RESTRICTED DELIVERY	c			
	TO	TAL	\$1.89					
-	PO:	STM						
- tooo			Ê	3E 7 28 29 30 377	Ž.			

AUG 1983

P 267 164 393 RECEIPT FOR CERTIFIED MAIL

NO INSURANCE COVERAGE PROVIDED— NOT FOR INTERNATIONAL MAIL (See Reverse)

SE	NIT		ada Hess Co	20			
ST	· g.						
)., Š1	ATE	AND ZIP CODE	8826	<u></u>		
PO	STA	s 54	_				
	CE	RTIF	FIED FEE	75	¢		
SES		SF	ECIAL DELIVERY		¢		
OR F		RE	STRICTED DELIVERY		¢		
STER F	VICES	RETURN RECEIPT SERVICE	SHOW TO WHOM AND DATE DELIVERED	ì	¢		
CONSULT POSTMASTER FOR FEES	VAL SER		SHOW TO WHOM, DATE. AND ADDRESS OF DELIVERY	60	¢		
NSULT	OPTIO		SHOW TO WHOM AND DATE DELIVERED WITH RESTRICTED DELIVERY		¢		
25		RETU	SHOW TO WHOM, DATE AND ADDRESS OF DELIVERY WITH RESTRICTED DELIVERY		¢		
	TAL	POS	s/89				
PO	STM	ARK	1,01	•			
POSTMARK OR DATE							

AUG 1983





Post Office Box 68 Hobbs, New Mexico 88240

S. J. Okerson District Superintendent

August 25, 1983

File: SJ0-1626-WF

Re: Offset Operators Approval of

Non-Standard Proration Unit State "C" Tract 12 No. 6Y Tubb Oil and Gas Pool 720' FNL x 1980' FWL

Section 16, T-21-S, R-37-E Lea County, New Mexico OCT - 4 1983

OIL CONSERVATION DIVISION
SANTA FE

Gulf Oil Exploration and Production Company P. O. Box 670 Hobbs, NM 88240

Gentlemen:

Amoco Production Company, as operator of the State "C" Tract 12 No. 6Y, hereby notifies you that we have applied to the NMOCD for Administrative Approval for a non-standard proration unit of 120 acres at the above location, consisting of the N/2 of the NW/4 and the SW/4 of the NW/4 of Sec. 16.

The non-standard proration unit has been requested due to the reclassification of the subject well from an oil well to a gas well.

If you have no objections to the non-standard unit, sign below and forward one copy to the NMOCD in Sante Fe, one copy to the NMOCD in Hobbs, one copy to this office, and retain one copy for your records. Addressed, stamped envelopes have been provided for your convenience.

Yours very truly,

& & Okersong

APPROVAL

Company: Gulf Oil Corporation

By A. Frank R. Frank

Date: September 30, 1983

Attachment



Post Office Box 68 Hobbs, New Mexico 88240

S. J. Okerson District Superintendent

August 25, 1983

File: SJ0-1626-WF

Re:

Offset Operators Approval of Non-Standard Proration Unit State "C" Tract 12 No. 6Y Tubb Oil and Gas Pool 720' FNL x 1980' FWL

Section 16, T-21-S, R-37-E Lea County, New Mexico

OIL CONSERVATION DIVISION SANTA FE

Amerada Hess Corporation Drawer D Monument, NM 88265

Gentlemen:

Amoco Production Company, as operator of the State "C" Tract 12 No. 6Y, hereby notifies you that we have applied to the NMOCD for Administrative Approval for a non-standard proration unit of 120 acres at the above location, consisting of the N/2 of the NW/4 and the SW/4 of the NW/4 of Sec. 16.

The non-standard proration unit has been requested due to the reclassification of the subject well from an oil well to a gas well.

If you have no objections to the non-standard unit, sign below and forward one copy to the NMOCD in Sante Fe, one copy to the NMOCD in Hobbs, one copy to this office, and retain one copy for your records. Addressed, stamped envelopes have been provided for your convenience.

Yours very truly,

& & Okersong

Company:

APPROVAL

Attachment



Warvie

Post Office Box 68 ***
Hobbs, New Mexico 88240

SEP 27 1983

OIL CONSERVATION DIVISION SANTA FE

S. J. Okerson District Superintendent

August 25, 1983

File: SJ0-1626-WF

Re:

Offset Operators Approval of Non-Standard Proration Unit State "C" Tract 12 No. 6Y Tubb Oil and Gas Pool 720' FNL x 1980' FWL Section 16, T-21-S, R-37-E Lea County, New Mexico

Amerada Hess Corporation Drawer D Monument, NM 88265

Gentlemen:

Amoco Production Company, as operator of the State "C" Tract 12 No. 6Y, hereby notifies you that we have applied to the NMOCD for Administrative Approval for a non-standard proration unit of 120 acres at the above location, consisting of the N/2 of the NW/4 and the SW/4 of the NW/4 of Sec. 16.

The non-standard proration unit has been requested due to the reclassification of the subject well from an oil well to a gas well.

If you have no objections to the non-standard unit, sign below and forward one copy to the NMOCD in Sante Fe, one copy to the NMOCD in Hobbs, one copy to this office, and retain one copy for your records. Addressed, stamped envelopes have been provided for your convenience.

Yours very truly,

& & Okersong

Attachment

APPROVAL

Company:


Date: 9-21-83

(conoco)

Waiver

Mark K. Mosley
Division Manager
Production Department
Hobbs Division
North American Production

Conoco Inc. P.O. Box 460 726 E. Michigan Hobbs, NM 88240 (505) 393-4141



September 6, 1983

New Mexico Oil Conservation Division Department of Energy and Minerals P. O. Box 2088 Santa Fe, NM 87501

Attention: Joe Ramey

Gentlemen:

Offset Operators Approval of Non-Standard Provation Unit State "C" Tract 12 No. 6Y Tubb Oil and Gas Pool, 720' FNL X 1980' FWL, Section 16, T-21-S, R-37-E, Lea County, New Mexico

Conoco Inc. has approved, as offset operator, Amoco's letter ballot on the above subject. One copy is attached for your file.

Yours very truly,

HAI:mhe

CC: NMOCD- Hobbs

Amoco- Hobbs



S. J. Okerson District Superintendent

August 25, 1983

File: SJ0-1626-WF

Re: Offset Operators Approval of

Non-Standard Proration Unit State "C" Tract 12 No. 6Y Tubb Oil and Gas Pool 720' FNL x 1980' FWL

Section 16, T-21-S, R-37-E Lea County, New Mexico

Conoco, Inc. P. O. Box 460 Hobbs, NM 88240

Gentlemen:

Amoco Production Company, as operator of the State "C" Tract 12 No. 6Y, hereby notifies you that we have applied to the NMOCD for Administrative Approval for a non-standard proration unit of 120 acres at the above location, consisting of the N/2 of the NW/4 and the SW/4 of the NW/4 of Sec. 16.

The non-standard proration unit has been requested due to the reclassification of the subject well from an oil well to a gas well.

If you have no objections to the non-standard unit, sign below and forward one copy to the NMOCD in Sante Fe, one copy to the NMOCD in Hobbs, one copy to this office, and retain one copy for your records. Addressed, stamped envelopes have been provided for your convenience.

Yours very truly,

& JOKELSONG

APPROVAL

Amoco Production Company (USA)

OIL CONSERVATION DIVISION

SANTA FE

Post Office Box 68 Hobbs, New Mexico 8824 1.

Company:

conoco inc.

By:

Date: Sept. 6, 1983

Attachment

NEW MEXICO OIL CONSERVATION COMMISSION WELL LOCATION AND ACREAGE DEDICATION PLAT

Form C-102 Supersedes C-128 Effective 1-1-65

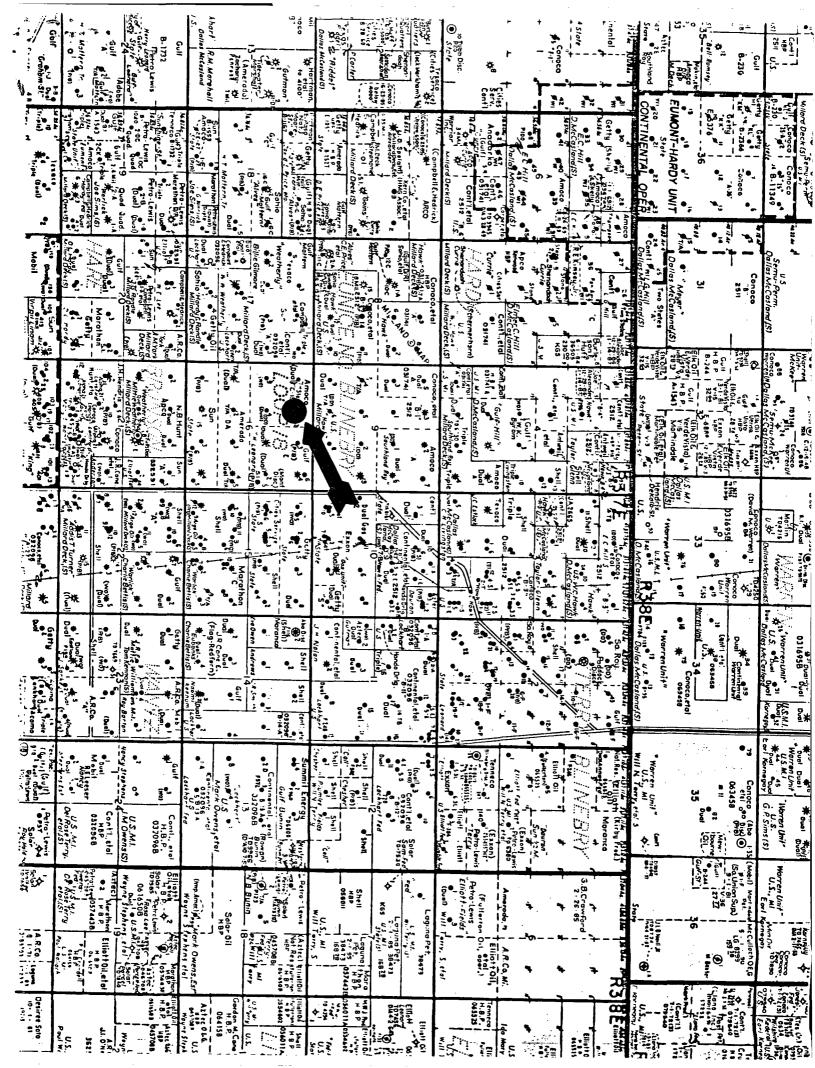
All distances must be from the outer boundaries of the Section. Well No. Lease 6-Y State C Tract 12 Amoco Production Company Unit Letter Section Township Hange County .21-S 37-E Lea Actual Footage Location of Well: 1980 West 720 North feet from the feet from the line line and Dedicated Acrease; Ground Level Elev. Producing Formation 3499' DF Tubb Oil and Gas Tubb Arres 1. Outline the acreage dedicated to the subject well by colored pencil or hachure marks on the plat below. 2. If more than one lease is dedicated to the well, outline each and identify the ownership thereof (both as to working interest and royalty). 3. If more than one lease of different ownership is dedicated to the well, have the interests of all owners been consolidated by communitization, unitization, force-pooling, etc? If answer is "yes," type of consolidation ___ If answer is "no," list the owners and tract descriptions which have actually been consolidated. (Use reverse side of this form if necessary.). No allowable will be assigned to the well until all interests have been consolidated (by communitization, unitization, forced-pooling, or otherwise) or until a non-standard unit, eliminating such interests, has been approved by the Commission. CERTIFICATION 72¢ I hereby certify that the information contained herein is true and complete to the 1980' best of my knowledge and belief. SANTA FE Position Administrative Analy Compony Amoco Production Company 8-23-83 I hereby certify that the well location shown on this plat was platted from field notes of actual surveys made by me or under my supervision, and that the same Is true and correct to the best of my knowledge and belief. Date Surveyed Registered Professional Engineer and/or Land Surveyor Certificate No.

1000

660

1370 1650

1986





Mark K. Mosley Division Manager Production Department Hobbs Division North American Production Conoco Inc. P.O. Box 460 726 E. Michigan Hobbs, NM 88240 (505) 393-4141

OIL CONSERVATION DIVISION

SANTA FE

September 6, 1983

New Mexico Oil Conservation Division Department of Energy and Minerals P. O. Box 2088 Santa Fe, NM 87501

Attention: Joe Ramey

Gentlemen:

Offset Operators Approval of Non-Standard Provation Unit State "C" Tract 12 No. 6Y Tubb Oil and Gas Pool, 720' FNL X 1980' FWL, Section 16, T-21-S, R-37-E, Lea County, New Mexico

Conoco Inc. has approved, as offset operator, Amoco's letter ballot on the above subject. One copy is attached for your file.

Mainer

Yours very truly,

M.K. Mosley

HAI:mhe

CC: NMOCD- Hobbs

Amoco- Hobbs



Post Office Box 68 Hobbs, New Mexico 88240

S. J. Okerson
District Superintendent

August 25, 1983

File: SJ0-1626-WF

Re: Offset Operators Approval of

Non-Standard Proration Unit State "C" Tract 12 No. 6Y Tubb Oil and Gas Pool

720' FNL x 1980' FWL

Section 16, T-21-S, R-37-E Lea County, New Mexico SEP 1 2 1963

OIL CONSERVATION DIVISION

SANTA FE

- .1. . .

Conoco, Inc. P. O. Box 460 Hobbs, NM 88240

Gentlemen:

Amoco Production Company, as operator of the State "C" Tract 12 No. 6Y, hereby notifies you that we have applied to the NMOCD for Administrative Approval for a non-standard proration unit of 120 acres at the above location, consisting of the N/2 of the NW/4 and the SW/4 of the NW/4 of Sec. 16.

The non-standard proration unit has been requested due to the reclassification of the subject well from an oil well to a gas well.

If you have no objections to the non-standard unit, sign below and forward one copy to the NMOCD in Sante Fe, one copy to the NMOCD in Hobbs, one copy to this office, and retain one copy for your records. Addressed, stamped envelopes have been provided for your convenience.

Yours very truly,

& JOKersong

APPROVAL

Company: CONOCQ INC.

By: the full

Date: <u>Sept. 6</u>, 1983

Attachment

ì