

PYRO ENERGY CORP. 6303 Harry Hines Blvd. #206 Dallas. Texas 75235 (214) 637-1999

March 2, 1984



State of New Mexico Oil Conservation Division P.O. Box 2088 Santa Fe, New Mexico 87501

Attention: Mr. Joe D. Ramey

Re: Application for Non-Standard Proration Unit Baum-Upper Pennsylvanian Pool Cabot State "P" No. 2 Section 33: S/2 SW/4, T13S-R33E Lea County, New Mexico Cabot Lease No. 30-0160

. .

Gentlemen:

Pyro Energy Corp. is an offset lease in the above captioned matter. We have reviewed Cabot's proposal and wish to advise that we have <u>no</u> objections to granting of the non-standard spacing unit.

Very truly yours,

PYRO ENERGY CORP.

claud Leland Franz

General Manager

LF/jh

cc: Cabot Petrl. Corp. Dick Zimmermann

1670 BROADWAY, SUITE 3033 CABOT CABOT PETROLEUM CORPORATION DENVER, COLORADO 80202 303 861-3033 CO: JOHN MUIRA February 21, 198 Feb 17 1984 State of New Mexico **Oil Conservation Division** OIL CONCERVATION DIVISION P. O. Box 2088 SANTA FE Santa Fe, New Mexico 87501 Attention: Mr. Joe D. Ramey NSP - 17. 7 RE: Application for Non-Standard Proration Unit RULE 3 ORDER R-3368A Baum-Upper Pennsylvanian Pool Cabot State "P" No. 2 MARCH 28, 1984 RELEASE Section 33: S/2 SW/4, T13S-R33E Lea County, New Mexico Cabot Lease No. 30-0160 STATE LAND

Gentlemen:

À

## 80 ACRE NONSTANDARD PROPATION

Cabot Petroleum Corporation proposes to drill the State "P" No. 2 at a location 660' FSL and 1980' FWL of Section 33, T13S-R33E. The "P" No. 2 is in the spaced area and will be governed by the existing field rules of the Baum - Upper Pennsylvanian Pool. The field rules currently provide for 160 acre spacing.

Cabot respectfully requests that a Non-Standard Spacing Unit comprising the S/2 SW/4 of Section 33, T13S-R33E be established for the "P" No. 2 well. We understand that the allowable for the well will bear the same ratio to a standard allowable as the acreage in such Non-Standard Unit bears to 160 acres.

In this regard, enclosed is a plat which shows the following:

- 1. Proposed Well location;
- 2. Standard proration unit;
- 3. Non-standard proration unit; and
- 4. All direct and diagonal offset operators.

State of New Mexico February 21, 1984 Page two

. 5

Also enclosed with this application is an Affidavit stating that a copy of this application has been sent by Certified Mail to the following direct and diagonal offset operators:

Coastal Oil & Gas Corporation P. O. Box 235 500 Gibralter Savings Building Midland, Texas 79701 Attn: Land Department MWJ Producing Company 1804 First National Bank Building Midland, Texas 79701 Attn: Mr. Ed Judson

Pyro Energy Corporation 6303 Harry Hines Blvd., Ste 206 Dallas, Texas 75235 Attn: Land Department Ike Lovelady, Inc. P. O. Box 2666 Midland, Texas 79702 Attn: Land Department

This application is submitted in triplicate for your review and consideration.

Very Truly Yours,

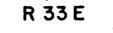
CABOT PETROLEUM CORPORATION

Kody i By 1

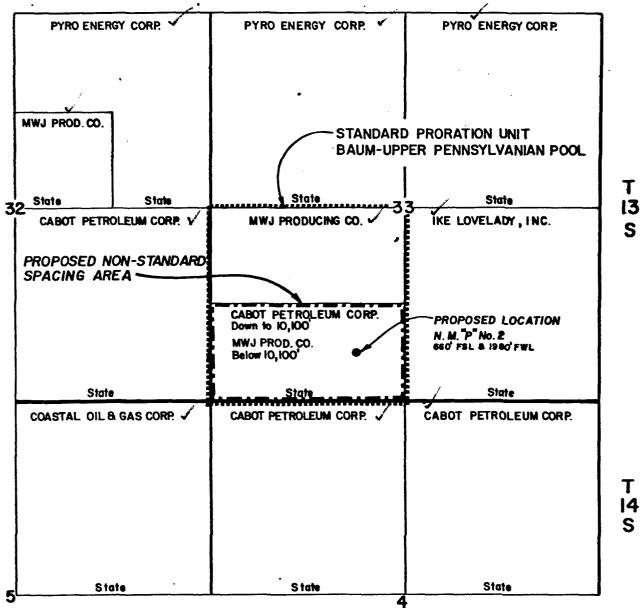
Rodney C. Boyd Regional Manager Drilling and Production

JSM/RCB/vf

CC: State of New Mexico Oil Conservation Division P. O. Box 1980 Hobbs, New Mexico 88240 Attn: Mr. Jerry Sexton



1-**14** 



Í

## AFFIDAVIT OF MAILING

STATE OF TEXAS) ) ss. COUNTY OF GRAY)

ç

Rodney C. Boyd, Affiant, being first duly sworn, deposes and says that he is Regional Manager, Drilling and Production of Cabot Petroleum Corporation located at P. O. Box 5001, 300 West Kingsmill Street, Pampa, Texas 79065.

The Affiant hereby states that a copy of the letter dated February 21, 1984 attached hereto as Exhibit "A" has been sent by Certified Mail by the U.S. Post Office to all direct and diagonal offsetting working interest owners, as shown below, in the South Half Southwest Quarter (S/2 SW/4) of Section 33, Township 13 South, Range 33 East, Lea County, New Mexico.

Coastal Oil & Gas Corporation P. O. Box 235 500 Gibralter Savings Building Midland, Texas 79701 Attn: Land Department

Pyro Energy Corporation 6303 Harry Hines Blvd., Ste 206 Dallas, Texas 75235 Attn: Land Department MWJ Producing Company 1804 First National Bank Building Midland, Texas 79701 Attn: Mr. Ed Judson

Ike Lovelady, Inc. P. O. Box 2666 Midland, Texas 79702 Attn: Land Department

Roding (Bay)

Rodney C. Boyd Regional Manager Drilling and Production

STATE OF TEXAS) ) ss. COUNTY OF GRAY)

BEFORE ME, the undersigned, a Notary Public, in and for said County and State, on this  $\cancel{Regional}$  day of February 1984, personally appeared Rodney C. Boyd, Regional Manager, Drilling and Production of Cabot Petroleum Corporation, to me known to be the identical person described in and who executed the within and foregoing instrument of writing and acknowledged to me that he duly executed the same as his free and voluntary act and deed for the uses and purposes therein set forth.

IN WITNESS WHEREOF, I have hereunto set my hand and affixed my notarial seal the day and year last above written.

My commission expires:

1-11-88


<u>oucha K. Resvermon</u>



1670 BROADWAY, SUITE 3033 DENVER, COLORADO 80202 303 861-3033

EXHIBIT "A"

February 21, 1984



State of New Mexico Oil Conservation Division P. O. Box 2088 Santa Fe, New Mexico 87501

Attention: Mr. Joe D. Ramey

RE: Application for Non-Standard Proration Unit Baum-Upper Pennsylvanian Pool Cabot State "P" No. 2 Section 33: S/2 SW/4, T13S-R33E Lea County, New Mexico Cabot Lease No. 30-0160

Gentlemen:

Cabot Petroleum Corporation proposes to drill the State "P" No. 2 at a location 660' FSL and 1980' FWL of Section 33, T13S-R33E. The "P" No. 2 is in the spaced area and will be governed by the existing field rules of the Baum - Upper Pennsylvanian Pool. The field rules currently provide for 160 acre spacing.

Cabot respectfully requests that a Non-Standard Spacing Unit comprising the S/2 SW/4 of Section 33, T13S-R33E be established for the "P" No. 2 well. We understand that the allowable for the well will bear the same ratio to a standard allowable as the acreage in such Non-Standard Unit bears to 160 acres.

In this regard, enclosed is a plat which shows the following:

- 1. Proposed Well location;
- 2. Standard proration unit;
- 3. Non-standard proration unit; and
- 4. All direct and diagonal offset operators.

State of New Mexico February 21, 1984 Page two

Also enclosed with this application is an Affidavit stating that a copy of this application has been sent by Certified Mail to the following direct and diagonal offset operators:

Coastal Oil & Gas Corporation P. O. Box 235 500 Gibralter Savings Building Midland, Texas 79701 Attn: Land Department MWJ Producing Company 1804 First National Bank Building Midland, Texas 79701 Attn: Mr. Ed Judson

Pyro Energy Corporation 6303 Harry Hines Blvd., Ste 206 Dallas, Texas 75235 Attn: Land Department Ike Lovelady, Inc. P. O. Box 2666 Midland, Texas 79702 Attn: Land Department

This application is submitted in triplicate for your review and consideration.

Very Truly Yours,

CABOT PETROLEUM CORPORATION

Kody CB.

Rodney Cy Boyd Regional Manager Drilling and Production

JSM/RCB/vf

CC: State of New Mexico Oil Conservation Division P. O. Box 1980 Hobbs, New Mexico 88240 Attn: Mr. Jerry Sexton