a billion of butter

Southland Royalty Company

October 9, 1984

Mr. Joe D. Ramey
New Mexico Department of Energy and Minerals
Oil and Gas Division
P. O. Box 2088
Santa Fe, New Mexico 87501
FEE LEASE

NSP-MID (L)
RULE 104 DII AND RULE 104FI
Release NOV. 9,1984
E/2 OF SECTION 10 DEDICATED

Dear Mr. Ramey:

Southland Royalty Company hereby requests approval of an non-standard proration unit for the Reese Mesa #10 well. This location is 875' FNL & 1790' FEL, Section 10, T32N, R8W, San Juan County, New Mexico. This well was spudded on 8-22-84 and completed on 9-15-84.

The non-standard proration unit is due to the irregular size of the section.

A copy of this application is being submitted to all offset operators by certified mail with a request that they furnish your Santa Fe Office with a waiver of objection.

Pursuant to authority of Rule 104-F, we respectfully request your approval of an exemption to the standard well location requirement.

Sincerely,

SOUTHLAND ROYALTY COMPANY

C. Terry Hobbs District Engineer

CTH/eq

Enclosures

XC: Mr. Frank Chavez-NMOCD-Aztec,NM

MOTE:

NSL BECASUTE OF THE

Now Standard presention unit.

OIL COM. TRYS. I ON DEVISION SERVICE ME

C.L CONSERVATION DIVISION

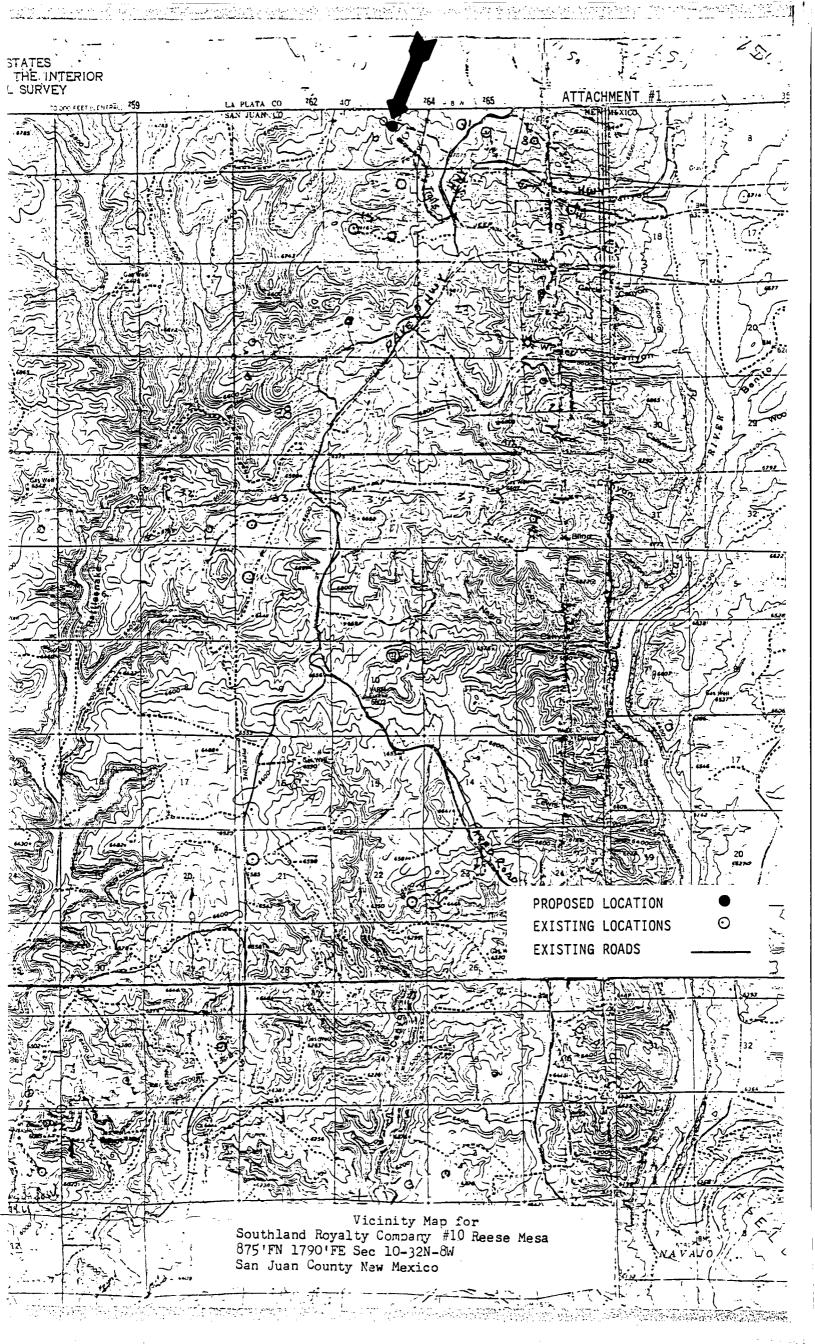
STATE OF NEW MEXICO

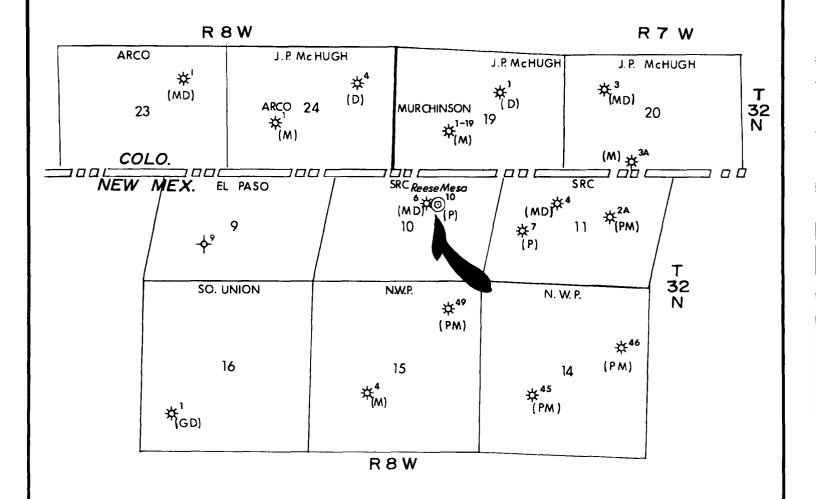
P. O. UOX 2044 SANTA FE, NEW MEXICO 87501

fer= C-107 kevised 10-1-72

All distances must be from the cuter boundaries of the Section.

Operator		-3+ 0-		Le	dae				Well No.	
Southla	nd noy		Township		Reese M		uniy		1 10 .	
J(lot 1		10	32N		8W	1	dan Ju	an		
Actual Footage										
875	feet	from the	North	line and	1790	feet from	m the	East	line	
Cound Level El			Formation	Po					Dedicated Acreager	
7017	GL	Pictu	red Cliffs		Albino	<u> </u>	·		194.34	704
1. Outline	the act	eage de	dicated to the	subject well	ph colouing b	encil or h	achure	marks on	the plat below.	
	than o		is dedicated	to the well, o	outline each	and identi	fy the	wnership	thereof (both as to wor	king
			of different own			well, hav	ve the i	nterests	of all owners been con-	soli-
Ye:	• <u> </u>	No	If answer is "y	es;" type of c	onsolidation	 .				
		o," list		tract descrip	tions which	have actua	illy be	en consol	idated. (Use reverse sid	le of
No allo	wable w	ill be ass	signed to the we						ommunitization, unitization on approved by the Com	
	`				•		;	<u> </u>	CERTIFICATION	
					•		,			
					,		· .	1	y certify that the information	
			-	•				teined	hirain is tree and complete t	o the
		•						1	1111	
-		State	Line	-		<u> </u>	<u>.</u>	Nome	TVVII Y STAVE	_
		1	1	· /	75.		7/	1	erty_Hobbs	
		<u></u>	<i>I</i>		. 87			Position		
		<i></i>				17901	$oldsymbol{I}$	Dist	rict <u>Engineer</u>	
		1	,		<u>g. </u>		$I\!\!I$	Company		
	• • [1	//	1		 		nland Royalty Compa	iny
	*		/ Sa		1	1	/ .	Date July	5, 1984	
	3.29	·	/		NM-6889			00.7		
	"/			/ho	1	T = T	Tin .]		
	- 1		1		1		M	. I here	by certify that the well loca	stian
	- 1		1	//	1	. I /		1	on this plat was plotted from	
	- 1		j	//	1			netes	of actual surveys made by n	o or
		•	i	/ 				under	ny supervisien, end that the	1000
	'		<u> </u>	10.7'				is true	and correct to the best o	i my
			92			,		knewie	dge and bellef.	
								1		
				•						
			Scale: 1'	, _ , - .				Date Sur	/ · · · · · · · · · · · · · · · · · · ·	
		•	4 /e: /	= /3201				Lor		
								1 11	ed Professional Enginees	
									124	
								a	- CANALA	
•								Centilica	regod in	
								2050	The State of the S	







S.R.C. Reese Meso*10 875'FNL — 1790'FEL Sec. 10,-T32N.-R.8 W.

SAN JUAN COUNTY, NEW MEXICO

Terry Hobbs

1"=3000'

Oct. 29, 1984



Southern Union Exploration Company P. O. Box 2179 Farmington, New Mexico 87499

Dear Sir:

Southland Royalty Company hereby requests approval of an non-standard proration unit for the **Reese Mesa #10** well. This location is 875' FNL & 1790' FEL, Section 10, T32N, R8W, San Juan County, New Mexico. This well was spudded on 8-22-84 and completed on 9-15-84.

The non-standard proration unit is due to the irregular size of the section.

We request that you furnish the NMOCD, P.O. Box 2088, Santa Fe, NM 87501, with a waiver of objection as soon as possible.

Sincerely,

SOUTHLAND ROYALTY COMPANY

Enclosur XC: Mr.	res Frank Chavez-NMOCD-Aztec, NM		
CTH/eg			
C. Terry District	/ Hobbs : Engineer		

WAIVER

<u>SOUTHERN UNION EXPLORATION CO.</u> hereby waives objection to Southland Royalty Company's application for an non-standard proration unit for their <u>REESE MESA #10</u> well as proposed above.

Date:		Signed:
-------	--	---------



Northwest Pipeline Corporation P. O. Box 90 Farmington, New Mexico 87499

Dear Sir:

Southland Royalty Company hereby requests approval of an non-standard proration unit for the **Reese Mesa #10** well. This location is 875' FNL & 1790' FEL, Section 10, T32N, R8W, San Juan County, New Mexico. This well was spudded on 8-22-84 and completed on 9-15-84.

The non-standard proration unit is due to the irregular size of the section.

We request that you furnish the NMOCD, P.O. Box 2088, Santa Fe, NM 87501, with a waiver of objection as soon as possible.

Sincerely,

SOUTHLAND ROYALTX COMPANY

C. Terry Hobbs
District Engineer

CTH/eg

Enclosures
XC: Mr. Frank Chavez-NMOCD-Aztec, NM

WAIVER

<u>NORTHWEST PIPELINE CORPORATION</u> hereby waives objection to Southland Royalty Company's application for an non-standard proration unit for their <u>REESE MESA #10</u> well as proposed above.

Date:	Signed:
Ju Ju .	



Mr. David Poage El Paso Exploration Company P. O. Box 4289 Farmington, New Mexico 87499

Dear Mr. Poage:

Southland Royalty Company hereby requests approval of an non-standard proration unit for the **Reese Mesa #10** well. This location is 875' FNL & 1790' FEL, Section 10, T32N, R8W, San Juan County, New Mexico. This well was spudded on 8-22-84 and completed on 9-15-84.

The non-standard proration unit is due to the irregular size of the section.

We request that you furnish the NMOCD, P.O. Box 2088, Santa Fe, NM 87501, with a waiver of objection as soon as possible.

Sincerely,

SOUTHLAND ROYALTY COMPANY

as proposed above.

Date:

C. Terry Hobbs District Engineer	
CTH/eg	
Enclosures XC: Mr. Frank Chavez-NMOCD-Aztec, NM	
<u>w a i v</u>	E R
EL PASO EXPLORATION COMPANY hereby waives objeapplication for an non-standard proration unit	

Signed:

CERTIFIED MAIL



October 9, 1984

Southern Union Exploration Company P. O. Box 2179
Farmington, New Mexico 87499

Dear Sir:

Southland Royalty Company hereby requests approval of an non-standard proration unit for the **Reese Mesa #10** well. This location is 875' FNL & 1790' FEL, Section 10, T32N, R8W, San Juan County, New Mexico. This well was spudded on 8-22-84 and completed on 9-15-84.

The non-standard proration unit is due to the irregular size of the section.

We request that you furnish the NMOCD, P.O. Box 2088, Santa Fe, NM 87501, with a waiver of objection as soon as possible.

Sincerely,

SOUTHLAND ROYALTY COMPANY

C. Terry Hobbs District Engineer

CTH/eg

Enclosures

XC: Mr. Frank Chavez-NMOCD-Aztec, NM

WAIVER

SOUTHERN UNION EXPLORATION CO. hereby waives objection to Southland Royalty Company's application for an non-standard proration unit for their **REESE MESA #10** well as proposed above.

Date: Oct. 10,1984

Signed: Michael .



Mr. David Poage El Paso Exploration Company P. O. Box 4289 Farmington, New Mexico 87499

Dear Mr. Poage:

Southland Royalty Company hereby requests approval of an non-standard proration unit for the **Reese Mesa #10** well. This location is 875' FNL & 1790' FEL, Section 10, T32N, R8W, San Juan County, New Mexico. This well was spudded on 8-22-84 and completed on 9-15-84.

The non-standard proration unit is due to the irregular size of the section.

We request that you furnish the NMOCD, P.O. Box 2088, Santa Fe, NM 87501, with a waiver of objection as soon as possible.

Sincerely,

SOUTHLAND ROYALTY COMPANY

C. Terry Hobbs District Engineer

CTH/eg

Enclosures

XC: Mr. Frank Chavez-NMOCD-Aztec, NM


WAIVER

EL PASO EXPLORATION COMPANY hereby waives objection to Southland Royalty Company's application for an non-standard proration unit for their REESE MESA #10 well as proposed above.

Date: /0//7/84

Signed: Land of Jonge

· CERTIFIED MAIL



October 9, 1984

Northwest Pipeline Corporation P. O. Box 90 Farmington, New Mexico 87499

Dear Sir:

Southland Royalty Company hereby requests approval of an non-standard proration unit for the **Reese Mesa #10** well. This location is 875' FNL & 1790' FEL, Section 10, T32N, R8W, San Juan County, New Mexico. This well was spudded on 8-22-84 and completed on 9-15-84.

The non-standard proration unit is due to the irregular size of the section.

We request that you furnish the NMOCD, P.O. Box 2088, Santa Fe, NM 87501, with a waiver of objection as soon as possible.

Sincerely,

SOUTHLAND ROYALTX COMPANY

C. Terry Hobbs
District Engineer

CTH/eq

Enclosures

XC: Mr. Frank Chavez-NMOCD-Aztec, NM

WAIVER

NORTHWEST PIPELINE CORPORATION hereby waives objection to Southland Royalty Company's application for an non-standard proration unit for their REESE MESA #10 well as proposed above.

Date: 10/11/84

Signed: Paul C. Thompson

orm 3160-3 (November 1983) (formerly 9-331C)

SUBMIT IN TRIPLICATE* UNITED STATES

DEPARTMENT OF THE INTERIOR

(Other instructions on reverse side)

Form approved. Budget Bureau No. 1004-0136 Expires August 31, 1985

5. LEASE DESIGNATION AND SERIAL NO.

Rotary

22. APPROX. DATE WORK WILL START*

BUREAU OF LAND MANA	NM-6889			
APPLICATION FOR PERMIT TO DRILL,	DEEPEN, OR PLUG E	BACK	6. IF INDIAN, ALLOTTEE	OR TRIBE NAME
1a. TYPE OF WORK DRILL X DEEPEN	☐ PLUG BA	CK 🗆	7. UNIT AGREEMENT NA	
b. TYPE OF WELL OIL OAS WELL OTHER	SINGLE MULTIF	LE 🗌	S. FARM OR LEASE NAM	3
2. NAME OF OPERATOR		Reese Mesa		
Southland Royalty Company	·		9. WELL NO.	
3. ADDRESS OF OPERATOR			10	
P. O. Drawer 570, Farmington, New !		10. FIELD AND POOL, OR WILDCAT		
4. LOCATION OF WELL (Report location clearly and in accordance was surface			Albino Pictured Cliffs	
875' FNL & 1790' FEL	11. SEC., T., R., M., OR B AND SURVEY OR ARI			
			Section 10,	T32N, R8W
14. DISTANCE IN MILES AND DIRECTION FROM NEAREST TOWN OR P	12. COUNTY OR PARISH	13. STATE		
6 miles South of Ignacio, Colorado		~ N. T	San Juan	New Mexico
13. DISTANCE FROM PROPOSED* LOCATION TO NEAREST FA	RMRGOOF ACESOU LEASEAR	A17. NO. (F ACRES ASSIGNED	
PROPERTY OR LEASE LINE, FT. (Also to nearest drig, unit line, if any) 875	387.95		158.35	
18. DISTANCE FROM PROPOSED LOCATION® TO NEAREST WELL, DRILLING, COMPLETED,	19. PROPOSED DEPTH	20. ROTA	RY OR CABLE TOOLS	
OR APPLIED FOR, ON THIS LEASE, PT. 300	4130		Rotary	

SUBJECT TO COMPLIANCE WITH ATTACHED 7017' GL June 15, 1984
This action is subject to administrative PROPOSED CASING AND CEMENTING PROGRAM 23 appeal pursuant to 30 CFR 290 SIZE OF HOLE SETTING DEPTH SIZE OF CASING QUANTITY OF CEMENT 12-1/4" (Circ to surface) 8-5/8" 24#, K-55 300' New 283 cu.ft. 7-7/8^{rr} 4-1/2" New 10.5#, K-55 4130' 714 cu.ft. (Cover Oio Alamo)

300' | 4130' | DRILLING OPERATIONS AUTHORIZED ARE

Surface formation is San Jose.

Top of Ojo Alamo sand is at 2300'.

Top of Pictured Cliffs sand is at 3750'.

Fresh water mud will be used to drill from surface to Total Depth.

It is anticipated that an IEL will be run from total depth to surface casing, and a GR-Density will be run from total depth to surface casing.

No abnormal pressures or poisonous gases are anticipated in this well.

It is expected that this well will be drilled before July 1, 1984.

This depends on time required for approvals, rig availability and the weather.

Gas is not dedicated.

21. ELEVATIONS (Show whether DF, RT, GR, etc.)

MIR (1000- 1)

	7	E CN
IN ABOVE SPACE DESCRIBE PROPOSED PROGRAM: If proposal is to deep zone. If proposal is to drill or deepen directionally, give pertinent preventer program, if Any.		red and true vertical denths. Give blowout
SIGNED MAY John TIT	District Engineer	APPROVED DATE May 22, 1984
(This space for February or State office mae)	APPROVAL DATE	JUN 26 1984 Spames E. Edwards, Jr
OIL CON. DIV. DIST. 3 *See Instruction	_	OCTION AREA MANAGER FARMINGTON RESOURCE AREA
OIL COIN. 3 *See Instruc	NMOCC : tions On Reverse Side	Annual Control of the